## Legend

#### Oil-Gas Surface Wells - LP of MI

<all other values>

#### well\_type

- △ Brine Disposal Well
- ♦ Dry Hole
- Natural Gas Well
- Ұ Gas Condensate Well

- ∠º Gas Storage Observation
- Location
- Liquified Petroleum Gas Storage
- Observation Well
- Oil Well
- Other Well

#### **Huron NF Office Loctations**

★ Huron-Manistee Offices

#### Township/Range/Section

Township Section

#### **Ownership**

State (Michigan DNR)

**USFS** Ownership Parcels

## **Pipelines**

Type

— Crude Oil

Empty Liquid

Hydrogen Gas

Highly Volatile Liquid

Liquid Petroleum Gas

■■■ Natural Gas

— Naural Gas Liquids

— Other Gas

Other Liquid

Petroleum Product

Retired

#### **Roads/Transportation**

## Open to Public (not official MVUM) Oper Maint Level

2 - HIGH CLEARANCE VEHICLES

—— 3,4,5 Passenger Cars

## Closed to Public (not official MVUM) Oper Maint Level

----- 1 - BASIC CUSTODIAL CARE (CLOSED)

····· 2 - HIGH CLEARANCE VEHICLES

...... 3 - SUITABLE FOR PASSENGER CARS

— County Jurisdiction on FS route

—— County Roads

---- State Roads

US Highways

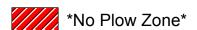
#### **Recreation Sites**

- trailhead
- campground
- group campground
- horse camp
- camping area
- boating site
- fishing site
- day use area
- observation site
- picnic site
- swimming site
- wildlife viewing
- interpretive site

### **HMNF Direct Protection Areas**



## **Wurtsmith Bombing Range**

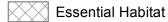


### **Range Boundaries**

#### **Wurtsmith**

Outside Boundary

# **Kirtland's Warbler Essential Habitat 2020 Kirtland's Warbler Management Area**

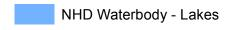


#### **Huron Zone Fire Activities**

Huron\_Zone\_Fuelbreaks\_Layer

Huron\_Zone\_RX\_2015-2019

#### Water



#### **Vegetation**

## Forest Plan Vegetation Classes Vegetation Class

Red Pine

Jack Pine/Oak

Jack Pine