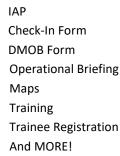
DIXIE FIRE WEST ZONE Incident Action Plan

WEDNESDAY - OCTOBER 20, 2021









MEE	TING SCHEDULE	OPERATIONAL PERIOD
0700	Morning Briefing	
1200	C&G	Day Shift
1600	Pre-Planning Meeting	0700 to 2100
1800	Planning Meeting	



COVID-19 TESTING REQUIRED FOR CHECK-IN / DEMOB / CREW SWAPS

CIDENT OR

1. Incident Name:	2. Operational Period: WEST	
DIXIE FIRE WEST ZONE	Date/Time From: 10/20/2021 0700 WED	Date/Time To: 10/20/2021 2100 WED
3. Objective(s):		
Management Objectives:		
<i>c j</i>		
1. Ensure firefighter and public sat	ety by using strategies and tactics, with the hi	ighest probability of success, that keeps the
fire within the existing containment lin	es and minimize the impact to the cultural, he	ritage, and natural resources.
Repair plan	e repair of fire suppression-related activities a	as specified in the Dixie Fire Suppression

3. Identify and communicate hazards and conduct actions only when risks have been mitigated to acceptable level.

4. Maintain an elevated awareness of current COVID-19 precautions and best infectious disease control measures to ensure the health of fire personnel and the public.

5. Provide safe and efficient initial attack within the current fire area or when requested by the local units.

6. Provide timely and accurate information to the public, stakeholders, cooperators and the adjacent incident management teams (East & West zones) about fire status, fire management strategies and tactics, repair efforts, and any potential fire-related safety and health concerns.

7. Maintain fiscal accountability and keep costs commensurate with values at risk.

Control Objectives:

Keep the fire within the current containment lines and maintain availability for initial attack if requested.

4. Operational Period Command Emphasis:

other resources di	rectly attributable	to the fire suppress	ion activity	nprovements. Repair or minimize damage to soil, water, and on National Forest System lands. Repair or stabilize increased, or their drainage pattern altered by suppression-
General Situational A 5. Site Safety Plan Re Approved Site Safety	quired? Yes [No X		
6. Incident Action Pla X ICS 202 X ICS 203 X ICS 204 X ICS 205 ☐ ICS 205 X ICS 205 X ICS 206	☐ ICS 207 ☐ ICS 208 ▼ ICS 220 ▼ Map/Chart	ne items checked below precast/Tides/Currents		INFECTIOUS DISEASE BULLETIN
	JIM SHULTZ	Position/Title:	PSC1(T)	Signature:
8. Approved by Incide ICS 202	ent Commander:	Name: EVANS	KUO	Signature: 10/19/2021 1900

1. Incident Name:						
DIXIE WEST						
2. Operational Period:						
Date/Time From:	Date/Time To:					
10/19/2021 0700	10/19/2021 2100					
3. Incident Commander an	d Staff					
Incident Commander	EVANS KUO					
Deputy IC	RICH HARVEY					
COVID Coordinator	KAILI MCCRAY					
Medical Unit	TYLA NORTHRUP; MARTY STRAND (T)					
Safety Officer	PAUL GAUCHAY; CLIFF MCCLURE (T)					
Information Officer	MICHAEL DAVIS; BRIAN SCOTT; KJ POLLOCK (V); KIM OBSBORN (V); MARY CERNICEK (V)					
Liaison Officer	MICHAEL FERRIS					
Human Resources	LAUREN SILVA (T)					
4. Agency/Organization R	epresentatives					
LASSEN NF	DEB BUMPUS; BEKEE HOTZE; ROBIN WALL					
PLUMAS NF	CHRIS CARLTON; MATTHEW MCGRAPH; DIANE TALIAFERRO					
USFS TRIBAL LIAISON	ARNOLD WILSON					
LASSEN COUNTY SO	DEAN GROWDON; MIKE CARNEY					
PLUMAS COUNTY SO	TODD JOHNS; CARSON WINGFIELD					
SHASTA COUNTY SO	MICHAEL JOHNSON; CALEB MACGREGOR					
CAL OES	MARK COURSON; STEVE SJOTUEDT					
CDCR	STEVE HARKNESS					
CCC	BILL JOHNSON					
CHP	IAN TROXELL					
CAL TRANS	RICK KUYKENDALL					
CAL EMSA	BRAD GATES					
PG&E	FELIX BERBENA					
CAL FIRE BTU	JOHN MESSINA					
CAL FIRE LMU	SCOTT PACKWOOD; ADAM MATTOS					
CAL FIRE TGU	DAVE RUSSEL					
COVID ADVISOR	SABRINA FLORES; KAILI MCCRAY					
LEAD RESOURCE ADVISOR	JACOB MARTIN					
5. Planning Section	I					
Chief	BRIAN ELDREDGE; JIM SHULTZ (T)					
Resources Unit	RHONDA TORONTO; VINCE CARVER					
Situation Unit	TAYLOR GRYSEN (T)					
Demob Unit	REBECCA BULLS (V)					
FBAN	TARO PUSINA (EAST ZONE)					
IMET	BEN BARTOS					
GISS						
ITSS Training Specialist	ERNIE ORTIZ; ANDREW FRESH					
6. Logistics Section	MATT NIELSEN (V)					
Chief Communications Unit	MIKE DETTORI; STEVE DODDS; LAUREL SIMOS (v) BRANDON DIEMER					
Food Unit	KATE CHAPPELL					
Food Unit Facilities Unit	DAVE BARFUS; GRAYDON BASCOM (T)					
Supply Unit						
Ground Support Unit	KAY SHURTZ; JAKE DODDS (T) JIM YOUNG; BRIAN TAYLOR					
Security Manager	MIKE KLINGENSMITH					
Ordering Manager	KRISTI REECE					
Receiving & Distr. Manager	VINCE PALANDRI					
<u> </u>						
Base Camp Manager	TAYLOR LINTON; TODD PAYNE					

7. Operations Section					
Planning Ops Chief	TYLER MONR	DE			
Field Ops Chief	JEFF SURBER;	RUSSELL LONG			
BRANCH	13				
Division/Group	SETH ALBERTS	; RUSS DEAN (T)			
BRANCH	16				
Division/Group	TOMMY MENTZER; AUSTIN WILSON (T)				
HAZARD TREE GROUP					
Division/Group	BRETT WATERS	5			
7b. Air Operations Branch					
Air Operations Branch Director	MICKEY SMITH				
8. Finance Section					
Chief	IRENE BURKHO	LDER; CONNIE MURDOCK			
Time Unit	ANN ESPINOZA				
Cost Unit	SUSAN BROWN	1			
Compensation Unit	CARLA KEMPER	N; DEB MCCLURE (T)			
Prepared by: RHONDA TORON	ITO	Signature:			

Rhonda Toronto

(V)Virtual

Position: Resource Unit Leader

Date / Time: 10/19/2021 2000



Dixie West Zone Weather Forecast



Forecast Iteration: #99 Prediction For: Wednesday Prediction Date: October 20, 2021

Name of the Fire: Dixie West Zone Unit: Lassen National Forest Incident Meteorologist: Benjamin J. Bartos Signed: Benjamin J. Bartos

Forecast Issued: Tuesday 10/19/2021 at 1900 PDT

WEATHER DISCUSSION: Intermittent rain continues today, with highest amounts on the west side of the fire and drier on the east side of the fire. This is due to rain shadowing from the Sierras. Conditions will continue to stay cool and cloudy with generally fall-like conditions. Though rain will continue, this afternoon into tonight will be a brief reprieve from heavier precipitation. Expect elevated winds in the morning to taper off in the afternoon hours. Plenty of moisture in the area will keep RH values elevated.

TODAY: Cloudy. Rain on western side of the fire with totals 0.25-0.5 inches. Rain Showers on the east side of the fire with totals up to 0.1 inches. Visibility may be reduced in rain. Wind conditions with wind and rain tapering in the afternoon.

 High Temperatures:
 Valley/Drainages: 48-55 °
 Mid-Slope (4500-5500 FT): 43-48°
 Ridges (> 5500 FT): 40-45°

 Minimum Relative Humidity:
 Valley/Drainages: 45-50%
 Mid-Slope (4500-5500 FT): 50-55%
 Ridges (> 5500 FT): 50-60%

Interior heat islands (near DP-301): Southwest winds 15-25 mph with gusts to 35 mph possible in the morning.

DIV S/U: Southwest winds 10-20 mph with gusts to 30 mph possible in the morning.

DIV W/Z: Southwest winds 10-20 mph with gusts to 30 mph possible in the morning.

DIV J/K/L: Southwest winds 15-25 mph with gusts to around 45 mph in higher elevations during the morning. Winds 15-25 mph in the afternoon.

DIV P/O/N: Southwest winds 15-25 mph with gusts to around 45 mph in higher elevations in the morning. Some sheltering due to Lassen Peak may occur. Winds 15-25 mph in the afternoon.

<u>Stability:</u> Weak inversion possible in protected valleys. Inversion break by 1200. Mixing heights will increase to around 2900 FT. <u>Chance of Precipitation:</u> 60% <u>LAL:</u> 1 <u>Transport Winds:</u>. Southwest 40-45 mph.

TONIGHT: Precipitation chances will decrease into the overnight hours and then increase in the early morning hours. Some snow possible above 6000 FT elevation. Winds will decrease overnight but not fully subside. Cloudy conditions.

 Low Temperatures:
 Valley/Drainages: 25-39°
 Mid-Slope (4500-5500 FT): 30-35°
 Ridges (>5500 FT): 25-30°

 Susanville ICP: 35-38°
 Hat Creek Spike: 36-39°
 Hat Creek Spike: 36-39°
 Ridges (> 5500 FT): >95%

Interior heat islands (near DP-301): South-Southwest winds 15-20 mph.

DIV S/U: South-Southwest winds 8-15 mph.

DIV W/Z: South-Southwest winds 12-20 mph.

DIV J/K/L: South-Southwest winds 15-20 mph.

DIV P/O: South-Southwest 12-20 mph. Some downslope enhancement may occur to 25 mph.

Stability: Weak inversion in prote	cted valleys	possibly setting up around 0400 PDT (Thursday)
Chance of Precipitation: 50%	<u>LAL:</u> 1	Transport Winds: Southwest 30-40 mph.

Extended Outlook (Thursday through Sunday): The active weather pattern will continue through the weekend. Light rain is expected again Thursday, mainly on western areas of the fire. A pattern shift and increase in weather intensity begins Friday and lasts through the weekend. Event total rainfall amounts remain uncertain, but Sunday could be the start of a significant and highly impactful event. Winds remain elevated through the extended outlook, with another round of high winds possible on Sunday.



QR code for weather obs near fire

1. Incident Name:						3.						
DIXIE FIRE WEST ZOI	NE					Branch:			Division/Group			
2. Operational Period:	WEST								SUPPR	5	SION	
Date/Time From: 10/20/2021 0700	WED		Date/Time To: 0/20/2021 210		VED	13			REPAIR	-		
4.				Operations	Personn	el						
OPERATIONS CHIEF (FIE	ELD) JEFF SI	JRBER (•	1				TYLER MONROE	E (10,	/26)	
DIVISION/GROUP SUPERVIS								1		(00)		
DIVISION/GROUP SUPERVIS	SOR SEIHA	LBERIS	6 (10/26); RUS	5 DEAN		BRANCH DIRECTOR RUSS LONG (10/26)						
5.	<u> </u>		Resou	urces Assig	ned this l	Period		<u> </u>				
Strike Team / Tas			LWD		Leader		Number Persons	Dron	Off DT /Time	Γ	Diak Lia DT /Tima	
Resource Desi HC2I LOST RIVER 10-B C-5	0		10/26	AARON VA			19	Drop Off PT./Time			Pick Up PT./Time	
*ENG3_USFS_TNF_341_E-502			10/22	LIZ DUNS			5		REEK/0700		T CREEK/2100	
ENG6 BLUFFDALE FD 693 E			10/22	DAVID BR	. ,		2		REEK/0700		T CREEK/2100	
	-30233		10/20				2		KEEN0700		TORLENZIO	
DOZ2 INGRAM E-50037			10/28	MIKE UND	Ерціі і		2			НА	T CREEK/2100	
DOZ2 NORTHSTATE E-5019	21		11/03	BRETT RIC			2	HAT CREEK/0700			HAT CREEK/2100	
DOZ2 LEPAGE E-50009	10/31	KEVIN JOH			2		REEK/0700		T CREEK/2100			
DOZ2 THOMPSON E-50190	10/31	RYAN WIL			2		REEK/0700		T CREEK/2100			
DOZ3 LESLIE HEAVY HAUL		NICK BET			2		REEK/0700		T CREEK/2100			
DOZ3 LESLIE HEAVY HAUL	10/25		IAGLIA		2		KEEK/0700	ПА	I CREEK/2100			
EXCA LEPAGE E-50234			10/24	STEFAN D					CREEK/0700 HA			
			10/31				2				T CREEK/2100	
EXCA CBKN DIRTWORKS E	-50141		10/22	WADE LOI			2				HAT CREEK/2100	
EXCA HAYDEN E-50189			10/22	WYATT HA							T CREEK/2100	
EXCA THOMPSON E-50185			10/24	LUKE MOF			2	HAT CREEK/0700			HAT CREEK/2100	
EXCA BRONSON E-50186			10/25	TORY BRE		5	2	HAT CREEK/0700		HAT CREEK/2100		
EXCA MCKELLAR E-21659			10/29	RODNEY			2	HAT CREEK/0700			T CREEK/2100	
EXCA KIRACK E-50297			10/29	MICHAEL			2	HAT CREEK/0700		HA	T CREEK/2100	
PROCESSOR SIERRA LAND	S E-50221		10/20	DUSTIN V	ALLADON	1	2	HAT CREEK/0700		HA	T CREEK/2100	
PROCESSOR WARNER E-50	0132		10/22	LOGAN TA	YLOR		1	HAT CREEK/0700		HA	T CREEK/2100	
8.				/Group Con			-		I	_		
Function	Channe		RX Frequency	N/W	RX Tone	/NAC	TX Frequer	,		.C	Mode	
	02	_	171.4750		0.0	7	164.91		146.2		A	
	TAC9 A/G SE0		154.2650 166.6000		156.7	'	154.26 166.60		156.7 0.0		A	
AIR TO GROUND	CALCOR		156.0750		156.7	7	156.00		156.7		A A	
AIR GUARD	AIRGAUF		168.6250		0.0		168.62		110.9		A	
9. Prepared By (Resource Ur		-		ved By (Pla		ction Cl)ate	Τ	Time	
RHONDA TORONTO	-			SHULTZ	-		-	1	0/19/2021	2	100	
			Controlled				// D :	I `				

ICS 204 WF (1/14)

Controlled Unclassified Information//Basic FINAL

1. Incident Name:			3.									
DIXIE FIRE WEST ZONE					Bran	ich:		Division/Grou	ıp			
2. Operational Period: WE	т							SUPPRI	=0	SION		
Date/Time From:	T	Date/Time To:			13			REPAIR	-			
10/20/2021 0700 WED		10/20/2021 210	0 W	/ED								
4.			Operations I	Personn	el							
OPERATIONS CHIEF (FIELD) JEFF	SURBER	R (10/26)			OP	ERATIONS (PLAN)		YLER MONROE	i (10/	(26)		
DIVISION/GROUP SUPERVISOR SET	ALBER	TS (10/26): RUS	S DEAN		BR	•	1	RUSS LONG (10/	26)			
		10 (10/20), 1000	0000						20)			
5.		Resou	irces Assign	ed this	Period		•					
Strike Team / Task Force / Resource Designator		LWD		Leader		Number Persons Drop Off PT./Time Pick Up PT./T				Pick Up PT./Time		
FEL1 LESLIE E-242		10/29	JOHN CRIS	БТ		1 HAT CREEK/0700 HAT CREEK/2				T CREEK/2100		
TDMP SELF LOADER WARNER E-501	96	10/25	ROBERT B	ERG		1	HAT CF	REEK/0700	HA.	T CREEK/2100		
LOG LOADER WARNER E-50134		10/22	LOGAN JAI	MERSON	1	1	HAT CF	REEK/0700	HA.	T CREEK/2100		
LOG LOADER WARNER (SLM) E-50254		10/22	RYAN FAU	LKNER		2	HAT CF	REEK/0700	HA.	T CREEK/2100		
LOG LOADER E-50279		10/26	GARRISON	I WARNE	R	1	HAT CF	REEK/0700	HA	T CREEK/2100		
LOG SELF LOADER WARNER E-50192	10/27	KIEFER CA	RTER		1	HAT CF	REEK/0700	HAT CREEK/2100				
SKIDSTER SR 13 E-50197	10/28	TED SAPP			1	HAT CF	REEK/0700	HAT CREEK/2100				
SKD1 WARNER (SLM) E-50251	10/22	DOUG WIL	LIAMS		2	HAT CF	REEK/0700	HA	T CREEK/2100			
SKD1 ORE-CAL E-50054	10/30	GRANT RO	SS		2	HAT CF	REEK/0700	HA.	T CREEK/2100			
SKD1 PARTRIDGE E-50291	10/31	MICHELLE	PARTRI	DGE	2	HAT CF	REEK/0700	HA	T CREEK/2100			
MAST BRANCH ENT E-50245		10/27	DAVE BUN	KER		2	HAT CF	REEK/0700	HA.	T CREEK/2100		
CHIP T1 - WARNER E-50304		11/01	LOGAN			2	HAT CREEK/0700			T CREEK/2100		
WTS3 ULTIMATE OFFROAD E-50100		10/20	DANIEL FA	RRIS		1 HAT CI		CREEK/0700 HA		T CREEK/2100		
UTV AND TRAILER E-50201			RUSS LON	G	HAT		HAT CF	IAT CREEK/0700 HA		T CREEK/2100		
UTV AND TRAILER E-50202			RUSS LON	G		HAT CREEK/07		REEK/0700	700 HAT CREEK/2100			
TFLD O-50144.62		10/22	GABRIEL C	KEEFE		1 HAT		REEK/0700	HA.	T CREEK/2100		
TFLD O-50316		10/24	BRIAN STE	ARNS		1	HAT CREEK/0700		HA.	T CREEK/2100		
HEQB O-50318		10/23	WESLEY LO	ORIX		1	HAT CF	REEK/0700	HA	T CREEK/2100		
									_			
8.		Division	/Group Com	municat	ion Sun	nmary						
Function Char		RX Frequency	N/W	RX Tone	/NAC	TX Frequer	ncy N/W	TX Tone/NA	C	Mode		
COMMAND 02		171.4750		0.0		164.91		146.2		A		
TACTICAL TAC		154.2650		156.	7	154.26		156.7		A		
AIR TO GROUND A/G S		166.6000		0.0		166.60		0.0		A		
TACTICAL CALC		156.0750		156.	7	156.07) 156.7		A		
AIR GUARD AIRGA	URD	168.6250		0.0		168.62	250	110.9	10.9 A			
9. Prepared By (Resource Unit Leader)		Approv	ved By (Plan	ning Se	ction Cl	nief)	D	ate		Time		
RHONDA TORONTO		JIM	SHULTZ				1	0/19/2021	2	100		

ICS 204 WF (1/14)

Controlled Unclassified Information//Basic FINAL

1. Incident Name:						3.	<u>,,,,,,,,,,,,,,,,,,,,,,,,,,,,,,,,,,,,,</u>					
DIXIE FIRE WEST ZONE	Ξ					Bran	ch:		Division/Grou	р		
2. Operational Period:	WEST									-001		
Date/Time From: 10/20/2021 0700 W	'ED		e/Time To /2021 21	-	/ED	13			SUPPRESSION REPAIR 13			
4.	I			Operations I	Personnel	I						
OPERATIONS CHIEF (FIEL	D) JEFF SU	JRBER (10/2	6)			OPERATIONS CHIEF TYLER MONROE (10/26)						
DIVISION/GROUP SUPERVISO		REDTS (10)	(26). DI 10			(PLANNING) BRANCH DIRECTOR RUSS LONG (10/26)						
DIVISION/GROUP SUPERVISC		_DEK13 (10/	20), KUC	55 DEAN		DRA		JUK		20)		
5.			Reso	urces Assign	ned this Po	eriod						
Strike Team / Task Resource Desigr			LWD		Leader		Number Persons	Dr	op Off PT./Time	Bick	Up PT./Time	
HEQB (T) O-50402	lator		11/01	KELLY DO							REEK/2100	
HEQB (T) 0-50403			11/01	BRIAN LUIP					CREEK/0700		REEK/2100	
FMOD A&E TREE 0-50105				PARKER H					CREEK/0700		REEK/2100	
			10/21		-							
EMPF O-50371									CREEK/0700	_	REEK/2100	
EMPF O-50372							1	HAT CREEK/0700 HAT			REEK/2100	
EMPF O-50373	/IPF O-50373 10/28 JUSTIN SN						1 HAT CREEK/0700 HAT C				REEK/2100	
EMTF O-50305	0-50305 10/24 BRANDON				HENNER		1	HAT (CREEK/0700	HAT CI	REEK/2100	
AEMF O-50345 10/25				BLAKE GIL			1	HAT (CREEK/0700	HAT CI	REEK/2100	
EMTF O-50354	TF O-50354 10/31 MORG				JOYCE		1	HAT (CREEK/0700	HAT CI	REEK/2100	
EMTB O-50203	203 10/20 JAMIE STRA				ANDWITZ	-	1	HAT (CREEK/0700	HAT CI	REEK/2100	
AMBU REMSA MEDIC 10 O-50243 10/31 AARON					ARTINI		2	HAT (CREEK/0700	HAT CI	REEK/2100	
6. Control Operations/Work As	signments											
Repair existing dozer and landscape.	I hand line	s to the st	andard	s in the app	proved re	epair p	olan to mir	nimize	e the long term	impact	s on the	
7. Special Instructions:												
*Resources identified for REMSA Medic 10 ambula Coordinate with REAFs o	ance locat n repair s	andards a	ind proj	ect prioritie		ocated	d with Haz	ard T	ree Group.			
SOFR Lobato roaming SI	≺ 13, SR ′	6 and Ha	zard Ir	ee Group.								
8.			Divisio	n/Group Com	municatio	on Sum	mary					
Function	Channe	RX F	requency	y N/W	RX Tone/N	NAC	TX Frequer	ncy N/\	N TX Tone/NA	c	Mode	
COMMAND	02		171.4750)	0.0		164.91	25	146.2		А	
TACTICAL	TAC9		154.2650)	156.7		154.26	50	156.7		А	
AIR TO GROUND	A/G SEC	;	166.6000)	0.0		166.60	00	0.0		А	
TACTICAL	CALCOR	D	156.0750)	156.7		156.07	50	156.7		А	
AIR GUARD	AIRGAUR	D	168.6250)	0.0		168.62	50	110.9		А	
9. Prepared By (Resource Unit	Leader)		Appro	oved By (Plan	nning Sect	tion Ch	hief)		Date	Tim	ne	
RHONDA TORONTO			JIM	SHULTZ					10/19/2021	2100		
ICS 204 WF (1/14)		Co	ontrolled	d Unclassifie	ed Inforn	nation	//Basic				Page 3 of 3	

1. Incident Name:							3.						
DIXIE FIRE WEST ZON	NE						Bran	ich:		Division/Group			
2. Operational Period:		WEST								SUPPRESSION			
Date/Time From:	_		Da	ate/Time To:				16		REPAIR 16			
	10/20/2021 2100 WED												
4.					Operations	Personn							
OPERATIONS CHIEF (FIE		OPERATIONS CHIEF TYLER MONROE (PLANNING)				(10/	26)						
DIVISION/GROUP SUPERVIS	SOR T		NTZEI	R (10/26)									
	A	AUSTIN WII	SON	(10/20) (T)									
5				Resou	irces Assig	ned this	Period		_				
Strike Team / Tas Resource Des				LWD		Leader		Number Persons		o Off PT./Time		Pick Up PT./Time	
BUTTE LAKE	-								ICP /07	700	ICP	/2100	
*ENG4 J3 CONTRACTING E	-21589)		10/20	CHAD AN	DERSON		3	ICP /07	700	ICP/2100		
FMOD PACIFIC RIDGELINE	O-5019	97		10/29	AARON A	DAMS		2	ICP /07	700	ICP	/2100	
FMOD CHARLIE FALLERS C	-50196	6		10/30	ТАСОМА	MANUEL		2	ICP /07	700	ICP/2100		
EMPF O-50303		10/26	DAVID TA	NNEHILL		1	ICP /07	700	ICP/2100				
EMTF O-50304				10/27	JIMMY ST	RACK		1	ICP /07	700	ICP/2100		
10 ROAD									ICP /07	700	ICP/2100		
MAST ANDREWS / STONY C		10/25	ALEX GIL	BEST		2	ICP /07	700	ICP	/2100			
CHIP BAYWORTH TRIMMING E-50211				11/07	TOMM WO	ORTH (C/	S 21)	3	ICP /07	700	ICP/2100		
SILVER LAKE									ICP /07	700	ICP/2100		
ENG6 FIRE CONTROL RESC	DURCE	ES E-50151		10/21	IAN FUCH	S		3	ICP /07	700	ICP	/2100	
DOZ2 RESTAD GENERAL E-	-50025	i		10/25	JUSTIN T	JFTS		2	ICP /07	700	ICP	ICP/2100	
*DOZ2 SONNY MOORE E-50	0003			10/27	DAGAN S	ANDERS		2	ICP /07	700	ICP/2100		
EXCA MCKELLAR E-50143				10/21	RIVER WO	DODS		2	ICP /07	700	ICP/2100		
EXCA RESTAD E-50188				10/25	LEVI MAL	NER		2	ICP /0700		ICP/2100		
EXCA DEAN INNOVATIONS	E-502	275		10/29	LOREN KI	EENY		1	ICP /0700		ICP/2100		
GRD VENTANA FORESTRY	E-500	017		10/26	СНИСК Н	ARRIS		2	ICP /07	700	ICP	/2100	
GRD LEPAGE COMPANY E	-50018	3		10/26	JUSTIN C	OONTZ		2	ICP /07	700	ICP	/2100	
8.	•			Division	/Group Cor	nmunica	ion Sun	nmary					
Function	(Channel	R	X Frequency	N/W	RX Tone	/NAC	TX Freque	ncy N/W	TX Tone/NA	С	Mode	
COMMAND		03		171.4750		0.0		164.9′	125	131.8		A	
COMMAND		04		171.4750		0.0		164.91		136.5		A	
TACTICAL		TAC 10		154.2950		156.		154.29		156.7		A	
AIR TO GROUND		VG SEC		166.6000		0.0		166.60	000	0.0		A	
TACTICAL		ALCORD	_	156.0750		156.7		156.07		156.7		A	
AIR GUARD		RGUARD		168.6250		0.0		168.62		110.9	╷┤	A 	
9. Prepared By (Resource Ur	nit Lea	aer)			ved By (Pla	nning Se	ction Ch	niet)		Date		Time	
RHONDA TORONTO					SHULTZ				1	0/19/2021	2'	100	
ICS 204 WF (1/14)			(Controlled	Unclassif	ied Info	mation	//Basic				Page 1 of 4	

FINAL

DIXIE FIRE WEST ZONE Branch: Division/Group 2. Operational Period: WEST 16 SUPPRESSION REPAIR 16 Date/Time From: 10/20/2021 0700 Date/Time To: 10/20/2021 2100 He 16 SUPPRESSION REPAIR 16 4. Operations Personnel OPERATIONS CHIEF (FIELD) JEFF SURBER (10/26) OPERATIONS CHIEF (FIELD) TYLER MONROE (10/26) IVISION/GROUP SUPERVISOR TOMMY MENTZER (10/26) OPERATIONS CHIEF (PLANNING) TYLER MONROE (10/26) IVISION/GROUP SUPERVISOR TOMMY MENTZER (10/26) OPERATIONS CHIEF (PLANNING) TYLER MONROE (10/26) Strike Team / Task Force / Resource Designator LWD Leader Number Persons Drop Off PT./Time GRD BILLY WYCOFF E-50035 (C/S 16) 10/29 LARRY OWEN 2 ICP /0700 ICP/2100 MAST DIVERSIFIED E-50019 10/25 SCOTT VALASCO 1 ICP /0700 ICP/2100 MAST DIVERSIFIED E-50020 10/25 SERVANDO MELENDREZ 1 ICP /0700 ICP/2100	3.				
Date/Time From: 10/20/2021 0700 Date/Time To: 10/20/2021 2100 Date/Time To: 10/20/2021 2100 MED SUPPRESSION REPAIR 16 4. Operations Personnel OPERATIONS CHIEF (FIELD) JEFF SURBER (10/26) AUSTIN WILSON (10/20) (T) OPERATIONS CHIEF (PLANNING) TYLER MONROE (10/26) DIVISION/GROUP SUPERVISOR TOMMY MENTZER (10/26) AUSTIN WILSON (10/20) (T) OPERATIONS CHIEF (PLANNING) TYLER MONROE (10/26) DIVISION/GROUP SUPERVISOR TOMMY MENTZER (10/26) AUSTIN WILSON (10/20) (T) OPERATIONS CHIEF (PLANNING) TYLER MONROE (10/26) 5. Resources Assigned this Period Drop Off PT./Time Pick Up PT./Time GRD BILLY WYCOFF E-50035 (C/S 16) 10/29 LARRY OWEN 2 ICP /0700 ICP/2100 MAST DIVERSIFIED E-50019 10/25 SCOTT VALASCO 1 ICP /0700 ICP/2100	Branch: Division/Group	Division/Group			
Date/Time From: 10/20/2021 0700 Date/Time To: 10/20/2021 2100 Date/Time To: 10/20/2021 2100 MED SUPPRESSION REPAIR 16 4. Operations Personnel OPERATIONS CHIEF (FIELD) JEFF SURBER (10/26) AUSTIN WILSON (10/20) (T) OPERATIONS CHIEF (PLANNING) TYLER MONROE (10/26) DIVISION/GROUP SUPERVISOR TOMMY MENTZER (10/26) AUSTIN WILSON (10/20) (T) OPERATIONS CHIEF (PLANNING) TYLER MONROE (10/26) DIVISION/GROUP SUPERVISOR TOMMY MENTZER (10/26) AUSTIN WILSON (10/20) (T) OPERATIONS CHIEF (PLANNING) TYLER MONROE (10/26) 5. Resources Assigned this Period Drop Off PT./Time Pick Up PT./Time GRD BILLY WYCOFF E-50035 (C/S 16) 10/29 LARRY OWEN 2 ICP /0700 ICP/2100 MAST DIVERSIFIED E-50019 10/25 SCOTT VALASCO 1 ICP /0700 ICP/2100	WEST	L			
10/20/2021 0700 WED 10/20/2021 2100 WED Descriptions 4. Operations Personnel OPERATIONS CHIEF (FIELD) JEFF SURBER (10/26) OPERATIONS CHIEF (PLANNING) TYLER MONROE (10/26) DIVISION/GROUP SUPERVISOR TOMMY MENTZER (10/26) AUSTIN WILSON (10/20) (T) OPERAtions Period Provide this Period 5. Resources Assigned this Period Drop Off PT./Time Pick Up PT./Time GRD BILLY WYCOFF E-50035 (C/S 16) 10/29 LARRY OWEN 2 ICP /0700 ICP/2100 MAST DIVERSIFIED E-50020 10/25 SERVANDO MELENDREZ 1 ICP /0700 ICP/2100					
Operations personner OPERATIONS CHIEF (FIELD) JEFF SURBER (10/26) OPERATIONS CHIEF (FIELD) TYLER MONROE (10/26) DIVISION/GROUP SUPERVISOR TOMMY MENTZER (10/26) OPERATIONS CHIEF (PLANNING) TYLER MONROE (10/26) DIVISION/GROUP SUPERVISOR TOMMY MENTZER (10/26) OPERATIONS CHIEF (PLANNING) TYLER MONROE (10/26) DIVISION/GROUP SUPERVISOR TOMMY MENTZER (10/26) Number Provide (10/26) Provide (10/26) 5. Resources Assigned this Period Eader Number Persons Drop Off PT./Time Pick Up PT./Time GRD BILLY WYCOFF E-50035 (C/S 16) 10/29 LARRY OWEN 2 ICP /0700 ICP/2100 MAST DIVERSIFIED E-50019 10/25 SCOTT VALASCO 1 ICP /0700 ICP/2100 MAST DIVERSIFIED E-50020 10/25 SERVANDO MELENDREZ 1 ICP /0700 ICP/2100		REPAIR TO			
DIVISION/GROUP SUPERVISORTOMMY MENTZER (10/26) AUSTIN WILSON (10/20) (T)(PLANNING)5.Resources Assigned this PeriodStrike Team / Task Force / Resource DesignatorLWDLeaderNumber PersonsDrop Off PT./TimePick Up PT./TimeGRD BILLY WYCOFF E-50035 (C/S 16)10/29LARRY OWEN2ICP /0700ICP/2100MAST DIVERSIFIED E-5001910/25SCOTT VALASCO1ICP /0700ICP/2100MAST DIVERSIFIED E-5002010/25SERVANDO MELENDREZ1ICP /0700ICP/2100	Operations Personnel				
DIVISION/GROUP SUPERVISORTOMMY MENTZER (10/26) AUSTIN WILSON (10/20) (T)Image: Comparison of the second					
AUSTIN WILSON (10/20) (T) Fesources Assigned this Period Strike Team / Task Force / Resource Designator LWD Leader Number Persons Drop Off PT./Time Pick Up PT./Tim GRD BILLY WYCOFF E-50035 (C/S 16) 10/29 LARRY OWEN 2 ICP /0700 ICP/2100 MAST DIVERSIFIED E-50019 10/25 SCOTT VALASCO 1 ICP /0700 ICP/2100 MAST DIVERSIFIED E-50020 10/25 SERVANDO MELENDREZ 1 ICP /0700 ICP/2100					
Resources Assigned this PeriodStrike Team / Task Force / Resource DesignatorLWDLeaderNumber PersonsDrop Off PT./TimePick Up PT./TimeGRD BILLY WYCOFF E-50035 (C/S 16)10/29LARRY OWEN2ICP /0700ICP/2100MAST DIVERSIFIED E-5001910/25SCOTT VALASCO1ICP /0700ICP/2100MAST DIVERSIFIED E-5002010/25SERVANDO MELENDREZ1ICP /0700ICP/2100					
Resource DesignatorLWDLeaderPersonsDrop Off PT./TimePick Up PT./TimeGRD BILLY WYCOFF E-50035 (C/S 16)10/29LARRY OWEN2ICP /0700ICP/2100MAST DIVERSIFIED E-5001910/25SCOTT VALASCO1ICP /0700ICP/2100MAST DIVERSIFIED E-5002010/25SERVANDO MELENDREZ1ICP /0700ICP/2100	Resources Assigned this Period				
GRD BILLY WYCOFF E-50035 (C/S 16) 10/29 LARRY OWEN 2 ICP /0700 ICP/2100 MAST DIVERSIFIED E-50019 10/25 SCOTT VALASCO 1 ICP /0700 ICP/2100 MAST DIVERSIFIED E-50020 10/25 SERVANDO MELENDREZ 1 ICP /0700 ICP/2100					
MAST DIVERSIFIED E-5001910/25SCOTT VALASCO1ICP /0700ICP/2100MAST DIVERSIFIED E-5002010/25SERVANDO MELENDREZ1ICP /0700ICP/2100		21./Time			
MAST DIVERSIFIED E-50020 10/25 SERVANDO MELENDREZ 1 ICP /0700 ICP/2100					
		ICP/2100			
CHIP T1 C T S VENTURES E-50312 11/01 MO NIEVES 3 ICP /0700 ICP/2100					
DUMP TRUCK DEANS E-21691 10/29 NICK ROPKINS 1 ICP /0700 ICP/2100					
DUMP TRUCK DEANS E-21692 10/29 AARON COATES 1 ICP /0700 ICP/2100					
DUMP TRUCK E-50285 10/29 JAMES MARTELLO 1 ICP /0700 ICP/2100					
EXCA BRAD INGRAM E-50026 (C/S 18,19) 10/31 DREW GANGBIN 2 ICP /0700 ICP/2100	I/S 18,19) 10/31 DREW GANGBIN 2 ICP /0700 ICP/2100				
WTS2 HOMESTYLE E-21333 10/20 CRAIG TEMPLETON 1 ICP /0700 ICP/2100	10/20 CRAIG TEMPLETON 1 ICP /0700 ICP/2100				
HEQB (T) O-50421 11/02 CODY TURNER 1 ICP /0700 ICP/2100	11/02 CODY TURNER 1 ICP /0700 ICP/2100				
HEQB O-50420 11/02 DUSTIN BLAIR 1 ICP /0700 ICP/2100	11/02 DUSTIN BLAIR 1 ICP /0700 ICP/2100				
BOGARD ICP/2100 ICP/2100	ICP/2100	ICP/2100			
EXCA BUD GARMAN E-50022 10/22 ANTHONY MCEMY 2 ICP /0700 ICP/2100	10/22 ANTHONY MCEMY 2 ICP /0700 ICP/2100	ICP/2100			
EXCA LE PAGE E-50145 11/03 JEREMIAH GHILOTTI 2 ICP /0700 ICP/2100	11/03 JEREMIAH GHILOTTI 2 ICP /0700 ICP/2100	ICP/2100			
HEQB O-50317 10/24 ALBERT SAVAGE 1 ICP /0700 ICP/2100	10/24 ALBERT SAVAGE 1 ICP /0700 ICP/2100	ICP/2100			
CHILDS MEADOW ICP/2100	ICP/0700 ICP/2100				
8. Division/Group Communication Summary	Division/Group Communication Summary				
Function Channel RX Frequency N/W RX Tone/NAC TX Frequency N/W TX Tone/NAC Mode	Channel RX Frequency N/W RX Tone/NAC TX Frequency N/W TX Tone/NAC M	lode			
COMMAND 03 171.4750 0.0 164.9125 131.8 A	03 171.4750 0.0 164.9125 131.8	A			
COMMAND 04 171.4750 0.0 164.9125 136.5 A	04 171.4750 0.0 164.9125 136.5	A			
TACTICAL TAC 10 154.2950 156.7 154.2950 156.7 A	TAC 10 154.2950 156.7 154.2950 156.7 1	A			
AIR TO GROUND A/G SEC 166.6000 0.0 166.6000 0.0 A					
TACTICAL CALCORD 156.0750 156.7 156.0750 156.7 A					
AIR GUARDAIRGUARD168.62500.0168.6250110.9A9. Prepared By (Resource Unit Leader)Approved By (Planning Section Chief)DateTime		A			
RHONDA TORONTO JIM SHULTZ 10/19/2021 2100 ICS 204 WF (1/14) Controlled Unclassified Information//Basic Page 2 or		ao 0 -1 1			

1. Incident Name:						3.					
DIXIE FIRE WEST ZON	NE					Bran	nch:		Division/Grou	ıp	
2. Operational Period:	WEST								SUPPRI	=0	SION
Date/Time From: 10/20/2021 0700	WED		Date/Time To: 0/20/2021 2100) W	/ED	16			REPAIR 16		
4.				Operations	Personn	el					
OPERATIONS CHIEF (FIE	ELD) JEFF S						TYLER MONROE	(10/2	26)		
					(PLAN	NING)					
DIVISION/GROUP SUPERVIS			ER (10/26) N (10/20) (T)								
5.		I WILCO		rces Assigr	od this	Poriod					
Strike Team / Tas	sk Force /		Resou	ICES ASSIGI		renou	Number	1		1	
Resource Desi	gnator		LWD		Leader		Persons	Drop	Off PT./Time	F	Pick Up PT./Time
HC2I NV SLIDE MOUNTAIN	C-50020		10/23	JOSHUA N	HIGGIN	S	18	ICP /07	'00	ICP/	/2100
HC2I GFP ENTERPRISES C	-50024		10/26	JESSE SZA	ABO		20	ICP /07	00	ICP/	/2100
HC2 PACIFIC COAST C-5000	03		10/26	UBALDO V	ARGAS		20	ICP /07	/00	ICP/	/2100
MAST T & S DVBE E-20099			10/22	TRAYSYN	WALTJE	N	2	ICP /07	/00	ICP/	/2100
MAST SHUMAS FIRE E-500	21		10/27	LEROY BU	NNEL		1	ICP /07	/00	ICP/	/2100
EXCA SOUTHWEST E-21554	10/21	MARK BYN	1AN		2	ICP /07	/00	ICP/2100			
EXCA COCKRELL E-50118	10/24	DUSTIN JC	NES		2	ICP /07	'00	ICP/2100			
EXCA BLACK OPERATIONS	10/24	MIKE SHEI	١K		2	ICP /07	/00	ICP/	/2100		
EXCA LONESTAR ENTERPR	10/24	TRAVIS SH	IORT		2	ICP /07	/00	ICP/	/2100		
EXCA CLAYTON GRAHAM E	10/25	RICHARD I	BORST		2	ICP /07	/00	ICP/	/2100		
EXCA MCFADDEN CONSTR		0265	10/27	JUSTIN ME			1	ICP /07	700		/2100
EXCA DIG IT CONSTRUCTIO			10/28	NATHAN H		<u>,</u>	2	ICP /07			/2100
EXCA SOUTHWEST E-50142			10/28	JAKE STU			2	ICP /07			/2100
EXCA KIT CONTRACTING			10/28	JOSEPH P						ICP/2100	
								ICP /0700			
EXCA DEAN INNOVATIONS	E-50286		10/29	SAM HUSK			2	ICP /0700		ICP/2100	
EXCA RK & SON E-50292			10/29	TYE SCOT			2	ICP /07			/2100
EXC2 JOE AND ROCKY LLC	E-50264		10/24	TOM VANE			2	ICP /07			/2100
TFLD O-50339			10/26	HECTOR H	IERNANI	DEZ	1	ICP /07	/00	ICP/	/2100
8.			Division/	Group Com	municat	ion Sun	nmary				
Function	Channe	el F	RX Frequency	N/W	RX Tone	/NAC	TX Freque	ncy N/W	TX Tone/NA	с	Mode
COMMAND	03		171.4750		0.0		164.91	25	131.8		A
COMMAND	04		171.4750		0.0		164.91	25	136.5		A
TACTICAL	TAC 10)	154.2950		156.	7	154.29	950	156.7		A
AIR TO GROUND	A/G SE		166.6000		0.0		166.60		0.0	\square	A
TACTICAL	CALCOF		156.0750		156.		156.07				A
AIR GUARD	AIRGUA	۲D	168.6250		0.0		168.62		110.9		
9. Prepared By (Resource Ur	int Leader)			ved By (Plar	ming Se	ction Cl	nier)		Date		Time
RHONDA TORONTO					a al 1::- (:			1	0/19/2021	21	00 Dago 2 of 4

ICS 204 WF (1/14)

Controlled Unclassified Information//Basic FINAL

1. Incident Name:							3.					
DIXIE FIRE WEST ZON	١E						Bran	ch:		Division/Grou	р	
2. Operational Period:	1	WEST								SUPPRE	-55	
Date/Time From: 10/20/2021 0700	WED		Date/Ti 10/20/20			'ED		16		REPAIR		-
4.				(Operations	Personn	el					
OPERATIONS CHIEF (FIE	LD) JI	EFF SURBEF	R (10/26)				OPE	ERATIONS ((PLAN		TYLER MONROE	(10/2	6)
DIVISION/GROUP SUPERVIS			[768 (10	/26)				(FLAN	NING)			
		USTIN WILS		,								
5.	1			Resou	Irces Assigr	ed this	Period					
Strike Team / Tas Resource Desi				WD		Leader		Number Persons		op Off PT./Time	D	ick Up PT./Time
TFLD 0-50351.11	gnator			0/26	JOEL WEL			1	ICP /0	-	ICP/2	•
HEQB O-50319			1	0/23	TYLER KUI	KEN		1	ICP /0	0700	ICP/2	2100
MEDIC TEAM IBARRA				0/22	ESTEBAN			2	ICP /0	0700	ICP/2	
AMBU CPR E-50268				0/25	BRITNY PC			2	ICP /0		ICP/2	
21 ROAD									ICP /0		ICP/2	
HC2 PATRICK ENVIRONMEN		-50021	1	0/23	JOSH CHIL	FS		20	ICP /0		ICP/2	
FMOD SWEDBERG 0-50071	-			0/25	RICK SHOL	-		20	ICP /0		ICP/2	
UTV AND TRAILER E-50203				0/20	AUSTIN WI	-			ICP /0		ICP/2	
UTV AND TRAILER E-50205					AUSTIN WI				ICP /0		ICP/2	
OZ MEDIC TEAM E-50242			1	0/31	ROBERT F			2	ICP /0		ICP/2	
EMTF 0-50370				0/31				2	ICP /0		ICP/2	
EMTF O-50368	F 500	250		0/28	CARL JOY			1	ICP /0		ICP/2	
AMBU BLS FREMONT CNTY			10	0/21	KAITLIN MO	KELVE	Ŷ	2	ICP /0	1700	ICP/2	2100
6. Control Operations/Work A	•									. (I		
Repair existing dozer ar landscape.	id nar	nd lines to	ine stan	idards	in the app	proved	repair p	Dian to mir	nimize	e the long term	Impa	icts on the
7. Special Instructions:												
SOFR Lobato roaming SR 13, SR 16 and Hazard Tree Group. Co priorities. REMSA Medic 10 ambulance located at DP-262. Medic identified for IA.												
8.			D	ivision	/Group Com	municat	ion Sum	nmary				
Function	C	Channel	RX Fre	quency	N/W	RX Tone	/NAC	TX Frequer	ncy N/V	V TX Tone/NAG	2	Mode
COMMAND		03	17	1.4750		0.0		164.91	25	131.8		А
COMMAND		04	17	1.4750		0.0		164.91	25	136.5		A
TACTICAL		TAC 10		4.2950		156.		154.29		156.7		А
AIR TO GROUND		VG SEC		6.6000		0.0		166.60		0.0		A
				6.0750 8.6250		156.	(156.07		156.7		A
AIR GUARD 9. Prepared By (Resource Un		RGUARD	16	8.6250 Approv	ved By (Plar	0.0 nina Se	ction Ch	168.62		110.9 Date	_ _	A
RHONDA TORONTO		,			SHULTZ			,		10/19/2021	210	
ICS 204 WF (1/14)			Cont		Unclassifi	ed Infor	mation	//Basic			1210	Page 4 of 4

1. Incident Name:			Controlled			3.					
DIXIE FIRE WEST ZOI	NE					Bran	ich:		Division/Grou	р	
2. Operational Period:	WEST								WESTW		
Date/Time From: 10/20/2021 0700	WED		Date/Time To: 0/20/2021 210		VED		18		VVESTV	00	DFSK
4.	I			Operations	Personn	el					
OPERATIONS CHIEF (FIE	ELD) JEFF SU	JRBER (•					TYLER MONROE	(10/26	3)
DIVISION/GROUP SUPERVIS				70			(PLAN	NING)			
DIVISION/GROOF SUPERVIS	SOR BERONI			9							
5.			Resou	ırces Assigı	ned this	Period		<u> </u>			
Strike Team / Tas Resource Des			LWD		Leader		Number Persons	Dro	p Off PT./Time	Die	ck Up PT./Time
HEQB O-120	ignator		10/27	DORUS	Leader		1	ICP/07		ICP/2	
DOZ2 DUNLAP FARMS FSF	P E 220		10/27	VANGOIDS		EN	1	ICP/07		ICP/2	100
DOZ2 LENAHANS WATER F			10/27	JIM DUNLA			2	ICP/07		ICP/2	
	ON L-04		10/27		-11				00		
EXCA WARNER ENTERPRIS			10/27	GARY WA			1	ICP/07	200	ICP/2	100
EXCA WARNER ENTERPRIS			10/27	BILL NELS				ICP/07		ICP/2	
EXCA MOORE FSR E-83	DE FORE-/I		10/27	DILLON M					00		100
EXCA MOORE 777 FSR E-1	60			SONNY M				ICP/07	200	ICP/2	100
SKD1 WARNER FSR E-178	69		10/27	SHANE EV					00		100
SKD1 WARNER FSR E-178			10/27	SHANE EV	ANS		1				
GRD TRG EQUIPMENT SE		F 445	10/07	STEPHENI			1	ICP/07	200	ICP/2	100
GRD TRG EQUIPMENT SE	KVICES FSK	E-115	10/27	SIEPHENI	IE GREG				00		100
	05		4.0/07				ICP/0700			100	
WTT1 LUCE FARMS FSR E-		- 400	10/27	JERRY LUCE DON DUNLAP			1			ICP/2	
WTT1 VIEWLAND CONTRAC		-109	10/27				1	ICP/07		ICP/2	
WTT1 KAELUM SAGE FSR	E-107		10/27	KYLE TOB			1	ICP/07		ICP/2100 ICP/2100	
WTS1 HOLMES FSR E-106			10/27	MICHAELS			1	ICP/07		ICP/2100 ICP/2100	
WTT2 AAA EQUIPMENT FS			10/27	SCOTT HA			1				
WTT2 FIRE SUPPORT UNLI			10/27	GABRIEL F	ROMO		2	ICP/07	00	ICP/2	100
6. Control Operations/Work	Assignments:										
8.			Division	/Group Com	nmunicat	ion Sun	nmarv				
Function	Channel		RX Frequency		RX Tone		TX Frequer	ncy N/W	/ TX Tone/NA	c	Mode
COMMAND	CMD 1		170.4125		123.0	0	165.96	•	123.0		A
TACTICAL	TAC 12		168.0500		123.0	0	168.05	500	123.0		A
AIR TO GROUND	A/G SEC		166.6000		0.0		166.60	000	0.0		А
TACTICAL	CALCORI)	156.0750		156.	7	156.07	750	156.7		А
AIR GUARD	AIRGUAR	D	168.6250		0.0		168.62		110.9		Α
9. Prepared By (Resource U	nit Leader)		Approv	ved By (Plar	nning Se	ction Cl	nief)		Date	Ti	me
RHONDA TORONTO				SHULTZ				1	0/19/2021	210	
ICS 204 WF (1/14)			Controlled	Unclassifi	ed Infor	matior	n//Basic				Page 1 of 2

1. Incident Name:					3.				
DIXIE FIRE WEST ZONE					Bran	ich:	Di	vision/Group)
2. Operational Period:	WEST						w l	FSTW	DOD FSR
Date/Time From: 10/20/2021 0700 WE	D	Date/Tii 10/20/20		WED		18			
4.	I		Opera	tions Personn	el				
OPERATIONS CHIEF (FIELD)	JEFF SURI	BER (10/26)			OPI	ERATIONS CHIEF (PLANNING)		R MONROE (10/26)
DIVISION/GROUP SUPERVISOR			SR 0-79			(FLANNING)	′ 		
6. Control Operations/Work Ass	ignments:			I			1		
Task: Implement Fire Supp Purpose: Repair damage th End State: Ensure Division	nat occured	during fir	e suppress			d in the Fire Su	ippres	sion Repai	r Plan.
7. Special Instructions:									
Resources are managed by	y CALFIRE	i.							
8.		Di	ivision/Grou	p Communica	tion Sun	mary			
Function	Channel	-	uency N/W	RX Tone		TX Frequency N/	w -	TX Tone/NAC	Mode
COMMAND	CMD 1).4125	123.		165.9625	··	123.0	A
TACTICAL	TAC 12		3.0500	123.		168.0500		123.0	A
AIR TO GROUND	A/G SEC		5.6000 5.6000	0.0		166.6000	_	0.0	A
TACTICAL	CALCORD		6.0750	156.		156.0750	+	156.7	A
	AIRGUARD		3.6250	0.0		168.6250	+	110.9	A
9. Prepared By (Resource Unit L				y (Planning Se			Date		Time
RHONDA TORONTO			JIM SHULT				10/19/2	2021	2100
ICS 204 WF (1/14)		Cont		assified Info	rmation	//Basic	10/19/	2021	Page 2 of 2
103 204 WF (1/14)		Conti			mation	,, Dasie			rage 2 01 2

FINAL

1. Incident Name:						3.					
DIXIE FIRE WEST ZOI	NE					Bran	ch:		Division/Grou	р	
2. Operational Period:	W	EST							HAZARI	סד ר	cc
Date/Time From:		- T	Date/Time To:						GROUP	ЛК	EE
10/20/2021 0700	WED		10/20/2021 210	0 V	/ED						
4.				Operations	Personn						
OPERATIONS CHIEF (L	INE) JEF	F SURBEF	R 10/26			OPI	ERATIONS (PLAN)		YLER MONROE	(10/26)	
DIVISION/GROUP SUPERVIS	SOR BRI	TT WATE	RS 10/26					-,			
5.			Resou	urces Assign	ned this	Period					
Strike Team / Tas Resource Desi			LWD		Leader		Number Persons	Drop	Off PT./Time	Pick	Up PT./Time
*ENG3 LNF 331 E-50288	gnater		10/25	MATT MAS			5	ICP/070		ICP/210	
*ENG6 PINETOP BRUSH 11	E-50313		10/26	DARRELL	CRAIG		3	ICP/070	00	ICP/210	00
LOG PROCESSOR WARNER			10/31	JODY KER			1	ICP/070		ICP/210	
LOG PROCESSOR ROBINS			10/25	NICK LORE			2	ICP/070	00	ICP/210	
DOZ3 DAVIS E-50008			10/24	PAYTON D	AVIS		2	ICP/070	00	ICP/210	00
EXCA TIMBER MANAGEMEN	NT E-50	307	10/31	ROBERT S	OLI		2	ICP/070	00	ICP/210	00
SKD1 PATHFINDER 01 SKD	1 PVT E	-20956	10/26	DAVID EIS	ENBEIS	6	2	ICP/070	00	ICP/210	00
SKD1 WARNER ENTERPRIS	SES E-502	278	10/29	JAMES VA	UGHN		1	ICP/070	00	ICP/210	00
LOG LOADER WARNER 2251	L E-501	55	11/01	BOBBY AL	LEN		2	ICP/070	00	ICP/210	00
LOG LOADER ROBINSON E	NT E-216	89	10/27	RICK SCH	MAUS		1 ICP/0700		ICP/210	00	
LOG LOADER MCKELLAR TREE E-50283 10/28			JONAH MARRISSE		TTE	2 ICP/0700		00	ICP/210	00	
LOG TRUCK ROBINSON ENT E-21671 10/25			MIKE CROWDER			1 ICP/0700		00	ICP/210	00	
LOG TRUCK ROBINSON EN	T E-2167	2	10/25	JIM SPENC	Е		1 ICP/0700		00	ICP/210	00
FEL1 WARNER E-50068			10/31	WAYNE GI	BBS		1 ICP/0700		00	ICP/210	00
FMOD TIMBERSMITH O-507	106 (R&R	22-23)	11/06	DANIEL W	ADER		2	ICP/0700		ICP/2100	
FMOD TIMBERSMITH O-507	120		10/24	ROBERT M	IADDEN		2	ICP/070	00	ICP/2100	
WTT2 PIERCE FIRE 4 E-203	363		10/26	ART MEEC	HAM		2	ICP/070	00	ICP/210	00
			I				1				
8.			Division	/Group Com	municat	ion Sun	nmary				
Function	Cha	annel	RX Frequency	N/W	RX Tone	/NAC	TX Freque	ncy N/W TX Tone/NA			Mode
COMMAND	(01	171.4750		0.0		164.91	25	110.9		А
COMMAND	(03	171.4750		0.0		164.91	25	131.8		А
TACTICAL	TA	C 11	154.2875		156.	7	154.28	375	156.7		А
AIR TO GROUND	A/G	SEC	166.6000		0.0		166.60	000	0.0		А
TACTICAL	CAL	CORD	156.0750		156.	7	156.07	'50	156.7		А
AIR GUARD	AIRG	UARD	168.6250		0.0		168.62	250	110.9		А
9. Prepared By (Resource Ur	nit Leade	r)	Appro	ved By (Plar	nning Se	ction Cł	nief)	D	ate Time		le
VINCE CARVER			JIM	SHULTZ				1(10/19/2021 2100		
ICS 204 WF (1/14)			Controlled	Unclassifi	ed Info	mation	//Basic				Page 1 of 2

1. Incident Name:					3.				
DIXIE FIRE WEST ZONE					Brand	ch:		Division/Grou	р
2. Operational Period:	WEST							HAZARI	
Date/Time From: 10/20/2021 0700 WEI	,	Date/Time To: 10/20/2021 210		'ED				GROUP	
4.			Operations I	Personn	el				
OPERATIONS CHIEF (LINE)	JEFF SURB					RATIONS		TYLER MONROE	(10/26)
						(PLAN	NING)		
DIVISION/GROUP SUPERVISOR	BRETT WAT	TERS 10/26							
5.	I	Resou	urces Assign	ed this	Period		<u>'</u>		
Strike Team / Task Fo Resource Designat		LWD		Leader		Number Persons	Dro	p Off PT./Time	Pick Up PT./Time
HEQB O-50401		11/01	SAMUEL B	OWEN		1	ICP/07	00	ICP/2100
SOFR (T) O-50391		10/29	ROBERT LO	OBATO		1	ICP/07	/00	ICP/2100
EMTF O-50306		10/25	SHANEL G	OLEMAN	1	1	ICP/07	700	ICP/2100
EMTF O-50369		10/25	BORIS BOT	CHEV		1	ICP/07	00	ICP/2100
AMBU MEDIC 57 E-50208		11/01	JASON DEI	ISO		2	ICP/07	/00	ICP/2100
6. Control Operations/Work Assi	gnments:								
Use equipment and fallers t	o mitigate l	hazard trees or	n the count	y road	A21 an	d Canyon	Dam	boat launch.	
7. Special Instructions:									
*Resources identified for IA. Utilize engine modules for any traffic control needs. Coordinate with REAFs on repair standards and project priorities. REMSA Medic 10 ambulance located at DP-262. Medic 57 ambulance located with Hazard Tree Group. SOFR Lobato roaming SR 13, SR 16 and Hazard Tree Group.									
8.		Division	n/Group Com	municat	ion Sum			1	
Function	Channel	RX Frequency		RX Tone	/NAC	TX Frequer			
COMMAND	01	171.4750		0.0		164.91		110.9	A
COMMAND	03	171.4750		0.0		164.91		131.8	A
TACTICAL	TAC 11	154.2875		156.	7	154.28		156.7	A
AIR TO GROUND	A/G SEC	166.6000		0.0		166.60		0.0	A
	CALCORD	156.0750		156.	7	156.07		156.7	A
	AIRGUARD	168.6250		0.0		168.62		110.9	A
9. Prepared By (Resource Unit Lo	eader)	Appro	ved By (Plan	ning Se	ction Ch	ief)	I	Date	Time
VINCE CARVER			SHULTZ				1	10/19/2021	2100
ICS 204 WF (1/14)		Controlled	Unclassifie FINA		mation	//Basic			Page 2 of 2

1. Incident Name:				Unclassing		3.					
DIXIE FIRE WEST ZONE						Brancl	h:		Division/Grou	р	
2. Operational Period:	WEST								RESOU		
Date/Time From: 10/20/2021 0700 WB	≣D		Time To: 2021 210		'ED				ADVISO		
4.				Operations I	Personn	el					
OPERATIONS CHIEF (FIELD	D) JEFF SI	JRBER (10/26	6)	-		OPEF	RATIONS ((PLAN		YLER MONROE	(10/26)	
		ARTIN O-210	42 (10/2/	1)			(FLAN				
			42 (10/2-	*)							
5.			Reso	urces Assign	ed this l	Period					
Strike Team / Task I Resource Design			LWD		Leader		Number Persons	Drop	Off PT./Time	Pick l	Jp PT./Time
ARCH O-21044			10/24	ADAM SEG	ROVES		1	ICP/070	0	ICP/2100)
ARCH O-50365			10/25	TYLER D A	LLEN		1	ICP/070	0	ICP/2100)
REAF O-50374			10/25	DAVID IMM	EKER		1	ICP/070	0	ICP/2100)
REAF O-50377			10/27	JESSE MER	RRIFIEL	C	1	ICP/070	0	ICP/2100)
REAF O-50392			10/29	CARSON H	UBAUE	२	1	ICP/070	0	ICP/2100)
REAF O-20759			11/07	DANIEL CL	UCK (R	&R 18-24)	1	ICP/070	0	ICP/2100)
READ O-21083			11/03	MONICA LO	DMAHUK	LUH	1	ICP/070	0	ICP/2100)
THSP O-50169			10/24	BRENNA M	CHRIST	FENSEN	1	HAT CR	REEK/0700	HAT CRI	EEK/2100
FFT2 O-50123			10/20	CERENA B	REWEN	(T)	1	ICP/070	0	ICP/2100)
FFT2 O-50000			10/23	BRODERIC	K DEAN	GELIS	1	ICP/070	0	ICP/2100)
6. Control Operations/Work As	signments	:					1	1			
7. Chariel Instruction of											
7. Special Instructions: Use Communications Plar		5) to conta		and TELD		ontorin	a/looving		ctivo aroac		
	1 (103 20	5) 10 COMa			s when	rentenn	gneaving	Jiespe	clive aleas.		
8.											
	Channe			/Group Com			-	NI/A/	TX Tara (NA)	<u>, </u>	Mada
Function COMMAND	Channe		requency		RX Tone		TX Frequer	ICY IN/VV	TX Tone/NAC	,	Mode
TACTICAL											
LOGISTICS											
AIR TO GROUND											
9. Prepared By (Resource Unit	Leader)	I	Appro	ved By (Plan	ning Se	ction Chie	ef)	Da	ate	Time	•
VINCE CARVER			JIM	SHULTZ				10)/19/2021	2100	
ICS 204 WF (1/14)		Co	ntrolled	Unclassifie FINA		mation//	Basic				Page 1 of 1

ATIO Control Total	Incident Name and Incident EAST & WEST ZONES/ DIXIE C/ General Remarks, Safety No TRACK ALL DIPSITE LOC TRACK ALL DROP LOCAT AII GPS DATA TO BE COLL	AllONO SOM					-							
Incident NumberStartupStartupCutoffStundent NumberOperational Flexol - DateAST Service07147746714631617461746100 <th>Incident Name and Incident EAST & WEST ZONES/ DIXIE C/ General Remarks, Safety No TRACK ALL DIPSITE LOC TRACK ALL DROP LOCAT AII GPS DATA TO BE COLL</th> <th>+ Number</th> <th></th> <th></th> <th></th> <th></th> <th>180</th> <th>0</th> <th>Tuesday</th> <th>, October 19,</th> <th>2021</th> <th>West Ope</th> <th>rational East</th> <th>Operational</th>	Incident Name and Incident EAST & WEST ZONES/ DIXIE C/ General Remarks, Safety No TRACK ALL DIPSITE LOC TRACK ALL DROP LOCAT AII GPS DATA TO BE COLL	+ Number					180	0	Tuesday	, October 19,	2021	West Ope	rational East	Operational
AST & WEST ZONES/ DIXIE CA-BTU-003026 018 7146 7816 1846 (Susanville) Wednesday. October 20.2021 General Remarks Sately Montos, Hazarka, Montos, Hazarka, TAS PORTANDRS POEIDE Terack KLL DRSUTE LOCATIONS / NUMBER OF DIPS / SALLONS PAREN. TRACK ALL DRSUTE LOCATIONS / NUMBER OF DIPS / SALLONS PAREN. TRACK ALL DRSUTE LOCATIONS / NUMBER OF DIPS / SALLONS PAREN. TRACK ALL DRSUTE LOCATIONS / NUMBER OF DIPS / SALLONS PAREN. TRACK ALL DRSUTE LOCATIONS / NUMBER OF DIPORTAL Wednesday. Cortober 20.201 All GPS DAT 7D BE COLLECTED IN DEGREES. DETOMM MULTES PORMAT. All GPS DAT 7D BE COLLECTED IN DEGREES. DETOMM MULTES PORMAT. Monnator requerers brown of Restant / Foam / Apent with 300 of Vietnews, Bodies of Vietne, East monnator requerers brown of Restant / Foam / Apent with 300 of Vietnews, Bodies of Vietne, East monnator requerers proving a Major Parenter monnator requerer proving a Major Parenter monnator requerers proving a 123.7250 Mator FM Rest Aurian (Lineor) Net All Carent monnator monnator requerers proving a 127.4250 Not All Carent monnator requerers monnator requerers proving a 123.7250 Mator FM East Aurian (Lineor) Not All Carent monnator requerers monnator reducted a 156.0760 Not FM Rest Aurian (Lineor) 107.7250 Not All Carent monnator requerers monnator reducted a 156.0750 Not All Carent monnator rea	EAST & WEST ZONES/ DIXIE C/ General Remarks, Safety No TRACK ALL DIPSITE LOC TRACK ALL DROP LOCAT AII GPS DATA TO BE COLL AII GPS DATA TO BE COLL		Sunrise	Startup	Cutoff	Sunset	Shutd	uwo	Operati	- Deriod -	Date	Period T	_	Period Times
Generatics Safety Notes, Hizzerds, Air Operations Special Equipment, etc. TRACK ALL DIPSITE LOCATIONS / NUMBER OF DIPS / GALLONS TAKEN. TRACK ALL DIPSITE LOCATIONS / NUMBER OF DIPS / GALLONS TAKEN. TRACK ALL DROP-LOCATIONS / NUMBER OF DIPS / GALLONS TAKEN. TRACK ALL DROP-LOCATIONS / NUMBER OF DIPS / GALLONS TAKEN. TRACK ALL DROP-LOCATIONS / NUMBER OF DAROWS / MALENCIAL Susanuil reliables West zon NoT Axis Not Axis <th>General Remarks, Safety No TRACK ALL DIPSITE LOC TRACK ALL DROP LOCAT All GPS DATA TO BE COLL</th> <th>A-BTU-009205</th> <th>0718</th> <th>0748</th> <th>1746</th> <th>1816</th> <th>1846 (Sus</th> <th>anville)</th> <th>Wednesd.</th> <th>ay, October 2</th> <th>0,2021</th> <th>- 0070</th> <th> _</th> <th>0700 - 1900</th>	General Remarks, Safety No TRACK ALL DIPSITE LOC TRACK ALL DROP LOCAT All GPS DATA TO BE COLL	A-BTU-009205	0718	0748	1746	1816	1846 (Sus	anville)	Wednesd.	ay, October 2	0,2021	- 0070	_	0700 - 1900
TAXCK ALL DPESITE LOCATIONS / NUMBER OF DIRS / GALLONS DROPED AI REAL DROP LOCATIONS / NUMBER OF DALLONS DROPED AI REAL DROPE COLLECTED IN DEGREES. DECIMAL MINITS PCNM. 49° 22.55 Radues: NIMA AVOID Aerial Application of Retarcant / Fean / Agent within 300 of Wateways. Bodies of Water. etc. Information / Team / Agent at Droped With Team / Agent within 300 of Wateways. Bodies of Water. etc. Information / Team / Agent at Droped With Team / T / T / T / T / T / T / T / T / T /	TRACK ALL DIPSITE LOC TRACK ALL DROP LOCAT All GPS DATA TO BE COLL	tes, Hazards, Air	Operations	Special E	quipment, e	itc.	Susanville	Helibase	WEST ZONE		AM:	Rescu	le Ship Infor	nation
TRACK ALL DROP LOCATIONS / NUMBER OF DROPE/ All OFS DATA TO BE COLLECTED IN DEGREES. DECIMAL MINUTES FORMAT. Hittel: NOTAR: Notation All OFS DATA TO BE COLLECTED IN DEGREES. DECIMAL MINUTES FORMAT. All OFS DATA TO BE COLLECTED IN DEGREES. DECIMAL MINUTES FORMAT. Existion Notation Existion Notation All OFS Dapped Virbin These Areas Immediately Volv the ADDs and a Map Desiming The Area. All Data Transmission: Lat / Long Estimated Virbine / Coll and a Desiming The Area. Notation Notatin Notation Notation </td <td>TRACK ALL DROP LOCAT All GPS DATA TO BE COLL</td> <td>CATIONS / NUMBE</td> <td>ER OF DIPS</td> <td>/ GALLOI</td> <td>NS TAKEN.</td> <td></td> <td>40° 22.58'</td> <td>120° 34.65'</td> <td>Radius:</td> <td></td> <td></td> <td></td> <td>West</td> <td>East</td>	TRACK ALL DROP LOCAT All GPS DATA TO BE COLL	CATIONS / NUMBE	ER OF DIPS	/ GALLOI	NS TAKEN .		40° 22.58'	120° 34.65'	Radius:				West	East
All GPS DATA TO BE COLLECTED IN DEGREES. DECIMAL MINUTES FORMAT. Frequency. Frequency. Frequency. Frequency. Main a VOID Areial option of waterwayer for the Algo and Provider, etc. All Algo and Sear is Dropeed Withm These Areas Immediately Nonty the Algo. Not Waterwayer for the Algo. Not Main.	All GPS DATA TO BE COLL	IONS / NUMBER (JF DROPS /	' GALLON	S DROPPEI	0			Altitude:	NO TFR		Name	H-14/ H-16	353SH Short Haul
AVOID Aerial Application or Retardant / Foam / Agent within 30° of Wateways, Bodies of Water, etc. EAST ZONE Mathematication or Retardant / Foam / Agent within 30° of Water, etc. Celaradari / Foam / Agent within 30° of Water, etc. Celaradari / Foam / Agent within 30° of Water, etc. Celaradari / Foam / Agent within 30° of Water, etc. EAST ZONE EAST ZONE EAST ZONE EAST ZONE Notability and the application of Retardant / Foam / Application and requency below to contact SIC Dist Numerication of Retardant / Foam / Application and requency below to contact SIC Dist Numerication and requency below to contact SIC Numerication and requency below to contact SIC Numerication and requency below to contact SIC Dist Numerication and requency below to contact SIC Dist Numerication and requency below to contact SIC Numerication and requency and requency and recalized in the following time of a set Nimble Libra Contract SIC Dist Nimerication and requency and recalized in the following time of a set Nimble of SiC		ECTED IN DEGRE	ES, DECIM	AL MINUT	ES FORMA	Ŀ.			Frequency:			Phone	(530) 242-3210	(530) 257-5575
teradmit / Foam / agent is Dropped Writin Trees Areas Immediately Notify, the Area.Iso the Area is Induced: Induced: The Area.Iso the Area: No TRXIso the Area: Tore: TXTXTXTXTXIso the Area: TXAri Tarce: TXTXTXTXTXAri Tarce: TXTXTXTXTXAri Tarce: TXTXTXTXTXAri Tarce: TXTXTXTXTX<	AVOID Aerial Application of Retard.	'ant / Foam / Agent wit	hin 300' of Waı	terways, Boa	lies of Water, e	tc.			EAST ZONE			Make/Model	AirBus 125	ASTAR
Information: Lat / Long. Estimated Number of Galions and a Map Dataling The Area.A littude: NO TFRIs the West Command frequency below to contact SICNo TexUse the West Command frequency below to contact SICA littude: Command frequency below to contact SICUse the West Command frequency below to contact SICA littude: Command frequency below to contact SICArriant TotaciaIs the West Command frequency below to contact SICAn FrequenciesArriant SICArriant SICArriant SICArriant SICArriant SICArriant SICArriant SICArriant SICArriant SICArriantsTTArriantsTTArriantsTTArriant SICArriant SICArriant SICArriant SICArriant SICArriant SICArriant SICArriant SICTArriant SICArriant SICArriant SICArriant SICArriant SICTArriant SICArriant SICArriant SICArriant SICArriant SICArriant SICArriant SICArriant SIC <t< td=""><td>If Retardant / Foam / Agent is Dropped Wi</td><td>thin These Areas Imm</td><td>sdiately Notify.</td><td>the AOBD ai</td><td>nd Provide the</td><td>Following</td><td></td><td></td><td>Radius:</td><td></td><td></td><td>Location</td><td>Redding</td><td>CALDOR</td></t<>	If Retardant / Foam / Agent is Dropped Wi	thin These Areas Imm	sdiately Notify.	the AOBD ai	nd Provide the	Following			Radius:			Location	Redding	CALDOR
Lee the West Command frequency below to contact SIFCFiguencyFiguencyCrider All All All All All All All All All Al	Information: Lat / Long, Es.	timated Number of Ga	lons and a Ma	p Detailing 1	he Area.				Altitude:	NO TFR		Request P	rocedure for The	se Aircraft:
Order All Aircraft through Sueanville SIFCCorder All Aircraft through Sueanville SIFCAirt Aircraft through Sueanville SIFCNEXTotal Aircraft through Sueanville SIFCAirt Aircraft through Sueanville SIFCNEXTOTATIONSHELIBASES)Airt Aircraft through Sueanville SIFCAirT actionsIGS 9875Airt ToneAirt ToneAirt ToneAirt ToneAirt ToneTXTXAirt Texters165.9875TXTONE-(EAST COMMUNICATIONSHILAirt TextersTAMFrequenciesRXTONEAirt Texters165.9875165.9875TXTXAirt TextersTXTXTXTXAirt Texters165.9875165.9875166.9600TXTXAirt Texter VingTXTXTXTXAirt Texter VingTXTXTXAirt Texter VingTXTXTXTXAirt Texter VingTXTXTXTXAi	Use the West	Command frequency	below to con	tact SIFC					Frequency:			Incic	tent Communic:	ttions
MEST ZONE-(WEST COMMUNICATIONSHELIBASES)EAST ZONE-(EAST COMMUNICATIONSHELIBASES)FequenciesRXTONE (AST ZONE-(MEST COMMUNICATIONSHELIBASES)Arit TacticsRXToneTXToneAn/FMFequenciesRXToneTXArit Tactics165.9875166.9875166.9875166.9875166.9875167.900127.4250169.1000AritArit Riki Riki Riki Riki Riki Riki Riki Ri	Order	r All Aircraft through	Susanville SI	FC					http://tfr.	^f aa.gov/tfr2/lis	t.html	See Medi	cal Plan For Ad	litional Info
	WEST ZONE-(I	WEST COMMUNIC	ATIONS/HE	ELIBASES	(EAS	T ZONE-(EAS	T COMMUN	ICATIONS	S/HELIBAS	ES)	
Air Tactics 165.9875 165.9875 165.9875 165.9875 165.9875 165.9875 127.4250 127.4250 127.4250 127.4250 127.4250 127.4250 129.1000 169.1000			Ť		Tone	AM / FM	Freque	ncies	RX	Tone		×	Tone	AM / FM
AirAir Fixed Wing TFx 125.1750 125.1750 125.1750 125.1750 125.1750 169.1000		375	165.9	875		FΜ	East Air/Air (Link∈	(p€	127.4250		127.4	4250		AM
Air/Arrender Wing 123.7250 123.7250 123.7250 123.7250 123.7250 123.7250 163.6000 165.6000 165.6000 165.6000 165.000 165.000 165.000 165.0750 150.750 1		750	125.1	750		AM	East Air/Ground		169.1000		169.	1000		FΜ
		250	123.7	250		AM	East Command		151.3550	103.5	159.	3000	107.2	FM
		000	166.6	000		FM								
		200	168.3	500		FM	CALCORD - Med.	ical	156.0750	156.7 (6)	156.(J750	156.7 (6)	FM
$ \begin{array}{ c c c c c c c c c c c c c c c c c c c$			159.3	000	107.2	FM	AIRGUARD - Emer	gency Only	168.6250		168.6	3250	110.9 (1)	FM
			156.0	750	156.7 (6)	FM								
Type Make/Model Helibase Avail Start FAA # Type Make/Model Helibase Avail Start 3 Bell 407 Reno 0800 0830 Recon A-20014 N20PF (512) 2 Bell 212HP Quincy 0800 0830 1 3 Bell 407 Reno 0800 0830 Recon A-20014 N20PF (512) 2 Bell 212HP Quincy 0800 0830		250	168.6	250	110.9 (1)	FΜ								
Type Make/Model Helibase Avail Start Remarks FAA # Type Make/Model Helibase Avail Start 3 Bell 407 Reno 0800 0830 Recon A-20014 N20PF (512) 2 Bell 212HP Quincy 0800 0830 1 3 Bell 407 Reno 0800 0830 Recon A-20014 N20PF (512) 2 Bell 212HP Quincy 0800 0830														
Type Make/Model Helibase Avail Start Remarks FAA # Type Make/Model Helibase Avail Start 1 3 Bell 407 Reno 0800 0830 Recon A-20014 N20PF (512) 2 Bell 212HP Quincy 0800 0830 1 3 Bell 407 Reno 0800 0830 Recon A-20014 N20PF (512) 2 Bell 212HP Quincy 0800 0830														
0 3 Bell 407 Reno 0800 0830 Recon A-20014 N20PF (512) 2 Bell 212HP Quincy 0800 0830 1 1 1 1 1 1 1 1 1	Type		Avail	Start	Remá	ırks	FAA #	Type	Make/Model		Avail	Start	Remarks	ırks
	3	Reno	0800		Recon A-200	14	N20PF (512)	2	Bell 212HP	Quincy	0800		Std/Longline A-20081	A-20081
				T										

		West Zone				East Zone	
Position	Name	Phone	Email	Position	Name	Phone	Email
AOBD	Mickey Smith	(435) 260-8521	<u>michelle</u> smith@firenet.gov	AOBD	Mike Kerrigan	(716) 957-4705	<u>mike kerrigan@firenet.gov</u>
HMGB	Jeremy Stocks	(530) 249-9932	jstocks@blm.gov	HEBM	Branden Martin	(530) 927-7336	branden.martin@usda.gov
Prepared By: Mickey Smith	lickey Smith		Position/Title: AOBD			Signature:	
Page 1 of 1 "Who':	Page 1 of 1 "Who's more foolish? The fool or the fool who follows him? - Obi Wan Kanobi	vs him? - Obi Wan Kanobi		Date/Time: 10/19/2021 @ 1800	/2021 @ 1800		

			INCIDEN	H	RADIO COMMUNICATIONS PLAN (ICS 205) Controlled Unclassified Information//Basic	ATIONS formation/	BLAN (IC)	S 205)			
1. Incident Name:	Name:		2. Date/T	e/Time Prepared:		3. Ope	3. Operational Period: WEST	WEST			
DIXIE FII	RE WES	DIXIE FIRE WEST ZONE	Date:	10/19/2021			Date/Time From:		Date	Date/Time To:	
			Time:	1200		1	10/20/2021 0700	WED	10/20	10/20/2021 2100	WEI
4. Basic Radio Channel Use:	adio Chan	inel Use:									
L	ť		Channel			2		^ ⊢	Mede		
Group	5 #	Function	Name/Trunked Radio	Assignment	RX Freq	Tone/NAC	TX Freq	Tone/NAC	(A,D, or M)	Remarks	arks
			System Talkgroup								

			Time:	1200		01	10/20/2021 0700	WED	10/2	10/20/2021 2100 WED
4. Basic Radio Channel Use:	dio Char	nnel Use:								
Zone Group	# #	Function	Channel Name/Trunked Radio System Talkgroup	Assignment	RX Freq	RX Tone/NAC	TX Freq	TX Tone/NAC	Mode (A,D, or M)	Remarks
	10	COMMAND	DYER	ALL BR/DIV	171.4750	0.0	164.9125	110.9	A	USFS DYER MTN ADMIN
	02	COMMAND	TURNER	ALL BR/DIV	171.4750	0.0	164.9125	146.2	А	USFS TURNER MTN ADMIN
	03	COMMAND	W PROSPECT	ALL BR/DIV	171.4750	0.0	164.9125	131.8	А	USFS WEST PROSPECT ADMIN
	04	COMMAND	ANTELOPE	ALL BR/DIV	171.4750	0.0	164.9125	136.5	A	USFS ANTELOPE MTN ADMIN
	90	COMMAND	BLANK							
	07	COMMAND	BLANK							
	08	COMMAND	BLANK							
	05	COMMAND	BLANK							
	ი	TACTICAL	TAC 9	DIV J/K/L/N/O/P	154.2650	156.7	154.2650	156.7	A	VFIRE22
	10	TACTICAL	TAC 10	BR 13/16 REPAIR	154.2950	156.7	154.2950	156.7	A	VFIRE23
	11	TACTICAL	TAC 11	DIV S/U/W/Z	154.2875	156.7	154.2875	156.7	A	VFIRE25
	12	TACTICAL	TAC 12	ALL BR 18	168.0500	123.0	168.0500	123.0	A	NIFC TAC1
	13	AIR TO GROUND	A/G PRI	ALL BR/DIV	165.9875	0.0	165.9875	0.0	A	FIRE SPECIFIC AIR/GRN
	14	AIR TO GROUND	A/G SEC	ALL BR/DIV	166.6000	0.0	166.6000	0.0	A	FIRE SPECIFIC AIR/GRN
	15	AIR TO GROUND	CALCORD	ALL BR/DIV	156.0750	156.7	156.0750	156.7	A	MEDIVAC
	16	AIR GUARD	AIRGUARD	ALL BR/DIV	168.6250	CSQ	168.6250	110.9	A	EMERGENCY ONLY
5. Special Instructions:	nstructio	Suc:								
6. Prepared By	1 By	(Communicati	(Communications Unit Leader)	Name: BRANDON DIEMER	EMER			Signature:		
ICS 205				IAP Page			Ŭ	Date/Time: 10/1	10/19/2021 1200	

Page 1 of 1

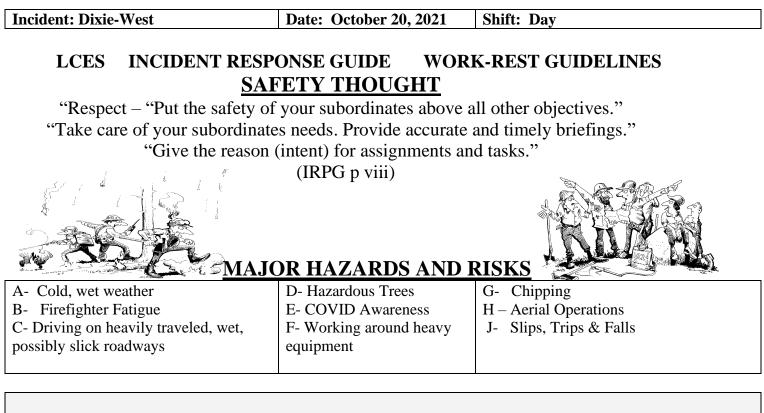
Controlled Unclassified Information//Basic FINAL





SAFETY MESSAGE SAFETY IS OUR FIRST PRIORITY

Fire fighter safety comes first on every fire, every time



THINK------SAFETY-----FIRST Recognize Potential Hazards Ahead of Time!

Step Back Think Organize Proceed



The cornerstone of safety is to take time to assess the job and its environment. In order to encourage this principle, please consider using the **"STOP"** acronym to act as a reminder to pursue all jobs in a safe manner.

Safety Officers-
Paul Gauchay, Cliff McClure, Bob Laboto

DIXIE FIRE WEST ZONE

COVID TESTING AND PROCEDURES

COVID-19 Advisors

Sabrina Flores - (575) 491-4848 Shannon Downey - (541) 414-7557 Kaili McCray - (208) 830-7842

ALL Federal employees and federal contractors agree to be tested for COVID-19 prior to incident check-in, demob and when relieving personnel for crew swaps; regardless of vaccination status. Personnel experiencing COVID-19 symptoms or personnel with confirmed exposure will be tested.

COVID TESTING:

Step 1: Scan QR Code and fill out form

Step 2: Go to testing center

- Eagle Lake Ranger Station, 477-050 Eagle Lake Rd [06:00-22:00]
- Hat Creek Spike, Hat Creek [06:00-21:00]



COVID SYMPTOMS & SIGNS

- Muscle Aches
- Chills
- Temp >100°F
- Loss of taste or smell
- Headache
- Vomiting
- Difficulty breathing
- Fatigue
- Sore Throat
- Cough
- Shortness of breath

If severe, call 911 &/o MEDL



Federal employees are required to be fully vaccinated prior to Nov 22, 2021. For a list of nearby clinics offering vaccines, email <u>sabrina.flores@usda.gov</u>.

DIXIE WEST PHONE LIST

CHECK IN	925-532-5493
DMOB	279-203-4451
COMMUNICATIONS	279-203-4449

FINANCE		279-203-4453
COMP CLAIMS		279-203-4435
LEAD READ	JAKE MARTIN	530-260-6288

POSITION		NAME	CELL PHONE
	COMM	AND	
Incident Commander	Evans	Kuo	208-830-6169
Deputy Incident Commander	Rich	Harvey	775-508-8110
Liaison Officer	Mike	Ferris	971-420-6286
Safety Officer Type 1	Paul	Gauchay	801 361-6448
Safety Officer Type 1 (T)	Cliff	McClure	605-441-2412
COVID Coordinator	Kaili	McCray	208-830-7842
Medical Unit Leader	Tyla	Northrup	435-979-5285
Public Information Officer Type 1	Michael	Davis	505-350-6767
Public Information Officer Type 1 (V)	Kathy	Pollock	801-558-8016
Public Information Officer Type 1 (V)	Kim	Osborn	801-710-3664
Public Information Officer Type 1 (V)	Mary	Cernicek	307-413-2481
Human Resource Specialist (T)	Lauren	Silva	707-529-8098
	OPERA	TIONS	
Operations Section Chief Type 1	Jeff	Surber	775-722-9173
Operations Section Chief Type 1	Tyler	Monroe	435-979-4409
Operations Branch Director	Russ	Long	202-281-7671
Air Operations Brach Director	Mickey	Smith	435-260-8521
Division Supervisor	Seth	Alberts	308-215-0425
Division Supervisor	Brett	Waters	702-279-5288
Division Supervisor	Tommy	Mentzer	541-561-4933
	PLA	VS	
Planning Section Chief Type 1	Brian	Eldredge	208-869-6362
Planning Section Chief Type 1 (T)	Jim	Shultz	208-608-4810
IT Support Specialist	Ernie	Ortiz	208-850-5839
IT Support Specialist	Andrew	Fresh	801-599-5286
Situation Unit Leader (T)	Taylor	Grysen	616-780-3336
Training Specialist (V)	Matthew	Nielsen	801-388-6961
Demob Unit Leader	Vince	Carver	279-203-4451
Resource Unit Leader	Rhonda	Toronto	208-869-5907

POSITION	Ν	IAME	CELL PHONE
Logistics Section Chief Type 1	Mike	Dettori	208-731-3617
Logistics Section Chief Type 1	Laurel	Simos	208-336-2329
Logistics Section Chief Type 1	Steve	Dodds	435-590-2327
Communications Unit Leader	Brandon	Diemer	208-841-8329
Facilities Unit Leader	Dave	Barfuss	435-979-1500
FACL(T)/Base Camp Manager	Taylor	Linton	435-691-1071
Ground Support Unit Leader	Jim	Young	928-710-1651
Ordering Manager	Kristi	Reece	425-239-2209
Supply Unit Leader	Kay	Shurtz	801-809-2834
Supply Unit Leader (T)	Jake	Dodds	435-327-1962
	FINANCE		
Finance Section Chief Type 1	Irene	Burkholder	775-685-9376

Human Resources Message Sherry Neal or Lauren Silva



Watch Out Situations

- 7. Resentment and anger occur due to communications not being linked.
- 8. Making assumptions without having a solid anchor point or facts may lead to unsafe confrontations and inappropriate behavior.
- 9. Teamwork goes downhill with lack of fairness, equity, dignity, or respect and fire can blow up from the bottom of the line to the top.
- 10. Attempting to intimidate someone by assaulting their personal space or pointing fingers may lead them to backfire in fear.
- 11. Unburned fuel between two individuals may lead to catastrophic event.
- 12. Avoidance of the main issue by being distracted may lead to a surprise confrontation that catches you from behind.



Sherry Neal HRSP 801-791-0044 Lauren Silva HRSP(T) 707-529-8098

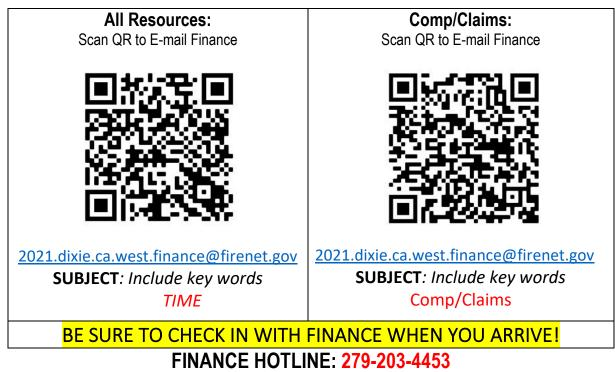
FINANCE MESSAGE

Finance is now accepting electronic submission of CTR's and Shift Tickets via email/scan to:

2021.dixie.ca.west.finance@firenet.gov

How to E-mail documents: scan the QR code below email your scanned documents

NOTE: YOUR DOCUMENTATION MUST BE AN ATTACHMENT, AND NOT EMBEDDED IN BODY OF THE EMAIL



COMP CLAIMS HOTLINE: 279-203-4435

The following resources please come see Finance:

Personnel	Equipment Time (C	ONTRACT/COOP)
Time (FEDERAL/COOP/AD)		
O-20759 CLUCK, Daniel	O-50197 Pacific Ridgeline	E-21265 Xtreme Wildland
O-21627 PIERRE, John	C-50003 Pacific Coast	E50247, 50281 Warner Enterprises
O-50169 CHARLIE FALLERS	E ? Black Operations, LLC	E-50221 Sierra Land Management
	E ? Paramedics Unlimited	E-50311 Lightning Emergency Svc
	E-50311 2C Land & Timber Mgmt	E-50004 Restad General Engineering

Incident Replacement vs. Claim for Loss or Damage

Incident Replacement Supply Unit: Examples: Broken chain, air filters, directed by the DIVS to leave hose on the line; go to Supply who will either order the part or issue an S# for replacement.

Lost or damaged items: Examples: Chainsaw burned up, saw bar is damaged, non-cache radio antenna damaged; go to Finance Comp Claims and file a report.

Dixie - West									
TENTATIVE DEMOB LIST									
Request #	Resource Name	Item Code							
	10/20/2021								
C-50004	WILLAMETTE VALLEY	HC2							
E-20020	NORTH STATE	WT							
E-20067	DOZ2								
E-20724	-20724 WELBORN FIRE								
E-20091	ADAMES	DOZ							
E-50090	DIG IT CONSTRUCTION	EXCA							
E-50092	G&J	WT							
E-50003	SONNY MOORE	DOZ							
E-50099	NORTH STATE	WT							
E-50148	ENG6 PVT FIRE TRAX	ENG6							
E-50149	A1 FIRESTORM	ENG6							
E-50163	J3 CONTRACTING	ENG5							
E-50208.2	MORALES, TONY	EMTP							
E-50214	PHR_ENT WTS2	WTS2							
E-50253	USFS HUMBOLDT	ENG6							
E-50257	PACIFIC OASIS	ENG6							
E-50260	ENG3 USFS HTF 312	ENG3							
0-50292	TREICH, ADAM R	DIVS							
	10/21/2021								
E-21333	HOMESTYLE WATER TENDIN	WTS2							
E-21589	J3 CONTRACTING	ENG4							
E-50073.4	COLE, MICHAEL	EMTP							
E-50100	ULTIMATE OFF ROAD	WTS3							
E-50255	BLUFFDALE CITY FD	ENG6							
0-50123	BREWEN, CERENA	FFT2							
0-50203	STRANDWITZ, JAMIE	EMTB							
0-50293	WILSON, AUSTIN B	DIVS							
O-50308	QUINN, DANIEL J	SEC1							
0-50327	LEONARD, JENNIFER	ARCH							
	10/22/2021								
E-21469	ROUGH COUNTRY	RES							
E-50143	EXCA MCKELLAR	EXCA							
E-50151	FIRE CONTROL RESOURCES	ENG6							
0-50105	A&E TREE	FMOD							
O-50352	BAUER, TRISHA	THSP							
0-50351.80	SCHICK, JESSICA J	PIOF							
	AIR TRAVELERS								
Please con	Please contact DEMOB >72hrs before demob date:								
2021	.dixie.ca.west.demob@firenet	t.gov							

VIRTUAL DEMOB PROCESS will be virtual for all resources.

Step 1: Feds and Fed contractors are to obtain a COVID-19 test <u>within 72hrs prior</u> to DEMOB.

Step 2: Return all accountable property (i.e., radios, supplies, etc.) to the COMS Unit and/or SUPPLY at Hat Creek or ICP.

Step 3: ALL NON-LOCAL VEHICHLES that have been off pavement must go through WEED WASH at: 1620 Riverside Dr. Susanville, CA prior to demobilizing.

Step 4: Finalize all CTRs and Shift Tickets and complete any other required Finance demobilization item(s). For **FINANCE** questions: call **279-203-4435** or email **2021.dixie.ca.west.finance@firenet.gov. Step 5:** Deliver Unit Logs, Performance Evaluations and other documentation to the Documentation Unit at the ICP. If you are unable to check-out at the ICP, arrange with your supervisor to deliver your documentation to the Documentation Unit.

Step 6: After you have completed the applicable previous Steps, use the QR code to complete the demob process.

The Demobilization Unit will not demobilize you from the incident until it has received completed virtual Demobilization Form. For DEMOB questions, email 2021.dixie.ca.west.demob@firenet.gov or call 279-203-4451.

NOTE: IF YOU ARE TRAVELING HOME BY AIR, YOU MUST CONTACT THE DEMOBILIZATION UNIT NOT LESS THAN 72 HOURS PRIOR TO YOUR DEMOB DATE TO CONFIRM TRAVEL INFORMATION.

EXTENSIONS AND CREW SWAPS

Extensions – when Equipment and Overhead personnel are assigned longer than 14 consecutive days

- Your DIVS/Unit Leader will ask if you want to extend
- Obtain an "Extension Request Form" and fill out section A and C (be specific on number of days to be extended, first working dates, R&R dates,..., etc.)
- Have your DIVS/Unit Leader sign section B (incident supervisor) and Approved by #2, then have your home unit supervisor sign Section D. (if your supervisor isn't available to sign, an email is acceptable).
- Return form to DIVS/Unit Leader or Unit Leader to be routed for other signatures.
- **Crew Swaps** <u>when swapping equipment operators</u>
 - Within 2 days of DEMOB (aka, your name appears on Tentative DEMOB list), fill out the "Departing and Arriving Person(s) Section" of the form.
 - Submit completed and OSC approved Crew Swap form to Plans/Demob/Check-In at ICP or email to 2021.dixie.ca.west.checkin@firenet.gov.

Incoming/relief personnel will NEED TO HAVE A COVID-19 TEST prior to going to the line. (see COVID-19 testing page)

The PLANS/DEMOB/CHECKIN trailer will be staffed from <u>0630-1030 daily</u>.



	Fo	r Dixie Fir	e line							r text commu DRDER FORM		ons: 279-203-	4449	
										sors only)	1			
Dat	e & T	ime Order		Order Refer						e of Delivery		Location for l	Delive	rv
Dui		Placed		(Div + #		2 11				/Helo/Pickup	@) (Division/LZ/DF		•
DAT		liuceu			')			````	ct one	1			Lut/L	20115)
DAI	L .									SUPPORT				
тім	E:								COP					
										Elevation) TO				
								•		D UP BY @				
DAT	E NEEI	DED:		Time Needeo	d:				1	Contact:		Phone:		
										Position:				
Ord	er rece	eived in COM	MUNIC	CATIONS by:		Nam	e:				Tii	me:		
		eived in SUPP		•		Nam	e:				Tiı	me:		
		eived in FOOD		by:		Nam	e:				Tiı	me		
		eived in GROU				Nam	e:				Tiı	me:		
Ord	er rece	eived in HELIE	BASE by	y:		Nam	e:				Tiı	me:		
				, inal location	by:	Nam	e:				Tiı	me:		
	0						_		0					_
	۲Ų				SH				ĩ				SHI	PEN
#	TN		ITEM		SHIPPED		2	#	T		ITEM		SHIPPED	PENDING
	QUANTITY				Ē				QUANTITY				Ð	NG
1	<u> </u>	Breakfast-N	loolo					31		Lightwoight	Dump 9	V:+		
1 2		Lunch-Meal						31		Hose-1 1/2"	ightweight Pump & Kit			
2 3		Dinner-Mea						32 33		Hose-1 1/2 Hose-1" - ft				
3 4		MRE's(#of C		12/00				33 34		Hose-1 - 11 Hose-3/4" -				
4 5		Cubies of W		-				35		Reducer-1 1		" - 02		
6		Bottled Wat						36		Reducer-1"				
7		Gatorade-C						37		Gated "Y"-1				
8		Batteries-A		24 - ea				38		Gated "Y"-1'		u		
9		Batteries-A	-					39		Shut off valv		- ea		
10		Fuel-Unlead						40		In-Line Tee				
11		Fuel-Diesel-						41		Nozzle- 1 1/				
12		Bar oil-QTs/						42		Nozzle- 1" -				
13		2 cycle oil-(1						43		Nozzle 3/4"	- ea			
14		Sleeping Bag		•				44		First Aid Kit-	20 man	- ea		
15		Sleeping Bag						45		Chainsaw Kit	t-ea			
16		Plastic-roll /	•					46		1000' Hose I	Lay Kit (r	next page) - ea		
17		Parachute Co	ord-rol	l/ft				47		Division Hos	e lay Kit	(next page) - ea		
18		Shovels - ea	•											
19		Pulaski - ea.												
20		Combi - ea.								MISC. Pleas	se list be	low		
21		McLeod - ea												
22		Fussee - cas												
23		Drip Torch -												
24		Backpack Pu												
25		Slingable Bli												
26		Slingable Bli									_			
27		Folding Tank 1								Accountable	e Propert	:y #'s		
28		Pumpkin 300												
29		Mark III Pur	•											
30		Volume Pun	np & K	It										

Team Ordering / Timeline

Process:

1500 – DIVS to have next days resource order ready for OPS.

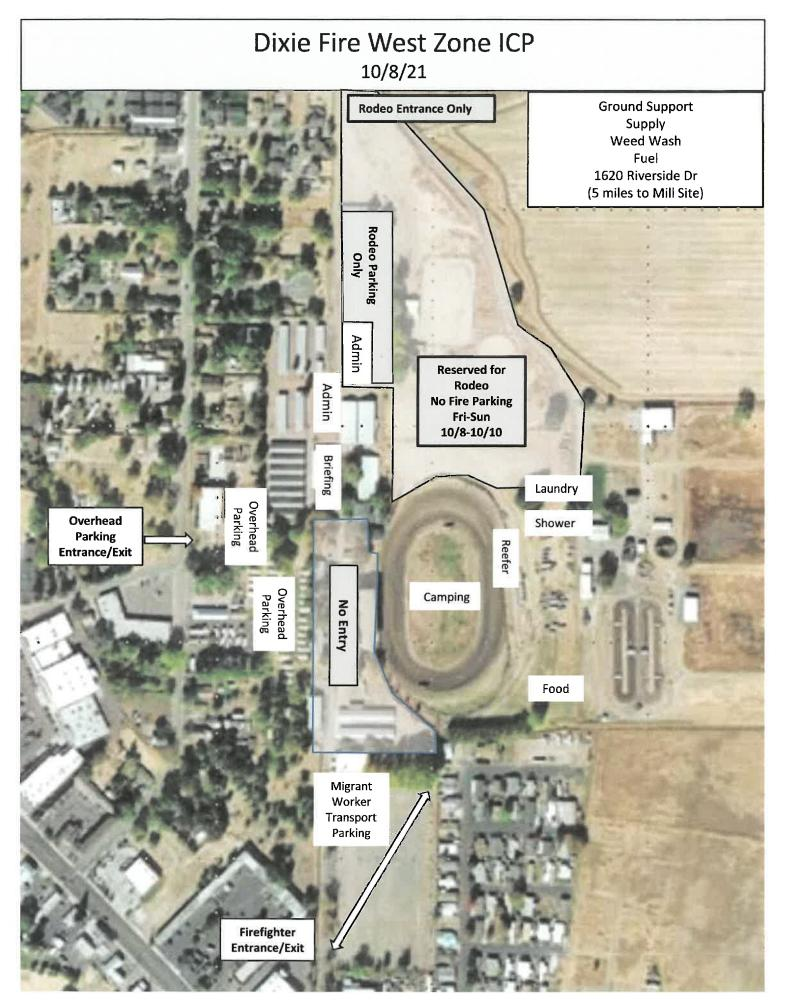
1600 – Last call to change spike camp resource (food, fuel, etc.) location.

- All crew level orders will be placed through DIVS
- DIVS will place all orders through Communications Unit
- All orders will be traced using the process found on the front of form

#46 1000' Hose La	y Kit		#47 Division Hose Lay Kit				
ITEM	NFES#	Quantity	ITEM	NFES#	Quantity		
Hose 1 1/2"	1239	1000′	Hose 1 1/2"	1239	3500'		
Hose 1"	1238	1000′	Hose 1"	1238	1700′		
Hose 3/4"	1016	500'	Hose 3/4"	1016	3000'		
Tee, 1 1/2" – 1"	0731	4	Tee, 1 1/2" – 1"	0731	15		
Nozzle, 1"	0138	4	Nozzle, 1"	0138	15		
Nozzle, 3/4"	0136	4	Nozzle, 3/4"	0136	30		
1 1/2" Gated "Y"	0231	4	Valve, 1 1/2" Gated "Y"	0231	5		
1" Gated "Y"	2059	4	Valve, 1" Gated "Y"	2059	2		
3/4" Gated "Y"	0272	4	Valve, 3/4" Gated "Y"	0272	30		
Reducers, 1 1/2" – 1"	0010	4	Shut off valve 3/4"	0738	20		
Reducers, 1" – 3/4"	0733	4	Reducers, 1 1/2" – 1"	0010	10		
Double Female 1"	0710	1	Reducers, 1" – 3/4"	0733	10		
Double Female 1 1/2"	0857	1	Double Female 1"	0710	1		
			Double Female 1 1/2"	0857	1		
	•						

SAW BARS & CHAIN INFO												
Make		Stihl			Hu	sqvarna)					
Model												
Bar Length	20"	22"	24"	28"	30"	32"	36"					

For Sprocket(*) & Chain Orders, Fill Out Below												
# of Drivers												
Pitch(*)	1/4"	3/8″	.325″	.404″	3/4"							
Gauge	.043	.050	.058	.063								
Tooth Layout		Full		Semi-Skip		Full Skip						
Tooth Cut	Chisel	Mic	ro-Chisel	Semi-	Chisel	Chamfer-						
	Chisel											
#Sprocket Teeth(*)												



ACTIVITY LOG (ICS 214)

1. Incident Name:			2. Operational Period:	Date From Time From	n: Date To: n: Time To:
3. Name:		4. IC:	S Position:		5. Home Agency (and Unit):
6. Resources Assig	gned:				
Nan	ne		ICS Position		Home Agency (and Unit)
7. Activity Log:					
Date/Time	Notable Activities				
8. Prepared by: Na	ame:		Position/Title:		Signature:
ICS 214, Page 1			Date/Time:		

DATE/TIME	NOTABLE ACTIVITIES
214 ICS 5-80	9. PREPARED BY (NAME AND POSITION)

MEDICAL PLAN (ICS 206 WF)

1. Incident/Project Nar			2. Operatio	nal Period						
DIXIE FIRE	WE	ST	ł			Date: October 20, 2021 Time: 07:00-21				
3. Ambulance 🛤	•									
Paramedics Unlimited Me REMSA Medic 10 Freemont Ambulance Certified Paramedic Response(CPR)		l Tree DP 262 H5 H5	Group 2		Command				On Incident	
Susanville Fire Departme	ent 1	505 Main	St. Su	sanville	CA	Susanville E	CC (503)257-5575	5 I	Local	FD w/ extrication
Chester Fire Departmer			ester (CĂ			CC (503)257-5575			Local FD
4. Air Rescue/Air A	mbulan	ce Service			***DO I	NOT RELY ON	AIRCRAFT AS YOU			
Name SEMSA AIR 1/Care I	Flight	(:	503)25	nville E 57-5575		SEMSA	Type of Aircraf Dependent of Air 1, Mercy Flig	on rota ht, PH	ation	·
Cal Fire Helicopter F		(1 911/	503)25 ′ Susar	nville E 57-5575 nville E	CC		Bell U Hoist C UH	apable 60	2	
CHP H14/H16	(503)257-5575 Redding Dispatch (530)242-3210				Firehawk Airbus H125 Hoist capable (daytime only), NVG, FLIR, Advanced Support Typically transfer to medical helicopter but can configure medivac if needed for patient transport. A/G = CALCORD ***EXPECT EXTENDED RESPONSE TIMES***					
5. Hospitals 🕀		•								
Name/Level of Care		MM.MMN M.MMM'			Tra Grour	vel Time nd Air	Phone	Heli Yes	ipad No	Level of Care
Banner Lassen Medical Center	Lat:	40°	26.27	N						Level 4
1800 Spring Ridge Dr, Susanville, CA	Long:	120°	37.67	W	10 Mir	n 15 Min	530-257-0911	Х		
Renown Medical Center	Lat:	40° 2	35.771	N	1 5 11.	25 M	775 092 4100	v		Level 2
1155 Mill St. Reno, NV	Long:		05.478		1.5 Hrs	s 35 Mins	775-982-4100	X		
Shasta Regional Medical Center 1100 Butte St. Redding,	Lat: Long:		35.17 23.27		2 Hrs	45 Min	530-244-5400	х		Level 2
CA U.C. Davis Medical Center	Lat:	38°	33.286	5 N	3 Hrs.	45 Mins	916-734-3544	X		Level 1 Burn Center
2315 Stockton Blvd Sacramento, CA	Long:	_	27.349							
6. Division/Branch	/ Group	Equipr	nent		ansport		Responding N			
Suppression Repair 13		ALS/F	BLS	H H-3	MBU elispot 3 & H-4				APF Smith, Medic	
Suppression Repair	AL:	ALS H		MBU elispot 5 & H-7	Tanneh	Strack, EMTF Shar 11, Medic Team Ib nbulance				
Hazard Tree Group		ALS/F			MBU		Goleman, EMTF B			
8. Prepared By (Medica Tyla Northrup I		eader)		Date/Ti			wed By (Safety O ul Gauchay SOF1	fficer)	11. Date/Time
Marty Strand Ml		10/19/2021				iff McClure SOF1			10/19/2021	

Medical Incident Report								
FOR A NON-EMERGENCY INCIDENT, WORK THROUGH CHAIN OF COMMAND TO REPORT AND TRANSPORT INJURED PERSONNEL AS NECESSARY.								
FOR A MEDICAL EMERGENCY: IDENTIFY ON SCENE INCIDENT COMMANDER BY NAME AND POSITION AND ANNOUNCE "MEDICAL EMERGENCY" TO INITIATE RESPONSE FROM ICP COMMUNICATIONS.								
Use the following items to communicate situation to ICP COMMUNCIATIONS.								
1. CONTACT ICP COMMUNICATIONS: (Verify correct frequency prior to starting report)								
Ex: "Communications, Div. Alpha. Stand-by for Emergency Traffic."								
 INCIDENT STATUS: Provide incident summary (including number of patients) and command structure. Ex: "ICP Communications, I have a Red priority patient, unconscious, struck by a falling tree. Requesting air ambulance to Forest Road 1 at (Lat./Long.) This will be 								
the Trout Meadow Medical, IC is TFLD Jones. EMT Smith is providing medical care."								
Severity of Emergency / Transport Priority			 RED / PRIORITY 1 Life or limb threatening injury or illness. Evacuation need is IMMEDIATE Ex: Unconscious, difficulty breathing, bleeding severely, 2° – 3° burns more than 4 palm sizes, heat stroke, disoriented. YELLOW / PRIORITY 2 Serious Injury or illness. Evacuation may be DELAYED if necessary. Ex: Significant trauma, unable to walk, 2° – 3° burns not more than 1-3 palm sizes. GREEN / PRIORITY 3 Minor Injury or illness. Non-Emergency transport Ex: Sprains, strains, minor heat-related illness. 					
Nature of I	njury or Illness							
& Mechanism of Injury				Brief Summary of Injury or Illness (Ex: Unconscious, Struck by Falling Tree)				
Transport Request						Air Ambulance / Short Haul/Hoist Ground Ambulance / Other		
Patient Location						Descriptive Location & Lat. / Long. (WGS84)		
Incident Name						Geographic Name + "Medical" (Ex: Trout Meadow Medical)		
On-Scene Incident Commander		Name of on-scene IC of Incident Incident (Ex: TFLD Jones						
Patient Care					Name of Care Provider (Ex: EMT Smith)			
3. INITIAL PATIENT ASSESSMENT: Complete this section for each patient as applicable (start with the most severe patient)								
Patient Assessment: See IRPG PAGE 106								
Treatment:								
4. TRANSPORT PLAN: Evacuation Location (<i>if different</i>): (<i>Descriptive Location (drop point, intersection, etc.</i>) or Lat. / Long.) Patient's ETA to Evacuation Location:								
Helispot / Extraction Site Size and Hazards:								
5. ADDITIONAL RESOURCES / EQUIPMENT NEEDS: Example: Paramedic/EMT, Crews, Immobilization Devices, AED, Oxygen, Trauma Bag, IV/Fluid(s), Splints, Rope rescue, Wheeled litter, HAZMAT, Extrication								
6. COMMUNICATIONS: Identify State Air/Ground EMS Frequencies and Hospital Contacts as applicable								
Function	Channel Name/Numbe	r	Receive (RX)	Tone/NAC *	Trans	smit (TX)	Tone/NAC *	
COMMAND								
AIR-TO-GRND								
TACTICAL								
TACTICAL								
	CY: Considerations: If	primary	options fail, what action	ns can be implemented	in conjunction	with primary evacuation	n method? Be thinking	
ahead. 8. ADDITIONAL INFORMATION: Updates/Changes, etc.								
REMEMBER: Confirm ETA's of resources ordered. Act according to your level of training. Be Alert. Keep Calm. Think								
Clearly, Act D	Clearly, Act Decisively,							