## **INFRARED INTERPRETER'S DAILY LOG**

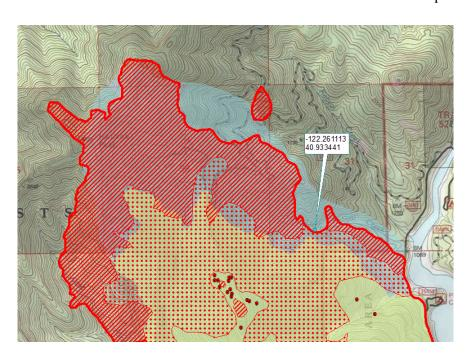
IR Interpreter(s):	<b>Local Dispatch Phone:</b>	Interpreted Size:	
Tina Rotenbury	530-225-2411	7,321Acres	
trotenbury@fs.fed.us		Growth:	
		1,632 Acres	
Interpreter(s) location:	GACC IR Liaison:	National Coordinator:	
Russellville, AR	Kyle Felker	Jan Johnson	
Interpreter(s) Phone:	GACC IR Liaison	National Coord. Phone:	
479-967-8681 (landline)	<b>Phone:</b> 530-251-6112	208-387-5900	
479-886-0878 (cell)		C: 208-870-5066	
A Number:	Aircraft/Scanner System:	Pilots/Techs:	
A-52	N144Z / Phoenix	Boyce/Netcher/Bayock	
IRIN Comments on imagery:		Flight Objective:	
1 pass, Ortho and Color flown in a north-south direction.		Identify and map Heat	
		perimeter, Scattered Heat	
		and Isolated Heat Sources.	
Date and Time Imagery Received by Interpreter:		Type of media for final product:	
08/14/2018 – 2310 (MDT) Shape files, KMZ, PDF, and IRIN Lo		RIN Log	
vered to Incident:	Digital files sent to: NIFC FTP @		
	https://ftp.nifc.gov/public/incident_specific_data/calif_n		
	/!2018_FEDERAL_Incidents/CA-SHF-001223_Hirz/IR		
	Tina Rotenbury trotenbury@fs.fed.us  Interpreter(s) location: Russellville, AR Interpreter(s) Phone: 479-967-8681 (landline) 479-886-0878 (cell)  A Number: A-52  in a north-south direction.	Tina Rotenbury trotenbury@fs.fed.us  Interpreter(s) location: Russellville, AR Interpreter(s) Phone: 479-967-8681 (landline) 479-886-0878 (cell)  A Number: A-52  Aircraft/Scanner System: N144Z / Phoenix  Weather at time of flight: Clear  Weather at time of flight: Clear  Type of media for final prod Shape files, KMZ, PDF, and I Digital files sent to: NIFC F https://ftp.nifc.gov/public/ii	

## Comments /notes on tonight's mission and this interpretation:

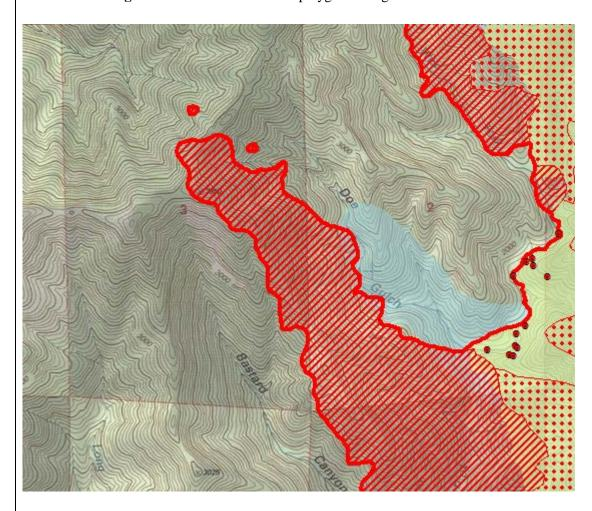
I started my interpretation with the 08/14/2018 fire perimeter provided by incident. New growth -1,632 acres. The fire grew mainly to the Northwest and North with a small area of growth to the south.

Yellow is 8/14/2018's IR heat perimeter. Blue is 8/14/2018 GISS Perimeter. Red line is current IR heat perimeter.

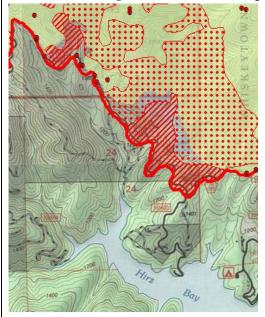
**North Perimeter growth:** Fire continues to grow to the Northwest, west & south. There is intense heat as well as scattered heat in this area and some isolated heat sources. One isolated heat outside perimeter. Breakout poly just to the north as well.



INFRARED INTERPRETER'S DAILY LOG
West Perimeter growth: Two small breakout polygons along Doe Gulch in section 3 North of Bastard Canyon



**South Perimeter growth:** Small area of growth just north of Hirz Bay



## **INFRARED INTERPRETER'S DAILY LOG**

Intense heat along areas where perimeter grew over night. Areas of scattered and isolated heat thoughout interior.

