August Complex

Incident Action Plan

CA-MNF-000753 (P5NFP420 0508) FS CA-MNF-000753 (NGW4) DOI

September 4, 2020

0700-1900





Daily Schedule - Pacific Daylight Savings Time

0700 – Operational Briefing – Stonyford and Virtual
1000 – C&G –Virtual
1500 Pre-Planning Meeting – ICP and Virtual
1600 – Planning AP – ICP and Virtual
1800 – IAP Parts Due

Map QR Code



IAP QR Code



INCIDENT OF JECTIVES (ICS 202)

INCIDENT OBJECTIVES (ICS 202)								
1. Incident Name: Aug	gust Complex	2. Operational P		ate From: 09-04-2020 ime From: 0700	Date To: 09-04-2020 Time To: 1900			
3. Objective(s):								
Leaders Intent:								
Suppress the August Co success given risks to r		anagement strate	gies and t	actics that provide the	nighest likelihood of			
Management Objective	es:							
decisions that a	align with Agency val	lues.		the public by making tir				
advisors, partne	ers and community s	stakeholders in effe	ective con	cal interest by engaging nmunication and planni	ng.			
	nplement a strategic National Forests.	plan for the Hopkir	s Wilderr	ness fires in collaboration	on with the Shasta-Trinity			
	ationships with local mely information.	cooperators, stake	eholders a	and the public by provid	ing coordinated,			
	nmensurate with valuand Incident Busines		ng with th	ne local unit and coordir	lating with the Agency			
	n the Forest's COVID ations and adapt as			D mitigation measures litions.	are in alignment with			
				y National Forests on th	ne Elkhorn Fire.			
Control Objectives								
 Hold the Glade Coordinate clos Hold the Hull an Road and west Construct and i 	 Hold the Glade and Tatham Fires south of the M2 road and Riley Ridge to Hull Canyon Road to the 302 Road. Coordinate closely with Crane Mills resources. Hold the Hull and Doe fires east of the M1 and north of the M3 roads, Brushy Ridge and Horse Ridge to M1 Road and west of the 306 Road. Construct and improve line along the Doane Ridge working closely with Resource Advisors in Black Butte Wild and Scenic River Corridor. 							
4. Operational Period	Command Emphas	is:						
See attached Weather	Forecast							
General Situational Aw	areness:							
See attached Safety N		j kanangan penangan						
5. Site Safety Plan Re Approved Site Safe								
6. Incident Action Pla	n (the items checked	below are include	d in this Ir	ncident Action Plan):				
ICS 203	Safety Messag	е		Other Attachments:				
ICS 204	Weather Forec							
ICS 205	Fire Behavior		ñ					
ICS 206	Fire COVID-19	Screening	ī					
ICS 220								
7. Prepared by: Name	: Susan Wilder	Position/Title: I	RESL	Signature: Susan	Wilder			
8. Approved by Incide	ent Commander:	Name: Mark Signature:	_	<u> </u>				
ICS 202	IAP Page 2	Date/Time:		20				

ORGANIZATION ASSIGNMENT LIST (ICS 203)

1. Incident Name: A	ugus	st Complex	2. Operation	nal Period: Date From: 09-04-2020 Date To: 09-04-2020 Time From: 0700 Time To: 1900				
3. Incident Comman and Command Staff		s)/ Agency Incident Coc	ordinator	7. Operations Section:	:			
IC	Mar	k Morales; Andy Baker ((T)	Chief	Reynolds/Moore(T)	Dwight Snow		
Safety Officer	Bria	ın Beisel; Pat Sheridan;	· · ·	Planning Operations	Jon Wallace	Aaron Gay (T)		
Public Info. Officer	Will	iams; Krasko; Grandy; N	ledlo (T)	Strategic Operations	Tom Ledbetter	Anthony DiMaggio (T)		
Liaison Officer	Gas	ston; Owenby; Hays		Branch	I – North Ops			
COVID Liaison	Brig	ıgs; Kirkaldie; Smith		Branch Director	Mike Brunson	Tim Nutley (T)		
4. Agency/Organizat	ency/Organization Representatives:			Division/Group	Α	Wood / Krage (T)		
Agency/Organiza	tion	Personnel		Division/Group	С	Carpenter / Hoyle (T)		
US	FS	Dean Gould; Christine Frank Aebly; Lois Shoo Kristen Lark		Division/Group	D	Packard / McKinney (T) / Alves(T)		
FM	10	Curtis Coots / Terry Nic	ckerson	Division/Group				
RE/	٩D	Tom DeMeo		Division/Group				
Agency Rep Cal-F	ire	C. Thompson (TGU Ur	nit Chief)	Branch	II – South Ops			
В	BLM	Alex Miyagishima			Michael Womack	Kerry Clark (T)		
US A	rmy	COL Luke R. Donohue	:	Branch Director	Т	Beery		
5. Planning Section:				Division/Group	V	Doig / Moor (T)		
С	hief	J.R Anderson; Tom Lo Adams (T); Greg Sand		Division/Group				
Resources l	Jnit	Robles, Wilder, Moffat	(T)	Division/Group				
Demobilization l	Jnit	Henry Hickerson		Branch	IV – South Ops			
Situation l	Jnit	Scott Hamlet		Branch Director	James Sullivan			
Fire Behavior Ana	lyst	Michael Housh		Division/Group	J/N	Richard Sinkovitz		
GIS Specia	alist	Dodd (Virtual); Holden	(Remote)	Division/Group	0	Banks / Reyes (T)		
Information Technol	ogy	Leduc; Wyckoff (T); Sh	irley (T)	Division/Group	R	Sinkovitz / Springstead (T)		
Training Specia	alist	Debra Burgos		Branch	V – North Ops			
Strategic Ops Plan	ner	Ben Rowland		Branch Director	Michael Heard	Shawn Nagle (T)		
Documenta	tion	Christine Oelschlager		Division/Group	W	Malcolm		
IM	1ET	Rick Daivs		Білізіоп/Огоцр	**	Smith (T) & Vincent (T)		
6. Logistics Section	:							
С	hief	Alford; Schiffer; Arteag	a (T)					
Supply l	Jnit	Sandy Rhodes						
Facilities l	Jnit	Lewis Brostrom; Terry	Holsclaw	Air Ops Branch				
Ground Support l	Jnit	Randy Chapin		Air Ops Branch Dir.	Michael Mowery	Michael O'Leary (T)		
Communications l	Jnit	Mark Spann		Air Support	Bob Yeager			
Medical l	Jnit	Ellis; Clark (T); Gainer		8. Finance/Administra	tion Section:			
Secu	ırity	Cooley; Clemons (T)		Chief	Billy Zamora			
Food Unit Lea	der	Christopher Hubacker	(T)	Deputy Chief	James Meredith			
				Time Unit	Bryant; Blackwell; Mo	Donald (Virtual)		
				Procurement Unit	Sherry Helmick			
				Comp/Claims Unit	Donna Rogers			
9. Prepared by: Nan	ne: <u>J</u>		Position/Ti	·	Signature: <u>/s/ Jo</u>	e Robles		
ICS 203		IAP Page3	Date/Tim	ne: <u>09/03/2020 1700</u>				



Fire Weather Forecast



FORECAST NO: 16

PREDICTION FOR: 24 Hr Shift

SHIFT DATE: Friday 9/04/2020

INCIDENT: August Complex
UNIT: Mendocino NF
SIGNED: Rick Davis

TIME AND DATE ISSUED: 9/3/2020 1800 PDT Incident Meteorologist (IMET)

<u>Discussion:</u> ***Excessive Heat Warning For The Weekend***

The upper ridge over the Great Basin will dominate the weather for the fire area with prolonged hot and dry conditions. Well above normal temperatures are expected with mainly terrain induced winds along with developing southwesterly ridge top winds through the weekend. A weak and dry backdoor front is expected to move into the region early next week with a brief northerly wind shift.

WEATHER FORECAST FOR TODAY:

SKY/WEATHER: Sunny and hazy.

Max Temperature: 80 to 88 higher elevation and smoked filled valleys, except 95 to 100 lower valleys.

Min RH: 8 to 14 percent.

-20 ft Level WINDS:

Lower Valleys/Lower Slopes Down drainage to 10 mph, becoming up drainage to 10 mph by noon.

Upper Ridges: Southeast wind around 10 mph, becoming south by early afternoon with gusts to around 15 mph.

TRANSPORT WINDS: Southwest 10 to 15 mph. Mixing Height 7,000 ft.

TONIGHT:

SKY/WEATHER: Clear with continued poor RH recovery

Min Temperature: Mid 60s, except mid 70s in the Thomes Creek drainage.

Max RH: 20 to 40 percent.

WINDS: -20 ft Level-

Valleys/Lower Slopes: Down drainage to 10 mph after sunset. Gusts to 15 mph in the Thomes Creek area,

Upper Ridges: East to Northeast to 10 mph by midnight.

Saturday:

SKY/WEATHER: Mostly sunny.

Max Temperature: 84 to 92 higher elevations and smoked filled valleys except 98 to 105 lower valleys

Min RH: 6 to 12 percent.

WINDS:

-20 ft Level- Lower Valleys Down drainage to 10 mph in the morning becoming up drainage by noon.

Upper Ridges: Winds becoming Southwest 10 to 15 mph by mid afternoon.

TRANSPORT WINDS: Southwest around 15 mph. **Mixing Height** 8,000 ft







Mendocino

Stonyford

FIRE BEHAVIOR FORECAST								
FORECAST NUMBER: #17	TYPE OF FIRE: Wildfire							
FIRE NAME: August Complex OPERATIONAL PERIOD: Friday 04 September 2020								
DATE ISSUED: Thursday 03 September 2020	TIME ISSUED: 1800							
UNIT: CA-MNF	74: 1 11 1/							
Prepared By: Mike Housh/FBAN	Michael W. Housh							

INPUTS

WEATHER SUMMARY: ***Excessive Heat Warning for the weekend***

TODAY (Thursday): See Fire Weather Forecast.

WEATHER: Mostly sunny

Lower Valleys/Slopes: MAX Temp: 95-100 degrees MIN Rh: 08-14% WIND: Down drainage to 10 mph, becoming up drainage to 10 mph

by noon

Upper Ridges: MAX Temp: 80-88 degrees MIN Rh: 08-14% WIND: East to northeast wind around 10 mph, becoming southwest by early

afternoon LAL: 1 CWR: 0%

MIXING HEIGHT 6,500 ft AGL TRANSPORT WINDS SW @ 10 mph

GENERAL FUEL ASSUMPTIONS: It has been over 100-150 days since much of the fire area has received over 0.10" of precipitation and fuels are extremely dry and are burning readily. 10 Hr fuel moistures in the fire area were again observed at 5-8% on September 3rd. Smoke has moderated fire behavior for several days. Be mindful if visibility improves over the fire area as this will bring elevated fire behavior.

FIRE BEHAVIOR OUTPUTS

GENERAL

Fuels continue to dry due to lack of precipitation combined with low humidity's (7-20%) yesterday. Smoke over the fire continues to impact fire spread and behavior, but the potential is still there for rapid fire movement and moderate/extreme fire behavior if the airshed clears out. Most of the fire spread is anticipated to be terrain driven except on exposed ridgetops.

		Fire B	tential (Cle	ar Air)	Fire behavior Potential (Under Smoke)				
Vegetation Type	Fuel Model	ROS (ch\hr)	FL (ft)	PIG (%)	Spot Dist (mi)	ROS (ch\hr)	FL (ft)	PIG (%)	Spot Dist (mi)
Grass	GR2	60-66	6-7	86	0.3	50-55	5-6	62	0.3
Grass/Shrub	GS2	39-40	7-8	86	0.3	33-36	6-7	62	0.3
Shrub	SH7	58-61	16-18	86	0.3	54-57	15-17	62	0.3
Timber	TL8	8-9	4-5	86	0.3	7-8	3-4	62	0.3

SPECIFIC: Smoke will inhibit fire spread and behavior again today.

>Branch I: Anticipate continued Fire spread up slope/up drainage during the day and down drainage/downslope at night with diurnal wind patterns. Post lookouts and monitor the situation on the Elkhorn Fire to the N/NE. Movement on the spot fire on Boswell Ridge is expected to spread up the ridgeline with backing and flanking down the ridge edges.

>Branch II: Active upslope fire spread on the Western edge of the Doe Fire. Maintain SA on fire moving into Panther Creek near the Archer Cabin area. If fire moves into the bottom of the drainage expect fire spread up drainage to the SW towards Smith Camp.

>Branch III/IV: Anticipate pockets of unburned fuel especially along Brushy Camp Ridge to clean up. Hull Fire, the NE portion of the fire has aligned with terrain and is in more favorable terrain for fire spread to the N/NW. This area of fire has reached the M1 Road. Maintain SA during the firing operations on the Southern portion of the fire.

>Branch V: Hopkins fire, IR indicates significant heat along the Northern half of the fire perimeter. Expect continued fire movement to the north following terrain and fuels. Willow Basin fire, some heat detected on SE corner of the fire. Does not appear to be significant perimeter growth over the last few operational periods. Continue to monitor fire spread.

The mixing of the airmass that has kept fire spread and behavior moderated the last few days will begin on Saturday and strengthen through Monday/Tuesday. This wx could support conditions for more active fire behavior than we have seen the last few days. Think about securing those identified weak spots along control lines now to set us up for success. Winds are forecasted for SW on Sat, transitioning to NE by Monday/Tuesday. **ElkHorn fire: Continue to maintain SA on this developing situation. **

AIR OPERATIONS:

Smoke will continue to impact air operations.

SAFETY

Mild, moderate, and EXTREME fire behavior has always been present in cases of shelter deployment. It is critical for firefighters to maintain situational awareness of live and dead fuel moisture conditions, as well as predicted and current weather conditions. As fire behavior changes, it is critical to act decisively in regard to the changing situation.

HEALTH AND SAFETY MESSAGE

"Safety is a product of your willingness to speak up"

Major Hazards & Risks: Fire Behavior, Fatigue, Communications

Fire Behavior: Temps are getting hotter this week. This will cause an increase in fire behavior. **Keep your situational awareness up**, if the smoke or cloud cover breaks, the fire will take this opportunity to make aggressive runs. Fuels are cured and available to burn when conditions are favorable. The terrain is the major influence at this time on the fire behavior. Watch for winds increases in the fire weather forecast as this will increase the fire activity.

Fatigue: The pace of work greatly influences your ability to perform long-term. This is a marathon rather than a sprint. Energy reserves are being used each day and the cumulative affect begins to show up in physiological warnings. You immune system is working hard to protect you but is weakened the less recovery time you have. You are required to mitigate shifts exceeding 16 hours the next operational period. You must have 8 hours off for that needed recovery. Maintain the 2:1 work/rest ratio.

Communications: The communications plan was recently changed. Ensure you have your radio cloned with the latest information.

Sound & Timely Decisions Loop RECOGNITION CHANGE OPTION SELECTION DECISION POINT

Sound and Timely Decisions

- Assess the Situation
- Seek out relevant information
 - Weigh options
 - Make judgements
 - Initiate action to create a positive outcome within time constraints

Situational Awareness
How well your perception matches reality, the higher your SA.

Safety Officers: Brian Beisel, Pat Sheridan

Critical Logistical Locations - 9/4/2020

Type	Label	Lat WGS84	Long WGS84
Dip Site	Fairway Dip	39° 26.821' N	122° 59.924' W
Dip Site	Hammerhorn Lake Dip	39° 56.000' N	122° 59.000' W
Dip Site	Howard's Lake Dip	39° 52.768' N	122° 59.542' W
Dip Site	Lake Pillsbury Dip	39° 25.745' N	122° 57.134' W
Dip Site	Plaskett Dip	39° 43.542' N	122° 50.518' W
Drop Point	DP-1	39° 47.657' N	122° 56.138' W
Drop Point	DP-10	39° 36.890' N	122° 58.290' W
Drop Point	DP-11	39° 27.910' N	122° 53.605' W
Drop Point	DP-12	39° 33.545′ N	122° 35.397' W
Drop Point	DP-13	39° 34.703' N	122° 51.978' W
Drop Point	DP-14	39° 41.887' N	122° 59.497' W
Drop Point	DP-15	39° 30.586' N	122° 56.267' W
Drop Point	DP-16	39° 31.401' N	122° 56.468' W
Drop Point	DP-17	39° 31.906' N	122° 56.994' W
Drop Point	DP-18	39° 31.121' N	122° 42.884' W
Drop Point	DP-19	39° 27.788' N	122° 44.422' W
Drop Point	DP-2	39° 51.584' N	122° 55.413' W
Drop Point	DP-3	39° 52.630' N	122° 57.002' W
Drop Point	DP-4	39° 55.042' N	122° 40.715' W
Drop Point	DP-5	39° 53.605' N	122° 42.352' W
Drop Point	DP-6	39° 43.980' N	122° 50.590' W
Drop Point	DP-7	39° 42.960' N	122° 48.670' W
Drop Point	DP-8	39° 39.121' N	122° 48.318' W
Drop Point	DP-9	39° 38.570' N	122° 47.320' W
Drop Point	DP-21	39° 56.295' N	122° 45.480' W
Drop Point	DP-22	39° 58.593' N	122° 44.778' W
Drop Point	DP-23	39° 43.138' N	123° 00.395' W
Drop Point	DP-24	40° 12.747' N	123° 08.388' W
Drop Point	DP-25	40° 10.551' N	123° 07.591' W
Drop Point	DP-26	40° 09.828' N	123° 08.042' W
Drop Point	DP-27	40° 08.340' N	123° 07.926' W
Helispot	H-0	39° 22.323' N	122° 32.048' W
Helispot	H-1	39° 39.221' N	122° 43.032' W
Helispot	H-10	39° 31.492' N	122° 50.756' W
Helispot	H-11	39° 34.407' N	122° 42.162' W
Helispot	H-12	39° 27.743′ N	122° 44.431' W
Helispot	H-13	39° 30.779' N	122° 46.413' W
Helispot	H-2	39° 43.028' N	122° 52.132' W
Helispot	H-4	39° 50.777' N	122° 57.877' W
Helispot	H-5	40° 06.837' N	123° 04.964' W
Helispot	H-7	39° 23.367' N	122° 43.896' W
Helispot	H-9	39° 47.500′ N	122° 55.000' W
Water Source		39° 26.427' N	122° 45.960' W 122° 53.428' W
Water Source		39° 43.172' N	122 33.428 VV

Highlighted entries = new locations.



Air Resource Advisor

Margaret Key

434.221.9339

aramargaretkey@gmail.com

As we prepare for very high temperatures, I will jump on the HYDRATE wagon:

Getting enough water is as important for the lungs as it is for the rest of the body.

Adequate hydration helps keep the mucosal linings in the lungs thin, which improves lung function. Especially in a smoky environment, this is one of the things you can do every day to protect yourself from smoke impacts. Staying hydrated is a process so HYDRATE before it's too late!

Incident Name					Branc	:h		Division	/Group
August Co	mplex						l	Α	
Operational Period	-				Date 09/04/2020				
			Operat	ions Personnel			, , , , , ,		
N Zone Ops	Dwight Snow / Chris Lui	ndgren (T		Division Supervis	sor	Rohe	rt Wood / F	Patrick K	rage (T) LWD 9/4
			,	_		11000	11 1100071	derick it	14gc (1) two 3/4
	Jon Wallace / Aaron Ga			Air Attack Sup. N	10.				
Branch Director	Mike Brunson / Tim Nu	tley (T)							
			Resources A	Assigned this Perio	d	1			
Strike Team/Task Fo	orce/ Resource Designator	LWD		Leader	# Pei	rsons	Drop Off PT	./Time	Pick Up PT./Time
1 California Smokeju	ımpers	9/6	Matt West	ton	-	7			
C-9 HC1 Eldorado)	9/16	Ben Straha	an	2	20			
C-516 Orland Helita	nck	9/9	Kevin Salci	ido	4	4			
-34 ENG3 Fire Tra	ax 357	9/15	Brad Mart	in	3	3			
-182 ENG3 DS Fire	14	9/8	Robert De	gnall	3	3			
-93 ENG4 JD Fore	estry 2	9/6	Alberto Ga	arcia	3	3			
-200 ENG4 Castle I	Mountain	9/8	James Huc	ckelba	3	3			
-130 ENG6 Alpine	Wildfire 8	9/5	Jake Hecka	athorn	3	3			
-191 ENG6 William	ns Wildland Fire	9/14	Willie New	vsome	3	3			
-174 DOZ2 Kit Con	npany	9/9	Ike Thoma	ison	:	1			
-175 DOZ2 Jake Lo	vato Trucking	9/7	Jacob Lova	ato	:	1			
-475 DOZ2 Mann's	s Dozer	9/13	Patrick Ma	ann	:	1			
-274 DOZ2 Duke's	Equipment	9/14	Timothy D	uke	2	2			
-276 DOZ2 Trambl	ey Construction	9/15	Frank Tran	nbley	:	1			
-277 DOZ2 K&B Tii	mberworks	9/16	James Kell	er	2	2			
-3 MAST1 Divers	sified Resources	9/4	Scott Vale	sco	:	1			
-373 MAST Allen's	Water Tender Service	9/12	Christy Pri	ce	:	1			
-50 WTS2 Lenihai	n 2*	8/31	Fred Lenih	an	:	1			
-112 WT2 Dustbus	sters LLC	9/9	Michael Ed	dwards	:	1			
-67 TFLD		9/6	Brendon N	/IcNeil	:	1			
)-128 TFLD(T)		9/5	Angel Avil	a	:	1			
)-566 HEQB		9/17	Corey Farr	ell	:	1			
)-567 HEQB		9/16	Clay Coop	er	:	1			
)-573 HEQB(T)		9/14	Juan Palac	ios	:	1			
)-563 HEQB(T)		9/15	Randall M	cLain	:	1			
D-630 HEQB(T)		9/17	Russell De	an	:	1			
-401 FMOD Pacific	Ridge Felling Mod	9/12	Adam Mill	er	-	2			
0-403 FMOD Art of	Felling Trees	9/12	Roy Hause	er	- 2	2			
-406 CHIP Rogue R	iver Fire, Water, & Building	9/14	Austin Hul	tema	-	2			
-407 CHIP Grayback	c Forestry	9/14	Jared Cour	rnoyer	2	2			
-408 CHIP GE Fores	try 1	9/14	Corbin And	derson	2	2			
-410 CHIP Archer M	lountain Enterprises	9/15	Justus Bar	ton	-	2			
-411 CHIP Blue Sky	Tree	9/16	Dylan Bad	gely	-	2			
-412 CHIP GE Fores	try 2	9/17	Jess Raper		2	2			

Incident Name	Branch		Division/Group
August Complex		I	Α
Operational Period 0700 - 1900	Date	09/04/2020	

Resources Assigned this Period									
Strike Team/Task Force/ Resource Designator	LWD	Leader	# Persons	Drop Off PT./Time	Pick Up PT./Time				
E-398 GRD Wycoff	-		1						
E-399 GRD Wycoff	-		1						
E-114 WT2 CD Tool	-	John Bronkhurst							
E-111 WT2 Warren Partridge	-	Christina Patridge							
E-115 WT2 Out Vack Service	-	Chad Taylor							
E-285 WT2 Cattle Lack Ranch	-	Joey Carnation							
E-374 WT2 Willmore AG	-	Trevor Geiger							
E-461 WT2 North State Heavy Equip	-	Ron Friel							
E-464 WT2 Harris Emergency	-	Bruce Johnson							
E-478 WT2 Allied Water	-	Tom Wrighthouse							
O-78 SOF2	9/9	Larry Connell	1		Anthony Peak Lookout				
O-232 SOFR	9/6	Jeff Kerr	1		Anthony Peak Lookout				
O-421 READ	9/10	Derek Eysenbach	1						
O-69 REAF(T)	9/6	Lowell Thomas	1						
O-519 REAF	9/13	Jason Martin	1						
O-392 REAF	9/11	Jackie Biedl	1						
O-321 EMPF	9/9	Bryan Warner	1						
O-318 EMTF	9/9	John Buchan	1						

Control Operations/Work Assignments:

(1) Continue improving line and firing. (2) Conduct tactical burnouts according to Division Supervisor in advance of Glade Fire approaching line. (3) Construct and improve dozer line along the north side of Blue Slide Creek from FH7 road southwest towards Black Butte River. Implement hand line construction within river buffer. (4) Implement defensive firing operations around Keeran Camp and Garnett Camp as necessary if fire reaches top of Rock Basin Ridge. Coordinate with FMODs, chippers, and military assets to prep roadside for use as potential future containment lines.

Special Instructions:

Use caution around snags and flag as needed for safety; Use caution when driving on roadways and on the fireline; Backhaul excessive equipment and trash. Follow all COVID protocols and precautions; READS will call DIVS when entering.

*Extension request may be pending.

Division/Group Communication Summary									
Function Channel Name RX Frequency N/W RX Tone/NAC TX Frequency N/W TX Tone/NAC									
COMMAND	CMD 4	172.6750	T4 / 136.5	163.0375	T4 / 136.5				
TACTICAL	NIFC T5	166.7250	T4 / 136.5	166.7250	T4 / 136.5				
AIR TO GROUND	A/G TAC	TAC 172.3500 172.3500							
Prepared by RESL(T) Steverson Moffat		Approved by PSC1(T)	Greg Sanders	Date 09/03/20	Time 2000				

Branch

Division/Group

Α

Incident Name

August Complex

Function

Prepared by RESL(T) Steverson Moffat

COMMAND

AIR TO GROUND

TACTICAL

Operational Period 0700 - 1900						Date 09/04/2020			
		Operat	ions Personnel						
N Zone Ops	Dwight Sn	ow / Chris Lundgren (T)	Division Supervis	or	Por Robert Wood / Patrick Krage (T) LWD 9/4				
Planning Ops	Jon Wallad	ce / Aaron Gay (T)	Air Attack Sup. N	lo.					
Branch Director	Mike Brun	son / Tim Nutley (T)							
		Resources A	assigned this Period	d					
Strike Team Alpha	LWD	Leader		# Pe	ersons	Drop Off PT./Time	Pick Up PT./Time		
STLM	9/25	J. Platt			1				
STLM(T)	9/25	T. Piehl			1				
STML	9/25	CPT T. David / 1SG G. Carrasquillo			2				
Rugged 1	9/25	N. Biedscheid / J. Bybee / 1LT Catalan	o / SFC DeRosa	:	22				
Rugged 2	9/25	C. Brown / D. Needham / 1LT Collings	:	22					
Rugged 3	9/25	P. Ahrensbrak / J. Pace / 1LT Fromm /	:	22					
Billings IA Alpha 1	9/25	P. Tangen			5				
	_	ts MODs and chippers to prep roac	Iside to Division	Supe	ervisor	's standards for use	as potential future		
Special Instructions:							_		
Use caution arou	_	nd flag as needed for safety; Use ash. Follow all COVID protocols a			_	•			

ICS 204 3/2007

Division/Group Communication Summary

Approved by PSC1(T) Greg Sanders

RX Tone/NAC

T4 / 136.5

T4 / 136.5

TX Frequency N/W

163.0375

166.7250

172.3500

TX Tone/NAC

T4 / 136.5

T4 / 136.5

Date 09/03/20

Mode

Time 2000

RX Frequency N/W

172.6750

166.7250

172.3500

Channel Name

CMD 4

NIFC T5

A/G TAC

Incident Name					Branch		Division/Group	
August Co	mplex					I	С	
Operational Per	iod 0700 - 1900				Date	09/04/2020		
•				Operations Person	nel			
North Zone Ops	Dwight Snow / Chr	is Lundg	gren (T)	Division Supervisor	K. Carper	nter LWD 9/4 / R. Hoyle	(T) RR 9/1-9/2 – LWD 9/16	
Planning Ops	Jon Wallace / Aa	ron Gay	/ (T)	Air Attack Sup No.				
Branch Director	Mike Brunson / Tir	n Nutley	/ (T)					
			Re	esources Assigned this	Period			
Strike Team/Task Force	e/ Resource Designator	LWD		Leader	# Persons	Drop Off PT./Time	Pick Up PT./Time	
C-11 Mad River		9/16	Tad Hair		20			
C-98 T2IA Firestorr	n	9/13	Alex Rhea		20			
E-44 ENG3 Allied		9/5	Wiley Volz		3			
E-53 ENG3 Rogue	Valley	9/6	Stuart Joh	nson	3			
	e Support 316	9/9	Ryan Cam	pion	3			
E-13 ENG6 Smokin	Ridge 311	9/10	Fred Deffe	r	4			
E-14 ENG6 Rocky F	Point	9/9	Kevin Trap	p	3			
-88884 ENG6 MNF L		9/4	Everett Fre		3			
-47 DOZ2 Let R E		9/6	Bob Trent		2			
-48 DOZ2 Wycoff	:	9/5	Billy Wyco	ff	2			
-271 DOZ2 Batte E		9/10	Matt Lasit		1			
-275 DOZ2	•	9/17	Timothy P	earson	1			
E-88886 WT MNF 58		9/4	Fred Burro		2			
E-52 WT Dietz 106		9/7	Richard M		2			
E-21 WTS2 Partrid	ge Const 14	9/5	Warren Pa		1			
E-4 MAST Zeb's		9/5	Matt Bale		2			
D-301 TFLD		9/9	Ryan Shan	nahan	1			
D-614 TFLD(T)		9/17	Bjorn Trob		1			
D-626 TFLD(T)		9/16	Bill Betten		1			
D-564 HEQB		9/16	Stephen S		1			
D-569 HEQB		9/17	Bryan Core		1			
D-572 HEQB(T)		9/16	Kyle Avesi		1			
D-235 FMOD Pacific	Ridgeline	9/6	Gabriel Sa		2	1		
D-511 FMOD Fallers		9/17	Jerry Hein		2			
D-512 FMOD Fallers		9/17	Kevin Ree		2			
D-78 SOF2		9/9	Larry Conr		1		Anthony Peak Lookout	
D-232 SOFR		9/6	Jeff Kerr		1		Anthony Peak Lookout	
D-129 REAF		9/4		nour-Chamberlin	1		,	
D-621 REAF(T)		9/17	Lauren Ho		1			
D-495 REAF(T)		9/16	Peter And		1	1		
D-329 EMPF		9/9	Kevin Klytt		1			
D-210 EMTF		9/6	Derek Leo		1	1		
Control Ops/Assignn	a onto	5,0	1 3 5. 5% 200					

Control Ops/Assignments:

• Continue holding M2 road. Conduct tactical burnouts to stay ahead of main fire. Coordinate closely with Crane Mills resources.

Special Instructions: Use caution around snags and flag as needed for safety. Use caution when driving on roadways and on the fireline. Backhaul excessive equipment and trash. Follow all COVID protocols and precautions. READS will call DIVS when entering.

	Division/Group Communication Summary									
Function	Channel Name	TX Frequency N/W	TX Tone/NAC	Mode						
COMMAND	CMD 4	172.6750	T4 / 136.5	163.0375	T4 / 136.5					
TACTICAL	NIFC T6	166.7750	T4 / 136.5	166.7750	T4 / 136.5					
AIR TO GROUND	A/G TAC	172.3500		172.3500						
Prepared by RESL(T) Steve	rson Moffat	Approved by PSC1(T) Gre	eg Sanders	Date 09/03/20	Time 2000					

Incident	Name					В	ranch		Division/Group	
Aug	gust Co	mplex						I	D	
Opera	ntional Per	riod 0700 - 1900				С	Date 09/04/2020			
					Operations Person	nel				
North Z	Zone Ops	Dwight Snow / Cl	Chris. Lundgren (T) Division Supervi			or I	Jason Packard LWD 9/4 / W. McKinney (T) LWD 9/4 F. Alves (T) LWD 9/10			
Plannin	ng Ops	Jon Wallace / Aai	aron Gay (T) Air Attack Sup N		Air Attack Sup No.					
Branch	Director	Mike Brunson / T	im Nutley (T)					x = not checked i		
			·	Res	ources Assigned this	Perio	d			
Strike Tea	am/Task Force	e/ Resource Designator	LWD		Leader	Numb	er Persons	Drop Off PT./Tin	ne Pick Up PT./Time	
C-64	IHC Big Bear		9/10	Howard	Deets		20	<u>-</u>		
C-93	HC2 OC 22		9/8	Rex Sund	dstrom		20			
E-195	5 ENG6 DB Jet		9/8	Robert Chandler			3			
E-15	15 ENG6 Texas Fire Service 55*		9/3	Carlos M	lagana		3			
E-196	-196 ENG6 SE Forest Resources		9/12	Steve Gu	ıckian		3			
E-192	192 ENG6 Arkansas 631		9/10	Kory Gar	rie		3			
E-173	173 DOZ2 Tough Company 02		9/8	Jeremy 1	Гodd		2			
E-172	DOZ2 D17 B	en Trucking	9/8	Arnie Torres			1			
E-18	DOZ2 Rosev	ear LLC*	9/3	Carl Steinmann			2			
O-337 T	TFLD(T)		9/6	Bradly Taylor			1			
O-30	HEQB*		9/3	Ron Roc	kis		1			
O-43	HEQB*		9/3	Phil Oos	ahwe		1			
O-342	STEQ		9/9	Trent Du	incan		1			
O-232	SOFR2		9/10	Steven C	Counts		1			
O-454	SOFR(T)		9/13	Dennis V	Vilson		1			
0-129	REAF		9/4	Sarah Ric	denour-Chamberlin		1			
O-621	REAF(T)		9/17	Lauren F	loyle		1			
O-495	REAF(T)		9/16	Peter An	derer		1			
O-502	EMPF		9/13	Shawn C	lark		1			
					<u> </u>					

(1) Hold and improve line along west flank of the Tatham Fire. (2) Coordinate closely with Crane Mills resources to protect private landholdings. (3) Coordinate closely with CalFire DIV WW.

Special Instructions

Use caution around snags and flag as needed for safety; use caution when driving on roadways and on the fire line. Follow all COVID protocols and precautions. READS will call DIVS when entering.

*Extension request may be pending.

	Division/Group Communication Summary										
Function	Channel Name	RX Frequency N/W	RX Tone/NAC	TX Frequency N/W	TX Tone/NAC	Mode					
COMMAND	CMD 3	170.6875	T4 / 136.5	166.5750	T4 / 136.5						
TACTICAL	NIFC T1	168.0500	T4 / 136.5	168.0500	T4 / 136.5						
AIR TO GROUND	A/G TAC	172.3500		172.3500							
Prepared by RESL(T) Steverson Moffa	t	Approved by PSC1(T)	Greg Sanders	Date 09/03/20	Time 2000						

Incident Name					Branch		Division	/Group
August C	omplex					V		W
Operational Pe	eriod 0700 - 1900				Date 09/04/2020			
			C	perations Personnel				
North Zone Ops	Dwight Snow / Chris Lundgren (T) Division/Group Sup			Division/Group Superv	visor Mike Malcolm / Jessica Vincent (T)			
Planning Ops	Jon Wallace / Aaron	Gay (T)		Air Attack Supervisor N	No.			
Branch Director	Michael Heard / Shav	wn Nagle (T	.)					
			Resou	irces Assigned this Perio	d			
Strike Team/Task I	Force/ Resource Designator	LWD		Leader	# Perso	ons Drop Off P	Γ./Time	Pick Up PT./Time
F2F2 FNC2 Chasta	Trinity	0/0	N Ailes	Crocomi	г			

	Resources Assigned this Period											
Strike Team/Task Force/ Resource Designator	LWD	Leader	# Persons	Drop Off PT./Time	Pick Up PT./Time							
E352 ENG3 Shasta-Trinity	9/9	Mike Gregory	5									
E313 ENG3 Shasta-Trinity	9/11	Elliot Groo	5									
E108 ENG3 J3 Contracting	9/12	Curtis	3									
E79 ENG3 Alder Creek	9/6	Esai Jasso	3									
E104 ENG6 Arrow Fire	9/1	Chris Desrosiers	3									
E66 WT2 Shasta-Trinity	9/11	Thaddeus Eason	1									
E-X DOZ4 6RNF	9/14	Dylan & Moore	2									
E-59 DOZ2 Lone Star	9/9	N. Stemple	1									
E-270 DOZ2 CM Dozer	9/9	Steven Edsall	1									
E66 Excavator Stoney Creek	9/9	Luke Andrew	1									
TFLD (T)	9/12	Keith Rohrs	1									
HEQB	-	Jack Turner	1									
HEQB	-	Cody Camara	1									
O-402 FMOD Wildfire Resources & Services	9/14	Paul Joslin	2									
O-404 FMOD Jamison General Land Mgmt.	9/13	Lawrence Dolezal	2									
O-505 FMOD Payette Tree Service	9/17	John Bellrose	2									
Equipment Operator	9/2	Dustin Wenger	1									
O-555 SOFR	9/14	Jason Jones	1									
O-329 EMPF	9/9	Kevin Klytta	1									

Control Operations/Work Assignments:

- Monitor fire in wilderness.
- Construct direct and indirect line construction on the Shasta-Trinity National Forest. Hold existing line.
- Coordinate with resources on Shasta-Trinity National Forest and the Six Rivers National Forest.

Special Instructions:

Use caution around snags and flag as needed for safety; Use caution when driving on roadways and on the fireline; Backhaul excessive equipment and trash. Follow all COVID protocols and precautions; READS will call DIVS when entering.

	Division/Group Communication Summary											
Function	Channel Name	RX Frequency N/W	RX Tone/NAC	TX Frequency N/W	TX Tone/NAC	Mode						
COMMAND	CMD 5	173.7500	T4 / 136.5	163.0375	T4 / 136.5							
TACTICAL	NIFC T2	168.2000	T4 / 136.5	168.2000	T4 / 136.5							
AIR TO GROUND	A/G TAC	172.3500		172.3500								
Prepared by RESL(T) Steverson Moffat		Approved by PSC1(T)	Greg Sanders	Date 09/03/20	Time 2000							

ICS 204 3/2007

Incident Name			Branch		Division/Group			
August Com	plex	li T						
Operational Peri	od 0700 - 1900		Date 09/04/2020					
Operations Personnel								
South Zone Ops	Paul Reynolds / Derrick Moore (T)	Division/Group Supervis	or	R. Beery				
Planning Ops	Jon Wallace / Aaron Gay (T)	Air Attack Supervisor No) .					
Branch Director	Michael Womack / Kerry Clark (T)							
	P	Pasaurcas Assigned this Dar	iod					

branch birector Michael Womack /	Kerry Cidi	` '			
		Resources Assigned t	his Period	,	
Strike Team/Task Force/ Resource Designator	LWD	Leader	# Persons	Drop Off PT./Time	Pick Up PT./Time
E-187 ENG3 Outback Fire	9/8	Lance Wolleboek	4		
E-39 ENG3 Shiloh 215 (OOS 9/3 & 9/4)	(9/18)	Ron Thalacker	3		
E-128 ENG4 Flashback Fire 26	9/4	Richard Orosco	2		
E-127 ENG4 Rattlesnake Ridge 09	9/5	Jermaine Allen	3		
E-12 ENG6 Clearwater	9/6	Paul Shultz	3		
E-16 ENG6 Criddle 60*	9/3	Paul Criddle	3		
E-11 ENG6 Sundance*	9/3	Matt Abbe	3		
E-194 ENG6 Stark Corporation	9/10	Tommy Pavao	3		
E-17 DOZ2 Humphrey	9/9	Ron Humphrey	2		
E-425 DOZ2 MNF3	9/12	Derek Lamb	1		
E-135 DOZ2 Dodge Boys Excavating	9/9	Jeff Werry	1		
E-27 WT Precision Towing 36	9/7	Greg Carter	1		
E-115 WT Outdoor Vac Services	9/8	David Antley	2		
O-366 TFLD	9/11	Jason Wickhizer	1		
O-360 TFLD	9/11	Dale Woitas	1		
O-150 TFLD (T)	9/4	Zach Boness	1		
O-636 TFLD(T)	9/16	Bill Bettencourt	1		
O-397 FMOD God and Country	9/13	William Ries	2		
O-503 FMOD Swedberg Contracting	9/17	Justin Foss	2		
O-512 FMOD Fallers Inc	9/17	Jerry Heinecke	2		
O-219 SOF2	9/7	Troy Floyd	1		
O-149 SOFR (T)	9/12	Lem Johnson	1		
O-497 READ	9/7	Robert Weaver	1		
O-69 REAF(T)	9/6	Lowell Thomas	1		
O-519 REAF	9/13	Jason Martin	1		
O-421 READ	9/10	Derek Eysenbach	1		
O-324 EMPF	9/9	John Moody	1		

Control Operations/Work Assignments:

(1) Implement defensive firing operations around Lee Logan Camp as necessary. (2) Hold Hull Fire east of M1 road. (3) Construct dozer line from M61 road down to Black Butte Wild and Scenic River corridor along historic fire line.

Special Instructions- Contact READ for locations of naturally occurring asbestos. READS will call DIVS when entering.

*Extension application may be pending.

Division/Group Communication Summary											
Function	Channel Name	RX Frequency N/W	RX Tone/NAC	TX Frequency N/W	TX Tone/NAC	Mode					
COMMAND	CMD 6	170.0500	T4 / 136.5	167.0750	T4 / 136.5						
TACTICAL	NIFC T3	168.6000	T4 / 136.5	168.6000	T4 / 136.5						
AIR TO GROUND	A/G TAC	172.3500		172.3500							
Prepared by RESL(T) Steverson Moffat		Approved by PSC1(T) Greg S	anders	Date 09/03/20	Time 2000						

ICS 204 3/2007

aul Reynolds / Derrick Moore on Wallace / Aaron Gay (T) lichael Womack / Kerry Clark e/ Resource Designator falley 3491 t 604 ire	LWD 9/10 9/5 9/6	Operations Performance Resources Assigne Leader John Cox Josh Collum	Division	Date n/Group Supervisor I eriod # Persons		/ic Doig / Co	Colten Moor (T)
aul Reynolds / Derrick Moore on Wallace / Aaron Gay (T) lichael Womack / Kerry Clark e/ Resource Designator falley 3491 t 604	LWD 9/10 9/5 9/6	Resources Assigne Leader John Cox	Division	n/Group Supervisor I	visor \	/ic Doig / Co	
in Wallace / Aaron Gay (T) lichael Womack / Kerry Clark e/ Resource Designator 1 falley 3491 t 604	LWD 9/10 9/5 9/6	Resources Assigne Leader John Cox	Division	ck Supervisor I	No.		
in Wallace / Aaron Gay (T) lichael Womack / Kerry Clark e/ Resource Designator 1 falley 3491 t 604	LWD 9/10 9/5 9/6	Leader John Cox	Air Atta	ck Supervisor I	No.		
e/ Resource Designator alley 3491 t 604	LWD 9/10 9/5 9/6	Leader John Cox		riod		Time	
e/ Resource Designator 1 Calley 3491 t 604	LWD 9/10 9/5 9/6	Leader John Cox	d this Per		Drop Off PT./	Time	
1 Falley 3491 t 604	9/10 9/5 9/6	Leader John Cox	d this Pe		Drop Off PT./	Time	
1 Falley 3491 t 604	9/10 9/5 9/6	John Cox		# Persons	Drop Off PT./	Time	•
alley 3491 t 604	9/5 9/6					_	Pick Up PT./Time
alley 3491 t 604	9/6	Josh Collum		20			
t 604	· · · · · · · · · · · · · · · · · · ·	- I		7			
	0.70	John Hovey		3			
re	9/8	Chris Schiuefell	oein	3			
	9/12	Jesse Schmidt		3			
E-273 DOZ2 STF 52		Craig Martin		2			
	9/11	Gary Quinones		1			
e	9/11	Tanner Parks		1			
-281 DOZ2 North State		George Poe		1			
-116 WTS2 Rocky Point 101		Shawn Shelevy		1			
	9/8	Dave Pierce		1			
	9/11	Anthony Macie	I	1			
	9/16	Clayton Cooper		1			
e Fallers	9/12	Bill Smith		2			
tter 1	9/12	James LeClair		2			
eline Forestry	9/15	Kade Doyle		2			
	9/14	Butch Sunkler		2			
	9/7	Troy Floyd		1			
	9/11	Lem Johnson		1			
	9/10	Derek Eysenba	ch	1			
	9/13	Jason Martin		1			
	9/6	Lowell Thomas		1			
	9/9	John Moodv		1			
elir	er 1 ne Forestry	9/11 9/16 9/16 Fallers 9/12 or 1 9/12 ne Forestry 9/15 9/14 9/7 9/11 9/10 9/13	9/11 Anthony Macie 9/16 Clayton Cooper 9/12 Bill Smith 9/12 James LeClair 1 9/15 Kade Doyle 9/14 Butch Sunkler 9/7 Troy Floyd 9/11 Lem Johnson 9/10 Derek Eysenbac 9/13 Jason Martin 9/6 Lowell Thomas	9/11 Anthony Maciel 9/16 Clayton Cooper Fallers 9/12 Bill Smith 9/12 James LeClair ne Forestry 9/15 Kade Doyle 9/14 Butch Sunkler 9/7 Troy Floyd 9/11 Lem Johnson 9/10 Derek Eysenbach 9/13 Jason Martin 9/6 Lowell Thomas	9/11 Anthony Maciel 1 9/16 Clayton Cooper 1 Fallers 9/12 Bill Smith 2 9/12 James LeClair 2 ne Forestry 9/15 Kade Doyle 2 9/14 Butch Sunkler 2 9/7 Troy Floyd 1 9/11 Lem Johnson 1 9/10 Derek Eysenbach 1 9/13 Jason Martin 1 9/6 Lowell Thomas 1	9/11 Anthony Maciel 1 9/16 Clayton Cooper 1 Fallers 9/12 Bill Smith 2 9/12 James LeClair 2 ne Forestry 9/15 Kade Doyle 2 9/14 Butch Sunkler 2 9/7 Troy Floyd 1 9/11 Lem Johnson 1 9/10 Derek Eysenbach 1 9/13 Jason Martin 1 9/6 Lowell Thomas 1	9/11 Anthony Maciel 1 9/16 Clayton Cooper 1 Fallers 9/12 Bill Smith 2 9/12 James LeClair 2 ne Forestry 9/15 Kade Doyle 2 9/14 Butch Sunkler 2 9/7 Troy Floyd 1 9/11 Lem Johnson 1 9/10 Derek Eysenbach 1 9/13 Jason Martin 1 9/6 Lowell Thomas 1

future containment lines.

Special Instructions: Use caution around snags and flag as needed for safety; use caution when driving on roadways and on the fire line; backhaul excessive equipment and trash. Follow all COVID protocals and precautions. Contact READ for locations of naturally occurring asbestos. READS will call DIVS when entering. *Extension request pending

Division/Group Communication Summary											
Function	Channel Name	RX Frequency N/W	RX Tone/NAC	TX Frequency N/W	TX Tone/NAC	Mode					
COMMAND	CMD 6	170.0500	T4 / 136.5	167.0750	T4 / 136.5						
TACTICAL	NIFC T7	168.2500	T4 / 136.5	168.2500	T4 / 136.5						
AIR TO GROUND	A/G TAC	172.3500		172.3500							
Prepared by RESL(T) Steverson Moffat	t .	Approved by PSC1(T) (Greg Sanders	Date 09/03/20	Time 2000						

ICS 204 3/2007

Incident Name				Branch		Divisi	on/Group	
August Co	omplex				П		V	
Operational Pe	riod 0700 - 19	00		Date	09/04/2	020		
		Operatio	ns Personnel					
South Zone Ops	Paul Reynol	ds / Derrick Moore (T)	Division/0	Group Sup	ervisor	Vic Doig	Vic Doig / Colten Moor (T)	
Planning Ops	Jon Wallace	/ Aaron Gay (T)	Air Attack	Supervis	or No.			
Branch Director	Michael Wo	mack / Kerry Clark (T)						
		Resources Ass	signed this Perio	d				
Strike Team Brave	D LWD	Leader		Number Persons	Drop Off P	o Off PT./Time Pick Up PT		
STLM	9/25	Wiedow		1				
STLM	9/25	Rooper		1				
STML	9/25	CPT Watts / 1SGT King		2				
Rugged 4	9/25	Cordell / Hahn / 2LT Cooper		22				
Rugged 5	9/25	Lucer / Crowell / 2LT Penninger		22				
Rugged 6	9/25	Orsen / Allen / 2LT Barton		22				
Billings IA Bravo 2	9/25	Lorix		5				
SOFR	925	J. Drazinski		1				

Use caution around snags and flag as needed for safety; use caution when driving on roadways and on the fire line; backhaul excessive equipment and trash. Follow all COVID protocals and precautions.

Contact READ for locations of naturally occurring asbestos. READS will call DIVS when entering.

		Division/Group Cor	nmunication Summ	ary		
Function	Channel Name	RX Frequency N/W	RX Tone/NAC	TX Frequency N/W	TX Tone/NAC	Mode
COMMAND	CMD 6	170.0500	T4 / 136.5	167.0750	T4 / 136.5	
TACTICAL	NIFC T7	168.2500	T4 / 136.5	168.2500	T4 / 136.5	
AIR TO GROUND	A/G TAC	172.3500		172.3500		
Prepared by RESL(T) Steverson Moffa	t	Approved by PSC1(T) (Greg Sanders	Date 09/03/20	Time 2000	

ICS 204 3/2007

Incident Name					Branch	1		Divisi	ion/Group
August Co	mplex					I	V		J/N
Operational Per	riod 0700 - 1900				Date	09	9/04/2020		
			Oı	perations Person	nel				
South Zone Ops	Paul Reynolds / Derr	ick Moore	(T)	Division Superv	isor	Ric	hard Sinkovitz		
Planning Ops	Jon Wallace / Aaron	Gay (T)		Air Attack Sup I	No.				
Branch Director	James Sullivan								
		Re	sour	ces Assigned this	Period	•			
Strike Team/Task Fo	orce/ Resource Designator	LWD		Leader	Number	Persons	Drop Off PT./Ti	me	Pick Up PT./Time
E-23 ENG3 Spend	ce Industrial 3492*	8/31	Gale	n Pawson	3				
E-183 ENG3 Arche	er Mountain 15	9/6	Tom	Hatton	3				
O-519 REAF		9/13	Jaso	n Martin	1	•			

Control Operations/Work Assignments:

- Hold line.
- Patrol fire perimeter for hot spots from Knoll Springs Ridge to Forest Service boundary and Rattlesnake Creek.

Special Instructions:

Use caution around snags and flag as needed for safety,

Use caution when driving on roadways and on the fire line.

Backhaul excessive equipment and trash. Follow all COVID protocols and precautions.

READS will call DIVS when entering.

*Extension application may be pending.

	Div	vision/Group	Communication Su	ımmary		
Function	Channel Name	RX Frequency N/W	RX Tone/NAC	TX Frequency N/W	TX Tone/NAC	Mode
COMMAND	CMD 1	170.0000	T4 / 136.5	166.6750	T4 / 136.5	
TACTICAL	NIFC T5	166.7250	T4 / 136.5	166.7250	T4 / 136.5	
AIR TO GROUND	A/G TAC	172.3500		172.3500		
Prepared by RESL(T) Steverson Moffat	t	Approved by	PSC1(T) Greg Sanders	s	Date 09/03/20	Time 2000

ICS 204 3/2007

Incident Name				Branch		Division/Group
August Co	omplex				IV	0
Operational Pe	riod 0700 - 1900			Date (09/04/2020	
			Operations Personn	el		
South Zone Ops	Paul Reynolds / Derric	k Moore (T)	Division/Group	Supervisor	Shannon Banks	s 9/4 / Ray Reyes (T) x
Planning Ops	Jon Wallace / Aaron G	ay (T)	Air Attack Supe	rvisor No.		
Branch Director	James Sullivan					x = not checked ir
		Re	sources Assigned this	Period		
Strike Team/Task	Force/ Resource Designator	LWD	Leader	Number Persons	Drop Off PT./Time	Pick Up PT./Time
E-X ENG3 MDF	356*	9/2	Polly	5		
E-389 ENG3 KNF E	E-25 (Night Ops)	9/12	Philip Parashis	5		
E-390 ENG3 KNF E	E-378 (Night Ops)	9/12	Ben Grotting	5		
E-X ENG6 HB Fo	prestry	-	Hartman	3		
E-X ENG6 Rocky	/ Point	1	Flores	3		
E-199 ENG6 Wildl	and Fire Services (Night Ops)	9/12	David Hogrefe	3		
E-387 ITAC3 FS TF	8	9/12	Augustin Rodriguez	26		
E-X WT2 KNF 21	1*	9/2		2		
E-113 WTS2 Web	er Fire 266	9/7	Kyle Braegger	1		
E-455 SKG1 Chapi	man		Chapman	1		
C-60.2 TFLD (Elk M	1ountain)	-	Jackson	1		
C-60.3 HEQB (T)		-	Knoll	1		
O-236 FMOD Taco	ma Fallers	9/7	Tacoma Manuel	2		
O-400 FMOD Kyle	Jackson Tree Service	9/13	Kyle Jackson	2		
O-510 FMOD Cut F	Rite Inc.		Troy Otto	2		
O-326 EMPF		9/10	Cody Bennett	1		
O-323 EMPF (Nigh	t Ops)	9/9	Rick Bostian	1		
Control Operations/W						

Conduct tactical burnouts as directed by DIVS. Continue holding and mop up operations. Patrol containment lines.

Special Instructions:

- Use caution around snags and flag as needed for safety; use caution when driving on roadways and on the fireline; backhaul excessive equipment and trash. Follow all COVID protocols and precautions; READS will call DIVS when entering.
- SOFRs will maintain contact with resources as they transition along the control lines between DIV O and DIV R.

*Extension request may be pending.

		Division/Group Com	nmunication Summ	nary		
Function	Channel Name	RX Frequency N/W	RX Tone/NAC	TX Frequency N/W	TX Tone/NAC	Mode
COMMAND	CMD 1	170.0000	T4 / 136.5	166.6750	T4 / 136.5	
TACTICAL	NIFC T6	166.7750	T4 / 136.5	166.7750	T4 / 136.5	
AIR TO GROUND	A/G TAC	172.3500		172.3500		
				•		
Prepared by RESL(T) Steverson Moffa	t	Approved by PSC1(T) G	reg Sanders		Date 09/03/20	Time 2000

ICS 204 3/2007

Incident Name				Branch		Division/Group
August Co	mplex				IV	Ο
Operational Peri	iod 0700 - 19	00		Date	09/04/2020	
		Oŗ	perations Personn	el		
South Zone Ops	Paul Reynol	ds / Derrick Moore (T)	Division/Group	Supervisor	Shannon Bank	ks 9/4/ Ray Reyes (T) x
Planning Ops	Jon Wallace	/ Aaron Gay (T)	Air Attack Super	visor No.		
Branch Director	James Sulliv	an				x = not checked in
		Resour	ces Assigned this	Period		
Strike Team Charlie	LWD	Leader		Number Persons	Drop Off PT./Tim	e Pick Up PT./Time
STLM	9/25	W. Palin		1	0900	1700
STLM	9/25	T. Hancock		1	0900	1700
STML	9/25	CPT Ketchum		1	0900	1700
Rugged 7	9/25	M. Mueller / R. McCullough / 1	1LT Habiger	22	0900	1700
Rugged 8	9/25	B. Johnson / 1LT Stacey		21	0900	1700
Rugged 9	9/25	T. House / L. Kupfer / 2LT Cam	pos	22	0900	1700
Rugged 10	9/25	T. Wiltse / L. Weaver / 1LT Ste	arus	22	0900	1700
Billings IA Alpha 2	9/25	D. Stark		4	0900	1700
Billings IA Bravo 2	9/25	K. Zimmer		4	0900	1700
Control Operations/Wo	ork Assignments:					
Hold and mop up 1	4 miles of fire	line. Work closely with Divisio	on Supervisor.			
Special Instructions:						

Special Instructions:

- Use caution around snags and flag as needed for safety; use caution when driving on roadways and on the fireline; backhaul excessive equipment and trash. Follow all COVID protocols and precautions; READS will call DIVS when entering.
- SOFRs will maintain contact with resources as they transition along the control lines between DIV O and DIV R.

*Extension request may be pending.

		Division/Group Com	munication Summ	nary		
Function	Channel Name	RX Frequency N/W	RX Tone/NAC	TX Frequency N/W	TX Tone/NAC	Mode
COMMAND	CMD 1	170.0000	T4 / 136.5	166.6750	T4 / 136.5	
TACTICAL	NIFC T6	166.7750	T4 / 136.5	166.7750	T4 / 136.5	
AIR TO GROUND	A/G TAC	172.3500		172.3500		
Prepared by RESL(T) Steverson Moffat	t	Approved by PSC1(T) G	reg Sanders		Date 09/03/20	Time 2000

ICS 204 3/2007

Incident Name						Bran	ch	Divisio	on/Group
August C	omplex						IV		R
Operational Pe	eriod 0700 - 1900					Dat	e 09/04/202	0	
			0	perations Pers	onnel				
South Zone Ops	Paul Reynolds / Der	rick Moore	e (T)	Division Supe	ervisor	Richar	d Sinkovitz / Shile	o Sprir	ngstead (T) LWD 9/10
Planning Ops	Jon Wallace / Aaron	n Gay (T)		Air Attack Su	p No.				
Branch Director	James Sullivan								x = not checked in
			Resou	rces Assigned t	his Perioc				
Strike Team/Task Fo	orce/ Resource Designator	LWD		Leader	Number	Persons	Drop Off PT./Tim	ne	Pick Up PT./Time
C-60 HC1 Elk Mo	untain	9/6	Jimmy Fo	ОХ	1	.9	(Moved from O 9/3	3/20)	
C-100 IHC Valyerm	0	9/15	Matthew	v Ramstead	2	.0			
C-31 HC2 Torres		9/7	Emilio Pe	eralta	2	.0			
C-57 HC2IA Diamo	ond Fire 16	9/5	Phillips		2	<u>.</u> 0			
E-198 ENG6 Wildla	nds 23 (Night Ops)	9/12	David Ho	ogrefe	:	3			
E-33 ENG3 J3 Con	tracting 9 (Night Ops)	9/14	Ryan Mit	tchell	:	3			
E-427 SKD2 Coasta	l Mountain Timber	9/17	Joel Alte	r		1			
O-79 SOF2		9/9	Tommy I	Hawkins		1			
O-149 SOFR(T)		9/12	Brian Plu	ıme		1			
O-497 REAF		9/7	Bob Wea	aver		1			
O-325 EMPF		9/9	Matthew	v Chacanaca		1			
O-626 EMTF (Night	: Ops – begin 9/4 or 9/5)	-	Brett Ro	berts		1			
		_							

Control Operations/Work Assignments

- Hold western flank of Hull Fire inside lines.
- Continue to hold and mop up spot fires along M1 road.
- Utilize tactical firing as directed to stay in front of the fire.
- Utilize aviation resources on spot fires when conditions are favorable.

Special Instructions

- Use caution around snags and flag as needed for safety.
- Use caution when driving on roadways and on the fire line.
- Backhaul excessive equipment and trash. Follow all COVID protocols and precautions.
- READS will call DIVS when entering.

		Division/Group Co	ommunication Sum	nmary		
Function	Channel Name	RX Frequency N/W	RX Tone/NAC	TX Frequency N/W	TX Tone/NAC	Mode
COMMAND	CMD 2	170.4125	T4 / 136.5	165.9625	T4 / 136.5	
TACTICAL	NIFC T1	168.0500	T4 / 136.5	168.0500	T4 / 136.5	
AIR TO GROUND	A/G TAC	172.3500		172.3500		
Prepared by RESL(T) Steverson Moffa	t	Approved by PSC	1(T) Greg Sanders		Date 09/03/20	Time 2000

ICS 204 3/2007

AIR OPERATIONS SUMMARY	Prepared By: Mike Mowery
SS 220	

SUNSET: 1936 SUNRISE: 0640 **END TIME:** 1930 START TIME: 0200 9/04/2020 2. OPS PERIOD DATE: **August Complex** 1. INCIDENT NAME:

Prepared Time: 1800

9/03/2020

Prepared Date:

5. TFR's: 8 point polygon Frequency: 124.2250 http://tfr.faa.gov Altitude 12,000 ft. **NOTAM # 0/9822** 4. Helibase Information: Stonyford Cargo (H-0) 39 22.32 122 34.04 39 43.16 122 08.48 Willits Helibase 39 27.04 123 22.3 **Orland Helibase** locations/number of dips/gallons taken. Track all drop locations/number of drops/gallons dropped. All GPS data to be collected in DEGREES, MINUTES, DECIMAL MINUTES format. Avoid 3. REMARKS (Safety Notes, Hazards, Air Operations Special Equipment, etc.): Track all dip site Retardant/foam/agent is dropped within these areas, immediately notify the AOBD and provide the following information: Lat/Long, estimated number of gallons and a map detailing the area. CAUTION: POWERLINES AND SMOKE DIP SITES: No dipping out of Eel River and Black Butte Creek Aerial Application of retardant/foam/agent within 300' of waterways, bodies of water, etc. If

6. PERSONNEL	NAME	PHONE #	7. FREQUENCIES	XX	¥	8. Medevac: Guard 821 @ Redding on request ALS Hoist. 24 hrs. Request through Dispatch on Command repeater—Lat/Long and Vis.
AOBD	Mike Mowery	870-615-0287	Air Tactics	172.4500	172.4500	AIRTANKERS- order thru ATGS
AOBD-t	Mike O'Leary	239-336-9789	Rotor Victor	124.2250	124.2250	HLCO: 2LM Bell 206 L4 Will use available helicopter as platform or fixed wing for ATGS
ASGS	Bob Yeager	318-613-3683	Command 4 Repeater Linked	172.6750 Tone: T4 136.5	163.0375 Tone: T4 136.5	
Willits Helibase	Kenon Smith	530-559-5676	A/G Tactical	172.3500	172.3500	
Orland Helibase	Mike Stelp	530-306-5711	A/G Command (Drone)	168.3375	168.3375	VLATs, Heavy Air tankers and SEATs as assigned
ATGS	Rick Thompson	970-209-6989	TOLC	172.1375	172.1375	
НСО	Dave Phillips	209-770-0904	CALCORD Calif. Air Ambulance	156.0750 Tone 156.7 (T6)	156.0750 Tone 156.7 (T6)	Missions: Recon, Buckets, Retardant, Medevac, Air Attack, Jumpers/Paracargo
			MNF Fire Net	171.5500	164.5000 T 1 2 5 6 9	Initial Attack w/in TFR, PSD w/ UAS
			Air Guard	168.6250 Tone 110.9	168.6250 No Tone	Repeater placement and maintenance
9. Aircraft						

REMARKS	PSD, IR, Video	Unavailable-1400	Ex, Buckets, Cargo, Crews	Recon, Cargo, Buckets, HLCO	
AVAIL START	0020	0220	0230	0220	
AVAIL	0200	0020	0020	0020	
BASE	GP	Orland	Orland	Orland	
TY MAKE/ MODEL	Drone	H60 Blackhawk A-106	Bell 212 A-81	Bell 206 L4 A-83	
ΤY	က	1	2	3	
FAA	UR-31	804PJ	911VR H-516	M12	
REMARKS	Ex, Buckets		Ex, Buckets, Cargo, Crews		
START	0220		0230		
AVAIL	0200		0200		
BASE	Willets		Willets		
MAKE/ MODEL	CH-47D A-75		ВеІІ 212 НР A-70		
ΤΥ	~		2		
FAA N#	61AJ		212HP H-514		

1				A INCIDENT NAME			O DATE/TIME DECEASED	2		COPEDATION	OBEBATIONAL BEDIOD DATE/TIME
ž	INCIDENT RADIO COMMUNICATIONS PLAN 1-205	MIMUNICALIONS		I. INCIDENT NAME			4. UAIE/IIME FREF	A PED		S. OT ERAIL	MAL TERIOD DATE/TIME
				August Complex North Ops	×		09/03/2020 1000			09/04/2020	09/04/2020 0700 - 09/05/2020 0700
					SIC RAL	4. BASIC RADIO CHANNEL UTILIZATION	UTILIZATION				
Ch#	Function	Channel Name	Assignment	RX Freq	W/N	RX Tone/NAC	TX Freq	M/N	TX Tone/NAC	Mode Analog (A) Digital (D) Mixed (M)	Remarks
_	COMMAND	CMD 8	UNASSIGNED	167.8375	z	T4 / 136.5	164.3875	z	T4 / 136.5	Α	C62
2	COMMAND	CMD 2		170.4125	z	T4 / 136.5	165.9625	Z	T4 / 136.5	٧	Alder Springs - C10
ო	COMMAND	CMD 3	DIV D	170.6875	z	T4 / 136.5	166.5750	z	T4 / 136.5	٧	Round Mtn - C11
4	COMMAND	CMD 4	DIV A, C	172.6750	z	T4 / 136.5	163.0375	z	T4 / 136.5	٨	Anthony Peak - C38
2	COMMAND	CMD 5	DIV W	173.7500	z	T4 / 136.5	163.8250	Z	T4 / 136.5	A	Tomhead - C40
9	TAC	NIFC T1	DIV D	168.0500	z	T4 / 136.5	168.0500	Z	T4 / 136.5	A	
7	TAC	NIFC T3		168.6000	z	T4 / 136.5	168.6000	Z	T4 / 136.5	٧	
8	TAC	NIFC T5	DIVA	166.7250	z	T4 / 136.5	166.7250	Z	T4 / 136.5	A	
6	TAC	NIFC T6	DIVC	166.7750	z	T4 / 136.5	166.7750	Z	T4 / 136.5	A	
10	TAC	NIFC T7		168.2500	z	T4 / 136.5	168.2500	Z	T4 / 136.5	A	
7	IATAC	NIFC T2	IA, DIV W	168.2000	z		168.2000	Z		٧	
12	COMMAND	CDF C7	ELKHORN / TATHAM	151.4600	z	T8 / 103.5	159.3900	z	T1 / 110.9	А	CALFIRE ELKHORN / TATHAM
13	A/G	A/G CMD	AIR COMMAND	168.3375	z		168.3375	z		٨	
14	A/G	A/G TAC	AIR TAC	172.3500	z		172.3500	z		٨	
15	MEDEVAC A/G	CALCORD	MEDICAL	156.0750	z	156.7	156.0750	Z	156.7	A	
16	AIRGUARD	GUARD	EMERGENCY	168.6250	z	CSQ	168.6250	z	110.9	∢	
5. S	5. Special Instructions:										
9.	6. I-205 Prepared By: Communications Unit Leader	mmunications Unit L	eader	Name:	Rob	Robert Harendt COML(t)	COML(t)		Signature:		Robert Harendt

	TOO CLOKE HISTORY		100	1 INCIDENT NAME			2 DATE/TIME DREDARED	VPEN.		3 OPERATIO	3 OBERATIONAL BEBIOD DATE/TIME
Ź	INCIDENT RADIO COMMUNICATIONS PLAN 1-203	MINIONICATIONS	LAN 1-205								מאבן בונסס סאובי וווויב
				AUGUST COMPLEX SOUTH OPS	Ľ	SOUTH	09/03/2020 1000			09/04/2020	09/04/2020 0700 - 09/05/2020 0700
				4. BAS	IC RAL	4. BASIC RADIO CHANNEL UTILIZATION	UTILIZATION				
Ch #	Function	Channel Name	Assignment	RX Freq	W/N	RX Tone/NAC	TX Freq	WW	TX Tone/NAC	Mode Analog (A) Digital (D) Mixed (M)	Remarks
~	COMMAND	CMD 1	DIV J/N, O	170.0000	z	T4 / 136.5	166.6750	z	T4 / 136.5	Α	St. John Mtn - C4
2	COMMAND	CMD 2	DIV R	170.4125	Z	T4 / 136.5	165.9625	z	T4 / 136.5	А	Alder Springs - C10
3	COMMAND	9 QWD	DIV T, V	170.0500	Z	T4 / 136.5	167.0750	z	T4 / 136.5	Α	Big Signal - C61
4	COMMAND	CMD 4		172.6750	Z	T4 / 136.5	163.0375	z	T4 / 136.5	А	Anthony Peak - C38
2	COMMAND	CMD 8	UNASSIGNED	167.8375	z	T4 / 136.5	164.3875	z	T4 / 136.5	А	C62
9	TAC	NIFC T1	DIV R	168.0500	Z	T4 / 136.5	168.0500	Z	T4 / 136.5	А	
7	TAC	NIFC T3	DIVT	168.6000	Z	T4 / 136.5	168.6000	z	T4 / 136.5	А	
8	TAC	NIFC T5	N/C VIO	166.7250	z	T4 / 136.5	166.7250	z	T4 / 136.5	Α	
6	TAC	NIFC T6	DIV O	166.7750	z	T4 / 136.5	166.7750	z	T4 / 136.5	Α	
10	TAC	NIFC T7	N VIQ	168.2500	z	T4 / 136.5	168.2500	z	T4 / 136.5	А	
11	IA TAC	NIFC T2	ΥI	168.2000	Z		168.2000	z		Α	
12	COMMAND	CDF C7	ELKHORN / TATHAM	151.4600	z	T8 / 103.5	159.3900	z	T1 / 110.9	А	CALFIRE ELKHORN / TATHAM
13	A/G	A/G CMD	AIR	168.3375	z		168.3375	z		Α	
4	A/G	A/G TAC	AIR TAC	172.3500	z		172.3500	z		Α	
15	MEDEVAC A/G	CALCORD	MEDICAL	156.0750	z	156.7	156.0750	z	156.7	Α	
16	AIRGUARD	GUARD	EMERGENCY	168.6250	z	CSQ	168.6250	z	110.9	۷	
5. S	5. Special Instructions:										
9.	6. I-205 Prepared By: Communications Unit Leader	mmunications Unit Le	eader eader	Name:	Rob	Robert Harendt COML(t)	COML(t)		Signature:	B	Robert Hanendt
								Ī			

1	. Incident	t Name		2. Operational Period Date/Time:					
August Comple	X			Date/Ti 09/04/					
3. EMS / Ambulance Serv	rices								
Name		Location			Phone & EMS Freque	encv	Ad	Ivanced Life Yes	Support (ALS) No
Butte Co. EMS Willows, CA		Willows, Ca	a		530-934-64			х	
Butte Co. EMS Collusa, CA		Collusa, CA	4		530-458-02	200		X	
Medic 1 Adventure Medics 4x4		Div A DP-1			Commar	ıd		Х	
Medic 2 American Ambulanc 4x4	е	Div O DP-11			Commar	ıd		Х	
Medic 3 American Ambulanc	е	Div D PASKETA SPIKE	CAMP		Commar	ıd		Х	
Medic 4 American Ambulanc	е	DIV A/V EEL RIVER SP	PIKE		Comman	ıd		Х	
Medic 5 American Ambulanc 4x4	е	DIV R/T DP10			Comman	ıd		Х	
Medic 6 STAR 4x4		DIV W Hopkins Fir	e		Comman	ıd		Х	
4. Air Rescue / Air Ambu	lance Serv	ices							<u>l</u>
Name		Phone			Ту	pe of A	ircraft	& Capability	
Enlo Flight Care Chic CA1531 Esplanade Chic 95926		800-344-186	3		Medical Air Ship	o, 1 Pat	ient D	ay and Nig	ht
REACH Air Medical 1524 East St. Redding, CA 96001.		800-338-404	5		Medical Air Ship	o, 1 Pat	ient D	ay and Nig	ht
REACH Air Medical 4615 Highland Springs Rd Lakeport, CA 95453.		707-324-2400			Medical Air Ship	o, 1 Pat	ient D	ay and Nig	ht
GUARD 821 Redding, CA					UH-60 HOIST, ALS, Day/Night				
H-101 CalFire Willits, CA		707-459-5336			HOIST, ALS, Day/Night				
H-205 CalFire Chico, CA					HOIST, ALS, Day/Night				
5. Hospitals (all times e	stimated fr	rom incident location)	ı		T	<u> </u>			
Name & Level		PS Datum – WGS 84 rees Decimal Minutes	Trave Air	el Time Gnd	Phone	Heli Yes	•	Ac	ddress
Glenn Medical Center	Lat: Long: VHF:	39 44.51' 122 51.02' TX/RX 156.075	15 min	50 min	530-934-1996	X		1133 West	t Sycamore St. ows, CA
Ukiah Valley Medical Center Level 2 Trauma	Lat: Long: VHF:	39° 9.18 123° 12.130 TX/RX 156.075	25 min	2.5 Hour	707-462-3111	х		275 Hosp	ital, Dr. Ukiah, CA
Enloe Medical Center Level 2 Trauma	Lat: Long:	39 44.5' 121 51.1	40 Min	2.0 Hour	530-895-9107	X			Esplanade ico, CA
	VHF: Lat: Long:	TX/RX 156.075 40 34.33' 122 23.26'	45 Min	2.25 Hour	530-225-6000	X			osaline Ave. ding, CA

MEDICAL PLAN (ICS 206 WF)

Mercy Medical Center Level 2 Trauma	VHF:	TX/RX 1	56.075						
U.C. Davis Hospital	Lat:	38 33.2'		45	2.25	916-734-3636	Х		2315 Stockton Blvd
Level 1 Trauma and	Long:	121 27.7		Min	Hour	Burn Unit			Sacramento, CA
Burn Center	VHF:	TX/RX 1	56.075			916-734-3790 ER			
6. Division / Crew Emerge	ency Pre-P	lan	U	Jpdate ar	nd discus	ss with assigned re	source	s daily.	
STONYFORD BASE CAI	MP	Point of C	ontact: Fron	tline Me	dical T	railer			
			onders & Cap				T) 870-8	867-749	5 @ Medical Trailer/Yurt
		Helispot: Lat: / Lonç Elevation:	Stonyford 390 22.32	d Cargo					
			cy at ICP Will Collusa Co.	ows call	Glenn C	o. Sherriff Dept (9	11). C	alling 9	111 from Base camp
AUGUST ICP		Point of Co	ontact: MED-L	Shanna	Ellis (EM	T) 318-229-6515, 31	8-224-0)421	
WILLOWS, CA		EMS Resp	onders & Ca	pability:	BLS				
DIVISION ALPHA		Point of C	ontact: Warı	ner EMF	PF/ Buc	han EMTF			
		EMS Resp	onders & Ca	pability:	ALS				
DIVISION CHARLIE			ontact: Leor	_					
		EMS Resp	onders & Ca	pability:	BLS				
DIVISION DELTA		Point of Co	ontact: Clarl	k EMPF					
		EMS Resp	onders & Ca	pability:	ALS				
DIVISION OSCAR			ontact: Benr onders & Ca						
DIVISION ROMEO		ontact: Chad onders & Ca							
DIVISION V/T	Point of Contact: Moody EMPF EMS Responders & Capability: ALS								
Division WHISKEY	Point of Contact: Kyletta EMPF EMS Responders & Capability: ALS								
			Point of Contact: Bostian EMPF						
DIV OSCAR	EMS Responders & Capability: ALS								
NIGHT OPS		Point of Co	ontact: Robe	erts EM	TF				
DIV ROMEO			onders & Ca						
7. Remote Aid Stations		Remote Camp Location(s)							
			Available on S	ite:	Basic M	edical Supplies			
		Ambulance	ETA:		Air –	Ground –			
8. Prepared By (Medical L	Jnit Leader)	9. Date/Tim	пе	10. Re	eviewed By (Safety	Officer	.)	11. Date/Time
Sam Clark MEDL(t)			09/03/2020		Patrick	Sheridan			09/03/2020

MEDICAL PLAN (ICS 206 WF)

Line Emergency Day/Night:

Once any injury/illness has occurred:

- Ensure patient receives immediate First Aid and care
- Crew Supervisor to contact Division Supervisor
- Division Supervisor to contact August Communications via on Command Channel and relay information on Medical Incident Report
- DO NOT USE THE INJURED PERSON'S NAME ON THE RADIO.
- MEDL and Incident Safety Officer will assist with the coordination of further medical care and mode of transportation.
- Ambulance and/or air resources will be coordinated through MEDL and SOF1.

Basecamp or ICP Emergency

Contact MEDL and SOF1 with patient complaint/condition and location.

• Notify Medical Unit of any injury/illness being transported to Medical Unit prior to transport.

WILDLAND FIRE COVID-19 SCREENING TOOL

Today or in the past 24 hours, have you had any of the following symptoms¹?

Symptom
Cough more than expected?
Shortness of breath or difficulty breathing?
Fever? Chills?
Muscle pain, outside your normal for firefighting?
Sore throat?
New loss of taste or smell?
Fatigue, outside your normal for firefighting?
Headache, outside your normal for firefighting?
Congestion or runny nose, outside your normal for firefighting?
Nausea or vomiting
Diarrhea
* Take temperature with no-touch thermometer, if available *

Instructions for Screening

Item	What to Do
If resource has a cough that is more than expected, shortness of breath or difficulty breathing, or any other symptoms listed.	DO NOT MOBILIZE
At Entries:	DO NOT ANNOUNCE
Consider adequate number of personnel needed for screening. Although medical personnel are ideal, screeners do not have to be medically trained.	Ask individual to step aside and follow the steps below.
If resource has cough, shortness of breath or difficulty breathing, or any other listed symptoms including fever (over 100.4) at entry.	

Steps to follow
Escort symptomatic individual to isolation area.
Isolation support personnel should begin documentation.
Have symptomatic individual contact Supervisor for further direction.
Notify public health officials.
Have individual transported as appropriate.
Protect and secure any collected Personal Identifiable Information (PII) or Personal Health Information (PHI).

¹ Symptoms of Coronavirus

https://www.cdc.gov/coronavirus/2019-ncov/symptoms-testing/symptoms.html

Mendocino National Forest August Complex COVID Mitigation Flow Chart

COVID-19 Operational Flow Chart Personnel shall be screened for S&S of COVID-19 All supervisors shall take team member temperatures daily and monitor their personnel and temperature checked at Check-IN All Personnel Shall: Signs & Symptoms Include: Practice Physical Distancing Chills or Fever > 100.4 Wear a Mask when less than 6' from others Cough, and/or Short of Breath Shall self-monitor for S&S Loss of taste or smell, sore throat Wash hands often / use hand sanitizer Congestion, runny nose Avoid facial contact with your hands Fatigue, headache, body aches Notify the medical unit of any flu-like S&S Nausea or Vomiting (Do not report to your assignment if you are Do not share tools /equipment Personnel who develop flu-like symptoms shall: Notify their immediate supervisor Report to the medical tent for evaluation Medical Unit Will: Evaluate personnel / make recommendations Track personnel for the incident Contact-Tracing Make necessary team notifications (Shanna Ellis Team MEDL Covid-19 318-229-6515 or 318-224-0421) Personnel Experiencing Flu-Like symptoms shall be tested: Seek medical care for further testing (Testing sites will be provided by the MEDL)' If COVID-POSITIVE: Further documentation may be required Personnel shall isolate in designated Refer to R5 COVID-19 Response Action location Process OR Code Supervisor Should: Personnel: Continue to self-monitor Make notifications to home unit Do not report to your assignment if you are Begin agency work-comp process sick and notify supervisor and Medical Unit Complete the DEMOB process

QR Code for R5 Covid Flow chart and Southern Area Blue Team Covid Mitigation Plan

IMT will provide direction and support until received by the home unit





CHECK-IN PROCEDURES

Virtual Check-In: Please complete online check-in with your smart phone.

Use your Resource Order and Incident Qualification Card to complete the check-in information accurately. For CREWS, only the leader must check in online. For all other resources with multiple people per resource order number, all people should complete check-in.

1.SCAN THE QR CODE and COMPLETE the form in its entirety.



2.EMAIL RESOURCE ORDER AND MANIFEST TO:



or 2020.augustcomplex.resources@firenet.gov

If you do not have the capability or information needed to complete online check-in on your smart phone, please come to Check-In Trailer and knock on the door and someone will come outside to assist you with check-in. Thank You!

Base Camp Check-in Trailer Hours 0600 – 2000

Willows ICP Check-In Hours 0700-2100

FINANCE

Send all finance documentation (SIGNED CTR/shift ticket/AD forms/inspections/etc) to:

2020.augustcomplex.finance@firenet.gov



When submitting a finance document to finance please use the following format in your email subject line:

Resource order number_Last name, First name_Document type_Date *Casual Hires add "AD" after Date*

Examples:

0-2_Duck, Daffy_CTR_0821_AD
O-4_Bear, Smokey_CTR_0821
E-34_Bob's Dozer_ST_0821
C-3 Smoky Hot Shots CTR 0821

For all other Issues/questions use the email above. Be specific in the subject line to ensure your email is directed to the appropriate finance contact.

Document Type	Abbreviation
Crew Time Report SF-261	CTR
Emergency Equipment Shift Ticket OF-297	ST
Resource Order	RO
All Inspections	Inspection
All agreements	Agreement
Casual Hire Form	СН
Invoice	INV
General Message ICS-213	GM
Miscellaneous	MISC

	Te	entative DMOB September 4 to Septemb	er 7		
DEMOB DATE	REQ#	RESOURCE NAME	KIND	TRV	JETPORT
09/04/2020	E-11	ENG6 SUNDANCE FIRE 5	ENG6	POV	
09/04/2020	E-15	ENG6 TEXAS FIRE SERVICE 15	ENG6	POV	
09/04/2020	E-16	ENG6 CRIDDLE CONTRACTING 60	ENG6	POV	
09/04/2020	E-18	DOZ2 ROSEVEAR LLC	DOZ2	POV	
09/04/2020	E-19	DOZ2 HENTHORN EQUIPMENT	DOZ2	POV	
09/04/2020	O-43	OOSAHWE, PHILLIP DEWAYNE	DIVS	REN	FAI
09/04/2020	O-45	CONES, SCOTT T	DIVS	AOV	SMF
09/04/2020	O-88	BAKKER, BILL R	ABRO	REN	SMF
09/05/2020	E-3	MASTICATOR BOOM MOUNTED T2-DIVERSIFIED RESOURCES	MAST	POV	
09/05/2020	E-128	ENG4 FLASHBACK FIRE 26	ENG4	POV	
09/05/2020	E-88884	ENG6 MNF UTILITY 352	ENG6		
09/05/2020	O-104	MCKIBBEN, MELISSA	HEBM	AOV	FAT
09/05/2020	O-126	ASPREY, MICHAEL	AREP		SAC
09/05/2020	O-129	RIDENOUR-CHAMBERLIN, SARAH	REAF		SMF
09/05/2020	O-150	BONESS, ZACHARY	TFLD	AOV	FLG
09/05/2020	O-286.44	ARTEAGA, JANE E	LSC1	OTH	SMF
09/05/2020	O-415	MCKINNEY, WESLEY JACOB	DIVS		LIT
09/06/2020	E-4	MASTICATOR-BOOM MOUNTED-T2-ZEBS TREE SERVICE	MAST	POV	
09/06/2020	E-21	WTS2 PARTRIDGE CONST 14	WTS2	POV	
09/06/2020	E-44	ENG3 ALLIED	ENG3	POV	
09/06/2020	E-47	DOZ2 LET R BUCK	DOZ2		
09/06/2020	E-48	DOZ2 WYCOFF	DOZ2		
09/06/2020	E-88	COMMUNICATIONS TRAILER - T2 - OUTBACK FIREFIGHTING	TRLR	POV	
09/06/2020	E-105	WT2 HURLIMANN	WTS2	POV	
09/06/2020	E-107	WT2 NORTHSTATE EQIPMENT	WTS2	POV	
09/06/2020	E-127	ENG4 RATTLESNAKE RIDGE 09	ENG4	POV	
09/06/2020	E-130	ENG6 ALPINE WILDFIRE 8	ENG6	POV	
09/06/2020	E-376	WATER TENDER - TAHOE 31 - T2 - 31	WTT2	AOV	
09/06/2020	O-107	DAMANTI, APRIL	SCKN	AOV	SMF
09/06/2020	O-128	AVILA, ANGEL D	TFLD	AOV	
09/06/2020	O-146	KRAGE, PATRICK	DIVS	AR	GRB
09/06/2020	O-286.15	ANDERSON, JAMES R	PSC1	AR	BNA
09/06/2020	O-474	PACKARD, JASON JAMES	DIVS	AR	TPA
09/07/2020	E-12	ENG3 CLEARWATER 62	ENG3		
09/07/2020	E-53	ENGINE - T3 - ROGUE VALLEY 1FDYK84N6HVA57864	ENG4		
09/07/2020	E-93	EN4 JD FORESTRY 04	ENG4		
09/07/2020	E-126	ENG3 CA-SRF 321	ENG3	AOV	
09/07/2020	E-179	ENG3 TREASURE VALLEY 3491	ENG3	POV	
09/07/2020	E-243	MISC - SERVICE TRUCK W/ MECHANIC, T2 - 1GCHK29U05E2366	MEC		
09/07/2020	O-67	MCNEIL, BRENDON	TFLD		ABI
09/07/2020	O-69	THOMAS, LOWELL	READ		SMF
09/07/2020	O-133	MAKOWSKI, PAIGE	READ	AOV	SMF
09/07/2020	O-145	VINCENT, JESSICA	DIVS	AR	MCO
09/07/2020	O-177	STEWART, LEO E	BCMG	AOV	FAT
09/07/2020	O-220	OVERTON, LINDA GOLDMAN	HRSP	POV	SMF
09/07/2020	O-235	FMOD PACIFIC RIDGELINE FORESTRY LLC - PRF-	FMOD	POV	
09/07/2020	O-255	KEY, SARAH M	THSP	AR	ROA
09/07/2020	0-322	GASTON, ANDREW V	LOFR	AR	CHA
09/07/2020	O-337	TAYLOR, BRADLEY	TFLD	AOV	FSM
09/07/2020	O-351	ZAMORA, BILLY M	FSC1	AOV	ABQ
09/07/2020	O-494	NOURMOHAMA, MATTHEW DIAN	READ	AOV	
09/07/2020	O-556	WALLACE, HENRY	DRIV		SMF
09/07/2020	O-561	WESTMAN, MARK	HECM	AR	SEA

DMOB Instructions

Are you on the DMOB list? Are you supposed to be on the DMOB list?

If you are supposed to be on the DMOB list, there are several things you need to do before leaving the incident:

- Return all equipment to supply and communications.
- Does your vehicle need inspection from Ground Support? If so, get it done!
- Then proceed to the ICP in Willows to meet with finance.

When done call DMOB @ 540-798-2218 answer 5 short questions about your travel and be on your way!

Did you request an extension and your DMOB has not changed!? Talk with resources at Camp.

QUESTIONS? Call 540-798-2218



August Complex



Thank You Notes

Please provide the contact information for those people, groups or enterprises you wish to recognize for their efforts or contributions to the management of this incident.

Public Information:

(530) 487-4602

2020.augustcomplex@firenet.gov

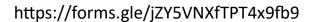
Mendocino National Forest: www.fs.usda.gov/mendocino

Facebook: www.facebook.com/MendocinoNF

Inciweb: inciweb.nwcg.gov/incident/6983/

Feel free to contact us with any questions that you have.

Scan the QR Code to be taken to a fillable Google Form

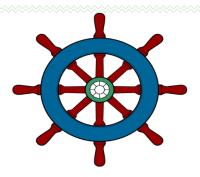






Human Resource Message





Navigate

Our ability to navigate through difficult situations has a lot to do with our ability to shift our perspectives. When we get locked into a particular viewpoint, an obstacle can appear overwhelming. Sometimes, we just need to step back and look at the situation from different angles. In doing so, we often can find ways to easily navigate around an obstacle that once appeared insurmountable. Some call this going with the flow.

When dealing with a difficult situation or challenge, do you react or respond? Are you thinking, "It's going to be my way or the highway" or "How do I need to look at this differently?"

If you would like a bit on coaching to shift your perspective, please feel free to contact your HRSP.

When you come to a fork in the road, take it. – Yogi (NY Yankees)

Tony Torres – HRSP Cell: 505-249-2341 or Anthony.torres@usda.gov

TRAINING MESSAGE

<u>Check-in</u> – If you have a position task book (PTB), please check in by scanning the QR code below to initiate the registration process. Please complete the form in its entirety. To complete the registration process, at your earliest convenience, please email a copy of your qualification card and position task book cover to Debra Burgos, TNSP at <u>debra.burgos@usda.gov</u> (if you have questions, please call 404-987-3256).

For your convenience, an electronic ICS-226 and Evaluation Record with be sent to you after you complete the registration process.



AUGUST COMPLEX TRAINEE REGISTRATION

<u>Demob</u> – In order to receive credit for your assignment, you must 'close out' with the Training Specialist prior to departure.

Close out requirements include:

- 1. Ensure your trainer(s)/evaluator(s) has/have initialed completed tasks in your PTB;
- 2. Obtain an Incident Performance Evaluation;
- 3. Obtain an Evaluation Record;
- 4. If evaluator initialed #1 on your Evaluation Record, ensure he/she signs as final evaluator (located on the backside of your PTB cover page);
- 5. Email all documentation (including item #3, when appropriate) to debra.burgos@usda.gov (please do not text);
- 6. Complete Exit Interview Scan QR Code below.




AUGUST COMPLEX TRAINEE EXIT INTERVIEW

A Message from the DOCL

Good morning! I'm your friendly Documentation Unit Leader (DOCL), and I'm providing this message to give you an idea of what is needed from you as far as documentation goes.

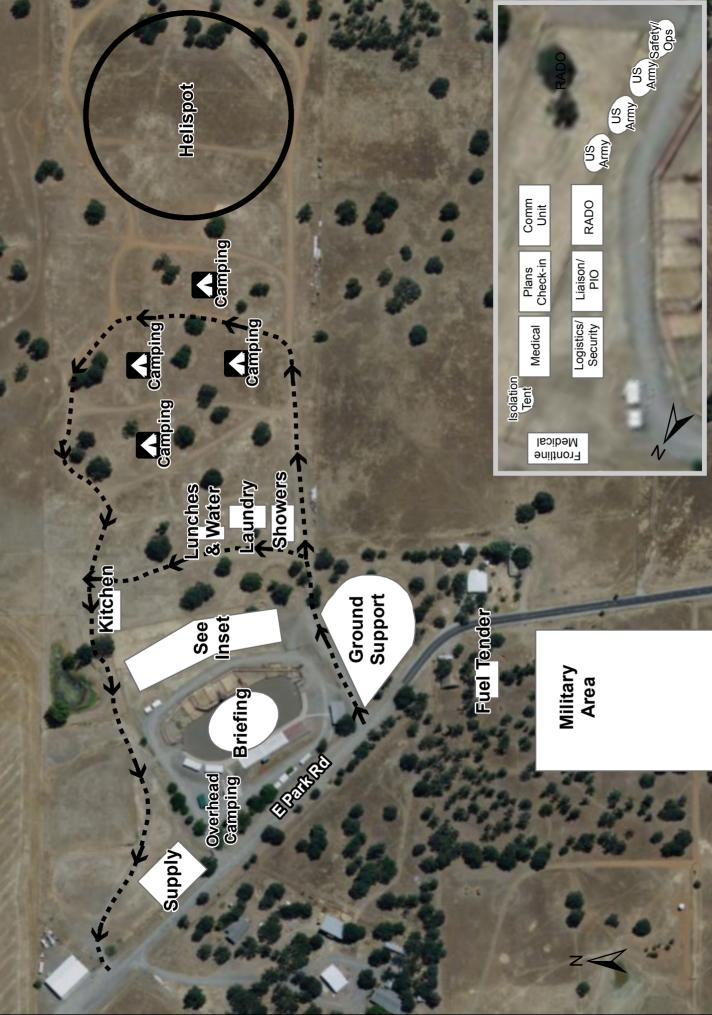
- The documentation that applies to each of you are Unit Logs (214s) and General Messages (213s). These can be submitted as a print or electronic copy. The unit log form (214) is found in the daily IAP, and is an important way of documenting anything significant that may have happened during your shift. These records can be very important, especially in the instance of an accident, so please try to get them turned in.
- About those 213s..... I only need the original or electronic document that was sent <u>to you</u>.
 If it is a carbon copy of a 213 that you sent to someone else, please keep that for your own records but I do not need it.
- There are many other documents that should be submitted during an incident, and I have a list available for your particular section at your request. I can also provide you with labeled folders if you need them.
- The new electronic filing system allows you to upload documents directly into Microsoft Teams and the eDoc Box. Please <u>do not</u> file these documents in the eDoc Box section folders, but use the folder called "9 TO BE FILED" instead. I have to use a specific naming convention, and this also allows me to know that something was submitted that I need to take care of. The folder is found in Teams under "Files > General > eDoc Box > Doc Box Template > 9 To Be Filed". For convenience you may create a folder in your section's channel called "To Be Filed", and I will be happy to copy the documents from there.
- If you do not have access to the Microsoft Teams, documentation can be emailed to me at chris_oelschlager@firenet.gov.
- Please send any original paper copies of documents to ICP as often as possible. A lot of paperwork comes in as a team leaves an incident, and this can be a challenging to handle in a short window of time.

Finally, I'm thrilled to be here working with you and want to assist however I can. Let me know how I can help and I will be happy to.



Thanks so much for your cooperation, Chris Oelschlager, DOCL chris_oelschlager@firenet.gov (270) 871-7302

Stonyford Base Camp



August Complex Contact List August Communications 24 Hour 925-817-9846

August Complex				our 925-817-9846	N		
Position	Name	Number	Position	Name	Number		
COMMAND and G	ENERAL STAFF		OPERATIONS				
Incident Commander	Mark Morales	479-264-7991	South Ops Sxn Chief; S Ops Sxn T	Paul Reynolds; Derrick Moore	662-418-9743; 252-229-0163		
Incident Commander (T)	Andy Baker	706-400-2150	North Ops Sxn Chief; N Ops Sxn T	Dwight Snow; Chris Lundgren	352-516-4969; xxx-xxx-xxxx		
Safety Officer	Brian Beisel	270-978-1610	Ops Branch I Dir.	Mike Brunson	706-266-4244		
Safety Officer	Pat Sheridan	540-490-1764	Ops Branch II Dir.	Michael Womack	434-547-2670		
Information Officer	Michael Williams	470-599-3926	Ops Branch II Dir. (T)	Kerry Clark	205-272-2424		
Liaison Officer	Jeff Owenby	828-388-0401	Ops Branch IV	James Sullivan	305-546-9358		
Liaison Officer	Andy Gaston	706-508-2363	Ops Branch V	Michael Heard	334-343-1624		
PLANS			Planning Ops	Jon Wallace	208-830-1853		
Plans Section Chief	Red Anderson	423-716-1350	Division A	Robert Wood	912-346-0978		
Plans Section Chief	Tom Lowry	918-429-4258	Division A (T)	Patrick Krage	715-891-2358		
Plans Section Chief (T)	Greg Sanders	540-529-3376	Division C	Kendall Carpenter	918-721-2502		
Plans Section Chief (T)	Jeff Adams	512-234-0220	Division C (T)	Robert Hoyle	707-621-2300		
Resources Unit	Joe Robles	803-727-8923	Division D	Jason Packard	352-232-6350		
Status Check-in	Allison Cochran	256-566-5509	Division T	Rocky Beery	864-200-5498		
Situation Unit	Scott Hamlet	918-448-3111	Division V	Vic Doig	352-493-3155		
FBAN	Mike Housh	912-281-1575	Division V (T)	Colten Moor	276-706-7729		
SOPL	Ben Rowland	870-490-0128	Division J/N	Richard Sinkovitz	912-464-9453		
Demob Unit	Henry Hickerson	540-798-2218	Division O	Shannon Banks	530-934-7758		
GISS	Mannin Dodd	540-239-1640	Division O (T)	R. Reyes	xxx-xxx-xxxx		
GISS	Geoff Holden	505-850-3308	Division R	Richard Sinkovitz	912-464-9453		
ITSS	Dan Leduc	318-613-0362	Division W	Mike Malcolm	910-770-0810		
DOCL	Chris Oelschlager	270-871-2302	Air Ops Branch Dir	Michael Mowery	870-214-0034		
Training Specialist	Debra Burgos	404-987-3256	Air Support Grp Sprvsr	Michael O'Leary	239-336-9789		
Human Resources Sp.	Tony Torres	505-249-2341	Air Support	Bob Yeager	318-613-3683		
Incident Meteorologist	Rick Davis	813-645-2323					
LOGISTICS			FINANCE				
Logistics Section Chief	Chris Alford	571-334-8549	Finance Section Chief	Billy Zamora	505-362-7001		
Medical Unit Leader	Shanna Ellis	318-229-6515	Finance Deputy	James Meredith	916-594-1722		
Supply Unit	Sandy Rhodes	501-282-0085	Procurement	Sherry Helmick	916-594-1866		
Ordering	Natalie Broce	540-798-7313	TIME T	Jessica Blackwell	205-275-2585		
Ground Support	Randy Chapin	601-405-5711	COMP	Donna Rogers	803-295-3033		
Facilities	Lewis Brostrom	763-226-8078	Covid Advisors				
Security Manager	Christopher Cooley		Covid Advisor	Gretchen Smith	360-965-5605		
Security Mgr (T)	Joshua Clemson	423-300-4701	Covid Advisor	John Kirkaldie	803-334-5731		
Comms Unit	Mark Spann	936-208-0488	Covid Advisor	Kimberly Briggs	541-945-6520		

1. Incident Name	-	2. Operational F	Period (Date / Time)		UNIT LOG
		From:	То:		ICS 214-OS
3. Unit Name / Designators			4. Unit Leader (Name an	d ICS Position)	
5. Personnel Assigned					
NAM	1E		ICS POSITION	НОМЕ	BASE
					× 4.
					-
	· · · · · · · · · · · · · · · · · · ·				
-					
			×		
6. Activity Log (Continue on	Reverse)				
TIME			MAJOR EVENTS		
		**			
		\$100 m			
					-
7. Prepared by:			Date / Time		
UNIT LOG		June	e 2000		ICS 214-OS

1. Incident Name		2. Operational Period	d (Date / Time)		UNIT LOG (CONT.)		
		From:	To:		UNIT LOG (CONT.) ICS 214-OS		
6. Activity Log (Continuation	n Sheet)						
TIME			MAJOR EVENTS				
	1						
	-						
	 						
	 						
	 						
		×					
				5			
	<u> </u>						
							
	<u> </u>						
	 						
7. Prepared by:	<u> </u>		Date / Time				
			24107				
UNIT LOG		June 200	00		ICS 214-OS		

Medical Incident Report

FOR A NON-EMERGENCY INCIDENT, WORK THROUGH CHAIN OF COMMAND TO REPORT AND TRANSPORT INJURED PERSONNEL AS NECESSARY.

FOR A MEDICAL EMERGENCY: IDENTIFY ON SCENE INCIDENT COMMANDER BY NAME AND POSITION AND ANNOUNCE "MEDICAL EMERGENCY" TO INITIATE RESPONSE FROM IMT COMMUNICATIONS/DISPATCH.

Use the following items to communicate situation to communications/dispatch.

I. C	ONTACT	COMMUNICATIONS	DISPATCH	(Verify co	rrect frequency	prior to	starting report)
------	--------	----------------	----------	------------	-----------------	----------	------------------

Ex: "Communications, Div. Alpha. Stand-by for Emergency Traffic."

Ex: "Commur	TATUS: Provide incident sui nications, I have a Red priority dical, IC is TFLD Jones. EMT	patient, unconscious, struc	k by a falling tree. Reques	tructure. sting air ambulance to Forest Road 1 a	at (Lat./Long.) This will be the	
Severity of Emergency / Transport Priority		□ RED / PRIORITY 1 Life or limb threatening injury or illness. Evacuation need is IMMEDIATE Ex: Unconscious, difficulty breathing, bleeding severely, 2° – 3° burns more than 4 palm sizes, heat stroke, disoriented. □ YELLOW / PRIORITY 2 Serious Injury or illness. Evacuation may be DELAYED if necessary. Ex: Significant trauma, unable to walk, 2° – 3° burns not more than 1-3 palm sizes. □ GREEN / PRIORITY 3 Minor Injury or illness. Non-Emergency transport Ex: Sprains, strains, minor heat-related illness.				
Nature of I	Injury or Illness			Duiof Commun	an af hairman Illana	
& Mechanism of Injury			Brief Summary of Injury or Illness (Ex: Unconscious, Struck by Falling Tre			
Transport Request				Air Ambulance / Short Haul/Hoist Ground Ambulance / Other		
Patient Location				,	Descriptive Location & Lat. / Long. (WGS84)	
Incident Name					ic Name + "Medical" ut Meadow Medical)	
On-Scene Incident Commander					Name of on-scene IC of Incident within an Incident (Ex: TFLD Jones)	
Patient Care					Name of Care Provider (Ex: EMT Smith)	
3. INITIAL PAT	IENT ASSESSMENT: Com	plete this section for each pa	tient as applicable (start with	the most severe patient)	,	
Patient Assessn	nent: See IRPG PAGE 106	3				
Treatment:						
4. TRANSPORT						
	, , , ,		t, intersection, etc.) or L	at. / Long.) Patient's ETA to Eva	acuation Location:	
Helispot / Extrac	ction Site Size and Hazard	S:				
	. RESOURCES / EQUIPMI					
				plints, Rope rescue, Wheeled litter, H.	AZMAT, Extrication	
Function	ATIONS: Identify State A Channel Name/Number	Receive (RX)	Tone/NAC *	Transmit (TX)	Tone/NAC *	
COMMAND	Channel Name/Number	Neceive (NA)	TOHE/NAC	Transmit (TA)	TOHE/NAC	
AIR-TO-GRND						
TACTICAL						
7. CONTINGENCY: Considerations: If primary options fail, what actions can be implemented in conjunction with primary evacuation method? Be thinking ahead.						

REMEMBER: Confirm ETA's of resources ordered. Act according to your level of training. Be Alert. Keep Calm. Think Clearly. Act

ICS 206 WF

Decisively.

8. ADDITIONAL INFORMATION: Updates/Changes, etc.