August Complex

Incident Action Plan

CA-MNF-000753 (P5NFP420 0508) FS CA-MNF-000753 (NGW4) DOI

September 5, 2020

0700-1900



Daily Schedule – Pacific Daylight Savings Time

0700 – Operational Briefing – Stonyford, ICP and Virtual 1000 – C&G –Virtual 1500 Pre-Planning Meeting – ICP and Virtual 1600 – Planning AP – ICP and Virtual 1800 – IAP Parts Due

Map QR Code



IAP QR Code



INCIDENT OBJECTIVES (ICS 202)

1. Incident Name: August Complex

2. Operational Period: Date From: 09-05-2020 Date To: 09-05-2020 Time From: 0700 Time To: 1900

3. Objective(s):

Leaders Intent:

Suppress the August Complex fires using management strategies and tactics that provide the highest likelihood of success given risks to responders.

Management Objectives:

- 1. Ensure the safety and wellbeing of emergency responders and the public by making timely risk-informed decisions that align with Agency values.
- 2. Protect natural and cultural resources of Federal, State, and Local interest by engaging agency resource advisors, partners and community stakeholders in effective communication and planning.
- 3. Develop and implement a strategic plan for the Hopkins Wilderness fires in collaboration with the Shasta-Trinity and Six Rivers National Forests.
- 4. Foster good relationships with local cooperators, stakeholders and the public by providing coordinated, accurate and timely information.
- 5. Keep costs commensurate with values at risk by working with the local unit and coordinating with the Agency Administrator and Incident Business Advisor.
- 6. Coordinate with the Forest's COVID-19 Advisor to ensure COVID mitigation measures are in alignment with Agency expectations and adapt as necessary to changing conditions.
- 7. Coordinate suppression efforts with CALFIRE and Shasta-Trinity National Forests on the Elkhorn Fire.

Control Objectives

- Hold the Glade and Tatham Fires south of the M2 road and Riley Ridge to Hull Canyon Road to the 302 Road. Coordinate closely with Crane Mills resources.
- Hold the Hull and Doe fires east of the M1 and north of the M3 roads, Brushy Ridge and Horse Ridge to M1 Road and west of the 306 Road.
- Construct and improve line along the Doane Ridge working closely with Resource Advisors in Black Butte Wild and Scenic River Corridor.

4. Operational Period Command Emphasis:

See attached Weather Forecast

General Situational Awareness:

See attached Safety Message

5. Site Safety Plan Required? Yes No X Approved Site Safety Plan(s) Located at:

6. Incident Action Plan (the items checked below are included in this Incident Action Plan):

	ICS 203		Safety Messag	e		Other Attachments:	
	ICS 204		Weather Forec	ast			
100	ICS 205		Fire Behavior				100
	ICS 206		Fire COVID-19	Screening			
	ICS 220						-
7. Pr	epared by:	Name: Jo	oseph Robles	Position/Title: RESL		Signature: Acceph Robles	Weenst
8. Ap	oproved by	Incident C	commander:	Name: Mark Mora Signature:	ales,		
IC	CS 202	IAF	Page2	Date/Time: 9/04	1/202	20	

ORGANIZATION ASSIGNMENT LIST (ICS 203)

3. Incident Commander(s)/ Agency Incident Coordinator and Command Staff 7. Operations Section: IC Mark Morales; Andy Baker (T) Ops Chief - North Dwight Snow Safety Officer Brian Beisel; Pat Sheridan, Ops Chief - North Dwight Snow Public Info. Officer Braining Operations Jon Wallace Aaron Cay (T) Lision Officer Gaston; Owenby; Hays Strategic Operations Ton Ledbetter Anthony DiMaggio (T) COVID Lialson Briggs; Kirkaldie; Smith Branch I. North Ope Agency/Organization Representatives: Division/Group A Wood / Krage (T) Agency/Organization Personnel Division/Group C Carpenter / Hoyle (T) USFS Dara Gould; Christine Hill; Frank Adby; Lois Shoemaker; Division/Group D Deets / Valdivicz (T) Kristen Law. Division/Group D Deets / Valdivicz (T) Shawn Nagie (T) Agency Rep Cal-Fire C. Thompson (TGU Unit Chief) Branch V - North Ops Shawn Nagie (T) J. R Anderson; Tom Lowry; Jeff Alex Myagishima Branch Director Michael Hourd Maccolin Suita (T) Division/Group W Maccolin Sm	1. Incident Name: A	ugus	t Complex	2. Operation	nal Period: Date From Time Fron		te To: 09-05-2020 ie To: 1900	
Safety Officer Brian Belsel; Pat Sheridan; Ops Chief - South Paul Reynolds / Derrick Moore(T) Public Info. Officer Williams; Krasko; Grandy; Nedlo (T) Planning Operations Jon Wallace Aaron Gay (T) Liaison Officer Briggs; Kirkaldie, Smith Branch I-North Ops Anthony DiMaggio (T) COVID Liaison Briggs; Kirkaldie, Smith Branch Director Mike Brunson Tim Nutley (T) Agency/Organization Personnel Division/Group A Wood / Krage (T) Agency/Organization Personnel Division/Group D Deets / Valdiviez (T) Agency/Organization Personnel Division/Group D Deets / Valdiviez (T) Agency/Organization Personnel Division/Group D Deets / Valdiviez (T) Agency Rep Cal-Fire C. Thompson (TGU Unit Chief) Branch Director Michael Heard Shawn Nagle (T) US Army COL Luka R. Donohue Division/Group W Matcolm Smith (T) & Admerson; Tom Lowny; Jeff Admerson; Tom Lowny; Jeff Admerson; Tom Lowny; Jeff Admerson; Tom Wickerson Division/Group V Division/Group V			s)/ Agency Incident Co	ordinator	7. Operations Section	:		
Public Info. Officer Williams; Krasko; Grandy; Nedio (T) Planning Operations Jon Wallace Aaron Gay (T) Lision Officer Gaston; Ovendry; Hays Strategic Operations Tom Ledbetter Anthony DiMaggio (T) COVID Liaison Briggs; Kirkaldie; Smith Branch I - North Ops Mike Brunson Tim Nutley (T) Agency/Organization Personnel Division/Group A Wood / Krage (T) Gaston; Control Control Personnel Division/Group D Deets / Valdiviez (T) Gaston; Control Personnel Division/Group D Deets / Valdiviez (T) READ Tom DeMeo Division/Group D Deets / Valdiviez (T) Agency Rep Cal-Fire C. Thompson (TGU Unit Chief) Branch V - North Ops BLM Alex Miyagishima Branch Director Michael Heard Shawn Nagle (T) US Army COL Luke R. Donohue Division/Group W Macolm Smith (T) & Vincent (T) Branch Director Michael Wonack Kerry Clark (T) Resources Unit Robles, Wilder, Moffat (T) Division/Group T <td>IC</td> <td>Mar</td> <td>k Morales; Andy Baker</td> <td>(T)</td> <td>Ops Chief - North</td> <td>Dwight Snow</td> <td></td>	IC	Mar	k Morales; Andy Baker	(T)	Ops Chief - North	Dwight Snow		
Liaison Officer Gaston; Owenby; Hays Strategic Operations Tom Ledbetter Anthony DiMaggio (T) CVUD Liaison Briggs; Kirkaldie; Smith Branch Director In Nutley (T) 4. Agency/Organization Representatives: Division/Group A Wood / Krage (T) Agency/Organization Personnel Division/Group C Carpenter / Hoyle (T) Websites Carlis Cools / Terry Nickerson Division/Group D Deets / Valdivicz (T) Agency/Rep Cal-Fire C. Thompson (TGU Unit Chief) Branch V - North Ops Agency Rep Cal-Fire Chompson (TGU Unit Chief) Branch V - North Ops Col Luke R. Donohue Division/Group W Macolm Smith (T): & Vincent (T) Division/Group W Macolm Smith (T): & Gas aders (T) Branch Director Michael Heard Shawn Nagle (T) Gold (Meric, Mofat (T) Division/Group W Branch Ti - South Ops Statation Unit Robles, Wilder, Mofat (T) Division/Group T Beery / Alves (T) Benobilization Unit Robles, Wilder, Mofat (T)	Safety Officer	Bria	n Beisel; Pat Sheridan;		Ops Chief - South	Paul Reynolds / Der	rrick Moore(T)	
COVID Liaison Briggs; Kirkaldie; Smith Branch I - North Ops 4. Agency/Organization Personnel Division/Group A Wood / Krage (T) Agency/Organization Personnel Division/Group A Wood / Krage (T) Agency/Organization Personnel Division/Group C Carpenter / Hoyle (T) Agency/Organization Personnel Division/Group D Deets / Valdiviez (T) Kisten Lark Division/Group D Deets / Valdiviez (T) Division/Group READ Tom DeMeo Division/Group W Deets / Valdiviez (T) Agency Rep Cal-Fire C. Thompson (TGU Unit Chief) Branch Director Michael Heard Shawn Nagle (T) US Army COL Luke R. Donohue Division/Group W Malcolm Smith (T) & Vincent (T) Statation Unit Henry Hickerson Division/Group T Beery / Alves (T) Demobilization Unit Henry Hickerson Division/Group T Beery / Alves (T) Stataton Unit Scott Hamlet Branch Director Michael Womack	Public Info. Officer	Willi	ams; Krasko; Grandy; N	ledlo (T)	Planning Operations	Jon Wallace	Aaron Gay (T)	
Agency/Organization Personnel Division/Group A Wood / Krage (T) Agency/Organization Personnel Division/Group A Wood / Krage (T) USS Dean Gould; Christine Hill; Frank Aeby; Lois Shoemaker; Kristen Lark Division/Group D Deets / Valdiviez (T) READ Tom DeMoo Division/Group D Deets / Valdiviez (T) Agency Rep Cal-Fire C. Thompson (TGU Unit Chief) Branch V - North Ops BLM Alex Miyagishima Branch Director Michael Heard Shawn Nagle (T) US Army COL Luke R. Donohue Division/Group W Malcolm Smith (T) & Stratem (T); Branch Director Michael Womack Kerry Clark (T) Statem (T); Greg Sanders (T) Branch Director Michael Womack Kerry Clark (T) Demobilization Unit Robles, Wilder, Moffat (T) Division/Group V Doig / Moor (T) Statemoting Specialist Dodd (Virtual); Holden (Remote) Division/Group V Doig / Moor (T) Immobilization Unit Scott Hamilet Branch V - South Ops Enery /	Liaison Officer	Gas	ton; Owenby; Hays		Strategic Operations	Tom Ledbetter	Anthony DiMaggio (T)	
4. Agency/Organization Representatives: Division/Group A Wood / Krage (T) Agency/Organization Personnel Division/Group C Carpenter / Hoyle (T) USRS Sisten Lark Division/Group D Deets / Valdiviez (T) Kisten Lark Division/Group D Deets / Valdiviez (T) RAD Tom DeMeo Division/Group D Deets / Valdiviez (T) Agency Rep Cal-Fire C. Thompson (TGU Unit Chief) Branch V - North Ops Malcolm BLM Alex Mingajshina Branch Director Michael Heard Shawn Nagle (T) US Army COL Luke R. Donohue Division/Group W Malcolm BLM Alex Mingajshina Branch Director Michael Womack Kerry Clark (T) OL Luke R. Donohue Division/Group T Beery / Alves (T) Smith of the Nons Resources Unit Robles, Wilder, Moffat (T) Division/Group T Beery / Alves (T) Demobilization Unit Scott Hamilet Branch Director Michael Momery Smithovir(T) Fire Behavior	COVID Liaison	Brig	gs; Kirkaldie; Smith		Branch	I – North Ops	·	
Agency/Organization Personnel Division/Group C Carpenter / Hoyle (T) USFS Frank Aebly: Lois Shoemaker; Kristen Lark Division/Group D Deets / Valdiviez (T) FMO Curtis Coots / Terry Nickerson Division/Group D Deets / Valdiviez (T) Agency Rep Cal-Fire C. Thompson (TGU Unit Chief) Branch V - North Ops Malcolm BLM Alex Miyagishima Branch Director Michael Heard Shawn Nagle (T) US Army COL Luke R. Donohue Division/Group W Malcolm Shawn Nagle (T) Branch Director Michael Heard Shawn Nagle (T) Malcolm J.R Anderson: Tom Lowny: Jeff Branch Director Michael Womack Kery Clark (T) Resources Uni Robles, Wilder, Moffal (T) Division/Group V Doig / Moor (T) Bersy / Alves (T) Division/Group V Doig / Moor (T) Sinkovitz / Reyes (T) / Springstead (T) Statuation Unit Scott Harniet Branch Director James Sullivan Sinkovitz / Reyes (T) / Springstead (T) GiS Specialist Dodd (Virtual); Holden (R					Branch Director	Mike Brunson	Tim Nutley (T)	
O J O Dean Gould; Christine Hill; Frank Aebly; Lois Shoemaker; Kisten Lark Division/Group Deets / Valdiviez (T) FMO Curtis Coots / Terry Nickerson Division/Group Deets / Valdiviez (T) READ Tom DeMeo Division/Group Deets / Valdiviez (T) Agency Rep Cal-Fire C. Thompson (TGU Unit Chief) Branch V - North Ops BLM Alex Miyagishima Branch Director Michael Heard Shawn Nagle (T) US Army COL Luke R. Donohue Division/Group W Malcolm Chief J.R Anderson; Tom Lowry; Jeff Branch Director Michael Womack Kerry Clark (T) Resources Unit Robles, Wilder, Moffat (T) Division/Group V Doig / Moor (T) Situation Unit Robles, Wilder, Moffat (T) Division/Group V Doig / Moor (T) Situation Unit Robles, Wilder, Moffat (T) Division/Group V Doig / Moor (T) Situation Unit Robles, Wilder, Moffat (T) Division/Group V Doig / Moor (T) Situation Unit Roble Notice / Merson; Division/Group V Doig / Moor (T)	4. Agency/Organizat	tion F	Representatives:		Division/Group	A	Wood / Krage (T)	
USFS Frank Aebly: Lois Shoemaker: Kisten Lark Division/Group D Dets / Valdivicz (T) FMO Curtis Coots / Terry Nickerson Division/Group READ Tom DeMoe Division/Group Agency Rep Cal-Fire C. Thompson (TGU Unit Chief) Branch Director Michael Heard Shawn Nagle (T) Malcolm BitM Ake Miyagishima Branch Director Michael Heard Shawn Nagle (T) Statum Terry Notes COL Luke R. Donohue Division/Group W Smith(T) & Vincent (T) Statum Terry Notes Gold Shawn Nagle (T) Branch Director Michael Heard Shawn Nagle (T) Statum Terry Notes Gold Shawn Nagle (T) Branch Director Michael Notesker (T) Simit(T) & Vincent (T) Resources Unit Robes, Wilder, Moffat (T) Division/Group T Beery / Alves (T) Statuation Unit Scott Hamiet Branch Director James Sulliva Sinkovitz / Reyes (T) / Springstead (T) Statuation Unit Henry Hickerson Division/Group Q/R Sinkovitz / Reyes (T) / Springstead (T) GlS Specialis Dodd (Virtual); Holden (Remote) Division/Group	Agency/Organization Personnel				Division/Group	С	Carpenter / Hoyle (T)	
READ Tom DeMeo Division/Group Agency Rep Cal-Fire C. Thompson (TGU Unit Chief) Branch V - North Ops BLM Alex Miyagishima Branch Director Michael Heard Shawn Nagle (T) US Army COL Luke R. Donohue Division/Group W Malcolm Status COL Luke R. Donohue Division/Group W Malcolm 5. Planning Section: Branch II - South Ops Michael Womack Kerry Clark (T) Adams (T): Greg Sanders (T) Branch Director Michael Womack Kerry Clark (T) Demobilization Unit Heny Hickerson Division/Group T Beery / Alves (T) Demobilization Unit Honsel Branch Director James Sullivan Sinkovitz / Reyes (T) / Springstead (T) Situation Unit Sott Hamilet Branch Director James Sullivan Sinkovitz / Reyes (T) / Springstead (T) GIS Specialist Dodd (Virtual); Holden (Remote) Division/Group O/R Sinkovitz / Reyes (T) / Springstead (T) Information Technology Leduc; Wyckoff (T); Shirley (T) Michael Mowery Michael O'Leary (T) Documentation Christine Oelschlager Air Ops Bran	US	FS	Frank Aebly; Lois Sho		Division/Group	D	Deets / Valdiviez (T)	
Agency Rep Cal-Fire C. Thompson (TGU Unit Chief) Branch V – North Ops BLM Alex Miyagishima Branch Director Michael Heard Shawn Nagle (T) US Army COL Luke R. Donohue Division/Group W Malcolm Smith (T) & Vincent (T) 5. Planning Section: Branch Director Michael Womack Kerry Clark (T) Chief J.R Anderson; Tom Lowry, Jeff Adams (T); Greg Sanders (T) Branch Director Michael Womack Kerry Clark (T) Resources Unit Robles, Wilder, Moffat (T) Division/Group T Beery / Alves (T) Demobilization Unit Henry Hickerson Division/Group V Doig / Moor (T) Situation Unit Scott Hamiet Branch Director James Sullivan Sinkovitz / Reyes (T) / Springstead (T) GIS Specialist Dodd (Virtual); Holden (Remote) Division/Group O/R Sinkovitz / Reyes (T) / Springstead (T) Information Technology Leduc; Wyckoff (T); Shirley (T) Information Technology Michael OLeary (T) Documentation Christine Oelschlager Air Ops Branch Dir. Michael Mowery Michael O'Leary (T) <t< td=""><td>FM</td><td>10</td><td>Curtis Coots / Terry Ni</td><td>ckerson</td><td>Division/Group</td><td></td><td></td></t<>	FM	10	Curtis Coots / Terry Ni	ckerson	Division/Group			
BLM Alex Miyagishima Branch Director Michael Heard Shawn Nagle (T) US Army COL Luke R. Donohue Division/Group W Malcolm Smith (T) & Vincent (T) 5. Planning Section: Branch II - South Ops Michael Womack Kerry Clark (T) Chief J.R. Anderson; Tom Lowry; Jeff Adams (T); Greg Sanders (T) Branch Director Michael Womack Kerry Clark (T) Demobilization Unit Robles, Wilder, Moffat (T) Division/Group T Beery / Alves (T) Demobilization Unit Henry Hickerson Division/Group V Doig / Moor (T) Situation Unit Scott Hamlet Branch Director James Sullivan Information for part of the south Ops GiS Specialist Dodd (Virtual); Holden (Remote) Division/Group O/R Sinkovitz / Reyes (T) / Springstead (T) Information Technology Leduc; Wyckoff (T); Shirley (T) D Deva Burgos Air Ops Branch MET Ricb Davis Dera Burgos Air Ops Branch Dir. Michael Mowery Michael O'Leary (T) Documentation Christine Oelschlager Air Ops Branch Dir. Michael Mowery Michael O'Leary (T) Strategic Ops Pla	REA	٩D	Tom DeMeo		Division/Group			
US Army COL Luke R. Donohue Division/Group W Malcolm Smith (T) & Vincent (T) 5. Planning Section: UR Anderson; Tom Lowny; Jeff Adams (T); Greg Sanders (T) Branch II - South Ops Chief J.R Anderson; Tom Lowny; Jeff Adams (T); Greg Sanders (T) Branch Director Michael Womack Kerry Clark (T) Resources Unit Robles, Wilder, Moffat (T) Division/Group T Beery / Alves (T) Demobilization Unit Henry Hickerson Division/Group V Doig / Moor (T) Situation Unit Scott Hamlet Branch IV - South Ops Sinkovitz / Reyes (T) / Springstead (T) GIS Specialist Dodd (Virtual); Holden (Remote) Division/Group O/R Sinkovitz / Reyes (T) / Springstead (T) Information Technology Leduc; Wyckoff (T); Shirley (T) Debra Burgos Air Ops Branch Sinkovitz / Reyes (T) / Springstead (T) Documentation Christine Oelschlager Air Ops Branch Dir. Michael Mowery Michael O'Leary (T) Bob Yeager IMET Rick Davis B. Finance/Administration Section: Bob Yeager 6. Logistics Section: Sandy Rhodes Deputy Chief </td <td>Agency Rep Cal-F</td> <td>ire</td> <td>C. Thompson (TGU Ur</td> <td>nit Chief)</td> <td>Branch</td> <td>V – North Ops</td> <td></td>	Agency Rep Cal-F	ire	C. Thompson (TGU Ur	nit Chief)	Branch	V – North Ops		
US Army CDL Luke R. Donohue Division/Group W Smith (T) & Vincent (T) 5. Planning Section: J.R Anderson; Tom Lowry; Jeff Adams (T); Greg Sanders (T) Branch Director Michael Womack Kerry Clark (T) Resources Unit Robles, Wilder, Moffat (T) Division/Group T Beery / Alves (T) Demobilization Unit Henry Hickerson Division/Group T Beery / Alves (T) Situation Unit Kotles, Wilder, Moffat (T) Division/Group V Doig / Moor (T) Situation Unit Henry Hickerson Division/Group V Doig / Moor (T) Situation Unit Kerry Clark (T) Branch Director James Sullivan Sinkovitz / Reyes (T) / Springstead (T) GIS Specialist Dodd (Virtual); Holden (Remote) Division/Group O/R Sinkovitz / Reyes (T) / Springstead (T) Information Technology Leduc; Wyckoff (T); Shirley (T) Sinkovitz / Reyes (T) Documention Chrisine Oelschlager Air Ops Branch Dir. Michael Mowery Michael Cleary (T) Documention Rick Davis Strategic Ops Planner Ben Rowland Air Ops Branch Dir. Michael O'Leary (T) Oucumention </td <td>В</td> <td>BLM</td> <td>Alex Miyagishima</td> <td></td> <td>Branch Director</td> <td>Michael Heard</td> <td>Shawn Nagle (T)</td>	В	BLM	Alex Miyagishima		Branch Director	Michael Heard	Shawn Nagle (T)	
Chief J.R. Anderson; Tom Lowry; Jeff Adams (T); Greg Sanders (T) Branch Director Michael Womack Kerry Clark (T) Resources Unit Robles, Wilder, Moffat (T) Division/Group T Beery / Alves (T) Demobilization Unit Henry Hickerson Division/Group V Doig / Moor (T) Situation Unit Scott Hamlet Branch IV - South Ops Fire Behavior Analyst Michael Housh; Kelly Cagle Branch Director James Sullivan GIS Specialist Dodd (Virtual); Holden (Remote) Division/Group O/R Sinkovitz / Reyes (T) / Springstead (T) Information Technology Leduc; Wyckoff (T); Shirley (T) Deversion/Group O/R Sinkovitz / Reyes (T) / Springstead (T) Strategic Ops Planner Ben Rowland Air Ops Branch Deversion/Group O/R Sinkovitz / Reyes (T) Documentation Christine Oelschlager Air Ops Branch Michael Mowery Michael O'Leary (T) Documentation Christine Oelschlager Air Support Bob Yeager Bob Yeager 6. Logistics Section: 8. Finance/Administration Section: Security Sandy Rhodes <	US Ar	rmy	COL Luke R. Donohue)	Division/Group	W		
Adams (T): Greg Sanders (T) Bianten Director Michael Wonlack Reny Clark (T) Resources Unit Robles, Wilder, Moffat (T) Division/Group T Beery / Alves (T) Demobilization Unit Henry Hickerson Division/Group V Doig / Moor (T) Situation Unit Scott Hamlet Branch IV - South Ops V Doig / Moor (T) Situation Unit Kenry Calif, Kelly Cagle Branch Director James Sullivan Sinkovitz / Reyes (T) / Springstead (T) GIS Specialist Dodd (Virtual); Holden (Remote) Division/Group O/R Sinkovitz / Reyes (T) / Springstead (T) Information Technology Leduc; Wyckoff (T); Shirley (T) O/R Sinkovitz / Reyes (T) / Springstead (T) Strategic Ops Planner Ben Rowland Air Ops Branch Michael O'Leary (T) Documentation Christine Oelschlager Air Support Michael O'Leary (T) IMET Rick Davis S Finance/Administruturuturuturuturuturuturuturuturut	5. Planning Section:				Branch	II – South Ops		
Demobilization Unit Henry Hickerson Division/Group V Doig / Moor (T) Situation Unit Scott Hamlet Branch IV – South Ops Fire Behavior Analyst Michael Housh; Kelly Cagle Branch Director James Sullivan GIS Specialist Dodd (Virtual); Holden (Remote) Division/Group O/R Sinkovitz / Reyes (T) / Springstead (T) Information Technology Leduc; Wyckoff (T); Shirley (T) O/R Sinkovitz / Reyes (T) / Springstead (T) Training Specialist Debra Burgos Air Ops Branch O/R Sinkovitz / Reyes (T) / Springstead (T) Strategic Ops Planner Ben Rowland Air Ops Branch Dir. Michael Mowery Michael O'Leary (T) Documentation Christine Oelschlager Air Support Bob Yeager Michael O'Leary (T) 6. Logistics Section: 8. Finance/Administration Section: Bob Yeager Supply Unit Sandy Rhodes Deputy Chief James Meredith Ground Support Unit Randy Chapin Procurement Unit Bryant; Blackweli; McDonald (Virtual) Ground Support Unit Randy Chapin Comp/Claims Unit Donna Rogers Medical Unit Ellis; Clark (T); Gainer Cooley; Clemons (T) <td>CI</td> <td>hief</td> <td></td> <td></td> <td>Branch Director</td> <td>Michael Womack</td> <td colspan="2">Kerry Clark (T)</td>	CI	hief			Branch Director	Michael Womack	Kerry Clark (T)	
Situation Unit Scot Hamlet Branch IV - South Ops Fire Behavior Analyst Michael Housh; Kelly Cagle Branch Director James Sullivan GIS Specialist Dodd (Virtual); Holden (Remote) Division/Group O/R Sinkovitz / Reyes (T) / Springstead (T) Information Technology Leduc; Wyckoff (T); Shirley (T) O/R Sinkovitz / Reyes (T) / Springstead (T) Training Specialist Debra Burgos Air Ops Branch Michael Mowery Michael O'Leary (T) Strategic Ops Planner Ben Rowland Air Ops Branch Dir. Michael Mowery Michael O'Leary (T) Documentation Christine Oelschlager Air Support Bob Yeager Bob Yeager IMET Rick Davis 8. Finance/Administration Section: Stotiffer; Arteaga (T) Chief Billy Zamora Supply Unit Sandy Rhodes Deputy Chief James Meredith Donald (Virtual) Ground Support Unit Randy Chapin Procurement Unit Sherry Helmick Communications Unit Mark Spann Comp/Claims Unit Dona Rogers Medical Unit Ellis; Clark (T); Gainer	Resources l	Jnit	Robles, Wilder, Moffat	(T)	Division/Group	Т	Beery / Alves (T)	
Fire Behavior Analyst Michael Housh; Kelly Cagle Branch Director James Sullivan GIS Specialist Dodd (Virtual); Holden (Remote) Division/Group O/R Sinkovitz / Reyes (T) / Springstead (T) Information Technology Leduc; Wyckoff (T); Shirley (T) Image: Comparison of the term of the term of term o	Demobilization L	Jnit	Henry Hickerson		Division/Group	V	Doig / Moor (T)	
GIS Specialist Dodd (Virtual); Holden (Remote) Division/Group O/R Sinkovitz / Reyes (T) / Springstead (T) Information Technology Leduc; Wyckoff (T); Shirley (T)	Situation L	Jnit	Scott Hamlet		Branch	IV – South Ops		
Gits specialist Dodd (virtual), Hodeli (Reinote) Division/Gloup Ork Springstead (†) Information Technology Leduc; Wyckoff (T); Shirley (T) Image: Comparison of the principal	Fire Behavior Ana	lyst	Michael Housh; Kelly (Cagle	Branch Director	James Sullivan		
Training Specialist Debra Burgos Air Ops Branch Strategic Ops Planner Ben Rowland Air Ops Branch Dir. Michael Mowery Michael O'Leary (T) Documentation Christine Oelschlager Air Support Bob Yeager IMET Rick Davis 8. Finance/Administration Section: 6. Logistics Section: 8. Finance/Administration Section: Supply Unit Sandy Rhodes Deputy Chief Billy Zamora Supply Unit Sandy Rhodes Deputy Chief James Meredith Facilities Unit Lewis Brostrom; Terry Holsclaw Time Unit Bryant; Blackwell; McDonald (Virtual) Ground Support Unit Randy Chapin Procurement Unit Sherry Helmick Communications Unit Mark Spann Comp/Claims Unit Donna Rogers Medical Unit Ellis; Clark (T); Gainer	GIS Specia	alist	Dodd (Virtual); Holden	(Remote)	Division/Group	O/R		
Strategic Ops Planner Ben Rowland Air Ops Branch Dir. Michael Mowery Michael O'Leary (T) Documentation Christine Oelschlager Air Support Bob Yeager IMET Rick Davis 8. Finance/Administration Section: Bob Yeager 6. Logistics Section: 8. Finance/Administration Section: Section: 9. Prepared by: Name: Jumes Robes Deputy Chief Billy Zamora 7 Alford; Schiffer; Arteaga (T) Chief Billy Zamora Billy Zamora Section: 8 Sandy Rhodes Deputy Chief James Meredith Section: Section: </td <td>Information Technolo</td> <td>ogy</td> <td>Leduc; Wyckoff (T); Sł</td> <td>nirley (T)</td> <td></td> <td></td> <td></td>	Information Technolo	ogy	Leduc; Wyckoff (T); Sł	nirley (T)				
Documentation Christine Oelschlager Air Support Bob Yeager IMET Rick Davis 8. Finance/Administration Section: 6. Logistics Section: 8. Finance/Administration Section: Chief Alford; Schiffer; Arteaga (T) Chief Supply Unit Sandy Rhodes Deputy Chief James Meredith Facilities Unit Lewis Brostrom; Terry Holsclaw Time Unit Bryant; Blackwell; McDonald (Virtual) Ground Support Unit Randy Chapin Procurement Unit Sherry Helmick Communications Unit Mark Spann Comp/Claims Unit Donna Rogers Medical Unit Ellis; Clark (T); Gainer Image: Cooley; Clemons (T) Image: Cooley; Clemons (T) Food Unit Leader Christopher Hubacker (T) Image: Cooley; Signature: /s/ Joe Robles 9. Prepared by: Name: Joe Robles Position/Title: RESL Signature: /s/ Joe Robles	Training Specia	alist	Debra Burgos		Air Ops Branch		1	
IMET Rick Davis Air Support Bob Yeager 6. Logistics Section: 8. Finance/Administration Section: Chief Alford; Schiffer; Arteaga (T) Chief Billy Zamora Supply Unit Sandy Rhodes Deputy Chief James Meredith Facilities Unit Lewis Brostrom; Terry Holsclaw Time Unit Bryant; Blackwell; McDonald (Virtual) Ground Support Unit Randy Chapin Procurement Unit Sherry Helmick Communications Unit Mark Spann Comp/Claims Unit Donna Rogers Medical Unit Ellis; Clark (T); Gainer Ellis; Clark (T); Gainer Ellis; Clark (T); Gainer Food Unit Leader Christopher Hubacker (T) Image: Clark (T) Ellis 9. Prepared by: Name: Loe Robles Position/Title: RESL Signature: /s/ Joe Robles	Strategic Ops Plan	ner	Ben Rowland		Air Ops Branch Dir.	Michael Mowery	Michael O'Leary (T)	
IMET Rick Davis Rick Davis 6. Logistics Section: 8. Finance/Administration Section: Chief Alford; Schiffer; Arteaga (T) Chief Billy Zamora Supply Unit Sandy Rhodes Deputy Chief James Meredith Facilities Unit Lewis Brostrom; Terry Holsclaw Time Unit Bryant; Blackwell; McDonald (Virtual) Ground Support Unit Randy Chapin Procurement Unit Sherry Helmick Communications Unit Mark Spann Comp/Claims Unit Donna Rogers Medical Unit Ellis; Clark (T); Gainer Image: Colory Clemons (T) Image: Colory Clemons (T) Food Unit Leader Christopher Hubacker (T) Image: Colory Clemons (T) Image: Colory Clemons (T) 9. Prepared by: Name: Joe Robles Position/Title: RESL Signature: /s/ Joe Robles	Documentat	tion	Christine Oelschlager		Air Support	Bob Yeager		
Chief Alford; Schiffer; Arteaga (T) Chief Billy Zamora Supply Unit Sandy Rhodes Deputy Chief James Meredith Facilities Unit Lewis Brostrom; Terry Holsclaw Time Unit Bryant; Blackwell; McDonald (Virtual) Ground Support Unit Randy Chapin Procurement Unit Sherry Helmick Communications Unit Mark Spann Comp/Claims Unit Donna Rogers Medical Unit Ellis; Clark (T); Gainer Denuty Chief Security Food Unit Leader Christopher Hubacker (T) Image: Construction of the security Signature: /s/ Joe Robles 9. Prepared by: Name: Joe Robles Position/Title: RESL Signature: /s/ Joe Robles	IN	1ET	Rick Davis			Dob rouger		
Supply Unit Sandy Rhodes Deputy Chief James Meredith Facilities Unit Lewis Brostrom; Terry Holsclaw Time Unit Bryant; Blackwell; McDonald (Virtual) Ground Support Unit Randy Chapin Procurement Unit Sherry Helmick Communications Unit Mark Spann Comp/Claims Unit Donna Rogers Medical Unit Ellis; Clark (T); Gainer Image: Cooley; Clemons (T) Image: Cooley; Clemons (T) Food Unit Leader Christopher Hubacker (T) Image: Cooley Image: Cooley 9. Prepared by: Name: Joe Robles Position/Title: RESL Signature: /s/ Joe Robles	6. Logistics Section:	:			8. Finance/Administra	tion Section:		
Facilities Unit Lewis Brostrom; Terry Holsclaw Time Unit Bryant; Blackwell; McDonald (Virtual) Ground Support Unit Randy Chapin Procurement Unit Sherry Helmick Communications Unit Mark Spann Comp/Claims Unit Donna Rogers Medical Unit Ellis; Clark (T); Gainer Ellis; Clark (T); Gainer Ellis; Cooley; Clemons (T) Food Unit Leader Christopher Hubacker (T) Ellis Ellis 9. Prepared by: Name: Joe Robles Position/Title: RESL Signature: /s/ Joe Robles	CI	hief	Alford; Schiffer; Arteag	ja (T)	Chief	Billy Zamora		
Ground Support Unit Randy Chapin Procurement Unit Sherry Helmick Communications Unit Mark Spann Comp/Claims Unit Donna Rogers Medical Unit Ellis; Clark (T); Gainer			•		Deputy Chief			
Communications Unit Mark Spann Comp/Claims Unit Donna Rogers Medical Unit Ellis; Clark (T); Gainer	Facilities l	Jnit	Lewis Brostrom; Terry	Holsclaw	Time Unit	Bryant; Blackwell; M	lcDonald (Virtual)	
Medical Unit Ellis; Clark (T); Gainer Security Cooley; Clemons (T) Food Unit Leader Christopher Hubacker (T) 9. Prepared by: Name: Joe Robles Position/Title: RESL Signature: /s/ Joe Robles						-		
Security Cooley; Clemons (T) Food Unit Leader Christopher Hubacker (T) 9. Prepared by: Name: Joe Robles Position/Title: RESL	Communications Unit Mark Spann				Comp/Claims Unit	Donna Rogers		
Food Unit Leader Christopher Hubacker (T) 9. Prepared by: Name: Joe Robles Position/Title: RESL Signature: /s/ Joe Robles								
9. Prepared by: Name: Joe Robles Position/Title: RESL Signature: /s/ Joe Robles	Security Cooley; Clemons (T)							
	Food Unit Leader Christopher Hubacker (T)							
	9. Prepared by: Nan	ne: <u>J</u>	oe Robles	Position/T	itle: <u>RESL</u>	Signature: <u>/s/ Jo</u>	be Robles	
ICS 203 IAP Page3 Date/Time: 09/04/2020 1700	ICS 203		IAP Page3	Date/Tin	ne: 09/04/2020 1700			



Fire Weather Forecast



FORECAST NO: 17 PREDICTION FOR: 24 Hr Shift SHIFT DATE: Saturday 9/05/2020 TIME AND DATE ISSUED: 9/4/2020 1800 PDT

INCIDENT: August Complex UNIT: Mendocino NF SIGNED: Rick Davis

Incident Meteorologist (IMET)

<u>Discussion:</u> <u>***Excessive Heat Warning For The Weekend***</u> <u>***Fire Weather Watch Monday Evening through Wednesday Morning***</u>

The strong upper ridge over the Great Basin will produce dangerously hot and dry weather for the fire area through the Labor Day holiday weekend. These conditions will produce single digit RHs with mainly terrain driven winds and southwesterly ridge top winds. A dry backdoor front is expected to move into the region early next week with breezy north to northeasterly winds likely Monday evening through Wednesday morning.

WEATHER FORECAST FOR TODAY:

SKY/WEATHER: Sunny, hot and hazy.Max Temperature: 88 to 93 higher elevation and smoked filled valleys, except 100 to 105 lower valleys.Min RH: 7 to 13 percent

-20 ft Level WINDS:

Lower Valleys/Lower Slopes Down drainage 5 to 10 mph, becoming up drainage around 10 mph by noon.Upper Ridges: South to southwest wind 10 to 15 mph.TRANSPORT WINDS: Southwest around 15 mph. Mixing Height 10,000 ft.

TONIGHT:

SKY/WEATHER: Clear with continued poor RH recovery
Min Temperature: Upper 60s to lower 70s.
Max RH: 20 to 40 percent.
WINDS:
-20 ft LevelValleys/Lower Slopes: Down drainage 5 to 10 mph after sunset.
Upper Ridges: Southwest to 10 mph by midnight.

SUNDAY:

SKY/WEATHER: Sunny, hot and hazy.

Max Temperature: 89 to 94 higher elevations and smoked filled valleys except 102 to 108 lower valleys **Min RH**: 6 to 12 percent.

WINDS:

-20 ft Level-WINDS

Lower Valleys/Lower Slopes Down drainage 5 to 10 mph, becoming up drainage around 10 mph by noon. **Upper Ridges:** Southwest 10 to 15 mph.

TRANSPORT WINDS: Southwest around 15 mph.

Mixing Height 12,000 ft.











Mendocino Pass

RAWS Observations

Solder Ridge

Thomes Creek

	FIRE BEHAV	/IOR FORECAST						
FORECAST NUMBER: #	#18	TYPE OF FIRE: Wildfire						
FIRE NAME: August (Complex	OPERATIONAL PERIOD: Saturday 05 September 2020						
DATE ISSUED: Frida	y 04 September 2020	TIME ISSUED: 1800						
UNIT:	CA-MNF	Tel: ha Aud de h						
Prepared By:	Mike Housh/FBAN	Michael W. Housh						
INPUTS								
WEATHER SUMMARY:	***Excessive Heat Warning for the weekend	with Fire Weather Watch Monday Evening through						
Wednesday Morning	***							
TODAY (Thursday): Se	<u>e Fire Weather Forecast</u> .							
WEATHER: Sunny, hot	and hazy							
Lower Valleys/Slopes:	MAX Temp: 100-105 degrees MIN Rh: 06-12%	WIND: Down drainage 5 to 10 mph, becoming up drainage						
around 10 mph by noo	n							
Upper Ridges: MAX Te	<u>mp</u> : 88-93 degrees <u>MIN Rh</u> : 06-12% <u>WIND</u> : So	uth wind 10 to 15 mph						
MIXING HEIGHT: 10,00	ft AGL TRANSPORT WINDS: S/SW @ 15 mph	LAL: 1 <u>CWR</u> : 0%						
GENERAL FUEL ASSUM	PTIONS: It has been over 100-150 days since	much of the fire area has received over 0.10" of precipitation and						
		s in the fire area were observed at 5-6% on September 4th. This is						
down 2-3 % from Septe	ember 3 rd . Smoke has moderated fire behavior	for several days. Be mindful if visibility improves over the fire area						

as this will bring elevated fire behavior. This is likely to occur around 1100-1200 today. .

FIRE BEHAVIOR OUTPUTS

GENERAL

Fuels continue to dry due to lack of precipitation combined with low humidity's (7-20%) yesterday. Smoke over the fire continues to impact fire spread and behavior, but the potential is still there for rapid fire movement and moderate/extreme fire behavior if the airshed clears out. Most of the fire spread is anticipated to be terrain driven except on exposed ridgetops.

		Fire Behavior Potential (Clear Air)							Fire behavior Potential (Under Smoke)					
	Vegetation Type Fuel Model		ROS (ch\hr)	FL (ft)	PIG (%)	Spot Dist (mi)	ROS (ch\hr)	FL (ft)	PIG (%)	Spot Dist (mi)				
	Grass	GR2	70-72	6-7	77	0.3	60-65	5-6	64	0.3				
	Grass/Shrub	GS2	45-46	7-8	77	0.3	40-44	6-7	64	0.3				
	Shrub	SH7	67-70	16-18	77	0.3	65-66	16-18	64	0.3				
Timber TL8		TL8	9-10	4-5	77	0.3	8-9	4-5	64	0.3				

SPECIFIC: <u>Clearer sky's beginning around 1100-1200 today.</u>

>Branch I: Anticipate continued Fire spread up slope/up drainage during the day and down drainage/downslope at night with diurnal wind patterns. Post lookouts and monitor the situation on the Elkhorn Fire to the N/NE. Movement on the spot fire on Boswell Ridge is expected to spread up the ridgeline with backing and flanking down the ridge edges.

>Branch II: Active upslope fire spread on the Western edge of the Doe Fire. Maintain SA on fire moving into Panther Creek near the Archer Cabin area. If fire moves into the bottom of the drainage expect fire spread up drainage to the SW towards Smith Camp.

>Branch III/IV: Anticipate pockets of unburned fuel especially along Brushy Camp Ridge to clean up. Hull Fire, the NE portion of the fire has aligned with terrain and is in more favorable terrain for fire spread to the N/NW. This area of fire has reached the M1 Road. Maintain SA during the firing operations on the Southern portion of the fire.

>**Branch V**: Hopkins fire, IR indicates significant heat along the Northern half of the fire perimeter. Expect continued fire movement to the north following terrain and fuels. Willow Basin fire, some heat detected on SE corner of the fire. Does not appear to be significant perimeter growth over the last few operational periods. Continue to monitor fire spread.

The mixing of the airmass that has kept fire spread and behavior moderated the last few days will increase today and strengthen through Monday/Tuesday. This wx could support conditions for more active fire behavior than we have seen the last few days. Think about securing those identified weak spots along control lines now to set us up for success. Winds are forecasted out of the S/SW today, transitioning to NE by Monday/Tuesday. ****ElkHorn fire**: Continue to maintain SA on this developing situation. ******

AIR OPERATIONS:

Periods of clear sky may allow for utilization of aircraft today.

SAFETY

The success of a firefighter's mission depends upon the crew's ability to alter behavior and dynamically manage resources to meet situational demands. Adaptability/flexibility allows firefighters to alter a course of action based on new information, maintain constructive behavior under pressure and adapt to internal (body) and external (e.g., fire behavior, new assignment and crew experience levels) changes that occur on the fire ground.

HEALTH AND SAFETY MESSAGE

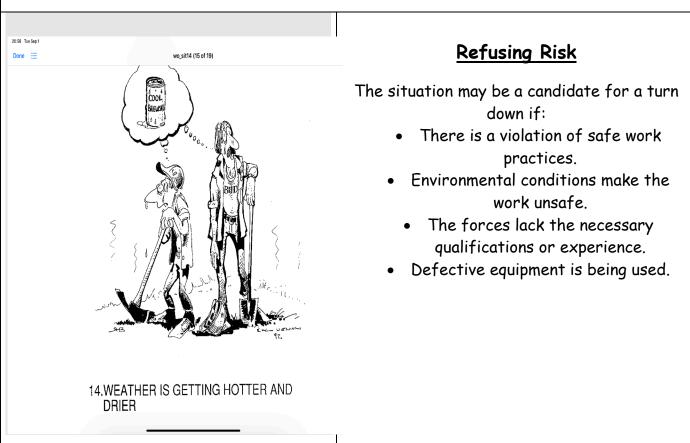
"Safety is a product of your willingness to speak up"

INCIDENT: August Complex	DATE: September 05, 2020
Major Hazards & Risks: Driving, Hydration,	and Fire Behavior

Driving: Much of the work on the fire is moving into the west side concentrating the amount of traffic on the same roads. This also means the roads we are using will deteriorate much more quickly. Keep headlights on at all times, expect to meet another vehicle at all times, and don't follow another vehicle so closely that you cannot see due to the dust.

The Heat Is On! The next few days the temperature will be rising. It will be important to stay hydrated beginning the first thing in the morning. While working drink at least 1 quart of fluid per hour. Use page 109 in the IRPG to review the symptoms of heat related injuries.

Fire Behavior: Temps are getting hotter this week. This will cause an increase in fire behavior. **Keep your situational awareness up**, if the smoke or cloud cover breaks, the fire will take this opportunity to make aggressive runs. Fuels are cured and available to burn when conditions are favorable. The terrain is the major influence at this time on the fire behavior. Watch for winds increases in the fire weather forecast as this will increase the fire activity.



Critical Logistical Locations - 9/5/2020

Туре	Label	Lat WGS84	Long WGS84
Dip Site	Fairway Dip	39° 26.821' N	122° 59.924' W
Dip Site	Hammerhorn Lake Dip	39° 56.000' N	122° 59.000' W
Dip Site	, Howard's Lake Dip	39° 52.768' N	122° 59.542' W
Dip Site	Lake Pillsbury Dip	39° 25.745' N	122° 57.134' W
Dip Site	Plaskett Dip	39° 43.542' N	122° 50.518' W
Drop Point	DP-1	39° 47.657' N	122° 56.138' W
Drop Point	DP-10	39° 36.890' N	122° 58.290' W
Drop Point	DP-11	39° 27.910' N	122° 53.605' W
Drop Point	DP-12	39° 33.545' N	122° 35.397' W
Drop Point	DP-13	39° 34.703' N	122° 51.978' W
Drop Point	DP-14	39° 41.887' N	122° 59.497' W
Drop Point	DP-15	39° 30.586' N	122° 56.267' W
Drop Point	DP-16	39° 31.401' N	122° 56.468' W
Drop Point	DP-17	39° 31.906' N	122° 56.994' W
Drop Point	DP-18	39° 31.121' N	122° 42.884' W
Drop Point	DP-19	39° 27.788' N	122° 44.422' W
Drop Point	DP-2	39° 51.584' N	122° 55.413' W
Drop Point	DP-3	39° 52.630' N	122° 57.002' W
Drop Point	DP-4	39° 55.042' N	122° 40.715' W
Drop Point	DP-5	39° 53.605' N	122° 42.352' W
Drop Point	DP-6	39° 43.980' N	122° 50.590' W
Drop Point	DP-7	39° 42.960' N	122° 48.670' W
Drop Point	DP-8	39° 39.121' N	122° 48.318' W
Drop Point	DP-9	39° 38.570' N	122° 47.320' W
Drop Point	DP-21	39° 56.295' N	122° 45.480' W
Drop Point	DP-22	39° 58.593' N	122° 44.778' W
Drop Point	DP-23	39° 43.138' N	123° 00.395' W
Drop Point	DP-24	40° 12.747' N	123° 08.388' W
Drop Point	DP-25	40° 10.551' N	123° 07.591' W
Drop Point	DP-26	40° 09.828' N	123° 08.042' W
Drop Point	DP-27	40° 08.340' N	123° 07.926' W
Helispot	H-0	39° 22.323' N	122° 32.048' W
Helispot	H-1	39° 39.221' N	122° 43.032' W
Helispot	H-10	39° 31.492' N	122° 50.756' W
Helispot	H-11	39° 34.407' N	122° 42.162' W
Helispot	H-12	39° 27.743' N	122° 44.431' W
Helispot	H-13	39° 30.779' N	122° 46.413' W
Helispot	H-2	39° 43.028' N	122° 52.132' W
Helispot	H-4	39° 50.777' N	122° 57.877' W
Helispot	H-5	40° 06.837' N	123° 04.964' W
Helispot	H-7	39° 23.367' N	122° 43.896' W
Helispot	H-9	39° 47.500' N	122° 55.000' W
Water Source		39° 26.427' N	122° 45.960' W
Water Source		39° 43.172' N	122° 53.428' W



Air Resource Advisor Margaret Key 434.221.9339 aramargaretkey@gmail.com

Scratchy throat?

Headache?

Coughing?

Some trouble breathing?

Is it "just" smoke.....or could it be.....the dreaded COVID? Many symptoms are the same but a few are different.

Fever or chills, muscle or body aches, or diarrhea are NOT related to smoke exposure. Follow posted procedures regarding possible Covid symptoms, contact a member of the Covid team, or seek medical help to determine what action is required next. It is easy to assume "just smoke" but when in doubt, check it out. Follow Covid procedures!

Incident Name			Bran	ch		Division/	Group		
August C	Complex						I		Α
Operational Pe	riod 0700 – 1900				Dat	e (9/05/2020		
			Operat	ions Personnel					
North Zone Ops	Dwight Snow			Division Supe	rvisor	Rob	ert Wood / P	atrick K	rage (T) LWD 9/4
Planning Ops	Jon Wallace / Aaron Ga	у (Т)	(T) Air Attack Sup. N						
Branch Director	Mike Brunson / Tim Nut	tlev (T)							
			Resources A	Assigned this Pe	riod				
Strike Team/Tas	k Force/ Resource Designator	LWD		Leader		ersons	Drop Off PT.	/Time	Pick Up PT./Time
A1 California Smol		9/6	Matt West			7		,c	
C-9 HC1 Eldor		9/16	Ben Straha			20	1		
E-34 ENG3 Fire	Trax 357	9/15	Brad Mart	in		3			
E-182 ENG3 DS	Fire 14	9/8	Robert De	gnall		3			
E-93 ENG4 JD F	orestry 2	9/6	Alberto Ga	arcia		3			
E-200 ENG4 Cas	tle Mountain	9/8	James Huo	kelba		3			
E-130 ENG6 Alpi	ne Wildfire 8	9/5	Jake Hecka	athorn		3			
E-191 ENG6 Wil	iams Wildland Fire	9/14	Willie New	vsome		3	(Mechanical Is	sues)	
E-174 DOZ2 Kit	Company	9/9	Ike Thoma	ison		1			
E-175 DOZ2 Jake	e Lovato Trucking	9/7	9/7 Jacob Lovato			1			
E-475 DOZ2 Ma	nn's Dozer	9/13 Patrick Man		ann		1			
E-274 DOZ2 Duk	e's Equipment	9/14 Timothy Duke		uke		2			
E-276 DOZ2 Tra	mbley Construction	9/15	9/15 Frank Trambley			1			
E-277 DOZ2 K&E	3 Timberworks	9/16	James Kell	er		2			
E-3 MAST1 Di	versified Resources	9/4	Scott Vale	sco		1			
E-373 MAST Alle	en's Water Tender Service	9/9	Christy Pri	ce		1			
E-428 MAST Bra	d Ingram Construction	9/18	Brad Ingra	m		1			
E-50 WTS2 Len	ihan 2*	8/31	Fred Lenih	an		1			
E-112 WT2 Dust	busters LLC	9/9	Michael E	dwards		1			
O-67 TFLD		9/7	Brendon N	/IcNeil		1			
0-128 TFLD(T)		9/5	Angel Avila			1			
O-566 HEQB		9/17	Corey Farr	ell		1			
0-567 HEQB		9/16	Clay Coop			1			
O-573 HEQB(T)		9/14	Juan Palac			1			
O-563 HEQB(T)		9/15	Randall M			1			
O-630 HEQB(T)		9/17	Russell De			1			
	cific Ridge Felling Mod	9/12	Adam Mill			2			
	of Felling Trees	9/12	Roy Hause			2			
	e River Fire, Water, & Building	9/14	Austin Hul			2			
E-407 CHIP Grayb		9/14	Jared Cou			2			
	restry 1 (not checked in)	9/14	Corbin And			2			
	r Mountain Enterprises	9/15	Justus Bar			2			
E-411 CHIP Blue S		9/16	Dylan Bad			2			
E-412 CHIP GE Fo	restry 2 (not checked in)	9/17	Jess Raper			2			

Incident Name				Branc	n	Division/Group	
August Complex					I	Α	
Operational Period 0700 - 1900				Date	09/05/2020		
	1	Resources Assigned this Perio	d				
Strike Team/Task Force/ Resource Designator	LWD	Leader	# Per	sons	Drop Off PT./Tir	ne Pick Up PT./Time	
E-398 GRD Billy Wycoff	9/13	-	1				
E-399 GRD Billy Wycoff	9/13	-	1	L			
E-114 WT2 CD Tool	9/8	John Bronkhurst					
E-111 WT2 Warren Partridge	-	Christina Patridge					
E-115 WT2 Out Vack Service	9/8	Chad Taylor					
E-285 WT2 Cattle Lack Ranch	-	Joey Carnation					
E-374 WT2 Willmore AG	9/10	Trevor Geiger					
E-461 WT2 North State Heavy Equip	x	Ron Friel					
E-464 WT2 Harris Emergency	9/17	Bruce Johnson					
E-478 WT2 Allied Water	x	Tom Wrighthouse					
0-78 SOF2	9/9	Larry Connell	1	L		Anthony Peak Lookout	
O-232 SOFR	9/13	Jeff Kerr	1			Anthony Peak Lookout	
O-421 READ	9/10	Derek Eysenbach	1	L			
O-210 EMTF	9/6	Derek Leong	1	-			

Control Operations/Work Assignments:

Prepared by RESL(T) Steverson Moffat

(1) Continue improving line and firing. (2) Conduct tactical burnouts according to Division Supervisor in advance of fire approaching line to DP1. (3) Contain and mop up spot fire and integrate into primary line where possible. (3) Coordinate with FMODs, chippers, and military assets to prep roadside for use as potential future containment lines.

x = not checked in.

Time 2000

Date 09/04/20

Special Instructions:

Use caution around snags and flag as needed for safety; Use caution when driving on roadways and on the fireline; Backhaul excessive equipment and trash. Follow all COVID protocols and precautions; READS will call DIVS when entering.

*Extension request may be pending.												
	Divis	ion/Group Commun	ication Summary									
Function	Channel Name	RX Frequency N/W	RX Tone/NAC	TX Frequency N/W	TX Tone/NAC	Mode						
COMMAND	CMD 4	172.6750	T4 / 136.5	163.0375	T4 / 136.5							
TACTICAL	NIFC T5	166.7250	T4 / 136.5	166.7250	T4 / 136.5							
AIR TO GROUND	A/G TAC	172.3500		172.3500								

Approved by PSC1(T) Greg Sanders

Incident Name				Branch Divisio			Division	ision/Group	
August Co	omplex					I		Α	
Operational Peri	od 0700 - 19	00		Dat	e (9/05/2020			
		Operat	ions Personnel						
North Zone Ops	Dwight Sn	ow / Chris Lundgren (T)	Division Supervis	sor Robert Wood / Patrick Krage (T) LWD 9/4					
Planning Ops	Jon Wallac	ce / Aaron Gay (T)	Air Attack Sup. N	о.					
Branch Director	Mike Brun	son / Tim Nutley (T)							
		Resources A	Assigned this Period	ł					
Strike Team Alpha	LWD	Leader	# Pe	ersons	Drop Off PT	./Time	Pick Up PT./Time		
STLM	9/25	J. Platt (Please contact check-in)		1					
STLM(T)	9/25	T. Piehl (Please contact check in)			1				
STML	9/25	CPT T. David / 1SG G. Carrasquillo			2				
Rugged 1	9/25	N. Biedscheid / J. Bybee / 1LT Catalan	o / SFC DeRosa		22				
Rugged 2	9/25	C. Brown / D. Needham / 1LT Collings	/ SFC Miles		22				
Rugged 3	9/25	P. Ahrensbrak / J. Pace / 1LT Fromm /	SFC Zizelman		22				
Billings IA Alpha 1	9/25	P. Tangen			5				

Control Operations/Work Assignments

• Work closely with FMODs and chippers to prep roadside to Division Supervisor's standards for use as potential future containment lines.

Special Instructions:

Use caution around snags and flag as needed for safety; Use caution when driving on roadways and on the fireline; Backhaul excessive equipment and trash. Follow all COVID protocols and precautions; READS will call DIVS when entering.

Division/Group Communication Summary											
Function	Channel Name	RX Frequency N/W	RX Tone/NAC	TX Frequency N/W	TX Tone/NAC	Mode					
COMMAND	CMD 4	172.6750	T4 / 136.5	163.0375	T4 / 136.5						
TACTICAL	NIFC T5	166.7250	T4 / 136.5	166.7250	T4 / 136.5						
AIR TO GROUND	A/G TAC	172.3500		172.3500							
Prepared by RESL(T) Steverson Moffat		Approved by PSC1(T)	Greg Sanders	Date 09/04/20	Time 2000						

Incident Name	ident Name								Branch Division/Group			
August Co	mplex							Ι			С	
Operational Peri	i od 0700 - 1900					Dat	е	09/05/2020				
				Operatio	ons Personne	1						
North Zone Ops	Dwight Snow			Division S	upervisor	K. Ca	rpente	er LWD 9/11 / R	. Hovle	(T) RR 9/1-	9/2 – LWD 9/16	
Planning Ops	Jon Wallace / Aa	ron Gav	, (T)	Air Attack	•			, ,	- / -	() -,	-, -, -	
Branch Director	Mike Brunson / Tir											
		initiaticy		esources As	signed this P	eriod						
	12 2 1											
Strike Team/Task Force	e/ Resource Designator	LWD		Leader		# Perso	ons	Drop Off PT	/Time Pic		ck Up PT./Time	
C-11 Mad River		9/16	Tad Hair			20						
C-98 T2IA Firestorn	1	9/13	Alex Rhea			20						
C-8 HC2 Franco 1		9/8	Juan Parra			20						
E-44 ENG3 Allied		9/5	Wiley Volz			3						
E-53 ENG3 Rogue		9/6	Stuart Johnson			3						
E-24 ENG3 Wildfire		9/9	Ryan Cam			3						
E-13 ENG6 Smokin		9/10	Fred Deffe			4						
E-14 ENG6 Rocky F		9/9	Kevin Trap	р		3						
E-47 DOZ2 Let R B		9/5	Bob Trent			2						
E-48 DOZ2 Wycoff		х	Billy Wyco			2						
E-275 DOZ2		9/17	Timothy P	earson		1						
E-52 WT Dietz 106		9/7	Richard M	Richard McGowan								
E-21 WTS2 Partrid	ge Const 14	9/5	Warren Pa	Warren Partridge								
0-301 TFLD		9/9	Ryan Shan			1						
O-614 TFLD(T)		9/17		Bjorn Troberg		1						
O-626 TFLD(T)		9/17	Bill Betten			1						
O-564 HEQB		9/11	Stephen Si	emion		1						
O-569 HEQB		9/17	Bryan Cord	des		1						
O-568 HEQB		9/17	Ricardo Ru	ıbio		1						
O-572 HEQB(T)		9/11	Kyle Avesi	ng		1						
O-235 FMOD Pacific	Ridgeline	9/6	Gabriel Sa	tela		2						
O-236 FMOD Tacom	a Fallers	9/7										
O-511 FMOD Fallers	Inc 1	9/17	Jerry Hein	ecke		2						
O-512 FMOD Fallers	Inc 2	9/17	Kevin Reed	b		2						
0-78 SOF2		9/9	Larry Conr	nell		1				Anthon	y Peak Lookout	
O-232 SOFR		9/13	Jeff Kerr			1				Anthon	y Peak Lookout	
O-129 REAF		9/4		nour-Cham	berlin	1						
O-621 REAF(T)		9/17	Lauren Ho	-		1						
O-495 REAF(T)		9/16	Peter And			1						
0-318 EMTF		9/9	John Buch			1						
O-321 EMPF		9/6	Bryan War			1						
Control Ops/Assignm Mills resources.	ents: Continue hold	ing M2 ı	oad. Conc	luct tactica	al burnouts t	to stay a	ahead	of main fire. (Coordin	ate close	y with Crane	
Special Instructions:	Use caution around	snags a	nd flag as	needed for	rsafety lise		1 wher	n driving on re	adway	s and on	the fireline	
-	Special Instructions: Use caution around snags and flag as needed for safety. Use caution when driving on roadways and on the fireline. Backhaul excessive equipment and trash. Follow all COVID protocols and precautions. READS will call DIVS when entering. *Extension?.											
					mmunicatior							
Function	RX Frequency N/W RX Tone/I						TX Tone/NAC		Mode			
COMMAND CMD 4 TACTICAL NIFC T6				6750 7250	T4 / 136 T4 / 136				T4 / 136.5 T4 / 136.5			
AIR TO GROUND	A/G TAC			3500	.4/ 130			172.3500		, 100.0		
Prepared by RESL(T) Ste	everson Moffat		Approved b	y PSC1(T) Gr	eg Sanders				Date 09	/04/20	Time 2000	

Incident Name					Bra	nch		Division/Group
August Co	omplex						I	D
Operational Per	i od 0700 - 1900				Da	ite	09/05/2020	
				Operations Person	nel			
North Zone Ops	Dwight Snow			Division Superviso	or Ho	oward I	Deets / K. Valdiv	iez
Planning Ops	Jon Wallace / Aaro	n Gay (T)		Air Attack Sup No.				
Branch Director	Mike Brunson / Tir	n Nutley	(T)					
	I		Reso	ources Assigned this	Period			
Strike Team/Task For	ce/ Resource Designator	LWD		Leader	Number	Persons	Drop Off PT./Tim	e Pick Up PT./Time
C-64 IHC Big Bear		9/10	Howard	Deets	20	0		
C-93 HC2 OC 22		9/8	Rex Sunc	dstrom	20	0		
E-195 ENG6 DB Jet	: (crew swap & extending)	9/8	Robert C	handler	3	3		
E-15 ENG6 Texas	Fire Service 55*	9/3	Carlos M	lagana	3	3		
E-196 ENG6 SE For	est Resources	9/12	Steve Gu	ıckian	2	2		
E-192 ENG6 Arkans	sas 631	9/10	Kory Gar	rie	3	3		
E-173 DOZ2 Tough	Company 02	9/8	Jeremy T	ōdd	2	2		
E-172 DOZ2 D17 B	en Trucking	9/8	Arnie To	rres	2	2		
E-18 DOZ2 Roseve	ear LLC*	9/3	Carl Steir	nmann	2	2		
O-337 TFLD(T)		9/6	Bradly Ta	aylor	1	L		
0-342 STEQ		9/9	Trent Du	incan	1	L		
O-232 SOFR2		9/13	Steven C	Counts	1	L		
O-454 SOFR(T)		9/13	Dennis V	Vilson	1	L		
O-392 REAF		9/11	Jackie Be	eidl	1	L		
O-621 REAF(T)		9/17	Lauren H	loyle	1	L		
O-495 REAF(T)		9/16	Peter An	derer	1	L		
O-502 EMPF		9/13	Shawn C	lark	1	L		
Control Operations ////								

Control Operations/Work Assignments:

(1) Hold and improve line along west flank of the fire. (2) Coordinate closely with Crane Mills resources to protect private landholdings. (3) Coordinate closely with CalFire DIV WW.

Special Instructions

Use caution around snags and flag as needed for safety; use caution when driving on roadways and on the fire line. Follow all COVID protocols and precautions. READS will call DIVS when entering. *Extension request may be pending.

	Division/Group Communication Summary											
Function	Channel Name	RX Frequency N/W	RX Tone/NAC	TX Frequency N/W	TX Tone/NAC	Mode						
COMMAND	CMD 3	170.6875	T4 / 136.5	166.5750	T4 / 136.5							
TACTICAL	NIFC T1	168.0500	T4 / 136.5	168.0500	T4 / 136.5							
AIR TO GROUND	A/G TAC	172.3500		172.3500								
Prepared by RESL(T) Steverson Moffa	t	Approved by PSC1(T)	Greg Sanders		Date 09/04/20	Time 2000						

Incident Name					Branch			Division/	'Group	
August C	omplex					V			W	
Operational Pe	eriod 0700 - 1900				Date	09)/05/2020			
			(Operations Personnel						
North Zone Ops	Dwight Snow			Division/Group Super	rvisor Mike Malcolm / Jessica Vincent (T)					
Planning Ops	Jon Wallace / Aaron	Gay (T)		Air Attack Supervisor	No.					
Branch Director	Michael Heard / Shav	wn Nagle (⁻	T)							
			Reso	urces Assigned this Perio	od					
Strike Team/Task I	Force/ Resource Designator	LWD		Leader	# Perso	ons	Drop Off PT.	/Time	Pick Up PT./Time	
E352 ENG3 Shasta-	-Trinity	9/9	Mike	e Gregory	5				-	
E313 ENG3 Shasta-	-Trinity	9/11	Ellio	t Groo	5					
E108 ENG3 J3 Cont	racting	9/12	Curt	is	3					
E79 ENG3 Alder Cre	eek	9/6	Esai	Jasso	3					
E104 ENG6 Arrow F	Fire	9/1	Chri	s Desrosiers	3					
E66 WT2 Shasta-Tri	inity	9/11	Thac	ddeus Eason	1					
E-X DOZ4 6RNF		9/14	Dyla	n & Moore	2					
E-59 DOZ2 Lone Sta	ar	9/9	N. St	temple	1					
E-270 DOZ2 CM I	Dozer	9/9	Stev	en Edsall	1					
E66 Excavator Ston	ey Creek	9/9	Luke	e Andrew	1					
TFLD (T)		9/12	Keit	h Rohrs	1					
HEQB		-	Jack	Turner	1					
HEQB		-	Cody	y Camara	1					
O-402 FMOD Wild	fire Resources & Services	9/14	Paul	Joslin	2					
O-404 FMOD Jami	ison General Land Mgmt.	9/13	Law	rence Dolezal	2					
O-505 FMOD Paye	tte Tree Service	9/17	Johr	n Bellrose	2					
Equipment Operato	or	9/2	Dust	tin Wenger	1					
O-555 SOFR (Pleas	se Contact Check-in)	9/14	Jaso	n Jones	1					
REAF (Check in 9/5,	/20)	-	Mat	thew Padilla	1					
REAF (Check in 9/5,	/20)	-	Ann	a Plum	1					
O-329 EMPF		9/9	Kevi	n Klytta	1					

Control Operations/Work Assignments:

- Monitor fire in wilderness.
- Construct direct and indirect line construction on the Shasta-Trinity National Forest. Hold existing line.
- Coordinate with resources on Shasta-Trinity National Forest and the Six Rivers National Forest.

Special Instructions:

Use caution around snags and flag as needed for safety; Use caution when driving on roadways and on the fireline; Backhaul excessive equipment and trash. Follow all COVID protocols and precautions; READS will call DIVS when entering.

	Division/Group Communication Summary											
Function	Channel Name	RX Frequency N/W	RX Tone/NAC	TX Frequency N/W	TX Tone/NAC	Mode						
COMMAND	CMD 5	173.7500	T4 / 136.5	163.8250	T4 / 136.5							
TACTICAL	NIFC T2	168.2000	T4 / 136.5	168.2000	T4 / 136.5							
AIR TO GROUND	A/G TAC	172.3500		172.3500								
Prepared by RESL(T) Steverson Moffat Approved by PSC1(T) Greg Sanders Date 09/04/20 Time 2000												

Incident Name						Branch	ו		Division	'Group
August Com	plex							П		т
Operational Peric	od 0700 - 1900					Date		09/05/2020		
				Operations Perso	onnel					
South Zone Ops	Paul Reynolds / De	errick Moor	e (T)	Division/Group Su	pervis	or	Roc	ky Beery / Frank A	Alves (T)	
Planning Ops	Jon Wallace / Aaro	n Gay (T)		Air Attack Supervi	sor No					
Branch Director	Michael Womack /	Kerry Clar	k (T)							
			R	esources Assigned tl	nis Per	iod				
Strike Team/Task Force	e/ Resource Designator	LWD		Leader	1	# Persor	ns	Drop Off PT./Tin	ne	Pick Up PT./Time
E-187 ENG3 Outbac	k Fire	9/8	Lance	Wolleboek		4				
E-39 ENG3 Shiloh 2	215	9/18	-	halacker		3			1	
E-127 ENG4 Rattles		9/5		ine Allen		3				
E-12 ENG6 Clearwa	-	9/6	Paul S	ihultz		3				
E-16 ENG6 Criddle	60 (OOS 9/4 & 9/5)	9/19	Paul C	Criddle		3				
	nce (OOS 9/4 & 9/5)	9/19	Matt Abbe			3				
E-194 ENG6 Stark C	orporation	9/10	Tomn	ny Pavao		3				
E-17 DOZ2 Humph	irey	9/9	Ron H	lumphrey		2				
E-425 DOZ2 MNF3		9/12	Derek	Lamb		1				
E-135 DOZ2 Dodge	Boys Excavating	9/9	Jeff W	/erry		1				
E-27 WT Precision	Towing 36	9/7	Greg	Carter		1				
E-115 WT Outdoor	Vac Services	9/8	David	Antley		2				
O-366 TFLD		9/11	Jason	Wickhizer		1				
O-360 TFLD		9/11	Dale \	Woitas		1				
O-150 TFLD (T)*		9/4	Zach I	Boness		1				
O-397 FMOD God ar	nd Country	9/13	Willia	m Ries		2				
O-503 FMOD Swedb	erg Contracting	9/17	Justin	Foss		2				
O-505 FMOD Payett	e Tree Service	9/17	John I	Bellrose		2				
O-504 FMOD White	Horse Forestry	9/18	Ronal	d White		2				
O-219 SOF2		9/7	Troy F	loyd		1				
O-149 SOFR (T)		9/12		ohnson		1				
O-623 SOFR		9/11	Jeff H	enderson		1				
O-69 REAF(T)		9/6	Lowe	ll Thomas		1				
O-519 REAF		9/13	Jason	Martin		1				
O-324 EMPF		9/9	John I	Moody		1				

Control Operations/Work Assignments:

(1) Implement defensive firing operations around Lee Logan Camp as necessary. (2) Hold Hull Fire east of M1 road. (3) Construct dozer line from M61 road down to Black Butte Wild and Scenic River corridor along historic fire line.

Special Instructions- Contact READ for locations of naturally occurring asbestos. READS will call DIVS when entering.

				*Ex	tension application	may be pending.				
Division/Group Communication Summary										
Function	Channel Name	RX Frequency N/W	RX Tone/NAC	TX Frequency N/W	TX Tone/NAC	Mode				
COMMAND	CMD 6	170.0500	T4 / 136.5	167.0750	T4 / 136.5					
TACTICAL	NIFC T3	168.6000	T4 / 136.5	168.6000	T4 / 136.5					
AIR TO GROUND	A/G TAC	172.3500		172.3500						
Prepared by RESL(T) Steverson Moffat Approved by PSC1(T) Greg Sanders Date 09/04/20 Time 2000										

Incident Name						Branch	l	Di	vision/Group)
August Cor	nplex						П			V
Operational Period	0700 - 190	00				Date	09/05/202	20		
				Operations Pe	ersonnel					
South Zone Ops P	Paul Reynolds	/ Derrick Moore (T)			Division/G	roup Supe	ervisor	Vic Doig	/ Colten Mod	or (T)
Planning Ops J	on Wallace /	Aaron Gay (T)			Air Attack	Superviso	r No.			
Branch Director	Michael Wom	ack / Kerry Clark (T)								
			R	esources Assigne	d this Perio	d				
Strike Team/Task Ford	ce/ Resource	e Designator	LWD	Leader	#	Persons	Drop Off P	T./Time	Pic	k Up PT./Time
C-44 HC2 OC 21			9/10	John Cox		20				
-126 ENG3 CA-SRF 32	21		9/6	Josh Collum		7				
-179 ENG3 Treasure	Valley 3491		9/6	John Hovey		3				
-185 ENG6 Windswer	pt 604		9/8	Chris Schiuefelt	pein	3				
-197 ENG6 Bird Dog F	ire		9/12	Jesse Schmidt		3				
-273 DOZ2 STF 52			9/11	Craig Martin		2				
-136 DOZ2 Westland			9/11	Gary Quinones		1				
-272 DOZ2 North Stat	te		9/11	Tanner Parks		1				
-281 DOZ2 North Stat	te		9/11	George Poe		1				
-116 WTS2 Rocky Poi	nt 101		9/7	Shawn Shelevy		1				
-262 WTS1			9/8	Dave Pierce		1				
-273.1 TFLD(T)			9/11	Anthony Macie	I	1				
0-636 TFLD(T)			9/16	Bill Bettencourt	:	1				
-567 HEQB			9/16	Clayton Cooper		1				
-398 FMOD North Zoi	ne Fallers		9/12	Bill Smith		2				
-399 FMOD Alaska Cu	utter 1		9/12	James LeClair		2				
-413 CHIP Pacific Ridg	eline Forest	try	9/15	Kade Doyle		2				
-414 CHIP Sunkler			9/14	Butch Sunkler		2				
-219 SOF2			9/7	Troy Floyd		1				
0-149 SOFR (T)			9/11	Lem Johnson		1				
0-421 READ			9/10	Derek Eysenbad	ch	1				
)-519 REAF			9/13	Jason Martin		1				
0-69 REAF(T)			9/6	Lowell Thomas		1				
)-324 EMPF			9/9	John Moody		1				
ontrol Operations/Work dvance of Fire appro uture containment li	oaching lin		-		-			-		
pecial Instructions: Use ackhaul excessive ec sbestos. READS will	quipment	and trash. Follow	all COVII		precautio	ns. Cont		ocations	s of natura	
Function		Channel Name	1	-	NICATION Sul	-	requercy N/W	TV T-	one/NAC	Mode
COMMAND		CMD 6		0.0500	T4 / 136.5				136.5	wode
ACTICAL		NIFC T7		8.2500	T4 / 136.5				/ 136.5	
AIR TO GROUND		A/G TAC		2.3500			172.3500	•		
			1	1						

Approved by PSC1(T) Greg Sanders

Time 2000

Date 09/04/20

Incident Name				Branch		Divisi	on/Group
August Co	mplex				П		V
Operational Per	iod 0700 - 1900			Date	09/05/2	020	
		Operations F	Personnel	•			
South Zone Ops	Paul Reynolds	/ Derrick Moore (T)	Division/	/ Colten Moor (T)			
Planning Ops	Jon Wallace / A	Aaron Gay (T) Air Attack S			or No.		
Branch Director	Michael Woma	ack / Kerry Clark (T)					
		Resources Assign	ed this Perio	od			
Strike Team Bravo	LWD	Leader		Number Persons	Drop Off P1	ſ./Time	Pick Up PT./Time
STLM	9/25	Wiedow (Please contact check in)		1			
STLM	9/25	Rooper (Please contact check in)		1			
STML	9/25	CPT Watts / 1SGT King		2			
Rugged 4	9/25	Cordell / Hahn / 2LT Cooper		22			
Rugged 5	9/25	Lucer / Crowell / 2LT Penninger		22			
Rugged 6	9/25	Orsen / Allen / 2LT Barton		22			
Billings IA Bravo 2	9/25	Lorix		5			
SOFR	925	J. Drazinski		1			

 Work closely with FMODs and chippers to prep roadside to Division Supervisor's standards for use as potential future containment lines.

Special Instructions:

Use caution around snags and flag as needed for safety; use caution when driving on roadways and on the fire line; backhaul excessive equipment and trash. Follow all COVID protocals and precautions.

Contact READ for locations of naturally occurring asbestos. READS will call DIVS when entering.

	Division/Group Communication Summary											
Function	Channel Name	RX Frequency N/W	RX Tone/NAC	TX Frequency N/W	TX Tone/NAC	Mode						
COMMAND	CMD 6	170.0500	T4 / 136.5	167.0750	T4 / 136.5							
TACTICAL	NIFC T7	168.2500	T4 / 136.5	168.2500	T4 / 136.5							
AIR TO GROUND	A/G TAC	172.3500		172.3500								
Prepared by RESL(T) Steverson Moffa	t		Date 09/04/20	Time 2000								

Incident Name						Branch		Division/	Group	
August Co	omplex					١١	/		O/R	
Operational Per	r iod 0700 - 1900					Date ()9/05/2020	C		
			Oper	ations Personnel						
South Zone Ops	Paul Reynolds / Derrick	Moore (T)		Division Supervisor	Si	Sinkovitz / Reyes (T) x / Springstead (T) 9/10				
Planning Ops	Jon Wallace / Aaron Gay	y (T)		Air Attack Sup No.						
Branch Director	James Sullivan								x = not checked in	
		Reso	ources	s Assigned this Period						
Strike Team/Task	Force/ Resource Designator	LWD		Leader	Num	ber Persons	Drop Off P	T./Time	Pick Up PT./Time	
C-60 HC1 Elk Mou	ntain	9/6	Jimn	ny Fox		19				
C-100 IHC Valyermo)	9/15	Mat	thew Ramstead		20				
C-31 HC2 Torres		9/7	Emil	io Peralta		20				
C-57 HC2IA Diamor	nd Fire 16	9/5	Phill	ips		20				
E-183 ENG3 Archer	Mountain 15	9/13	Tom	Hatton		3				
E-389 ENG3 KNF E-2	25 (Night Ops)	9/12	Phili	p Parashis		5				
E-390 ENG3 KNF E-3	378 (Night Ops)	9/12	Ben	Grotting		5				
	tracting 9 (Night Ops)	9/7	Ryar	n Mitchell		3				
E-X ENG6 HB Fore		-	-	man		3				
E-X ENG6 Rocky F	Point	-	Flore	es		3				
E-199 ENG6 Wildlar	nd Fire Services (Night Ops)	9/12	Davi	d Hogrefe		3				
E-198 ENG6 Wildlar	nds 23 (Night Ops)	9/12	Darr	yn Warner		3				
E-387 ITAC3 FS TF8		9/12	Augu	ustin Rodriguez		26				
E-455 SKG1 Chapma	an	9/16	Chap	oman		1				
E-427 SKD2 Coastal	Mountain Timber	9/17	Joel	Alter		1				
E-113 WTS2 Weber	Fire 266	9/7	Kyle	Braegger		1				
E-476 WTS2 Santaq	uin VFD (Arrive 9/5 or 9/6)	-		-		1				
E-X WT2 KNF 21*	*	9/2		-		2				
C-60.2 TFLD (Elk Mo	ountain)	9/6	Jack	son		1				
C-60.3 HEQB (T)		9/6	Knol	I		1				
O-400 FMOD Kyle J	ackson Tree Service	9/13	Kyle	Jackson		2				
O-507 FMOD Firefa	llers	9/17	Mar	k Hitson		2				
O-510 FMOD Cut Ri	ite Inc.	9/16	Troy	Otto		2				
O-511 FMOD Fallers	s Inc.	9/17		-						
O-512 FMOD Faller:	s Inc	9/17	Jerry	/ Heinecke		2				
O-326 EMPF		9/10	Cody	y Bennett		1				
O-323 EMPF (Night	Ops)	9/9	Rick	Bostian		1				
O-79 SOF2		9/9	Tom	my Hawkins		1				
O-149 SOFR(T)		9/12	Bria	n Plume		1				
O-497 REAF		9/7	Bob	Weaver		1				
O-553 READ		9/7	Lanc	e Sargent		1				
O-325 EMPF & O-32	26 EMPF (Day Ops)	9/17 & 9/13	Chao	canaca / Bennett		1				
O-626 EMTF & O-32	23 EMPF (Night Ops)	9/17 & 9/16	Robe	erts / Bostian		1				
Control Operations/W	ork Assignments: (1) Hold line,	mop up. Patr	ol fir	e perimeter for hot :	spots	s from Knoll	Springs Ride	to Fore	est Service	

Control Operations/Work Assignments: (1) Hold line, mop up. Patrol fire perimeter for hot spots from Knoll Springs Ridge to Forest Service boundary and Rattlesnake Creek. (2) Hold western flank of fire inside lines. Continue to hold and mop up spot fires along M1 road. (3) Utilize tactical firing as directed to stay in front of the fire. Utilize aviation resources on spot fires when conditions are favorable. (ITAC Module)

special Instructions: Use caution around snags and flag as needed for safety; use caution when driving on roadways and on the fire line; backhaul excessive equipment and trash. Follow all COVID protocols and precautions; READS will call DIVS when entering.

Incident Name					Branch		Division	/Group
August Comple	X				IV			O/R
Operational Period 0700 - 2	1900				Date 09/0	5/2020		
	D	ivision/Group Com	munication Summ	nary	•			
Function	Channel Name	RX Frequency N/W	RX Tone/NAC	TX F	requency N/W	TX Tone	/NAC	Mode
COMMAND	CMD 2	170.4125	T4 / 136.5		165.9625	T4 / 13	36.5	
TACTICAL	NIFC T1	168.0500	T4 / 136.5		168.0500	T4 / 13	36.5	
AIR TO GROUND	A/G TAC	172.3500			172.3500			
Prepared by RESL(T) Steverson M	offat	Approved by PSC1	L(T) Greg Sanders	1		Date 09/04/	20	Time 2000

Incident Name				Branch		Division/Group
August Co	mplex				IV	O/R
Operational Per	iod 0700 - 190	00		Date	09/05/2020	
		Op	perations Personne	el		
South Zone Ops	Paul Reynolo	ds / Derrick Moore (T)	Division/Group	Supervisor	Shannon Bank	s 9/4/ Ray Reyes (T) x
Planning Ops	Jon Wallace	/ Aaron Gay (T)	Air Attack Super	visor No.		
Branch Director	James Sulliva	an				x = not checked in
		Resour	ces Assigned this I	Period		
Strike Team Charlie	LWD	Leader		Number Persons	Drop Off PT./Tim	e Pick Up PT./Time
STLM	9/25	W. Palin		1	0900	1700
STLM	9/25	T. Hancock		1	0900	1700
STML	9/25	CPT Ketchum		1	0900	1700
Rugged 7	9/25	M. Mueller / R. McCullough / 2	1LT Habiger	22	0900	1700
Rugged 8	9/25	B. Johnson / 1LT Stacey	21	0900	1700	
Rugged 9	9/25	T. House / L. Kupfer / 2LT Cam	pos	22	0900	1700
Rugged 10	9/25	T. Wiltse / L. Weaver / 1LT Ste	arus	22	0900	1700
Billings IA Alpha 2	9/25	D. Stark		4	0900	1700
Billings IA Bravo 2	9/25	K. Zimmer		4	0900	1700
Control Operations/Wo	ork Assignments:	1		I		1
Hold and mop up 1	4 miles of fire l	line. Work closely with Divisio	on Supervisor.			

Special Instructions:

- Use caution around snags and flag as needed for safety; use caution when driving on roadways and on the fireline; backhaul excessive equipment and trash. Follow all COVID protocols and precautions; READS will call DIVS when entering.
- SOFRs will maintain contact with resources as they transition along the control lines between DIV O and DIV R.

*Extension request may be pending.

		Division/Group Com	munication Summ	nary		
Function	Channel Name	RX Frequency N/W	RX Tone/NAC	TX Frequency N/W	TX Tone/NAC	Mode
COMMAND	CMD 2	170.4125	T4 / 136.5	165.9625	T4 / 136.5	
TACTICAL	NIFC T1	168.0500	T4 / 136.5	168.0500	T4 / 136.5	
AIR TO GROUND	A/G TAC	172.3500		172.3500		
				•		
Prepared by RESL(T) Steverson Moffa	t	Approved by PSC1(T) G	reg Sanders		Date 09/04/20	Time 2000

							?	0001			
3. REMARKS (5 locations/numb dronned All G	3. REMARKS (Safety Notes, Hazards, Air Operations Special Equipment, etc.): Track all dip locations/number of dips/gallons taken. Track all drop locations/number of drops/gallons dronned All GPS data to be collected in DEGREES MINITES DECIMAL MINITES format	3. REMARKS (Safety Notes, Hazards, Air Operations Special Equipment, etc.): Track all dip site locations/number of dips/gallons taken. Track all drop locations/number of drops/gallons dronned All GPS data to be collected in DEGREES MINITES DECIMAL MINITES format Avv	pecial Equipm locations/nur	ent, etc.): Tracl nber of drops/g MAL MINUTES	k all dip site jallons format _Avoid	• • •	4. Helibase Information: Orland Helibase 39 43 16 122 08 48	ation:		5. TFR's: 8 point Altitude 12 000 ft	5. TFR's: 8 point polygon Altitude 12 000 ft
Aerial Application	Aerial Application of retardant/foam/agent within 300° of waterways, bodies of water, etc. If Retardant/foam/agent is dropped within these areas, immediately notify the AOBD and provide the following information: Lat/Long, estimated number of gallons and a map detailing the area.	/agent within 300' thin these areas, ir , estimated numbe	of waterways, mmediately no r of gallons ar	bodies of water, etc. If tify the AOBD and prov	r, etc. If and provide ing the area.					NOTAM # 0/4749	0/4749
CAUTION: POI DIP SITES: No	CAUTION: POWERLINES AND SMOKE DIP SITES: No dipping out of Eel River and Black Butte Creek	KE ver and Black Butt	te Creek		1	39 Stc	Stonyford Cargo (H-0) 39 22.32 122 34.04	4-0) 4	ш т	Frequency: 124 http://tfr.faa.gov	Frequency: 124.2250 http://tfr.faa.gov
6. PERSONNEL	NAME	PHONE #	7. FREQUENCIES	CIES	RX		¥	8. Medeva ALS Hois on Comm	ac: Copt t. 24 hrs nand rep	ter 4 @ Re s. Reques eater-Lat	8. Medevac: Copter 4 @ Redding on request ALS Hoist. 24 hrs. Request through Dispatch on Command repeater—Lat/Long and Vis.
AOBD	Mike Mowery	870-615-0287	Air Tactics	17	172.4500		172.4500	AIRTANK	ERS- or	AIRTANKERS- order thru ATGS	TGS
AOBD-t	Mike O'Leary	239-336-9789	Rotor Victor		124.2250		124.2250	HLCO: 503 Bell 40 Will use available he fixed wing for ATGS	13 Bell 407 available hel g for ATGS	407 helicopte 3S	HLCO: 503 Bell 407 Will use available helicopter as platform or fixed wing for ATGS
ASGS	Bob Yeager	318-613-3683	Command 4 Repeater Linked		172.6750 Tone: T4 136.5		163.0375 Tone: T4 136.5				
Willits Helibase	Kenon Smith	530-559-5667	A/G Tactical		172.3500		172.3500				
Orland Helibase	e Mike Stelp	530-306-5711	A/G Command (Drone)		168.3375		168.3375	VLATs, H assigned	eavy Air	tankers a	VLATs, Heavy Air tankers and SEATs as assigned
ATGS	Rick Thompson	970-209-6989	TOLC	17:	172.1375		172.1375				
ОЭТН	Dave Phillips	209-770-0904	CALCORD Calif. Air Ambulance	oulance	156.0750 Tone 156.7 (T6)	To	156.0750 Tone 156.7 (T6)	Missions: Medev	s: Rec vac, Air	on, Bucke Attack, Ju	sions: Recon, Buckets, Retardant, Medevac, Air Attack, Jumpers/Paracargo
	i		MNF Fire Net		171.5500	164.5	164.5000 T 1 2 5 6 9	Initia	I Attack	w/in TFR, I	Initial Attack w/in TFR, PSD w/ UAS
N911HN Copter 4 Hoist	Glenn Dupont	805-284-1848	Air Guard	168.62	168.6250 Tone 110.9		168.6250 No Tone	Repe	ater plac	ement an	Repeater placement and maintenance
9. Aircraft	MAKE/MODEL		CTADT			M /	MAKE/MODEL	1000		CTADT	DEMADICS
	MARE MODEL CH-47D A-75			Ex, Buckets	31		Drone	ICP	0700	0700	PSD, IR, Video
212HP 2	Bell 212 HP A-70	Willets 0700	0730	Buckets, Cargo Crews (Ex)		Ŧ Ŧ	H60 Blackhawk A-106	Orland	0200	0730	Buckets
Fireboss 211	Air Tractor 802	Redding 0700	0730	Water Scooping	911VR H-516	7	Bell 212 A-81	Orland	0200	0230	Ex, Buckets, Cargo, Crews
212	Air Tractor 802	Redding 0700	0730	Water Scooping	2LM	e	Bell 206 L4 A-83	Orland	0200	0730	Recon, Cargo, Buckets
214	Air Tractor 802	Redding 0700	0730	Water Scooping	503	e S	Bell 407	Orland	0200	0230	HLCO

Prepared Date: 9/04/2020

Prepared By: Mike Mowery

AIR OPERATIONS SUMMARY ICS 220

Prepared Time:1800

.0
asi
Ē.
Ĕ
atio
Ĕ
5
Ę
5
<u>ĕ</u>
sifie
lass
j <u>ö</u>
5
P
ŏ
2
Ľ
8
0

Ň	INCIDENT RADIO COMMUNICATIONS PLAN 1-205	MMUNICATIONS F		1. INCIDENT NAME			2. DATE/TIME PREPARED	ARED		3. OPERATIC	3. OPERATIONAL PERIOD DATE/TIME
				August Complex North Ops	X Nor	th Ops	09/04/2020 1700			09/04/2020	09/04/2020 - 07:00 TO 09/06/2020 - 0700
				4. BAS	IC RAD	4. BASIC RADIO CHANNEL UTILIZATION	UTILIZATION				
# Ċ	Function	Channel Name	Assignment	RX Freq	ŴŇ	RX Tone/NAC	TX Freq	MN	TX Tone/NAC	Mode Analog (A) Digital (D) Mixed (M)	Remarks
~	COMMAND	CMD 8	UNASSIGNED	167.8375	z	T4 / 136.5	164.3875	z	Т4 / 136.5	A	C62
2	COMMAND	CMD 2		170.4125	z	T4 / 136.5	165.9625	z	T4 / 136.5	A	Alder Springs - C10
с	COMMAND	CMD 3	DIV D	170.6875	z	T4 / 136.5	166.5750	z	T4 / 136.5	A	Round Mtn C11
4	COMMAND	CMD 4	DIV A, C	172.6750	z	T4 / 136.5	163.0375	z	T4 / 136.5	A	Anthony Peak - C38
5	COMMAND	CMD 5	DIV W	173.7500	z	T4 / 136.5	163.8250	z	Т4 / 136.5	A	Tomhead - C40
9	TAC	NIFC T1	DIV D	168.0500	z	T4 / 136.5	168.0500	z	T4 / 136.5	A	
7	TAC	NIFC T3		168.6000	z	T4 / 136.5	168.6000	z	T4 / 136.5	A	
8	TAC	NIFC T5	DIVA	166.7250	z	T4 / 136.5	166.7250	z	T4 / 136.5	A	
6	TAC	NIFC T6	DIV C	166.7750	z	T4 / 136.5	166.7750	z	T4 / 136.5	A	
10	TAC	NIFC T7		168.2500	z	T4 / 136.5	168.2500	z	T4 / 136.5	A	
11	IA TAC	NIFC T2	IA, DIV W	168.2000	z		168.2000	z		A	
12	COMMAND	CDF C7	ELHORN/ TATHAM	151.4600	z	T8 / 103.5	159.3900	z	T1 / 110.9	A	CALFIRE ELKHORN / TATHAM
13	A/G	A/G CMD	AIR COMMAND	168.3375	z		168.3375	z		A	
1 4	A/G	A/G TAC	AIR TAC	172.3500	z		172.3500	z		A	
15	MEDEVAC A/G	CALCORD	MEDICAL	156.0750	z	156.7	156.0750	z	156.7	A	
16	AIRGUARD	GUARD	EMERGENCY	168.6250	z	CSQ	168.6250	z	110.9	A	
5.0	5. Special Instructions:										
.0	6. I-205 Prepared By: Communications Unit Leader	mmunications Unit L		Name:	Shan	Shannon Herring COML(T)	g COML(T)		Signature:		
								1			

<u>0</u> .
as
ш
\leq
5
atio
e E
E
ę
<u>_</u>
σ
<u>e</u> ,
Sil
lassified
8
č
\supset
ğ
≝
2
ъ
2
U

	INCIDENT PADIO COMMINICATIONS DI AN 1-205	MMI INICATIONS E		1. INCIDENT NAME			2. DATE/TIME PREPARED	ARED		3. OPERATIO	3. OPERATIONAL PERIOD DATE/TIME
)		Autor Complex						00/02/2020	
				August Complex South Ops	Sol		09/04/2020 1 700			09/05/2020	09/05/2020 0700 - 09/06/2020 0700
				4. BAS	IC RAE	4. BASIC RADIO CHANNEL UTILIZATION	UTILIZATION				
# C	Function	Channel Name	Assignment	RX Freq	ΜΝ	RX Tone/NAC	TX Freq	ŴN	TX Tone/NAC	Mode Analog (A) Digital (D) Mixed (M)	Remarks
-	COMMAND	CMD 1		170.0000	z	T4 / 136.5	166.6750	z	T4 / 136.5	A	St. John Mtn - C4
2	COMMAND	CMD 2	DIV O / R	170.4125	Z	T4 / 136.5	165.9625	z	T4 / 136.5	A	Alder Springs - C10
ю	COMMAND	CMD 6	DIV T, V	170.0500	Z	T4 / 136.5	167.0750	z	T4 / 136.5	A	Big Signal - C61
4	COMMAND	CMD 4		172.6750	Z	T4 / 136.5	163.0375	z	T4 / 136.5	A	Anthony Peak - C38
5	COMMAND	CMD 8	UNASSIGNED	167.8375	Ν	T4 / 136.5	164.3875	z	T4 / 136.5	A	C62
9	TAC	NIFC T1	DIV O / R	168.0500	z	T4 / 136.5	168.0500	z	T4 / 136.5	A	
7	TAC	NIFC T3	DIV T	168.6000	Z	T4 / 136.5	168.6000	z	T4 / 136.5	A	
8	TAC	NIFC T5		166.7250	Z	T4 / 136.5	166.7250	z	T4 / 136.5	A	
6	TAC	NIFC T6		166.7750	Z	T4 / 136.5	166.7750	z	T4 / 136.5	A	
10	TAC	NIFC T7	DIV V	168.2500	N	T4 / 136.5	168.2500	z	T4 / 136.5	A	
-	IA TAC	NIFC T2	ΡI	168.2000	z		168.2000	z		A	
12	COMMAND	CDF C7	ELHORN/ TATHAM	151.4600	z	T8 / 103.5	159.3900	z	T1 / 110.9	A	CALFIRE ELKHORN / TATHAM
13	A/G	A/G CMD	AIR COMMAND	168.3375	z		168.3375	z		A	
4	A/G	A/G TAC	AIR TAC	172.3500	z		172.3500	z		A	
15	MEDEVAC A/G	CALCORD	MEDICAL	156.0750	z	156.7	156.0750	z	156.7	A	
16	AIRGUARD	GUARD	EMERGENCY	168.6250	z	CSQ	168.6250	z	110.9	A	
5.6	5. Special Instructions:										
.0	6. I-205 Prepared By: Communications Unit Leader	mmunications Unit L	.eader	Name:					Signature:		
]								1			

MEDICAL PLAN (ICS 206 WF)

	. Incident	t Name		•	ational Period				
August Comple	X			Date/Ti 09/04/					
3. EMS / Ambulance Serv	vices								
Name		Location			Phone & EMS Freque	ency	Ad	lvanced Lif Yes	e Support (ALS) No
Butte Co. EMS Willows, CA		Willows, C	A		530-934-64	431		x	
Butte Co. EMS Colusa, CA		Collusa, CA	4		530-458-02	200		x	
Medic 1 Adventure Medics		Div A DP-1			Commar	nd		x	
Medic 2 American Ambulanc	e	Div O-R DP-11			Commar	nd		х	
Medic 3 American Ambulanc	e	Div D PASKENTA SPIKE		,	Commar	nd		x	
Medic 4	-	EEL RIVER SP			Commar	nd		x	
American Ambulanc	e	Div T/V			Commar	nd		x	
American Ambulanc	e	Dp/10							
Medic 6 Star Ambulance		Div W Hopkins Fir	е		Commar	nd		X	Check each shift may be BLS
4. Air Rescue / Air Ambu	lance Serv	ices							
Name		Phone			т	ype of A	ircraft	& Capabilit	у
Enloe Flight Care Chico, CA1531 Esplanade Chico, CA		800-344-1863			Medical Air Ship, 1 Patient Day and Night				
95926 REACH Air Medical 1524 East St. Redding, CA		800-338-4045			Medical Air Ship, 1 Patient Day and Night				
96001. REACH Air Medical 4615 Highland Springs Rd		707-324-2400			Medical Air Ship, 1 Patient Day and Night				
Lakeport, CA 95453 GUARD 821 Redding, CA					UH-60 HOIST, ALS, Day/Night				
H-101 CalFire Willits, CA		707-459-5336			HOIST, ALS, Day/Night				
H-205 CalFire Chico, CA					HOIST, ALS, Day/Night				
5. Hospitals (all times e	stimated fr	om incident location)							
Name & Level	-	PS Datum – WGS 84 rees Decimal Minutes	Trave Air	el Time Gnd	Phone	Heli Yes			
Glenn Medical Center	Lat: Long:	39 44.51' 122 51.02'	15 min	50 min	530-934-1996	X		1133 We	Address st Sycamore St illows, CA
Ukiah Valley Medical Center	VHF: Lat: Long:	TX/RX 156.075 39º 9.18 123º 12.130	25 min	2.5 Hour	707-462-3111	x		275 Hos	pital, Dr. Ukiah, CA
Level 2 Trauma Enloe Medical Center Level 2 Trauma	VHF: Lat: Long:	TX/RX 156.075 39 44.5' 121 51.1	40 Min	2.0 Hour	530-895-9107	x			l Esplanade hico, CA
	VHF: Lat:	TX/RX 156.075 40 34.33'	45 Min	2.25	530-225-6000	x		-	Rosaline Ave.
	Long:	122 23.26'	Min	Hour				Re	dding, CA

MEDICAL PLAN (ICS 206 WF)

Page 2 of 2

							Page 2 of 2
Mercy Medical Center Level 2 Trauma	VHF:	TX/RX 156.075					
U.C. Davis Hospital	Lat:	38 33.2'	45	2.25	916-734-3636	Х	2315 Stockton Blvd
Level 1 Trauma and	Long:	121 27.7'	Min	Hour	Burn Unit 916-734-3790		Sacramento, CA
Burn Center	VHF:	TX/RX 156.075			916-734-3790 ER		
6. Division / Crew Emerge	ncy Pre-Pla	an	Update ai	nd discus	s with assigned re	sources da	ily.
STONYFORD BASE CAN	1P F	Point of Contact: Fro	ontline Me	edical Tr	ailer		
		EMS Responders & C					
					D-L Sam Clark (EM	T) 870-867-	7495 @ Medical Trailer/Yurt
			ord Cargo				
		Lat: / Long: 39 ⁰ 22. Elevation: 1,190'	32'/ 122 ⁰	34.04			
		f Emergency at ICP W connects to Collusa Co		Glenn C	o. Sherriff Dept (9	11). Callir	g 911 from Base camp
STONYFORD ICP	F	Point of Contact: MED)-L Shanna	Ellis (EMT) 318-229-6515, 31	8-224-0421	
WILLOWS, CA	E	EMS Responders & C	apability:	BLS			
DIV C	F	Point of Contact: Wa	arner EM	PF/ Bucl	nan EMTF		
	E	EMS Responders & C	apability:	ALS/B	LS		
DIV D	F	Point of Contact: Cla	ark EMPF				
	E	EMS Responders & C	apability:	ALS			
DIV A	F	Point of Contact: Le	ong EMT	F			
	E	EMS Responders & C	apability:	BLS			
NIGHT OPS	F	Point of Contact: Bo	stian EM	PF/Robe	erts EMT-F		
	E	EMS Responders & C	apability:	ALS /E	BLS		
DIV R	F	Point of Contact: Ch	acanaca	EMPF			
	E	EMS Responders & C	apability:	ALS			
DIV O	F	Point of Contact: Be	nnett EM	PF			
	E	EMS Responders & C	apability:	ALS			
DIVS V & T	F	Point of Contact: Mo	ody EMF	PF/			
	E	EMS Responders & Capa	ability: ALS	/			
DIV W	F	Point of Contact: Kly	tta EMP-F				
	E	EMS Responders & C	apability:	ALS			
7. Remote Aid Stations	F	Remote Camp Location	(s)				
		Equipment Available on	Site:	Basic M	edical Supplies		
	A	Ambulance ETA :		Air –	Ground –		
8. Prepared By (Medical U	nit Leader)	9. Date/T	ïme	10. Re	viewed By (Safety	Officer)	11. Date/Time
Sam Clark MEDL(t)		09/02/2020			Sheridan		09/04/2020

Line Emergency Day/Night:

Once any injury/illness has occurred:

- Ensure patient receives immediate First Aid and care
- Crew Supervisor to contact Division Supervisor
- Division Supervisor to contact August Communications via on Command Channel and relay information on Medical Incident Report
- DO NOT USE THE INJURED PERSON'S NAME ON THE RADIO.
- MEDL and Incident Safety Officer will assist with the coordination of further medical care and mode of transportation.
- Ambulance and/or air resources will be coordinated through MEDL and SOF1.

Basecamp or ICP Emergency

Contact MEDL and SOF1 with patient complaint/condition and location.

• Notify Medical Unit of any injury/illness being transported to Medical Unit prior to transport.

WILDLAND FIRE COVID-19 SCREENING TOOL

Today or in the past 24 hours, have you had any of the following symptoms¹?

Symptom
Cough more than expected?
Shortness of breath or difficulty breathing?
Fever? Chills?
Muscle pain, outside your normal for firefighting?
Sore throat?
New loss of taste or smell?
Fatigue, outside your normal for firefighting?
Headache, outside your normal for firefighting?
Congestion or runny nose, outside your normal for firefighting?
Nausea or vomiting
Diarrhea
* Take temperature with no-touch thermometer, if available *

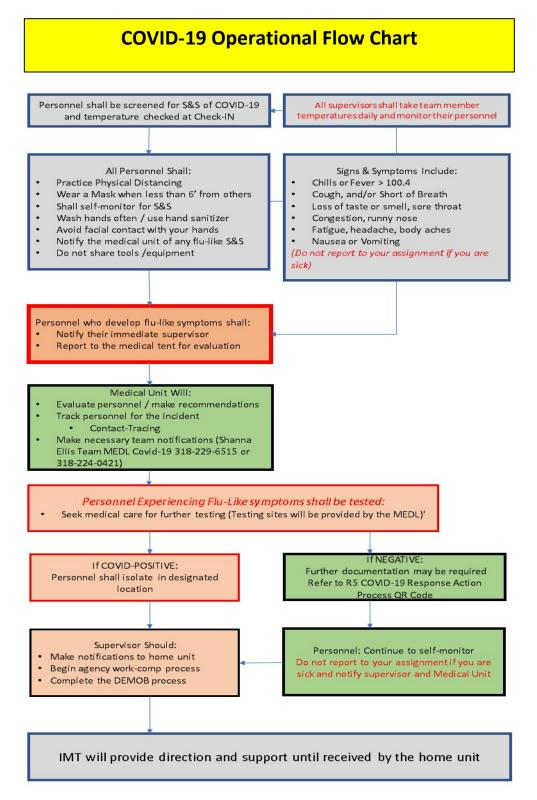
Instructions for Screening

Item	What to Do
If resource has a cough that is more than expected, shortness of breath or difficulty breathing, or any other symptoms listed.	DO NOT MOBILIZE
At Entries:	DO NOT ANNOUNCE
Consider adequate number of personnel needed for screening. Although medical personnel are ideal, screeners do not have to be medically trained.	Ask individual to step aside and follow the steps below.
If resource has cough, shortness of breath or difficulty breathing, or any other listed symptoms including fever (over 100.4) at entry.	

Steps to follow
Escort symptomatic individual to isolation area.
Isolation support personnel should begin documentation.
Have symptomatic individual contact Supervisor for further direction.
Notify public health officials.
Have individual transported as appropriate.
Protect and secure any collected Personal Identifiable Information (PII) or Personal Health Information (PHI).

¹ Symptoms of Coronavirus https://www.cdc.gov/coronavirus/2019-ncov/symptoms-testing/symptoms.html

Mendocino National Forest August Complex COVID Mitigation Flow Chart



QR Code for R5 Covid Flow chart and Southern Area Blue Team Covid Mitigation Plan





CHECK-IN PROCEDURES

Virtual Check-In: Please complete online check-in with your smart phone.

Use your Resource Order and Incident Qualification Card to complete the check-in information accurately. For CREWS, only the leader must check in online. For all other resources with multiple people per resource order number, all people should complete check-in.

1.SCAN THE QR CODE and COMPLETE the form in its entirety.



2.EMAIL RESOURCE ORDER AND MANIFEST TO:



or 2020.augustcomplex.resources@firenet.gov

If you do not have the capability or information needed to complete online check-in on your smart phone, please come to Check-In Trailer and knock on the door and someone will come outside to assist you with check-in. Thank You!

Base Camp Check-in Trailer Hours 0600 – 2000

Willows ICP Check-In Hours 0700-2100

FINANCE

Send all finance documentation (SIGNED CTR/shift ticket/AD forms/inspections/etc) to:

2020.augustcomplex.finance@firenet.gov

Finance Support Phone Number (916) 594-1722 (no texting) voice only



Finance is receiving duplicate copies of financial documents (CTRs, Shift Tickets, etc.) which has increased our processing time. We need your <u>HELP</u>.....when submitting financial documents via email <u>DO NOT</u> submit original copies to finance the digital copy is all we need. Please retain the original for your records.



Blue Team -Southern Area Incident Command

All vehicles leaving Stonyford Base Camp MUST go through the weed wash. This a critical step in minimizing the spread of noxious weeds.

The weed wash is located at Stonyford base camp, in the staging area near the fueler.

Thanks for your cooperation.

Henry Hickerson DMOB

		Tentative DMOB September 5 to Septemb	per 8		
DEMOB DATE	REQ #		KIND	TRV	JETPORT
09/05/2020	E-3	MASTICATOR BOOM MOUNTED T2-DIVERSIFIED RESOURCES	MAST	POV	
09/05/2020	E-128	ENG4 FLASHBACK FIRE 26	ENG4	POV	
09/05/2020	E-88884	ENG6 MNF UTILITY 352	ENG6		
09/05/2020	O-104	MCKIBBEN, MELISSA	HEBM	AOV	FAT
09/05/2020	O-129	RIDENOUR-CHAMBERLIN, SARAH	REAF		SMF
09/05/2020	O-150	BONESS, ZACHARY	TFLD		FLG
09/05/2020	O-286.44	ARTEAGA, JANE E	LSC1	OTH	SMF
09/05/2020	0-415	MCKINNEY, WESLEY JACOB	DIVS	_	LIT
09/05/2020	O-557	BANKS, SHANNON A	DIVS		SMF
09/06/2020	E-4	MASTICATOR-BOOM MOUNTED-T2-ZEBS TREE SERVICE	MAST	POV	
09/06/2020	E-21	WTS2 PARTRIDGE CONST 14	WTS2	POV	
09/06/2020	E-44	ENG3 ALLIED	ENG3	POV	
09/06/2020	E-47	DOZ2 LET R BUCK	DOZ2		
09/06/2020	E-48	DOZ2 WYCOFF	DOZ2		
09/06/2020	E-107	WT2 NORTHSTATE EQIPMENT	WTS2	POV	
09/06/2020	E-127	ENG4 RATTLESNAKE RIDGE 09	ENG4	POV	
09/06/2020	E-130	ENG6 ALPINE WILDFIRE 8	ENG6	POV	
09/06/2020	E-376	WATER TENDER - TAHOE 31 - T2 - 31	WTT2	AOV	
09/06/2020	O-107	DAMANTI, APRIL	SCKN	AOV	SMF
09/06/2020	O-126	ASPREY, MICHAEL	AREP		SAC
09/06/2020	O-128	AVILA, ANGEL D	TFLD	AOV	RNO
09/06/2020	O-146	KRAGE, PATRICK	DIVS	AR	GRB
09/06/2020	O-286.15	ANDERSON, JAMES R	PSC1	AR	BNA
09/06/2020	O-286.36	PATTERSON, KAREN FOLEY	FSC1	AR	RDU
09/06/2020	O-286.40	HELMICK, SHERRY D	PROC	AR	ROA
09/06/2020	<mark>O-474</mark>	PACKARD, JASON JAMES	DIVS	AR	ТРА
09/07/2020	E-12	ENG3 CLEARWATER 62	ENG3		
09/07/2020	E-53	ENGINE - T3 - ROGUE VALLEY 1FDYK84N6HVA57864	ENG4		
09/07/2020	E-93	EN4 JD FORESTRY 04	ENG4		
09/07/2020	E-126	ENG3 CA-SRF 321	ENG3	AOV	
09/07/2020	E-179	ENG3 TREASURE VALLEY 3491	ENG3	POV	
09/07/2020	O-69	THOMAS, LOWELL	READ		SMF
09/07/2020	O-133	MAKOWSKI, PAIGE	READ	AOV	
09/07/2020	O-145	VINCENT, JESSICA	DIVS	AR	MCO
09/07/2020	0-177	STEWART, LEO E	BCMG		FAT
09/07/2020	O-220	OVERTON, LINDA GOLDMAN	HRSP	POV	SMF
09/07/2020	O-235	FMOD PACIFIC RIDGELINE FORESTRY LLC - PRF-	FMOD	POV	
09/07/2020	O-322	GASTON, ANDREW V	LOFR	AR	СНА
09/07/2020	O-351	ZAMORA, BILLY M	FSC1	AOV	ABQ
09/07/2020	O-494	NOURMOHAMA, MATTHEW DIAN	READ	AOV	
09/07/2020	O-556	WALLACE, HENRY	DRIV	AOV	SMF
09/07/2020	<mark>O-561</mark>	WESTMAN, MARK	HECM	AR	SEA
09/08/2020	C-8	HC2 FRANCO C-1	HC2		LGD
09/08/2020	C-31	HC2 TORRES INC	HC2	POV	PDX
09/08/2020	C-57	DIAMOND FIRE - NCC - 16	HC2I		LMT
09/08/2020	C-60	HC1 ELK MT	HC1	1	SMF
09/08/2020	E-27	WTS3 PRECISION TOWING	WTS3		
09/08/2020	E-33	ENG3 J3 CONST 09	ENG3	POV	TUS
09/08/2020	E-52	WTS DIETZ 106	WTS2		
09/08/2020	E-108	WTS2 WATER WORKS	WTS2	POV	
09/08/2020	E-113	WT2 WEBER FIRE 266	WTS2		
09/08/2020	E-116	WTS2 ROCKY POINT 101	WTS2	POV	
09/08/2020	E-175	DOZ2 JAKE LOVATO TRUCKING	DOZ2		SAF
09/08/2020	E-175.1	LOVATO, JACOB	DZOP		SAF
09/08/2020	E-245	MISC - SERVICE TRUCK W/ MECHANIC, T2	MEC	POV	
09/08/2020	O-67	MCNEIL, BRENDON	TFLD	AIR	AUS
09/08/2020	O-158	OELSCHLAGER, CHRISTINE	DOCL	AR	BNA
09/08/2020	O-219	FLOYD JR, TROY E	SOF2	AR	CHA
09/08/2020	O-236	FMOD TACOMA FALLERS	FMOD	POV	

09/08/2020	O-317	CUSHMAN, JASON	THSP	AOV	SMF
09/08/2020	O-452	JAYNES, WILLIAM BURGESS	SEC1	AR	BNA
09/08/2020	O-466	FALKEY, JENNIFER	SCKN	OTH	MBS
09/08/2020	O-492	PETRUZALEK, JERRY R	GISS	AOV	CWA
09/08/2020	O-497	WEAVER, ROBERT	ARCH	AOV	

Flying

DMOB Instructions

Are you on the DMOB list? Are you supposed to be on the DMOB list?

If you are supposed to be on the DMOB list, there are several things you need to do before leaving the incident:

- Return all equipment to supply and communications.
- Does your vehicle need inspection from Ground Support? If so, get it done!
- Then proceed to the ICP in Willows to meet with finance.

When done call DMOB @ 540-798-2218 answer 5 short questions about your travel and be on your way!

Did you request an extension and your DMOB has not changed!? Talk with resources at Camp.

QUESTIONS? Call 540-798-2218

In Memory of Díana Jones

August 31, 2020

100

ILDLAND FIREFICHT



HATCH ACT

The purpose of the Act is to maintain a federal workforce that is free from partisan political influence or coercion. Including overhead, Federal and non-federal, and contractors are subject to the Hatch Act at all locations, to include the Incident Command Post and all base and spike camps, while assigned to a Federal Incident. Personal service contractors are covered by the Hatch Act.

The Hatch Act imposes limited restrictions on employee conduct, including those assigned to a Federal Incident as noted above, related to issue-based advocacy and organizations. Specifically, employees who are on duty or in the workplace may not associate their issue-based advocacy with the success or failure of a political party, a partisan political group, or a candidate for partisan political office.

Employees also may not knowingly solicit, accept, or receive political contributions, i.e., contributions made for the purpose of promoting or opposing a political party, a partisan political group, or a candidate for partisan political office, even if such conduct is done on behalf of an issue-based organization.

In other words, while purely issue-based conduct is not prohibited by the Hatch Act, if an employee's issue-based conduct includes some element of political activity or political fundraising then the relevant Hatch Act prohibitions will apply. Included, but not limited to, are political symbols or other graphics on headwear, T-shirts, coffee mugs, bumper stickers, buttons, in locations covered above. Failure and/or refusal to adhere to the above is grounds for release from the incident.

"Leadership is a two-way street, loyalty up and loyalty down. Respect for one's supervisors; care for one's crew." – Rear Admiral Grace Hopper

Tony Torres – HRSP Cell: 505-249-2341 or anthony.torres@usda.gov

TRAINING MESSAGE

<u>Check-in</u> – If you have a position task book (PTB), please check in by scanning the QR code below to initiate the registration process. Please complete the form in its entirety. To complete the registration process, at your earliest convenience, please email a copy of your qualification card and position task book cover to Debra Burgos, TNSP at <u>debra.burgos@usda.gov</u> (if you have questions, please call 404-987-3256).

For your convenience, an electronic ICS-226 and Evaluation Record with be sent to you after you complete the registration process.



AUGUST COMPLEX TRAINEE REGISTRATION

<u>Demob</u> – In order to receive credit for your assignment, you must 'close out' with the Training Specialist prior to departure.

Close out requirements include:

- 1. Ensure your trainer(s)/evaluator(s) has/have initialed completed tasks in your PTB;
- 2. Obtain an Incident Performance Evaluation;
- 3. Obtain an Evaluation Record;
- 4. If evaluator initialed #1 on your Evaluation Record, ensure he/she signs as final evaluator (located on the backside of your PTB cover page);
- 5. Email all documentation (including item #3, when appropriate) to <u>debra.burgos@usda.gov</u> (<u>please do not text</u>);
- 6. Complete Exit Interview Scan QR Code below.



AUGUST COMPLEX TRAINEE EXIT INTERVIEW

A Message from the Documentation Unit

If you need to submit Documentation but do not have access to Microsoft Teams, you can send it to the following e-mail address:

2020.augustcomplex.docl@firenet.gov

This is an easy way to get your documents in, and can be either an electronic form or a scanned/clearly photographed handwritten form.


The more you can send my way now, the less difficult it will be for whomever takes over next week. Please take a little bit of time to get your forms and paperwork in, especially things you don't really need to hold onto anymore.

Thanks very much for your cooperation,

Chris Oelschlager, DOCL

(270) 871-7302

chris_oelschlager@firenet.gov







August Complex Contact List August Communications 24 Hour 925-817-9846							
Position	Name	Number	Position	Name	Number		
COMMAND and G	ENERAL STAFF		OPERATIONS	1	1		
Incident Commander	Mark Morales	479-264-7991	South Ops Sxn Chief; S Ops Sxn T	Paul Reynolds; Derrick Moore	662-418-9743; 252-229-0163		
Incident Commander (T)	Andy Baker	706-400-2150	North Ops Sxn Chief; N Ops Sxn T	Dwight Snow; Chris Lundgren	352-516-4969; xxx-xxx-xxxx		
Safety Officer	Brian Beisel	270-978-1610	Ops Branch I Dir.	Mike Brunson	706-266-4244		
Safety Officer	Pat Sheridan	540-490-1764	Ops Branch II Dir.	Michael Womack	434-547-2670		
Information Officer		470-599-3926	Ops Branch II Dir. (T)	Kerry Clark	205-272-2424		
Liaison Officer	Jeff Owenby	828-388-0401	Ops Branch IV	James Sullivan	305-546-9358		
Liaison Officer	Andy Gaston	706-508-2363	Ops Branch V	Michael Heard	334-343-1624		
PLANS			Strategic Ops	Thomas Ledbetter	561-413-8547		
Plans Section Chief	Tom Lowry	918-429-4258	Planning Ops	Jon Wallace	208-830-1853		
Plans Section Chief (T)	Greg Sanders	540-529-3376	Division A	Robert Wood	912-346-0978		
Plans Section Chief (T)	Jeff Adams	512-234-0220	Division A (T)	Patrick Krage	715-891-2358		
Resources Unit	Joe Robles	803-727-8923	Division C	Kendall Carpenter	918-721-2502		
Status Check-in	Allison Cochran	256-566-5509	Division C (T)	Robert Hoyle	707-621-2300		
Situation Unit	Scott Hamlet	918-448-3111	Division D	Jason Packard	352-232-6350		
FBAN	Mike Housh	912-281-1575	Division T	Rocky Beery	864-200-5498		
SOPL	Ben Rowland	870-490-0128	Division V	Vic Doig	352-493-3155		
Demob Unit	Henry Hickerson	540-798-2218	Division V (T)	Colten Moor	276-706-7729		
GISS	Mannin Dodd	540-239-1640	Division J/N	Richard Sinkovitz	912-464-9453		
GISS	Geoff Holden	505-850-3308	Division O	Shannon Banks	530-934-7758		
ITSS	Dan Leduc	318-613-0362	Division O (T)	R. Reyes	xxx-xxx-xxxx		
DOCL	Chris Oelschlager	270-871-2302	Division R	Richard Sinkovitz	912-464-9453		
Training Specialist	Debra Burgos	404-987-3256	Division W	Mike Malcolm	910-770-0810		
Human Resources Sp.	Tony Torres	505-249-2341	Air Ops Branch Dir	Michael Mowery	870-214-0034		
Incident Meteorologist	Rick Davis	813-645-2323	Air Support Grp Sprvsr	Michael O'Leary	239-336-9789		
			Air Support	Bob Yeager	318-613-3683		
Logistics Section	Chris Alford	571-334-8549					
Logistics Section Chief	Cynthia Schiffer	540-315-5241	FINANCE				
Medical Unit Leader	Shanna Ellis	318-229-6515	Finance Sxn Chief	Billy Zamora	505-362-7001		
Supply Unit	Sandy Rhodes	501-282-0085	Finance	James Meredith	916-594-1722		
Ordering	Natalie Broce	540-798-7313	Deputy Procurement	Sherry Helmick	916-594-1866		
Ground Support	Randy Chapin	601-405-5711	TIME T	Jessica Blackwell	205-275-2585		
Facilities	Lewis Brostrom	763-226-8078	COMP	Donna Rogers	803-295-3033		
Security Manager	Christopher Cooley	912-660-9397	Covid Advisors				
Security Mgr (T)	Joshua Clemson	423-300-4701	Covid Advisor	Gretchen Smith	360-965-5605		
Comms Unit	Mark Spann	936-208-0488	Covid Advisor	John Kirkaldie	803-334-5731		
			Covid Advisor	Kimberly Briggs	541-945-6520		

1. Incident Name		2. Operational Period (Date / Time)			UNIT LOG
	F	From:	To:		ICS 214-OS
3. Unit Name / Designators			4. Unit Leader (Name and ICS Position)		
5. Personnel Assigned					
NAM	E]	CS POSITION	HOME	BASE
		-			
			<u> </u>		
	· · · · · · · · · · · · · · · · · · ·				
	174				
6. Activity Log (Continue on	Reverse)				
TIME			MAJOR EVENTS		
		100			
7. Prepared by: Date / Time					
UNIT LOG		June	2000		ICS 214-OS

Electronic version: NOAA 1.0 June 1, 2000

1. Incident Name	2. Operational Period (Date / Time)				
	From: To:	UNIT LOG (CONT.) ICS 214-OS			
6. Activity Log (Continuation She	et)				
TIME	TIME MAJOR EVENTS				
	·				
		· · · · · · · · · · · · · · · · · · ·			
		5			
7. Bronored by	Park and Parkan				
7. Prepared by:	Date / Time				
UNIT LOG	June 2000	ICS 214-OS			

Electronic version: NOAA 1.0 June 1, 2000

	Medical Incident Report						
FOR A NON-EMERGENCY INCIDENT, WORK THROUGH CHAIN OF COMMAND TO REPORT AND TRANSPORT INJURED PERSONNEL AS NECESSARY.							
FOR A MEDICAL EMERGENCY: IDENTIFY ON SCENE INCIDENT COMMANDER BY NAME AND POSITION AND ANNOUNCE "MEDICAL EMERGENCY" TO INITIATE RESPONSE FROM IMT COMMUNICATIONS/DISPATCH.							
U s e	the following	g items to commu	nicate situation to	communications/	dispatch.		
Ex: "Commu	inications, Div. Alpha. Sta	and-by for Emergency Traffic."	quency prior to starting report) patients) and command structure.				
Ex: "Commur	nications, I have a Red pr	iority patient, unconscious, struck EMT Smith is providing medical o	k by a falling tree. Requesting air care."	Υ.	0,		
	Severity of Emergency / Transport Priority Priority						
	Injury or Illness				of Injury or Illness Struck by Falling Tree)		
	nism of Injury ort Request			Air Ambulanc	e / Short Haul/Hoist bulance / Other		
Patier	nt Location			Descriptive Loo	cation & Lat. / Long. /GS84)		
Incide	ent Name			Geographic N	lame + "Medical" leadow Medical)		
On-Scene Inc	ident Commander			Name of on-scene	IC of Incident within an x: TFLD Jones)		
Pati	ent Care				Care Provider MT Smith)		
	TENT ASSESSMENT: nent: See IRPG PAGE		ent as applicable (start with the mos	t severe patient)			
Treatment:	neni. See IRPG PAGE	100					
4. TRANSPORT	PLAN:						
Evacuation Loca	ation (<i>if different</i>): (De	scriptive Location (drop point,	, intersection, etc.) or Lat. / Lc	ng.) Patient's ETA to Evacu	ation Location:		
Helispot / Extrac	ction Site Size and Ha	zards:					
5. ADDITIONAL	5. ADDITIONAL RESOURCES / EQUIPMENT NEEDS:						
			Frauma Bag, IV/Fluid(s), Splints, R		IAT, Extrication		
6. COMMUNICA	ATIONS: Identify Sta Channel Name/Numbe		cies and Hospital Contacts Tone/NAC *	as applicable Transmit (TX)	Tone/NAC *		
COMMAND							
AIR-TO-GRND							
TACTICAL							
7. CONTINGENCY: <u>Considerations</u> : If primary options fail, what actions can be implemented in conjunction with primary evacuation method? Be thinking ahead.							
8. ADDITIONAL INFORMATION: Updates/Changes, etc. <u>REMEMBER:</u> Confirm ETA's of resources ordered. Act according to your level of training. Be Alert. Keep Calm. Think Clearly. Act							
Decisively.		Surces ordered. Act accord		De Alen. Neep Gain. Think	Coleany. Act		