

# Monument Fire North Zone




# August 25 - 26, 2021 0700 Wednesday – 0700 Thursday





CA-SHF-001187 P5N7GJ (0514)

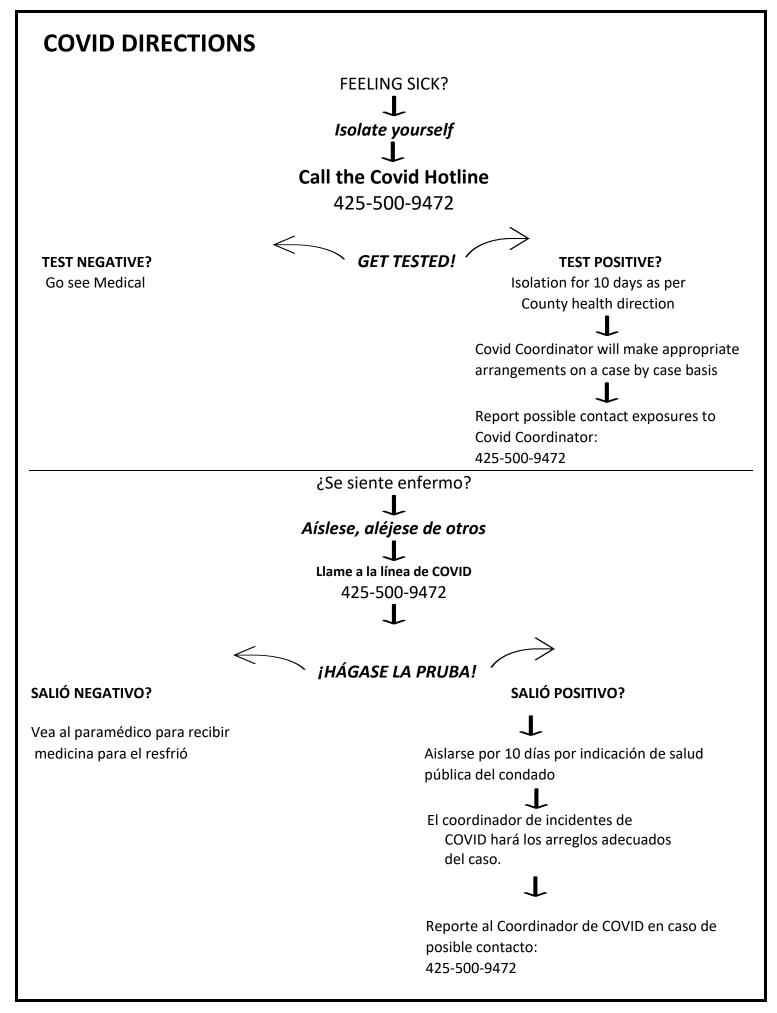
For Public Information call: 530-628-0039



**Operational Briefing,** Check in form, IAP, Extension/Crew Swap Forms, Maps, DEMOB, Evaluations, and Finance

### 24-HOUR COVID HOTLINE 425-500-9472

Report symptoms such as fever/chills, difficulty breathing, congestion, etc. to your supervisor or medic.



### **INCIDENT OBJECTIVES (ICS 202)**

### 1. Incident Name:

2. Operational Period: Date From: WED 08/25 Date To: THU 08/26 Time From: 0700 Time To: 0700

### Monument North

#### Management Objectives:

- Provide for firefighter and public safety by developing and implementing sound strategies and tactics that take into account values, risk, resource availability, and probability of success.
- Protect businesses, homes, and property in and around the communities of Del Loma, Big Bar, Big Flat, Burnt Ranch, Cedar Flat, Helena, Junction City, Douglas City, Weaverville, Hayfork, and Hyampom, and elsewhere within the planning area. Where possible, take actions to reduce the amount of time that residents must remain evacuated from their homes.
- Protect Highway 299 and Highway 3 corridor infrastructure, PG&E and TPUD electrical infrastructure, communications sites, and other public and private infrastructure within the planning area.
- Protect Trinity Wild and Scenic River values including anadromous fish habitat.
- Protect private and public timber values including a progeny-plantation site south of the fire.
- Protect cultural and historic values near Hayden Flat Campground, Ironside Lookout, and elsewhere in the planning area.
- Provide initial attack air support for new starts within the incident TFR. Coordinate response with the local unit.
- Maintain and enhance relationships with agency partners, cooperators, stakeholders, and the public through timely and accurate information exchange. Ensure long-term strategies are communicated.
- Coordinate with CAL FIRE Team 5 to provide a unified strategy and consistent public messaging for the North and South Zones.
- Follow CDC, local, state, and federal COVID-19 mitigation guidance and protocols to reduce exposure and protect firefighters and the public from virus spread.

### **Control Objectives:**

- Keep the fire north of Highway 3 and Highway 36
- Keep the fire south of Siskiyou and Trinity County line, while preserving wilderness characteristics.
- Keep the fire east of the South Fork of the Trinity River and the New River.
- Keep the fire west of Highway 3

### 4. Operational Period Command Emphasis:

We continue to emphasize **two teams - one fire**. We have and will continue to provide surge resources across boundaries to the South Zone. Ensure you understand your chain of command and frequencies when you cross those borders.

### 5. General Situational Awareness:

Your work location can be influenced by changes in the weather. Will your LCES situation remain secure? As the weather changes, so will the fire behavior and the influences upon your safety plan. Double check your safety plan for weakness. Make sure your plan is better than the one the fire has!

6. Inc	6. Incident Action Plan (the items checked below are included in this Incident Action Plan):										
⊠ ICS 203 ⊠ ICS 206						<u>Oth</u>	ner Attachments:				
X	ICS 204		ICS 207			X	Fire Behavior				
X	ICS 205	X	Map/Chart			X	Safety				
	ICS 205A	X	Weather For	ecast		X	Unit Log				
7. Pr	epared by:	Name: P	eter Butteri	Pos	ition/Title: PSC1		Signature: Book Button				
8. Approved by Incident Commander: Name: Norm McDonald Signature:											
ICS 202 IAP Page Date/Time: 08/24/2021 2000											

### FINAL

### **ORGANIZATION ASSIGNMENT LIST (ICS 203)**

1. Incident Name	:		2. Operationa	I Period:	24 HR						
MONUMENT	NORT	 H	Date/Tim	e From:			Date/Time To:				
			08/25/20	21 0700	WED		08/26/2021 0700	THU			
3. Incident Comm	nander	(s) and Command Staff			RESOURCES UNIT		T REECE; LISA S				
	IC/UC	NORM MCDONAL				(T)	E VORACHEK (T)	; JOHN HUNTER			
SAFETY OF	FICER	TOM HUDSON, KI TOM GREILING (T			SITUATION UNIT	KRI	MKE BUTTERI; RISTY HAJNY (T); DARREN				
FIELD SA	FETY	CRAIG COWIE	,				NLEY(T) IRIS OELSCHLAGER				
INFORM/ OFI	ATION FICER	KALE CASEY; AL SAM HARREL (T); ANDY LYON (T)			DOCUMENTATION UNIT DEMOBILIZATION UNIT	_	IS OELSCHLAGE N MARTIN; FRED				
LIAISON OFF	FICER	MICHELLE WEST			FIRE BEHAVIOR ANALYST		. ,				
HUMAN RESOU	RCES	TODD BUCHHOLZ	( )		TRAINING SPECIALIST		MITCHELL				
READ COORDINATOR ERICA LAMB					_	JUS	,	NY KLEEWEIN (T)			
1. 1					TECHNOLOGY SUPPORT SPECIALIST	BILL	BEACH; HANNAH	H SEMOCK			
4. Agency/Organiza		Representative(s):			INCIDENT	ANG					
Agency/Organiza		Name			METEOROLOGIST LONG TERM ANALYST		IS MOORE				
SI	HF AA	TED MCARTHUR									
		KARI OTTO (T)									
		TARA JONES			6. Logistics Section:						
SHF FIRE S		KEVIN OSBORNE									
BRIA		BRIAN DAVIS	2		CHIEF		DURBY; JERRI STER;JANETLAD	)D			
		JENNIFER MATA					SA JOHNSON ; J	OHN KAUTT ;			
BLM AR ROB WINKLER		ROB WINKLER					E BEAUDOIN				
TRINITY COUNTY	Y OES	ED PRESTLEY					NE BENNETT				
		KRISTY ANDERSON				GARY HAMILTON					
		TODD HOPKINS			GROUND SUPPORT UNIT		NE SMIGLESKI; ALBERT MACICA ETT BURKMAN (T)				
CAL T		MICHAEL WEBB			COMMUNICATIONS			)			
	CHP	BRANDON LALE			UNIT		GREGORY LOQUIST (T)				
	PGE	DAVE HOTCHKISS	6		MEDICAL UNIT	MEREDITH LUND					
TRINITY CO. SHE	RIFFS					GREGORY CHAVEZ					
		BRIAN WARD			FOOD UNIT	JEFF NAUMAN					
		PAT TITUS MARK COURSON			BASE CAMP MANAGER	CHRISTOPHER INFANTE JEN HROBAK (T) ; JESSICA					
	ROSS	ANDREW BOGAR			<u> </u>	0'CC	DNNOR (T)				
	CCC	ROGELIO RAMOS ERIK JEFFREYS (									
AIR RESO	URCE	JOSH HALL									
ADVISOR LEAD READ RUPERT NO		RUPERT NOWLIN									
5. Planning Section	on:										
(	CHIEF	ADAM KOHLEY; F MIKE WILLIAMS ( PADRON (T); CAS	T); BRANDC	)n Flug (t)	7. Operations Section:						
9. Prepared By:	Name	LISA SAPERSTEIN		Position/Titl	ion/Title: RESL (T) Signature:						
ICS 203	IAP Pa	age		Date/Time:	e: 08/24/2021 1106						

### **ORGANIZATION ASSIGNMENT LIST (ICS 203)**

1. Incident Name:			2. Operationa	I Period: 2	4 HR		
MONUMENT N	NORT	Ή	Date/Tim			Date/Time To:	
			08/25/20	21 0700	WED	08/26/2021 0700	THU
		JON GLOVER			8. Finance/Administrati	on Section:	
PLAN OPERAT	NING 10NS				CHIEF	LUANN GROVER BONNIE AMARAL	
STRAT		BRAD WASHA			PROCUREMENT UNIT	JASON BRANDT	
OPERAT	IONS				COMPENSATION UNIT	SEAN HAGGERTY (\ BARB HAXBY (WEA)	
					COST UNIT	JIM ELEAZER	/
Br	anch	1				TINA DONAHUE (T)	
BRANCH DIREC	CTOR	BRANDEN PETE DOUG CUPP (T)	RSEN				
DIVISION/GF	ROUP		ORDON ME				
DIVISION/GF		WEST	MIKE SMITH				
DIVISION/GF		L	BRIAN TAI ARRY WEDD	LE (T)			
DIVISION/GF	ROUP	GU	JNSTAFFED				
Br	anch	10					
BRANCH DIRE	CTOR	CLINTON NORTH	IWAY				
DIVISION/GF	ROUP	MU	INSTAFFED				
			AMIE MAYOF ACOB BAILE				
Br	anch	NIGHT		. ,			
BRANCH DIREC	CTOR	TOGIE WIEHL TRENT GIRARD	(T)				
DIVISION/GF	ROUP		TEVE ABBO	ГТ			
DIVISION/GF	ROUP	S	IUGH FAIRFII MITH JULIE PODAN				
DIVISION/GF	ROUP		JOLIL I ODAN				
	anch	40					
		JAKE LIVINGSTO CHRISTOPHER V		<b>T</b> )			
DIVISION/GF		W L	OGAN BALLE	,			
DIVISION/GF		J	KRIS DUDLEN USTEN JOHA				
DIVISION/GF	ROUP		EN ENGELHA				
DIVISION/GF	ROUP		HAWN WOO	· ,			
7b. Air Operations	s Bran	ch:					
AIR OPS BRA DIREC	ANCH CTOR	MIKE MAGUIRE					
AIR SUPF SUPERV		GREG SCULLY JOHN SULLIVAN	I (T) ; SETH R	ROSS (T)			
9. Prepared By:	Name	LISA SAPERSTEIN		Position/Title	RESL (T)	Signature:	
ICS 203	IAP Pa	age		Date/Time:	08/24/2021 1106		

### Monument North Zone Fire Weather Forecast

FORECAST NO: 22 PREDICTION FOR: Wed 0700 to Thu 0700	NAME OF FIRE: Monument Fire UNIT: SHF
SHIFT DATE: August 25, 2021	SIGNED: Angie Enyedi
FORECAST ISSUED: 2000 PDT August 24, 2021	Incident Meteorologist 904-318-4041

**WEATHER DISCUSSION**: Slightly cooler temperatures today under stronger transport winds venting smoke out a little faster compared to previous days. There will be passing high clouds and cumulus over ridges in the afternoon. Afternoon upcanyon winds are expected to develop earlier than previous days within the Trinity River basin and be a little stronger, especially in the late afternoon and early evening. Winds weaken through midnight, with light ridge top winds from the WNW bringing better ventilation at times across Branch 1 for much of the night.

### WEDNESDAY

WEATHER: MAX TEMPERAT MIN HUMIDITY: 20 FT WINDS:	<b>URES:</b> Ridges: Drainages:	<ul> <li>Widespread morning smoke. Hazy with partial clearing Branch 1 and Branch 40 by 1200. Passing high clouds, afternoon clouds on ridges.</li> <li>78-89°F. Ridges under full smoke low 70s.</li> <li>18-28%.</li> <li>ESE 3-6 mph early morning, gusts near 10 mph.</li> <li>Winds veer SSW 7-11, gusts 15 mph through 1200.</li> <li>Winds increase to WNW 10-15 mph, gusts 20-25 mph 1200-1800.</li> <li>Drainage winds 3-5 mph, gusts 8 mph early morning. Winds increasing upcanyon afternoon 5-8 mph gusts 20-25 mph.</li> </ul>							
LAL: MIXING HEIGHT: TRANSPORT WII		1 <b>CWR:</b> 0% <b>HAINES INDEX:</b> 4 900 ft AGL increasing up to 8,000 ft AGL in the afternoon. WSW 10-15 mph							
WEDNESDAY NI	<u>GHT</u>								
WEATHER: MIN TEMPERATU MAX HUMIDITY: 20 FT WINDS:	JRES: Ridges: Drainages:	Partly cloudy, smoke settling in drainages with reduced visibility. 50-60°F, warmest in thermal belts above 2500 feet Drainages: Moderate to good: 40-60% Ridges: 40-50% WNW 8-12 mph early evening, gusts near 20 mph. Winds decreasing to WNW 4-6 mph, gusts 12 mph overnight. Evening upcanyon 6-9 mph, gusts 20-25 mph. Becoming variable 3-6 mph overnight.							
LAL: MIXING HEIGHT: TRANSPORT WIND:		1 <b>CWR:</b> 0% <b>HAINES INDEX:</b> 2 7,500 ft AGL early evening decreasing to 1000 ft AGL overnight WNW 15 mph							

### <u>OUTLOOK</u>

Above normal high temperatures return Thursday into Friday. Humidity values progressively trend downward each day, with generally moderate recovery overnight. A drier northerly flow develops aloft with a return to more seasonal terrain dominant winds across the fire.



### FIRE BEHAVIOR FORECAST

FORECAST NUMBER: 21	INCIDENT TYPE: Wildfire
FIRE NAME: Monument - North Zone	OPERATIONAL PERIOD: Day/Night Shift, August 25, 2021
DATE ISSUED: August 24, 2021	TIME ISSUED: 1800
UNIT: Shasta-Trinity National Forest	PREPARED BY: Erik Valdez - FBAN(t); J. Bradley Washa - FBAN

INPUTS

### WEATHER SUMMARY: See Fire Weather Forecast for Details

Warming and drying trend continues. Clearing and ventilation is likely as a slightly stronger SW-NW flow will push smoke cap off most of the fire by midafternoon.

 TEMP: Max 78-89, Min 50-60
 RH: Min 18-28%, Max 40-60%
 Wind: SW-NW 10-15 G20-25

 Fuels and Fire Releasing Advisory in effect for Northern California Coographic Area

- Fuels and Fire Behavior Advisory in effect for Northern California Geographic Area
- SW to NW flow will continue and strengthen, bringing in clear, smoke free air over the fire throughout the day.
- Smoke cap will likely by pushed off the south and west flanks by midafternoon.
- Delayed overnight RH recovery is expected but likely will reach max values after midnight.
- At all elevations, fuels are **critically dry** in all size classes, both live and dead and trending drier.
- Fuels driven spread is possible when terrain is favorable even during times of limited ventilation.
- Fine Fuels: 6%-exposed and 8%-shaded; 1000-hr 7%; ERC-G 76 (92<sup>th</sup> percentile)

### GENERAL:

### **OUTPUTS - FIRE BEHAVIOR**

NW to SW air flow over the fire area will allow established fire to pick up in activity starting by mid-afternoon and continue until sundown. Single tree and group torching could occur on all slopes and aspects and spotting may occur in areas with green fuels to the east of active fire. Head fire conditions can develop once clearing occurs and peak upslope winds develop in drainages with unburned fuels to the north and east.

Fuel Model	ROS	(ch/hr)	Flame Le	ength (ft)	PIG	Spot Dist
	Head	Head Backing Head		Backing		
Timber-Shrub	9-13	.5	8-12	1	70-90%	0.25 mi
Shrub	34-45	3	11-17	3	70-90%	
Grass	60-95	3.5	5-6	1.8	70-90%	

Fire behavior predictions are for surface fire during the hottest and driest period of the day.

### SPECIFIC:

**BRANCH 1** – Fire is expected to burn readily along all active flame fronts. Clear air should occur by mid afternoon allowing for peak rates of spread in backing and flanking fire in **DIV E** as the fire burns back toward the Trinity River in the New River drainage and in **DIV A** in areas with previously active fire.

**BRANCH 10 & DIV G –** Ridge level winds should clear out smoke cap in upper portions of **DIV G and M** by late afternoon. Updrainage wind and slope alignment under clear skies will support active fire spread and maximum rates of spread and flame lengths from 1600-2100. **DIV G and M**, torching and spotting is likely if fire activity picks up before 1700. **DIV U** should clear out by midafternoon, moderate to high fire behavior could pick up by late afternoon between Manzanita Ridge and Hobo Creek Rd if strong W winds persist.

**BRANCH 40 – DIV Z** should see the earliest clearing around 1200 and fire behavior will be moderate, supported by low RH and dry fuel condition, fire behavior should primarily be a backing and flanking fire.

**Night Operations –** Fire will remain active past sunset in all Branches. Delayed overnight recovery will set in by 2400 but good recovery should develop overnight.

**AIR OPERATIONS:** Sunrise 0637 Sunset 2003. Clearing in Branch1 and 40 by 1300. Unlikely to get enough clearing in Branch 10 for air operations.

**SAFETY:** Strongly consider posting lookouts or monitoring fire activity to the WEST and SOUTH of operations, especially in areas that may not have been primary concerns up to now ...**DIV U**.

### Division/Group Assignment List (ICS 204 WF)

1. Incident Name:		Control		assine		3.	//Dasic					
MONUMENT NORTH						Bran	ch:		Division/Grou	p		
2. Operational Period:	24 HR											
Date/Time From:		Date/Time	То:				1		Α			
	VED	08/26/2021	26/2021 0700 THU									
4.			Oper	rations I	Personn	el						
BRANCH DIRECT		I PETERSEN (8 PP (T) (9/5)	/30)	FIELD OPERATIO					IS JON GLOVER (8/30)			
DIVISION/GROUP SUPERVIS		()()	,						KAREN SCHOLL	(8/30)		
	GHORST (T)							RANDY FOLAND	. ,			
5. Resources Assigned this Period												
Strike Team / Tasl Resource Desig		LWD	,		Leader		Number Persons	Dro	p Off PT./Time	Pick Up PT./Time		
C-43 HC2 FAIRBANKS 1		08/29			RICHAR	DS	20		•	WILLOW CREEK/1900		
			-		-	-	-					
E-318 ENG6 STARKCORP		08/20	6 STF	TZEN S	TAKER		3	WILLC	OW CREEK/0700	WILLOW CREEK/1900		
E-177 ENG6 J3 CONTRACTI	NG	09/0			PAVLIC		3			WILLOW CREEK/1900		
E-470 ENG7 SRF PT 32		08/28					1			WILLOW CREEK/1900		
S-19 MISC PUMPZILLA 1 (DS)				JASON NIEHAUS			2			WILLOW CREEK/1900		
	<i>)</i>	08/20		ABEL PINI			2					
0.522.0055		09/03										
0-532 SOFR				HN TOO			1			WILLOW CREEK/1900		
0-418.65 SOF2		08/2		VID CAF			1			WILLOW CREEK/1900		
O-418.110 SOF2		08/30		CRAIG COWIE			1			WEAVERVILLE/1900		
O-538 MED TEAM 2		09/01		HALTER/PURINTON			2			WILLOW CREEK/1900		
E-232 AMBU AMBULANCE 4	· ,	09/04	4 ME	LANEY	ROWSE	Y		WILLC	DW CREEK/0700	WILLOW CREEK/1900		
6. Control Operations/Work A	ssignments:											
TASK: Ensure fire remai PURPOSE: Protect Valu				0						Jountain Poad		
END STATE: Site values				ancn, r	neunc	n Nuau	, Ceuai Fi	iat, an				
7. Special Instructions:												
Resources with (DS												
<ul> <li>Store equipment at</li> <li>GPS all pump locati</li> </ul>				nt to pr	event t	heft.						
Backhaul all trash to												
8.		Divis	sion/Gro	up Com	municat	ion Sum	nmary					
Function	Channel	RX Freque	ency N/W		RX Tone	/NAC	TX Frequer	ncy N/V	V TX Tone/NAC	C Mode		
COMMAND	5	173.65	00 N		107.	2	164.812	25 N	107.2			
TACTICAL	6	168.05	00 N		107.	2	168.050	00 N	107.2			
AIR TO GROUND	13	171.03					171.037					
	CALCORD - CH		6.0750 N 156.					156.7				
AIR GUARD	16	168.62			min c 0	ation C	168.625		110.9			
9. Prepared By (Resource Un	it Leader)	Ap	proved I	sy (Plan	ning Se	ction Ch	ner)	·۱	Date	Time		

PETER BUTTERI, PSC1

ICS 204 WF (1/14)

LISA SAPERSTEIN RESL(T)

1106

08/24/2021

1. Incident Name:				3.			
MONUMENT NORTH				Branch:	Division/Group		
2. Operational Period:	24 HR						
Date/Time From:		Date/Time To:		1	A		
08/25/2021 0700 WEE	21 0700 WED 08/26/2021 0700		ΉU				
4.		Operations	Personn	el	•		
BRANCH DIRECTOR	BRANDEN PET	ERSEN (8/30)		FIELD OPERATIONS	JON GLOVER (8/30)		
	DOUG CUPP (T)	(9/5)					
DIVISION/GROUP SUPERVISOR	GORDON MEYE	R (8/28)		PLANNING OPERATIONS	KAREN SCHOLL (8/30)		
	LUKE LANGHOR	RST (T)			RANDY FOLAND (T) (8/30)		
7 Created Instructions							

. Special Instructions:

• Document any area that may have hazmat or unknown chemicals.

Safety Carter and Safety Toomey - Branch 1 Safety Cowie - All Branches

#### **MEDICAL RESPONSE:**

Ambulance 3 (Day) at Big Bar Ambulance 4 (Day) at Willow Creek

On this incident CALCORD is to be used as a local medical tactical channel if needed to communicate with non-incident resources. The command channel is the primary channel for all medical emergencies. CALCORD also may be used for A/G communications with non-incident aircraft. Resources assisting in South Zone division should continue to use regularly assigned tactical channels.

8.	Division/Group Communication Summary												
Function	Channel	RX Frequency N/V	V RX Tone/NAC	TX Frequency N/V	V TX Tone/NAC	Mode							
COMMAND	5	173.6500 N	107.2	164.8125 N	107.2								
TACTICAL	6	168.0500 N	107.2	168.0500 N	107.2								
AIR TO GROUND	13	171.0375 N		171.0375 N									
TACTICAL	CALCORD - CH 15	156.0750 N	156.7	156.0750 N	156.7								
AIR GUARD	16	168.6250 N		168.6250 N	110.9								
9. Prepared By (Resource U	nit Leader)	Approved	By (Planning Section C	hief)	Date	Time							
LISA SAPERSTEIN RESL(T	)	PETER	BUTTERI, PSC1	(	08/24/2021	1106							
		Controlled Un	alassified Informatio	n//Bacia		<b>B</b> <sub>2</sub> 0 ( 0							

ICS 204 WF (1/14)

Controlled Unclassified Information//Basic

1. Incident Name:							3.						
MONUMENT NORTH							Bran	nch:		Division/Grou	р		
2. Operational Period:	24	4 HR											
Date/Time From: 08/25/2021 0700	WED		Date/T 08/26/20	ime To: 021 070		HU		1		E			
4.		<b>I</b>			Operations	Personn	el						
BRANCH DIRECT	OR BR	RANDEN PE	TERSEN					LD OPERA	TIONS	JON GLOVER (8/3	80)		
		UG CUPP (											
DIVISION/GROUP SUPERVIS		IAN TAI (8/3 ARRY WEDI							TIONS	TIONS KAREN SCHOLL (8/30) RANDY FOLAND (T) (8/30)			
5. Resources Assigned this Period													
Strike Team / Task Force / Resource Designator				WD		Leader		Number Persons		op Off PT./Time	Ρ	ick Up PT./Time	
O-410 HEQB			0	8/26	ANDREW	SNYDEF	ł	1	WILLO	OW CREEK/0700	WILL	OW CREEK/1900	
O-637 TFLD			0	9/02	OMAR FLC	RES		1	WILLO	OW CREEK/0700	WILL	OW CREEK/1900	
O-646 TFLD			0	9/03	BRENDAN	FINNEC	BAN	1	WILLO	OW CREEK/0700	WILL	OW CREEK/1900	
O-668 REDDING SMJ SQUAD	C		0	9/02	ADAM STE	VENS		5	DP 21	3/0700	DP 2	13/1900	
O-711 FOBS			0	9/06	EMORY M	AXWELL		1	WILLO	OW CREEK/0700	WILL	OW CREEK/1900	
C-91 HC2I GRAYBACK			0	9/03	CHRIS UN	ACK		20	WILLO	OW CREEK/0700	WILL	OW CREEK/1900	
E-533 FEL2 HOWARD MART	0	9/05				2	WILLO	OW CREEK/0700	WILL	OW CREEK/1900			
O-654 FMOD QUINNS			0	9/07				2	WILLO	OW CREEK/0700	WILL	OW CREEK/1900	
O-655 FMOD TREE GUYS			0	9/06	RICHARD	BROWN		2	WILLO	OW CREEK/0700	WILL	OW CREEK/1900	
O-154 FMOD RIDGELINE			0	9/05	GABRIEL S	OTELA		2	WILLO	OW CREEK/0700	WILL	OW CREEK/1900	
E-42 ES3 S/T LFD 1880C			0	9/08	GREG AVE	RY		22					
E-467 ENG3 SRF 332			0	8/28	GEOFFREY PHELAN			7	WILLO	OW CREEK/0700	WILL	OW CREEK/1900	
E-468 ENG3 SRF 333			0	8/28	NORMAN	GOODWI	N	6	WILLO	OW CREEK/0700	WILL	OW CREEK/1900	
E-643 ENG3 SHF 334			0	9/02	JOSHUA W	/RIGHT		7	WILLO	OW CREEK/0700	WILL	OW CREEK/1900	
E-71 WTS1 NORTHSTATE 3	21		0	8/22	DANIEL BF	ROSS		1	WILLO	OW CREEK/0700	WILLOW CREEK/1900		
E-230 WTS2 CONCHO 230			0	8/25	ALAN W S	CHULTZ		2	WILLO	OW CREEK/0700	WILLOW CREEK/1900		
E-469 WTT2 SRF 235			0	8/28	KEITH STA	LKER		2	WILLO	OW CREEK/0700	WILL	OW CREEK/1900	
E-19 DOZ2 LPF 3			0	8/28	SEAN KEN	NEY		4	WILLO	OW CREEK/0700	WILL	OW CREEK/1900	
E-20 DOZ2 LPF 4			0	8/26	SEAN KEL	LEY		2	WILLOW CREEK/0700			OW CREEK/1900	
8.					10	• • •	· 0		_				
	01	annel			/Group Com	RX Tone		-	N1/1	N TX Tone/NAC		Mada	
Function	Ch	5		quency		107.		TX Freque 164.812		107.2	, 	Mode	
TACTICAL		9		.7750 N		107.		166.775		107.2	+		
AIR TO GROUND 13				.0375 N				171.037			+		
TACTICAL	156	.0750 N	1	156.	7	156.075	156.7						
AIR GUARD		16	168	.6250 N	1			168.62	50 N	110.9			
9. Prepared By (Resource Un	it Leade	er)		Appro	oved By (Planning Section			hief)		Date	Γī	ïme	
GINA TREESH, RESL				PET	ER BUTTERI, PSC1				08/24/2021 1106		06		
CS 204 WF (1/14) Controlled Unclassified Information//Basic Page 1 of 3													

**Controlled Unclassified Information//Basic** FINAL

1. Incident Name:				Unclassi		3.					
MONUMENT NORTH						Brar	nch:		Division/Group		
2. Operational Period:	24 HR										
Date/Time From: 08/25/2021 0700	WED	(	Date/Time To: 08/26/2021 070		тни		1		Е		
4.	I			Operation	s Personn	el					
BRANCH DIRECT	OR BRAND	EN PET		-	FIELD OPERATION				JON GLOVER (8/3	30)	
	DOUG C	•	, ( )							(0.00)	
DIVISION/GROUP SUPERVIS	0) LE (T) (8/30)					TONS KAREN SCHOLL (8/30) RANDY FOLAND (T) (8/30)					
5.				urces Assi	qned this	Period		l		. , .	,
Strike Team / Tas			1		-		Number		0 // DT /T		
Resource Desig	-		LWD		Leader		Persons		Off PT./Time		ck Up PT./Time OW CREEK/1900
			08/29	JASON B			2				
E-483 DOZ2 J W MORRISON			08/30	CHRIS D			1				OW CREEK/1900
E-476 DOZ3 J W MORRISON			08/30	EVAN DI	LS		1	WILLO	W CREEK/0700	WILL	OW CREEK/1900
E-169 DOZ3 JOE AND ROCK	۲Y		09/03	TOM VAN	IECK		2	WILLO	W CREEK/0700	WILL	OW CREEK/1900
E-15 MAST DAVIS			08/30	CHASE N	IUGENT		2	WILLO	W CREEK/0700	WILL	OW CREEK/1900
E-430 MAST BLACK RANGE		PAUL PE	TERSON		2	WILLO	W CREEK/0700	WILL	OW CREEK/1900		
O-102 REAF			08/25	TRISTAN	JAMIESC	N	1	WILLO	W CREEK/0700	WILL	OW CREEK/1900
O-344 ARCH			08/30	JASON N	EZ		1	WILLO	W CREEK/0700	WILL	OW CREEK/1900
O-623 REAF			09/04	JERRY B	EDNARCZ	YK	1	WILLO	W CREEK/0700	WILL	OW CREEK/1900
O-779 READ			09/07	BILLY AU	BREY		1	WILLO	W CREEK/0700	WILL	OW CREEK/1900
O-193 ARCH			09/04	BRET G	JISTO		1	WILLO	W CREEK/0700	WILL	OW CREEK/1900
O-427 EMTF EMT1			08/27	7 JONATHAN OBERG			1 WILLOW		W CREEK/0700 WIL		OW CREEK/1900
O-687 EMTF EMT5			09/05	REBECC	A WELLM	٩N	1	WILLO	W CREEK/0700	WILLOW CREEK/1900	
O-651 EMTP MEDIC1			09/04	ADAM DA	NIELS		1	WILLO	W CREEK/0700	WILL	OW CREEK/1900
6. Control Operations/Work A	Assignments:										
TASK: Construct indirec PURPOSE: Fire remains END STATE: Fire is corr 7. Special Instructions:	s within ide	ntified	control lines	s and val	ues to th	e west	and north				
8.			Division	/Group Co	mmunica	ion Sur	nmary				
Function	Channel		RX Frequency		RX Tone		- TX Frequer	ncy N/W	TX Tone/NAC	;	Mode
COMMAND	5		173.6500 N	۷	107.	2	164.812	25 N	107.2		
TACTICAL	9		166.7750 N	1	107.	2	166.775	50 N	107.2	+	
AIR TO GROUND	13		171.0375 N	1			171.037	′5 N		+	
TACTICAL	CALCORD - C	CH 15	156.0750 N	1	156.	7	156.075	50 N	156.7		
AIR GUARD	16		168.6250 N	1			168.625	50 N	110.9		
9. Prepared By (Resource Un	9. Prepared By (Resource Unit Leader) Appr					ved By (Planning Section Chie			Date	ŢŤ	ïme
GINA TREESH, RESL			PET	ER BUTTE				0	08/24/2021 1		06

ICS 204 WF (1/14)

**Controlled Unclassified Information//Basic** FINAL

. Incident Name:			3.			
MONUMENT NORTH			Brar	nch:	Division/Group	
. Operational Period:	24 HR					
Date/Time From:		Date/Time To:		1	E	
08/25/2021 0700	WED	08/26/2021 0700	THU			
		Operati	ions Personnel	·		
BRANCH DIREC	TOR BRANDEN F	. ,	FIE	LD OPERATIONS J	ON GLOVER (8/30)	
VISION/GROUP SUPERVI		3/30) DDLE (T) (8/30)	PLANNI		KAREN SCHOLL (8/3 RANDY FOLAND (T)	
Special Instructions:	I		I	I		
IEDICAL RESPONSE Imbulance 3 (Day) at E Imbulance 4 (Day) at V On this incident CALCC esources. The comman ommunications with no ssigned tactical chann	ig Bar Villow Creek PRD is to be use nd channel is th on-incident airci	e primary channel fo	or all medical eme	rgencies. CALCC	RD also may be	used for A/G
		Division/Group	Communication Sur	nmary		
Function	Channel	RX Frequency N/W	RX Tone/NAC	TX Frequency N/W	TX Tone/NAC	Mode

Approved By (Planning Section Chief)

107.2

156.7

166.7750 N

171.0375 N

156.0750 N

168.6250 N

107.2

156.7

110.9

Date

166.7750 N

171.0375 N

156.0750 N

168.6250 N

TACTICAL

TACTICAL AIR GUARD

AIR TO GROUND

GINA TREESH, RESL

ICS 204 WF (1/14)

9. Prepared By (Resource Unit Leader)

9

13

CALCORD - CH 15

16

Time

1106

### Division/Group Assignment List (ICS 204 WF)

1. Incident Name:	Incident Name: 3.										
MONUMENT NORTH				Brai	nch:		Division/Grou	o			
2. Operational Period:	24 HR			-							
Date/Time From:		Date/Time To:			1		G				
08/25/2021 0700	WED	08/26/2021 0700	THU								
4.		0	perations Perso	nnel							
BRANCH DIREC	TOR BRANDEN P	( )		FIE	ELD OPERAT		JON GLOVER (8/	30)			
DIVISION/GROUP SUPERVI								(8/20)			
DIVISION/GROUP SUPERVI	ISOR UNSTAFFED			FLANN	ING OPERAT		KAREN SCHOLL RANDY FOLAND (	. ,			
5.	1	Resour	ces Assigned thi	s Period		<u> </u>					
Strike Team / Ta			-		Number	_					
Resource Des	signator	LWD	Leade	r	Persons	Drop	Off PT./Time	Pick Up F	۲./Time		
UNSTAFFED											
6. Control Operations/Work	-										
TASK: Identify control I	ines sufficient er	nough to corral t	the fire toward	s the Tri	nity Wilder	ness.					
PURPOSE: Fire remain	ns within identifie	ed control lines	and values to	he west	and north	are pro	otected.				
END STATE: Fire is co	vralled into the T	ripity Wildorpos	s and adjacer	t sito va	luce romai	a prote	acted				
7. Special Instructions:			s and adjacer		iues terriai	1 prote					
UNSTAFFED											
Safety Carter and Safe	• •	nch 1									
Safety Cowie - All Bran	nches										
MEDICAL RESPONSE Ambulance 3 (Day) at 8 Ambulance 4 (Day) at 9	Big Bar										
On this incident CALCO resources. The comma communications with n assigned tactical chann	nd channel is th on-incident aircr	e primary chanr	nel for all medi	cal eme	rgencies. C	ALCO	RD also may	be used fo	or A/G		
8.		Division/0	Group Communic	ation Sur	nmary						
Function	Channel	RX Frequency N		ne/NAC	TX Frequen	cv N/W	TX Tone/NAC		Node		
COMMAND	1	173.8125 N		7.2	168.475		107.2		M		
TACTICAL	8	166.7250 N		7.2	166.725		107.2				
AIR TO GROUND	13	171.0375 N			171.037		-				
TACTICAL	CALCORD - CH 1		15	6.7	156.075		156.7				
AIR GUARD	16	168.6250 N			168.625	0 N	110.9				
9. Prepared By (Resource U			ed By (Planning S	Section C			ate	Time			
LISA SAPERSTEIN, RESL (			R BUTTERI, PSC			08	8/24/2021	1106			
ICS 204 WF (1/14)											
			FINAL					ia			

E494 ENG3 ANF 322       08/28       RAUL CORONA       5       WILLOW CREEK/0700       WILLOW CREEK/0700         E-155 WTS2 SANTAQUIN FIRE 141 (DS)       08/23       NICHOLIS M CUMMINGS       2       WILLOW CREEK/0700       WILLOW CREEK/0700         O-408 TFLD       08/26       MATTHEW KLINDT       1       WILLOW CREEK/0700       WILLOW CREEK/0700         C-44 HC2 CHEVAK       08/29       RICHARD PEQUENO       20       WILLOW CREEK/0700       WILLOW CREEK/1700         E-675 ENG3 LONE PEAK       08/25       BRUCE MILLERBIS       3       WILLOW CREEK/0700       WILLOW CREEK/1700         E-676 ENG3 LONE PEAK       09/05       JON ARNDT       6       WILLOW CREEK/0700       WILLOW CREEK/1700         E-620 ENG4 ASHLEY NAT'L FOREST       09/05       JON ARNDT       6       WILLOW CREEK/0700       WILLOW CREEK/1700         E-640 ENG4 MONTROSE HELL FIGHTERS       09/05       DIEGO ALVAREZ       3       WILLOW CREEK/0700       WILLOW CREEK/1700         E-640 ENG5 MONTROSE HELL FIGHTERS       09/05       DIEGO ALVAREZ       3       WILLOW CREEK/0700       WILLOW CREEK/1700         E-640 ENG5 RIL LAKES MONUMENT       09/05       MICHAR KEOUGH       3       WILLOW CREEK/1700       WILLOW CREEK/1700         E-640 ENG5 RIL LAKES MONUMENT       09/02       CULLEN KIRK <t< th=""><th>1. Incident Name:</th><th colspan="9">1. Incident Name:</th><th colspan="4">3.</th></t<>	1. Incident Name:	1. Incident Name:									3.			
Data         Data         Data         Data         RIVER GROUP           08/25/2021 0700         WED         08/25/2021 0700         THU         R         REVER GROUP           4.         08/25/2021 0700         THU         PELD OPERATIONS         JOIN GLOVER (8/30)         Division/GROUP SUPERVISOR         Mike SMIT (8/26)         PELD OPERATIONS         JOIN GLOVER (8/30)           5         TONISION/GROUP SUPERVISOR         Mike SMIT (8/26)         PLANNING OPERATIONS         Drop OI PT /Time         Pick Up PT /Time           6         Series Task Force / Resource Designator         LWD         Leader         Number         Drop OI PT /Time         Pick Up PT /Time           6-44 ENG3 SAF 322         08/27         JUAA ANDRADE         5         WILDW CREEK/0700         WILDW CREEK/0700         WILDW CREEK/0700         WILDW CREEK/0700           6-44 ENG3 ANF 322         08/28         RAUL CORONA         5         WILDW CREEK/0700         WILDW CREEK/0700         WILDW CREEK/0700         WILDW CREEK/0700           6-44 ENG3 ANF 322         08/28         RAUL CORONA         7         WILDW CREEK/0700         WILDW CREEK/0700         WILDW CREEK/0700           6-44 HC2 CHEVAK         08/29         RICHARD PEQUENO         20         WILDW CREEK/0700         WILDW CREEK/0700         WILDW CREEK/0700	MONUMENT NORTH							Brar	nch:			Division/Grou	р	
Date/Time From: 08/26/2021 0700         Date/Time To: 08/26/2021 0700         THU         WEST           4         Object/2021 0700         THU         Second 2000	2. Operational Period:	24 HR											סי	
08:28:0221 0700         VED         08:25:221 0700         THU         Descriptions           4.         Comparisons Personnet           9.         FIELD OPERATIONS         JONG GLOVER (8/30) RANDY FOLAND (7) (8/30) RANDY FOLAND (7) (8/30)           9.         PLANING OPERATIONS         Martine School (7) (8/30) RANDY FOLAND (7) (8/30)           5.         Resource Sasigned this Period         Multice CREEK(700)         PLANING OPERATIONS         Norther School (7) (8/30) RANDY FOLAND (7) (8/30)           5.         Resource Sasigned this Period         Number Period         Drop Off PT./Time         Pick Up PT./Time           6.490 ENGS SOF 323         OB27         OB27         Number 5         WILDW CREEK/700         WILDW CREEK/700           6.494 ENGS JANTAQUIN FIRE 141 (DS)         OB22         NUCCONA         S      7         OP201 PT./Time         Pick Up PT./Time           6.494 ENGS JANTAQUIN FIRE 141 (DS)         OB22         NUCCORNA         C           6.494 ENGS JANTAQUIN FIRE 141 (DS)         OB23         NUCCORNA         C         NUCCORNA           <	Date/Time From:			Date/Tim	ne To:				1			_	יחכ	UUF
BRANCH DIRECTOR         BRANDEN PETERSEN (8:30) DOUG CUPP (8:5) (T)         FIELD OPERATIONS         JON GLOVER (8:30) RANDY FOLAND (T) (8:30)           DIVISION/GROUP SUPERVISOR         MIKE'S MITH (8:26)         PLANING OPERATIONS         KREIN SCHOLL (8:30) RANDY FOLAND (T) (8:30)           S.         Resource Designator         LWD         Leader         Mimber Persons         Dro Oft PT /Time         Pick Up PT /Time           S.         Resource Designator         UWD         Leader         Mimber Persons         Dro Oft PT /Time         Pick Up PT /Time           E440 ENG3 ANF 322         0.022         RAUL CORONA         5         WILLOW CREEK/0700         WILLOW CREEK/0700         WILLOW CREEK/0700         WILLOW CREEK/1900           E440 ENG3 ANF 322         0.023         NICHOLIS M CUMMINGS         2         WILLOW CREEK/0700         WILLOW CREEK/1900           E440 ENG3 ANF 322         0.023         MICHOLIS M CUMMINGS         2         WILLOW CREEK/1900         WILLOW CREEK/1900           C44 HC2 CHVAK         0.022         RICHARD PEGUENO         20         WILLOW CREEK/1900         WILLOW CREEK/1900           E476 ENG3 LONE PEAK         0.9055         JON ANDT         6         WILLOW CREEK/1900         WILLOW CREEK/1900           E476 ENG3 GUN PEAK         0.9050         DIEGO ALVAREZ         3         WILLOW		WED		08/26/202	1 0700	) TI	HU							
DOUG CUPP (96) (1)         PLANING OPERATION         KAREN SCHOLL (8:30) RANDY FOLAND (1) (8:30)           S         PLANING OPERATION         KAREN SCHOLL (8:30) RANDY FOLAND (1) (8:30)           S         Resource Designation Resource Designation         LWD         Leader         Number State         Drop Off PT./Time         Pick Up PT./Time           E-409 ENG3 SDF 23         0.827         JUAN ANDRADE         5         WILLOW CREEK/0700						Operations I	Personn							
DIVISION/GROUP SUPERVISOR       MIKE SMITH (820)       PLANNING OPERATIONS       RARDY FOLAUM (7) (A30)         5.       Resource Assignation       LWD       Leader       Persons       Drop Off PT /Time       Pick Up PT /Time         6.409 ENG3 SOF 233       08271       JUAN ANDRADE       S       WILLOW CREEK/0700	BRANCH DIRECT			•	8/30)			FIE	LD OPI	ERAT	IONS	JON GLOVER (8/	30)	
S.         Resources Assigned this Period           Strike Team / Task Fore / Resource Designator         LWD         Leader         Persons         Drop Off PT /Time         Pick Up PT /Time           E-409 ENG3 SQF 323         08227         JUAN ANDRADE         5         WILLOW CREEK/1900           E-404 ENG3 ANF 322         08228         RAUL CORONA         5         WILLOW CREEK/1900           E-158 WTS2 SANTAGUIN FIRE 141 (DS)         08223         NICHOLIS M CUMMINGS         2         WILLOW CREEK/1900           C-404 ENG3 ANF 322         08268         MATTHEW KLINDT         1         WILLOW CREEK/1900           C-404 ENG3 ANF 322         08262         RICHARD PEQUENO         20         WILLOW CREEK/1900           C-44 HC2 CHEVAK         08269         RICHARD PEQUENO         20         WILLOW CREEK/1900           E-397 ENG2 HBV 4123         08252         BRUCE MILLERBIS         3         WILLOW CREEK/1900           E-476 ENG3 LONE PEAK         09305         DIGO ALVAREZ         3         WILLOW CREEK/1900           E-476 ENG5 MONTROSE HELL FIGHTERS         09404         BRODIE WILSON         7         WILLOW CREEK/1900           E-476 ENG5 MIL 6647         08/28         TEMO BALTAZAR         4         WILLOW CREEK/1900           E-415 ENG5 BLI 6647         08/2	DIVISION/GROUP SUPERVIS							PLANNI	NG OPI	ERAT	IONS	KAREN SCHOLL	(8/30	0)
Strike Team / Task Force / Resource Designator         LWD         Leader         Partsons         Drop OII PT/Time         Pick Up PT/Time           E-408 ENG3 SOF 323         0827         JUAN ANDADE         5         WILLOW CREEK/700												RANDY FOLAND	(T) (8	8/30)
Resource Designator     LWD     Leader     Person     DF0 (PT / Trume     DF1 (PT / Trume     DF				F	Resou	rces Assign	ed this	Period						
E494 ENG3 ANF 322       08/28       RAUL CORONA       5       WILLOW CREEK/0700       WILLOW CREEK/0700         E-155 WTS2 SANTAQUIN FIRE 141 (DS)       08/23       NICHOLIS M CUMMINGS       2       WILLOW CREEK/0700       WILLOW CREEK/0700         O-408 TFLD       08/26       MATTHEW KLINDT       1       WILLOW CREEK/0700       WILLOW CREEK/0700         C-44 HC2 CHEVAK       08/29       RICHARD PEQUENO       20       WILLOW CREEK/0700       WILLOW CREEK/1700         E-675 ENG3 LONE PEAK       08/25       BRUCE MILLERBIS       3       WILLOW CREEK/0700       WILLOW CREEK/1700         E-676 ENG3 LONE PEAK       09/05       JON ARNDT       6       WILLOW CREEK/0700       WILLOW CREEK/1700         E-620 ENG4 ASHLEY NAT'L FOREST       09/05       JON ARNDT       6       WILLOW CREEK/0700       WILLOW CREEK/1700         E-640 ENG4 MONTROSE HELL FIGHTERS       09/05       DIEGO ALVAREZ       3       WILLOW CREEK/0700       WILLOW CREEK/1700         E-640 ENG5 MONTROSE HELL FIGHTERS       09/05       DIEGO ALVAREZ       3       WILLOW CREEK/0700       WILLOW CREEK/1700         E-640 ENG5 RIL LAKES MONUMENT       09/05       MICHAR KEOUGH       3       WILLOW CREEK/1700       WILLOW CREEK/1700         E-640 ENG5 RIL LAKES MONUMENT       09/02       CULLEN KIRK <t< td=""><td colspan="7"></td><td colspan="4"></td><td>Pick Up PT./Time</td></t<>												Pick Up PT./Time		
E-155         WTS2         SANTAQUIN FIRE 141 (DS)         08/23         NICHOLIS M CUMMINGS         2         WILLOW CREEK/0700         WILLOW CREEK/1900           0-408         TFLD         08/26         MATTHEW KLINDT         1         WILLOW CREEK/0700         WILLOW CREEK/1900           C-44         HC2         CHEVAK         08/29         RICHARD PEQUENO         20         WILLOW CREEK/1900         WILLOW CREEK/1900           C-44         HC2         CHEVAK         08/29         RICHARD PEQUENO         20         WILLOW CREEK/1900         WILLOW CREEK/1900           C-44         HC3         UNED VCREEK/1900         20         WILLOW CREEK/1900         WILLOW CREEK/1900           E-676         ENG3         LONE PEAK         09/05         JOEA ANNDT         6         WILLOW CREEK/1900           E-620         ENG4         ASHLEY NATL FOREST         09/05         DIEGO ALVAREZ         3         WILLOW CREEK/1900           E-174         ENGS MONTROSE HELL FIGHTERS         09/05         DIEGO ALVAREZ         3         WILLOW CREEK/1900           E-155         ENG6 BLM 6647         08/23         TEMO BALTAZAR         4         WILLOW CREEK/1900           E-364         MCT1 LAKES MONUMENT         08/05         MIKE KEOUGH         3 <td< td=""><td colspan="6">E-409 ENG3 SQF 323 08/27 JUAN ANDRAI</td><td>RADE</td><td></td><td></td><td>5</td><td>WILLO</td><td>OW CREEK/0700</td><td>WIL</td><td>LOW CREEK/1900</td></td<>	E-409 ENG3 SQF 323 08/27 JUAN ANDRAI						RADE			5	WILLO	OW CREEK/0700	WIL	LOW CREEK/1900
Image: Control of the second secon	E-494 ENG3 ANF 322			08/	28	RAUL COR	ONA			5	WILLO	OW CREEK/0700	WIL	LOW CREEK/1900
C-44         HC2         CHEVAK         08/29         RICHARD PEQUENO         20         WILLOW CREEK/1900           E-397         ENG2         HBV 4123         08/25         BRUCE MILLERBIS         3         WILLOW CREEK/1900           E-676         ENG3         LOW PEAK         09/05         JON ARNDT         6         WILLOW CREEK/1900           E-620         ENG4         ASHLEY NATL FOREST         09/04         BRODE WILSON         7         WILLOW CREEK/1900           E-174         ENG5         MONTROSE HELL FIGHTERS         09/05         DIEGO ALVAREZ         3         WILLOW CREEK/1900           E-515         ENG6 BLM 6647         06/28         TEMO BALTAZAR         4         WILLOW CREEK/1900           E-536         MG6 TRI LAKES MONUMENT         09/05         MIKE KEOUGH         3         WILLOW CREEK/1900           E-536         MG7         08/21         TODD WRIGHT         1         WILLOW CREEK/1900           E-334         WT12 HAWKINS BAR 384         08/21         TODD WRIGHT         1         WILLOW CREEK/1900           E-156         WTS2 MOAPA VALLEY 72         08/23         TIM DE BERADINIS         2         WILLOW CREEK/1900           E-156         WTS2 MOAPA VALLEY 72         08/23         TIM DE BERADI	E-155 WTS2 SANTAQUIN FI	RE 141 (DS)		08/	23	NICHOLIS I		IINGS	:	2	WILLO	OW CREEK/0700	WIL	LOW CREEK/1900
C-44         HC2         CHEVAK         08/29         RICHARD PEQUENO         20         WILLOW CREEK/1900           E-397         ENG2         HBV 4123         08/25         BRUCE MILLERBIS         3         WILLOW CREEK/1900           E-676         ENG3         LOW PEAK         09/05         JON ARNDT         6         WILLOW CREEK/1900           E-620         ENG4         ASHLEY NATL FOREST         09/04         BRODE WILSON         7         WILLOW CREEK/1900           E-174         ENG5         MONTROSE HELL FIGHTERS         09/05         DIEGO ALVAREZ         3         WILLOW CREEK/1900           E-515         ENG6 BLM 6647         06/28         TEMO BALTAZAR         4         WILLOW CREEK/1900           E-536         MG6 TRI LAKES MONUMENT         09/05         MIKE KEOUGH         3         WILLOW CREEK/1900           E-536         MG7         08/21         TODD WRIGHT         1         WILLOW CREEK/1900           E-334         WT12 HAWKINS BAR 384         08/21         TODD WRIGHT         1         WILLOW CREEK/1900           E-156         WTS2 MOAPA VALLEY 72         08/23         TIM DE BERADINIS         2         WILLOW CREEK/1900           E-156         WTS2 MOAPA VALLEY 72         08/23         TIM DE BERADI														
E-397 <eng2< td="">         HBV 4123         08/25         BRUCE MILLERBIS         3         WILLOW CREEK/0700         WILLOW CREEK/0700           E-676<eng3< td="">         LON PEAK         09/05         JON ARNDT         6         WILLOW CREEK/0700         WILLOW CREEK/0700           E-620<eng4< td="">         ASHLEY NAT'L FOREST         09/04         BRODIE WILSON         7         WILLOW CREEK/0700         WILLOW CREEK/1700         WILLOW CREEK/0700         WILLOW CREEK/0700         WILLOW CREEK/1700         WILLOW CREEK/1700<!--</td--><td>O-408 TFLD</td><td></td><td></td><td>08/</td><td>26</td><td>MATTHEW</td><td>KLIND</td><td>-</td><td>1</td><td>1</td><td>WILLO</td><td>OW CREEK/0700</td><td>WIL</td><td>LOW CREEK/1900</td></eng4<></eng3<></eng2<>	O-408 TFLD			08/	26	MATTHEW	KLIND	-	1	1	WILLO	OW CREEK/0700	WIL	LOW CREEK/1900
E-676         ENG3         LONE PEAK         09/05         JON ARNDT         6         WILLOW CREEK/0700         WILLOW CREEK/0700           E-620         ENG4         ASHLEY NATL FOREST         09/04         BRODIE WILSON         7         WILLOW CREEK/0700         WILLOW CREEK/1900           E-174         ENG5         MONTROSE HELL FIGHTERS         09/05         DIEGO ALVAREZ         3         WILLOW CREEK/0700         WILLOW CREEK/1900           E-515         ENG6         BLM 6647         08/28         TEMO BALTAZAR         4         WILLOW CREEK/0700         WILLOW CREEK/1900           E-600         ENG6         TRI LAKES MONUMENT         09/05         MIKE KEOUGH         3         WILLOW CREEK/0700         WILLOW CREEK/1900           E-364         MTT2         HAWKINS BAR 384         08/21         TODD WRIGHT         1         WILLOW CREEK/1900         WILLOW CREEK/1900           E-364         MTT2         HAWKINS BAR 384         08/21         TODD WRIGHT         1         WILLOW CREEK/0700         WILLOW CREEK/1900           E-364         MTS2         MOAPA VALLEY 72         08/23         TIM DE BERARDINIS         2         WILLOW CREEK/1900           E-156         WTS2         MOAPA VALLEY 72         08/23         TIM DE BERARDINIS         2	C-44 HC2 CHEVAK			08/	29	RICHARD F	PEQUEN	0	2	20	WILLO	OW CREEK/0700	WIL	LOW CREEK/1900
E-620       ENG4       ASHLEY NATL FOREST       09/04       BRODIE WILSON       7       WILLOW CREEK/0700       WILLOW CREEK/0700         E-174       ENG5       MONTROSE HELL FIGHTERS       09/05       DIEGO ALVAREZ       3       WILLOW CREEK/0700       WILLOW CREEK/1900         E-515       ENG6       BLM 6647       08/28       TEMO BALTAZAR       4       WILLOW CREEK/0700       WILLOW CREEK/1900         E-600       E-606       TRI LAKES MONUMENT       09/05       MIKE KEOUGH       3       WILLOW CREEK/0700       WILLOW CREEK/1900         E-608       WTT2 HAWKINS BAR 384       08/21       TODD WRIGHT       1       WILLOW CREEK/0700       WILLOW CREEK/1900         E-584       WTT2 HAWKINS BAR 384       08/21       TODD WRIGHT       1       WILLOW CREEK/0700       WILLOW CREEK/1900         E-584       WTT2 HAWKINS BAR 384       08/21       TODD WRIGHT       1       WILLOW CREEK/0700       WILLOW CREEK/1900         E-516       WTS2 MOAPA VALLEY 72       08/23       TIM DE BERARDINIS       2       WILLOW CREEK/0700       WILLOW CREEK/1900         6. Control Operations/Work Assignments:       TASK: Patrol and secure st risk within our read of resumment       Total and secure st risk within our read of resumment       Total and secure st risk within our read of resument st resument <td< td=""><td>E-397 ENG2 HBV 4123</td><td></td><td></td><td>08/</td><td>25</td><td>BRUCE MIL</td><td colspan="4">MILLERBIS 3 WILLOW CREEK</td><td>OW CREEK /0700</td><td>WIL</td><td>LOW CREEK/1900</td></td<>	E-397 ENG2 HBV 4123			08/	25	BRUCE MIL	MILLERBIS 3 WILLOW CREEK				OW CREEK /0700	WIL	LOW CREEK/1900	
E-174         ENGS         MILLOW         CREEK/0700         WILLOW         CREEK/0700         W	E-676 ENG3 LONE PEAK			09/	05	JON ARND	т			6	WILLO	OW CREEK/0700	WIL	LOW CREEK/1900
E-515 ENG6 BLM 6647       08/28       TEMO BALTAZAR       4       WILLOW CREEK/0700       WILLOW CREEK/0700         E-600 ENG6 TRI LAKES MONUMENT       09/05       MIKE KEOUGH       3       WILLOW CREEK/0700       WILLOW CREEK/1900         E-384 WTT2 HAWKINS BAR 384       08/21       TODD WRIGHT       1       WILLOW CREEK/0700       WILLOW CREEK/1900         E-384 WTT2 HAWKINS BAR 384       08/21       TODD WRIGHT       1       WILLOW CREEK/0700       WILLOW CREEK/1900         E-384 WTT2 HAWKINS BAR 384       08/21       TODD WRIGHT       1       WILLOW CREEK/0700       WILLOW CREEK/1900         E-384 WTT2 HAWKINS BAR 384       08/21       10/02       CULLEN KIRK       1       WILLOW CREEK/1900         G-581 AEMF EMT2       09/02       CULLEN KIRK       1       WILLOW CREEK/1900       WILLOW CREEK/1900         E-156 WTS2 MOAPA VALLEY 72       08/23       TIM DE BERARDINIS       2       WILLOW CREEK/1900       WILLOW CREEK/1900         6. Control Operations/Work Assignments:       TIM DE BERARDINIS       2       WILLOW CREEK/1900       WILLOW CREEK/1900         PURPOSE: Protect values at risk within our area       TEVENT       TOME       NILLOW CREEK/1900       MILLOW CREEK/1900         6. OOMAND       Channel       RX Frequency NW       RX Tone/NAC       TX Frequenc	E-620 ENG4 ASHLEY NAT'L	FOREST		09/	04	BRODIE W	ILSON		-	7	WILLO	OW CREEK/0700	WIL	LOW CREEK/1900
E-600         E-600         E-600         E-600         E-600         E-600         E-600         E-600         MIKE KEOUGH         3         WILLOW CREEK/0700         WILLOW CREEK/1900           E-384         WTT2         HAWKINS BAR 384         08/21         TODD WRIGHT         1         WILLOW CREEK/0700         WILLOW CREEK/1900           E-384         WTT2         HAWKINS BAR 384         09/02         CULLEN KIRK         1         WILLOW CREEK/0700         WILLOW CREEK/1900           C-581         AEMF         EMT2         09/02         CULLEN KIRK         1         WILLOW CREEK/0700         WILLOW CREEK/1900           E-156         WTS2         MOAPA VALLEY 72         08/23         TIM DE BERARDINIS         2         WILLOW CREEK/0700         WILLOW CREEK/1900           6. Control Operations/Work Assignments:         TASK: Patrol and secure the Highway 299 corridor, improve structure protection plans and remove no longer needed         equipment           PURPOSE: Protect values at risk within our area of resurrent         Division/Group         TX Frequency NW         TX Tone/NAC         TX Frequency NW         TX Tone/NAC         Mode           COMMAND         2         171.5375 N         107.2         164.8625 N         107.2         107.2           AIR TO GROUND         13         171.037	E-174 ENG5 MONTROSE HE	ELL FIGHTER	S	09/	05	DIEGO ALV	AREZ			3	WILLO	OW CREEK/0700	WIL	LOW CREEK/1900
E-384         WT2         HAWKINS BAR 384         08/21         TODD WRIGHT         1         WILLOW CREEK/0700         WILLOW CREEK/1900           C-581         AEMF         MT2         09/02         CULLEN         I         WILLOW CREEK/0700         WILLOW CREEK/1900           C-581         AEMF         MT2         09/02         CULLEN         I         WILLOW CREEK/0700         WILLOW CREEK/1900           E-156         WTS2         MOAPA VALLEY 72         08/23         TIM DE BERARDINIS         2         WILLOW CREEK/0700         WILLOW CREEK/1900           6. Control Operations/Work Assignments:         TIM DE BERARDINIS         2         WILLOW CREEK/1900         WILLOW CREEK/1900           7         MOR         TX         TODD WRIGHT         1         WILLOW CREEK/1900           Function         Channel         RX Frequency NW         RX Tone/NAC         TX Frequency NW         TX Tone/NAC         Mode           COMMAND         2         171.5375 N         107.2         164.8625 N         107.2         107.2           TACTICAL         7         168.6000 N         107.2         164.8625 N         107.2         107.2           AIR GUARD         13         171.0375 N         171.0375 N         171.0375 N         1	E-515 ENG6 BLM 6647			08/	28	TEMO BAL	TAZAR			4	WILLO	OW CREEK/0700	WIL	LOW CREEK/1900
Image: Note: Section 1.0 minipage: Section	E-600 ENG6 TRI LAKES MOI	NUMENT		09/	05	5 MIKE KEOUGH			3 WIL			OW CREEK/0700	WIL	LOW CREEK/1900
Indefinition of the set of	E-384 WTT2 HAWKINS BAR	384		08/	21	TODD WRI	GHT	T 1 V			WILLO	OW CREEK/0700	WIL	LOW CREEK/1900
Indefinition of the set of														
6. Control Operations/Work Assignments:       TASK: Patrol and secure the Highway 299 corridor, improve structure protection plans and remove no longer needed equipment         PURPOSE: Protect values at risk within our area of responsibility         8.         Division/Group Communication Sumary         Function       Channel       RX Frequency N/W       RX Tone/NAC       TX Frequency N/W       TX Tone/NAC       Mode         COMMAND       2       171.5375 N       107.2       164.8625 N       107.2       107.2         TACTICAL       7       168.6000 N       107.2       168.6000 N       107.2       106.000         AIR TO GROUND       13       171.0375 N       107.2       166.0750 N       156.7       156.07         Approved By (Resource Unit Leader)       Approved By (Planning Section Chief)       Date       Time         OIXEL UTERI, PSC1       08/24/2021       1106	O-581 AEMF EMT2			09/	02	CULLEN K	IRK		-	1	WILLO	OW CREEK/0700	WIL	LOW CREEK/1900
TASK: Patrol and secure the Highway 299 corritor, improve structure protection plans and reverse no longer needed equipmentPURPOSE: Protect values at risk within our area of responsibility8.TX Tone/NACTX Frequency NWRX Tone/NACTX Tone/NACModeCommando ChannelRX Frequency NWRX Tone/NACTX Frequency NWTX Tone/NACModeCOMMAND2171:5375 N107.2164.8625 N107.2TACTICALCALCORD - CH 15156.0750 N107.2166.070 NApproved By (Resource Unit Leader)Approved By (Planning Section Chief)DateTimeGINA TREESH, RESLPETER BUTTERI, PSC108/24/20211106	E-156 WTS2 MOAPA VALLE	Y 72		08/	23	TIM DE BEI	RARDIN	IS		2	WILLO	OW CREEK/0700	WIL	LOW CREEK/1900
equipment       PURPOSE: Protect values at risk within our area of responsibility         8.       Division/Group Communication Summary         Function       Channel       RX Frequency N/W       RX Tone/NAC       TX Frequency N/W       TX Tone/NAC       Mode         COMMAND       2       171.5375 N       107.2       164.8625 N       107.2       107.2         TACTICAL       7       168.6000 N       107.2       168.6000 N       107.2       107.2         AIR TO GROUND       13       171.0375 N       171.0375 N       171.0375 N       107.2       107.2         AIR TO GROUND       13       171.0375 N       156.7       156.0750 N       156.7       156.0750 N       156.7         AIR GUARD       16       168.6250 N       168.6250 N       110.9       110.9       110.9         9. Prepared By (Resource Unit Leader)       Approved By (Planning Section Chier)       Date       Time         GINA TREESH, RESL       PETER BUTTERI, PSC1       08/24/2021       1106	6. Control Operations/Work A	Assignments												
PURPOSE: Protect values at risk within our area of responsibility         BURPOSE: Protect values at risk within our area of responsibility         BURPOSE: Protect values at risk within our area of responsibility         BURPOSE: Protect values at risk within our area of responsibility         BURPOSE: Protect values at risk within our area of responsibility         BURSON DE DEDEEDEDEDEDEDEDEDEDEDEDEDEDEDEDEDE		e the Highv	ay 29	99 corrid	or, im	nprove stru	ucture	orotect	ion pla	ans a	and re	emove no longe	er ne	eded
Bivision/Group Communication Summary           Function         Channel         RX Frequency N/W         RX Tone/NAC         TX Frequency N/W         TX Tone/NAC         Mode           COMMAND         2         171.5375 N         107.2         164.8625 N         107.2         Mode           TACTICAL         7         168.6000 N         107.2         168.6000 N         107.2	equipment													
Function         Channel         RX Frequency N/W         RX Tone/NAC         TX Frequency N/W         TX Tone/NAC         Mode           COMMAND         2         171.5375 N         107.2         164.8625 N         107.2         107.2           TACTICAL         7         168.6000 N         107.2         168.6000 N         107.2         107.2           AIR TO GROUND         13         171.0375 N         107.2         168.6000 N         107.2         107.2           TACTICAL         CALCORD - CH 15         156.0750 N         156.7         156.0750 N         156.7         156.0750 N         156.7           AIR GUARD         16         168.6250 N         168.6250 N         110.9         110.9         110.9           9. Prepared By (Resource Unit Leader)         Approved By (Planning Section Chief)         Date         Time           GINA TREESH, RESL         PETER BUTTERI, PSC1         08/24/2021         1106		ies at risk v	vithin			•								
COMMAND         2         171.5375 N         107.2         164.8625 N         107.2           TACTICAL         7         168.6000 N         107.2         168.6000 N         107.2           AIR TO GROUND         13         171.0375 N         171.0375 N         171.0375 N         171.0375 N           TACTICAL         CALCORD - CH 15         156.0750 N         156.7         156.0750 N         156.7           AIR GUARD         16         168.6250 N         168.6250 N         168.6250 N         110.9           9. Prepared By (Resource Unit Leader)         Approved By (Planning Section Chief)         Date         Time           GINA TREESH, RESL         PETER BUTTERI, PSC1         08/24/2021         1106	8.			Div	vision/	Group Com	municat	ion Sun	nmary					
TACTICAL       7       168.000 N       107.2       168.000 N       107.2         AIR TO GROUND       13       171.0375 N       171.0375 N       171.0375 N       171.0375 N         TACTICAL       CALCORD - CH 15       156.0750 N       156.7       156.0750 N       156.7         AIR GUARD       16       168.6250 N       168.6250 N       168.6250 N       110.9         9. Prepared By (Resource Unit Leader)       Approved By (Planning Section Chef)       Date       Time         GINA TREESH, RESL       PETER BUTTERI, PSC1       08/24/2021       1106	Function         Channel         RX Frequency N/W         RX										-		2	Mode
AIR TO GROUND       13       171.0375 N       171.0375 N       171.0375 N       171.0375 N         TACTICAL       CALCORD - CH 15       156.0750 N       156.7       156.0750 N       156.7         AIR GUARD       16       168.6250 N       168.6250 N       168.6250 N       110.9         9. Prepared By (Resource Unit Leader)       Approved By (Planning Section Chief)       Date       Time         GINA TREESH, RESL       PETER BUTTERI, PSC1       08/24/2021       1106														
TACTICAL         CALCORD - CH 15         156.0750 N         156.7         156.0750 N         156.7           AIR GUARD         16         168.6250 N         168.6250 N         110.9         10.9           9. Prepared By (Resource Unit Leader)         Approved By (Planning Section Chief)         Date         Time           GINA TREESH, RESL         PETER BUTTERI, PSC1         08/24/2021         1106							107.	2				107.2		
AIR GUARD       16       168.6250 N       168.6250 N       110.9         9. Prepared By (Resource Unit Leader)       Approved By (Planning Section Chief)       Date       Time         GINA TREESH, RESL       PETER BUTTERI, PSC1       08/24/2021       110.9			211.45				450	7				450.7	_	
9. Prepared By (Resource Unit Leader)       Approved By (Planning Section Chief)       Date       Time         GINA TREESH, RESL       PETER BUTTERI, PSC1       08/24/2021       1106			JE 15				156.	ı					$\dashv$	
GINA TREESH, RESL PETER BUTTERI, PSC1 08/24/2021 1106		-					ning So	ction C		0.025				Time
				<b>`</b>			-		iller)					
								,			Page 1 of 2			

1. Incident Name:					3.							
MONUMENT NORTH					Brar	nch:	Division/Group					
2. Operational Period:	24 HR						RIVER G					
Date/Time From: 08/25/2021 0700	WED	Date/Ti 08/26/20		THU		1	WEST	KUUF				
4.			Operation	ns Personn	el							
BRANCH DIREC	TOR BRANDEN P		(8/30)		FIE	LD OPERATIONS	JON GLOVER (8/3	60)				
DIVISION/GROUP SUPERVIS		. , . ,				NG OPERATIONS	KAREN SCHOLL (	8/30)				
		(0/20)			LAIN		RANDY FOLAND (	,				
6. Control Operations/Work	Assignments:			I			•					
END STATE: Site value	END STATE: Site values remain intact											
7. Special Instructions:												
<ul> <li>Store equipment at</li> <li>GPS all pump locat</li> <li>Backhaul all trash t</li> <li>Document any area</li> <li>Safety Carter and Safet</li> <li>Safety Cowie - All Brand</li> <li>MEDICAL RESPONSE</li> <li>Ambulance 3 (Day) at B</li> <li>Ambulance 4 (Day) at V</li> <li>On this incident CALCC</li> <li>resources. The commar</li> <li>communications with no</li> </ul>	<ul> <li>Resources with (DS) after name work 24 hours, Double Shifts</li> <li>Store equipment at Drop Points. Secure all equipment to prevent theft.</li> <li>GPS all pump locations and turn in to Division.</li> <li>Backhaul all trash to appropriate disposal site.</li> <li>Document any area that may have hazmat or unknown chemicals.</li> <li>Safety Carter and Safety Toomey - Branch 1 Safety Cowie - All Branches</li> </ul> <b>MEDICAL RESPONSE:</b> Ambulance 3 (Day) at Big Bar Ambulance 4 (Day) at Willow Creek On this incident CALCORD is to be used as a local medical tactical channel if needed to communicate with non-incident resources. The command channel is the primary channel for all medical emergencies. CALCORD also may be used for A/G communications with non-incident aircraft. Resources assisting in South Zone division should continue to use regularly assigned tactical channels.											
8.		Di	ivision/Group C	ommunicat	ion Sun	nmary						
Function	Channel	1	quency N/W	RX Tone		TX Frequency N/	W TX Tone/NAC	Mode				
COMMAND	2		.5375 N	107.2		164.8625 N	107.2					
TACTICAL	7	168.	.6000 N	107.2	2	168.6000 N	107.2	1				
AIR TO GROUND	13	171.	.0375 N			171.0375 N						
TACTICAL	CALCORD - CH 1	5 156.	.0750 N	156.	7	156.0750 N	156.7					
AIR GUARD	16	168.	.6250 N			168.6250 N	110.9					
9. Prepared By (Resource Ur	nit Leader)		Approved By (P	Planning Se	ction Cl	hief)	Date	Time				
GINA TREESH, RESL			PETER BUTTI	ERI, PSC1			08/24/2021	1106				
CS 204 WF (1/14) Controlled Unclassified Information//Basic Page 2 of 2												

1. Incident Name:	1. Incident Name:										
MONUMENT NORTH						Bran	ch:		Division/Grou	р	
2. Operational Period:	24 HR										
Date/Time From: 08/25/2021 0700	WED		ime To: 021 0700	т	ни		10		м		
4.	I		Оре	erations I	Personn	el					
BRANCH DIREC		N NORTHWAY	· (8/30)			FIEI	D OPERAT	TIONS	JON GLOVER (8/	30)	
DIVISION/GROUP SUPERVIS		EED							KAREN SCHOLL	(0/20)	
DIVISION/GROUP SUPERVIS	SUR UNSTAF	FED				PLANNIN	IG OPERAI	IONS	RANDY FOLAND	` '	
5.			Resource	es Assign	ed this	Period					
Strike Team / Tas Resource Desi			LWD		Leader		Number Persons		rop Off PT./Time	Di	ck Up PT./Time
UNSTAFFED										ck op P1./Time	
6. Control Operations/Work	Assignments:										
UNSTAFFED											
7. Special Instructions:											
UNSTAFFED											
Safety Cowie - All Brand	ches										
MEDICAL RESPONSE	:										
Ambulance 3 (Day) at B	Big Bar										
Ambulance 4 (Day) at V	Villow Creek	ζ.									
On this incident CALCC											
resources. The comman communications with no											
assigned tactical chann				soloting				noui			Jularry
8.			Division/Gro								
Function	Channel		equency N/V	N	RX Tone		TX Frequer	-			Mode
COMMAND	1		3.8125 N	_	107.		168.475		107.2		М
TACTICAL	10		3.2500 N		107.	2	168.250		107.2	-+	
	13		1.0375 N		450	7	171.037		450.7		
	CALCORD - C		6.0750 N	_	156.	/	156.075		156.7	+	
AIR GUARD 9. Prepared By (Resource Ur	16 Nit Leader)	168	3.6250 N	By (Plan	ning So	ction Ch	168.625	N U	110.9 Date		ïme
					-						
LISA SAPERSTEIN, RESL (T											
ICS 204 WF (1/14)		Con	trolled Un	nciassifie	ed Infol	mation	//Basic				Page 1 of 1

1. Incident Name:		3.									
MONUMENT NORTH						Bran	ch:		Division/Grou	р	
2. Operational Period:	24 HR										
Date/Time From: 08/25/2021 0700	WED		Date/Time To: 8/26/2021 0700	р т	HU		10		U		
4.			(	Operations	Personn	el					
BRANCH DIREC	TOR CLINTON	NORT		•••••				FIONS	JON GLOVER (8/	30)	
										( . ( .	
DIVISION/GROUP SUPERVIS	JAMIE MA	`	,			PLANNI	NG OPERAT	TIONS	KAREN SCHOLL RANDY FOLAND	`	,
5.	ned this	Period									
Strike Team / Tas Resource Des	Leader	Number Persons Drop Off PT./Time Pick U				Pick Up PT./Time					
C-99 HC2 R & R CONTRAC	AGUILERA 20 WEAVERVILLE/0700 WEAVERVI					AVERVILLE/1900					
C-5 HC2I FIRESTORM 15A			09/04	BEN PAVA	N		20	WEAV	/ERVILLE/0700	WE	AVERVILLE/1900
O-418.112 TFLD			08/29	ANDRES C	ROZCO		1	WEA)	/ERVILLE/0700	W/F	AVERVILLE/1900
O-585 TFLD (T)			09/02	CODEN CO						AVERVILLE/1900	
0-262 HEQB			09/02							AVERVILL/1900	
O-262 HEQB	- FV		08/25	JEFF TURF							AVERVILL/1900
O-86 FMOD REDWOOD EM				JESSE GO							
			08/25		-		2				AVERVILLE/1900
O-656 FMOD TIMBERSMITH	H FALLERS		09/05	DANIEL W	ADER		2	WEAV	/ERVILLE/0700	WE.	AVERVILLE/1900
			00/00	DDENTWO						14/5	
O-603 TFLD	( 050 4		09/02	BRENTWO		)	1				AVERVILLE/1900
E-44 ENG3 JUNCTION CITY			08/29	JUSTIN KE		3				AVERVILLE/1900	
E-381 ENG3 JUNCTION CIT			08/29	JAMES DA			3			WEAVERVILLE/1900	
E-674 ENG3 BLACK RANGE			09/04	TIMOTHY F		N	3				AVERVILLE/1900
E-595 ENG6 BLAZE RUNNE	RS 06		09/05	JOHN VINC			3				AVERVILLE/1900
E-648 ENG6 GCT E5			09/05	JASON CA	MPBELL		3	WEA	/ERVILLE/0700	WE.	AVERVILLE/1900
E-663 ENG6 SHF - #651			09/05	SAMANTH		Z	4	WEA	/ERVILLE/0700	WE	AVERVILLE/1900
E-80 WTT1 ROCK CREEK (2	24 HR)		09/02	GARY SAB	IN		2	WEA	/ERVILLE/0700	WE.	AVERVILLE/1900
E-24 WTS2 FORTNER EXC	AVATION		08/28	DANIEL JO	NES		1	WEA\	/ERVILLE/0700	WE.	AVERVILLE/1900
8.			Division/	Group Com	municat	ion Sum	mary				
Function	Channel	T	RX Frequency		RX Tone		TX Frequer	ncy N/V	V TX Tone/NAC	<u>.                                    </u>	Mode
COMMAND	107.		168.475		107.2		Mede				
TACTICAL	107.	2	168.600	00 N	107.2						
AIR TO GROUND	13		168.6000 N 171.0375 N				171.037	75 N		$\neg$	
TACTICAL	CALCORD - CH	I 15	156.0750 N		156.	7	156.075	50 N	156.7		
AIR GUARD	16		168.6250 N				168.625	50 N	110.9		
9. Prepared By (Resource U	nit Leader)		Approv	/ed By (Plar	nning Se	ction Ch	nief)		Date	Γ	Time
GINA TREESH, RESL PETER BUTTERI, PSC1									08/24/2021	1'	106
ICS 204 WF (1/14)	ed Infor	mation	//Basic				Page 1 of 3				

1. Incident Name:				ieu officiase		3.							
MONUMENT NORTH						Bran	ch:		Division/Grou	)			
2. Operational Period:	24 HR												
Date/Time From: 08/25/2021 0700	WED		Date/Time 08/26/2021		THU		10		U				
4.				Operatio	ns Personn	el							
BRANCH DIREC		ON NOR	THWAY (8/3	•			LD OPERAT	TIONS	DNS JON GLOVER (8/30)				
			(										
DIVISION/GROUP SUPERVI			(8/30) ( (T) (8/30)			PLANNII	NG OPERAT		KAREN SCHOLL RANDY FOLAND (	· · ·			
5.													
Strike Team / Tas			1		-		Number Persons	[					
Resource Des	-		LWD		Leader				p Off PT./Time	Pick Up PT./Time			
S-21 EQD PUMPZILLA 2 TR	INITY DAY (L	)S)	08/22	2 SERGIC	) BEPANCO	URI	2	WEAV	/ERVILLE/0700	WEAVERVILLE/1900			
O-413 HEQB			08/28	B SHAWN	DEASON		1	WEAV		WEAVERVILLE/1900			
E-385 SKG2 LET-ER-BUCK			08/25	5 DARREI	N WARD		2	WEAV	/ERVILLE/0700	WEAVERVILLE/1900			
O-57 REAF 09/01 ERIK RADEMACHER 1 WEAVERVILLE/0700 WEAVERVILLE										WEAVERVILLE/1900			
O-453 REAF			08/26	6 KATY B	ARTZOKIS		1	WEAV	/ERVILLE/0700	WEAVERVILLE/1900			
O-469 SOFR			08/28	B DAN HA	RKER		1	WEAV	/ERVILLE/0700	WEAVERVILLE/1900			
E-646 EMTF			09/05	5 JARREN	N BENNETT		1	WEAV	/ERVILLE/0700	WEAVERVILLE/1900			
E-706 AMBU 3			09/06	6 SARAH	ORR		2	WEAV	/ERVILLE/0700	WEAVERVILLE/1900			
6. Control Operations/Work	Assignment	5:											
TASK: Provide structure Keep fire west of East F spreading into Canyon of Support CAL FIRE DIV PURPOSE: Minimize fir	Fork Rd to Creek and DD with ar	Hobo ( Junction Ny nee	Gulch Rd. on City. C ds along H	Construct ontinue to s Hwy 299 cc	handline f scout pote prridor and	rom Ca ential co I Sky R	anyon Cre ontingenc	ek Ro	ad west to keep	o the fire from			
END STATE: Reduce the	aroat of fire	to stru	ictures on	nd critical in	fractructu	roc							
	lieat of file	10 511	actures an		mastructu	163.							
7. Special Instructions:													
8.			Divis	sion/Group C	ommunicat	ion Sum	nmary						
Function	Channe	el	RX Freque	ency N/W	RX Tone	/NAC	TX Frequer	ncy N/V	V TX Tone/NAC	: Mode			
COMMAND 1 173.8125 N						2	168.475	50 N	107.2	М			
TACTICAL	7		168.600	00 N	107.	2	168.600	00 N	107.2				
AIR TO GROUND	13		171.037	75 N			171.037	′5 N					
TACTICAL	CALCORD -	CH 15	156.07	50 N	156.	7	156.075	50 N	156.7				
AIR GUARD	16		168.62	50 N			168.625	50 N	110.9				
9. Prepared By (Resource U	nit Leader)		Ap	proved By (P	Planning Se	ction Ch	nief)	!	Date	Time			
GINA TREESH, RESL PETER BUTTERI, PSC1 08/24/2021 1106													

ICS 204 WF (1/14)

Controlled Unclassified Information//Basic FINAL

	Divis	sion/Group As Controlled Uncl	signment	List (	ICS 204 WF	)	
1. Incident Name:				3.	//Buolo		
MONUMENT NORTH				Bran	ch:	Division/Group	
2. Operational Period:	24 HR						
Date/Time From:		Date/Time To:			10	U	
	VED	08/26/2021 0700	THU			_	
4.	I	Opera	tions Personn	el		<u>I</u>	
BRANCH DIRECT		•			LD OPERATIONS	JON GLOVER (8/30)	
DIVISION/GROUP SUPERVIS	OR JAMIE MAYOF JACOB BAILE	. ,		PLANNI	NG OPERATIONS	KAREN SCHOLL (8/3 RANDY FOLAND (T)	,
7. Special Instructions:		1 (1) (8/30)				KANDT FOLAND (1)	(8/30)
<ul> <li>Resources with (DS</li> <li>Store equipment at I</li> <li>GPS all pump location</li> <li>Backhaul all trash to</li> <li>Document any area</li> </ul>	Drop Points. Se ons and turn in appropriate dis	cure all equipment to Division. sposal site.	t to prevent t				
Safety Cowie - All Brancl	hes						
MEDICAL RESPONSE: REMS 1 staged at Big Ba Ambulance 4 (Day) at W Ambulance 3 at Big Bar On this incident CALCOF resources. The command communications with nor assigned tactical channe	illow Creek RD is to be used d channel is the n-incident aircra	primary channel f	or all medica	al emer	gencies. CALC	ORD also may be	used for A/G
8.		Division/Grou	p Communica	ion Sum	nmary		
Function	Channel	RX Frequency N/W	RX Tone	NAC	TX Frequency N/	V TX Tone/NAC	Mode
COMMAND	1	173.8125 N	107.	2	168.4750 N	107.2	М
TACTICAL	7	168.6000 N	107.	2	168.6000 N	107.2	
AIR TO GROUND	13	171.0375 N			171.0375 N		
TACTICAL	CALCORD - CH 15	156.0750 N	156.	7	156.0750 N	156.7	
AIR GUARD	16	168.6250 N			168.6250 N	110.9	

ICS 204 WF (1/14)

Controlled Unclassified Information//Basic

PETER BUTTERI, PSC1

Approved By (Planning Section Chief)

Time

1106

Date

08/24/2021

1. Incident Name:	1. Incident Name:								3.				
MONUMENT NORTH							Bran	nch:			Division/Group	p	
2. Operational Period:	24 HR										NORTH		
Date/Time From:		1	Date/T	ime To:				40			CONTIN	GF	ENCY
	WED		08/26/20	021 070	0 Т	ΉU							
4.					Operations	Personn							
BRANCH DIREC			STON (8/3 OGLE (T	,			FIE	LD OPERA	TIONS	JO	N GLOVER (8/3	30)	
DIVISION/GROUP SUPERVIS							PLANNI	NG OPERA	TIONS	KA	AREN SCHOLL	(8/3	0)
TRAVIS MCCABE (T) (8/30)										RA	NDY FOLAND (	(T) (	8/30)
5.				Resou	irces Assigi	ned this	Period	- I	1				
Strike Team / Tas Resource Des			L	.WD		Leader	Number Persons Drop Off PT./Time Pick Up P				Pick Up PT./Time		
C-105 HC2 J FRANCO REFO	ORESTATIO	١	0	9/05	ESEQUIEL	. TAPIA		20	WEA	VER	VILLE/0700	WE	AVERVILLE/1900
O-376 HEQB			0	8/26	RYAN WIN	CHESTE	R	1	WEA	VER	VILLE/0700	WE	AVERVILLE/1900
O-744 HEQB			0	9/06	HAN DOM	NI		1	WEA	VER	VILLE/0700	WE	AVERVILLE/1900
O-418.113 TFLD			0	8/30	CHARLES HATHAWA		R-	1	WEA	VER	VILLE/0700	WE.	AVERVILLE/1900
O-685 TFLD			0	9/04	CHEVEYO			1	WEA	VER	VILLE/0700	WE	AVERVILLE/1900
O-783 TFLD					KEITH ROI	HRS	S 1 WEAVERVILLE/0700 W				WE	AVERVILLE/1900	
O-83 FMOD TIMBERWOLF			0	9/04	ROCKY SL	JLLIVAN		1	WEA	VER	VILLE/0700	WE	AVERVILLE/1900
E-555 ENG6 KENTUCKY			0	9/01	TIM CROW	/ELL		4	WEA	VER	VILLE/0700	WE	AVERVILLE/1900
E-618 ENG3 8333			0	9/06	VICTOR PI	RECIADO	)	5	WEA	VER	VILLE/0700	WE	AVERVILLE/1900
E-648 ENG6 GCT E5			0	9/05	JASON CA	MPBELL		3	WEA	VER	VILLE/0700	WE	AVERVILLE/1900
E-661 ENG6 CLEARWATER	FIRE 62		0	9/06	BRIAN TEF	RRY		3	WEA	VER	VILLE/0700	WE	AVERVILLE/1900
E-31 MAST KIT CONTRACT	ING		0	8/31	IKE TOMLI	NSON		2	WEA	VER	VILLE/0700	WE	AVERVILLE/1900
E-32 MAST EVANS RIGHT (	DF 32		0	8/31	TEO GONZ	ZALES		1	WEA	VER	VILLE/0700	WE	AVERVILLE/1900
E-33 MAST EVANS RIGHT (	DF		0	9/01	MIKE EVA	NS		1	WEA	VER	VILLE/0700	WE	AVERVILLE/1900
E-34 MAST EVANS RIGHT (	DF		0	8/24	CHUCK LA	YTON		4	WEA	VER	VILLE/0700	WE.	AVERVILLE/1900
E-428 MAST CUTTING EDG	E		0	9/04	SERGIO R	ENTERIA	4	2	WEA	VER	VILLE/0700	WE.	AVERVILLE/1900
E-463 MAST NORTHSTATE			0	8/27	KAYLEY W	HEELER	ł	2	WEA	VER	VILLE/0700	WE	AVERVILLE/1900
E-429 MAST HACKER MAC	HINES		0	9/04	CHRIS HA	CKER		2	WEA	VER	VILLE/0700	WE.	AVERVILLE/1900
8.								•		_		_	
		<u>.</u> 1			/Group Com			-					
							/NAC 2	TX Frequer	-	W	TX Tone/NAC	;	Mode
							2	168.237		+	107.2	-	
AIR TO GROUND	13			.0375 N				171.037		+			
TACTICAL	CALCORD -	CH 15	156	.0750 N	1	156.	7	156.075	50 N	+	156.7		
AIR GUARD	16		168	.6250 N	1			168.62	50 N		110.9	1	
9. Prepared By (Resource U	nit Leader)	I		Approv	ved By (Plai	nning Se	ction Cl	hief)		Dat	e		Time
GINA TREESH, RESL PETER BUTTERI, PSC1						RI, PSC1 08/24/2021 1106			106				
CS 204 WF (1/14) Controlled Unclassified Inf							mation	n//Basic					Page 1 of 3

Controlled Unclassified Information//Basic FINAL

1. Incident Name:							3.					
MONUMENT NORTH							Bran	ch:		Division/Grou	р	
2. Operational Period:		24 HR								NORTH		
Date/Time From:				ime To:				40		CONTIN	GE	NCY
08/25/2021 0700 V	WED	' I	08/26/20			HU						
BRANCH DIRECT					Operations	Personn				JON GLOVER (8/	20)	
BRANCH DIRECT	IUR	CHRIS WEN		,			FIE	LD OPERA	IUNS	JON GLOVER (8/	30)	
DIVISION/GROUP SUPERVIS		BEN ENGELH TRAVIS MCC	•			1	PLANNII	NG OPERAT	TIONS	KAREN SCHOLL RANDY FOLAND	•	,
5.				Resou	urces Assign	ned this	Period			1		
Strike Team / Task Force / Resource Designator LWD Leav								der Persons Drop Off PT./Time Pick Up				
E-13 DOZ2 BEN'S TRUCK & EQUIPMENT 09/06 BILL SCARBRO							Η	2	WEA	VERVILLE/0700	WEA	VERVILLE/1900
E-14 DOZ2 NORTHSTATE			0	8/29	WADE FLO	RY		2	WEA	VERVILLE/0700	WEA	VERVILLE/1900
E-25 DOZ2 BUD GARMAN C	ONS	TRUCTION	0	8/23	BEDA GAR	MAN		2	WEA	VERVILLE/0700	WEA	VERVILLE/1900
E-170 DOZ1 R. BROWN COM	NST		0	9/01	GARY HAR	RIS		2	WEA	VERVILLE/0700	WEA	VERVILLE/1900
E-171 DOZ2 R. BROWN COM	NST		0	9/01	JAROD FU	LLERTO	N	2	WEA	VERVILLE/0700	WEA	VERVILLE/1900
E-226 DOZ3 49 CREEK RAN	ICH		0	8/26	LANCE LIN						VERVILLE/1900	
E-482 DOZ3 - BRATCHER S	ERVI	CES LLC	0	9/07	RON DARE	BY		2	WEA	VERVILLE/0700	WEA	VERVILLE/1900
E-477 DOZ3 LET-ER-BUCK	TRUC	CKING	0	9/06	DON ANDR	REWS		2	WEA	VERVILLE/0700	WEA	VERVILLE/1900
E-752 GRD T2 - SUGAR PIN INC.	E EN	ITERPRISES,	0	9/07	BRAD ELLI	ОТ		2	WEA	VERVILLE/0700	WEA	VERVILLE/1900
O-608 FOBS			0	9/04	TRAVIS SA	GEBIEL		1	WEA	VERVILLE/0700	WEA	VERVILLE/1900
O-712 FOBS			0	9/07	JEREMY E	JEREMY E SONES (T) 1 WEAVERVILLE/0700 WEAV					VERVILLE/1900	
O-92 RES REMS 1			0	8/29	STEVEN H	ERREA		4	WEA	VERVILLE/0700	WEA	VERVILLE/1900
O-679 AEMT EMT7			0	9/07	KADY LUK	OWICZ		1	WEA	VERVILLE/0700	WEA	VERVILLE/1900
6. Control Operations/Work A TASK: Utilize equipmen and zones. Implement s PURPOSE: Prevent loss END STATE: Keep fire f Hyampom and Hayfork.	t and struc s of from	d ground re ture protect structures a	ion alon Ind valu	g Hya es at r	mpom road isk.	d corrid	lor.				-	-
7. Śpecial Instructions:												
8.			C	ivision	/Group Com	municat	ion Sun	nmary				
Function Channel RX Frequency N/W RX							/NAC	TX Frequer	ncy N/\	N TX Tone/NAC	;	Mode
COMMAND 2 171.5375 N							2	164.862		107.2		
TACTICAL		11		8.2375 N		107.:	2	168.237		107.2		
AIR TO GROUND		13		.0375 N				171.037				
	CAL	CORD - CH 15		6.0750 N		156.7 156.0750 N			156.7	$\square$		
AIR GUARD	, i4 I ~	16	168	8.6250 N		ning S-	ation Ch	168.625		110.9		Fimo
9. Prepared By (Resource Un	п се	autij				lanning Section Chief) Date Time						
GINA TREESH, RESL PETER BUTTERI, PSC ICS 204 WF (1/14) Controlled Unclassified Int												
ICS 204 WF (1/14)			COU	uoned	Unclassifi	eu mior	mation	II Dasic				Page 2 of 3

1. Incident Name:				3.	
MONUMENT NORT	Ή			Branch:	Division/Group
2. Operational Period:	24 HR				NORTH
Date/Time From: 08/25/2021 0700	WED	Date/Time To: 08/26/2021 0700	THU	40	CONTINGENCY
4.		Opera	ations Person	nel	-
BRANCH DIR	ECTOR JAKE LI	VINGSTON (8/30)		FIELD OPERATIONS	JON GLOVER (8/30)
	CHRIS	WENNOGLE (T) (8/30)			
DIVISION/GROUP SUPER	RVISOR BEN EN	IGELHARDT (8/30)		PLANNING OPERATIONS	KAREN SCHOLL (8/30)
	TRAVIS	MCCABE (T) (8/30)			RANDY FOLAND (T) (8/30)
7. Special Instructions:					

Identify additional DP's. Minimize impacts to Hyampom Rd.

Safety Keogh and Safety Kudo - Branch 40

#### **MEDICAL RESPONSE:**

Ambulance 3 (Day) at Big Bar Ambulance 4 (Day) at Willow Creek

On this incident CALCORD is to be used as a local medical tactical channel if needed to communicate with non-incident resources. The command channel is the primary channel for all medical emergencies. CALCORD also may be used for A/G communications with non-incident aircraft. Resources assisting in South Zone division should continue to use regularly assigned tactical channels.

8. Division/Group Communication Summary												
Function	Channel	RX Free	quency N/W	RX Tone/NAC	TX Frequency N/	W TX Tone/NAC	C Mode					
COMMAND	2	171.	.5375 N	107.2	107.2							
TACTICAL	11	168.	.2375 N	107.2	168.2375 N	107.2						
AIR TO GROUND	13	171.	.0375 N		171.0375 N							
TACTICAL	CALCORD - CH 15	156.	.0750 N	156.7	156.0750 N	156.7						
AIR GUARD	16	168.	.6250 N		168.6250 N	110.9						
9. Prepared By (Resource U	nit Leader)		Approved B	y (Planning Section C	hief)	Date	Time					
GINA TREESH, RESL			PETER BL	JTTERI, PSC1		08/24/2021	1106					
ICS 204 WF (1/14)		Cont	rolled Uncl	assified Informatior	n//Basic		Page 3 of 3					

Controlled Unclassified Information//Basic FINAL

1. Incident Name:				3.					
MONUMENT NORTH				Bra	nch:		Division/Grou	p	
2. Operational Period:	24 HR								
Date/Time From: 08/25/2021 0700 W	/ED	Date/Time To: 08/26/2021 0700	THU		40		STAGIN	G	
4.		0	perations Pers	sonnel					
BRANCH DIRECTO		( )	· · · · · · · · · · · · · · · · · · ·	FI	ELD OPERAT	TIONS	JON GLOVER (8/	30)	
		OGLE (T) (8/30)						( - ( )	
DIVISION/GROUP SUPERVIS	DR SHAWN WOC	DBURY (T) (8/23)		PLANN	IING OPERAT		KAREN SCHOLL RANDY FOLAND	. ,	)
5.		Resource	ces Assigned t	this Period					
Strike Team / Task Resource Desig		LWD	Lead	der	Number Persons	Dro	op Off PT./Time	Pick	Up PT./Time
6. Control Operations/Work A	ssignments:								
7. Special Instructions:									
Safety Keogh and Safety Safety Cowie - All Branch		n 40							
MEDICAL RESPONSE: Ambulance 3 (Day) at Big Ambulance 4 (Day) at Wi On this incident CALCOF resources. The command	llow Creek								
communications with nor assigned tactical channe						should	d continue to us	e regul	arly
8.		Division/G	Group Commur	nication Su	mmary				
Function	Channel	RX Frequency N	I/W RX 1	Tone/NAC	TX Freque	ncy N/V	V TX Tone/NAC		Mode
COMMAND	2	171.5375 N		107.2	164.862	25 N	107.2		
TACTICAL	8	166.7250 N		107.2	166.725	50 N	107.2		
AIR TO GROUND	13	171.0375 N			171.037	′5 N			
TACTICAL	CALCORD - CH 15	156.0750 N		156.7	156.075	50 N	156.7		
AIR GUARD	16	168.6250 N			168.625	50 N	110.9		
9. Prepared By (Resource Uni	t Leader)	Approve	ed By (Planning	g Section C	Chief)		Date	Tim	e
GINA TREESH, RESL		PETER	R BUTTERI, PS	SC1			08/24/2021	1106	
ICS 204 WF (1/14)		Controlled U	Inclassified In FINAL	nformatio	n//Basic	_		_	Page 1 of 1

1. Incident Name:						3.					
MONUMENT NORTH						Branc	:h:		Division/Grou	p	
2. Operational Period:	24 HR										
Date/Time From:		Da	te/Time To	:			40		W		
08/25/2021 0700 W	/ED	08/2	26/2021 070	00 TI	HU						
4.				Operations	Personn						
BRANCH DIRECTO			I (8/30) ₋E (T) (8/30	)		FIEL	D OPERAT	IONS	JON GLOVER (8/3	30)	
DIVISION/GROUP SUPERVISO				-		PLANNIN	IG OPERAT		KAREN SCHOLL (	· ,	
-									RANDY FOLAND	(T) (8/30)	
5.	<b>F</b> amage (	I	Reso	urces Assign	ed this	Period	- Ni anti an				
Strike Team / Task Resource Desig			LWD		Leader		Number Persons	Dro	p Off PT./Time	Pick l	Jp PT./Time
O-653 TFLD			09/04	TODD HYA	TT		1	WEAV	/ERVILLE/0700	WEAVEF	RVILLE/1900
E-661 ENG6 CLEARWATER F	IRE 62		09/06	BRIAN TER	RY		3	WEAV	/ERVILLE/0700	WEAVEF	RVILLE/1900
E-662 ENG6 PEANUT PIE			09/06	WADE VISS	SER		3	WEAV	/ERVILLE/0700	WEAVER	RVILLE/1900
E-666 ENG6 - ALTERGOTT F	ORESTRY, L	LC	09/06	MARCIE M	ORRE		3	WEAV	/ERVILLE/0700	WEAVER	RVILLE/1900
E-10370 ENG 6 MNF 352			09/08	MATHEW A	DAMS		5	WEAV	/ERVILLE/0700	WEAVER	RVILLE/1900
E-10372 ENG 6 SRF 321			09/08	LAURENCE	WILLIA	MS	6	WEAV	/ERVILLE/0700	WEAVER	RVILLE/1900
E-478 DOZ3 ALVORD			09/07	MATT DAV	IS		2	WEAV	/ERVILLE/0700	WEAVEF	RVILLE/1900
E-480 DOZ3 DIRT WORKS UN	ILIMITED		09/07	TIM PAULE	Y		1	WEAV	/ERVILLE/0700	WEAVER	RVILLE/1900
E-482 DOZ3 BRATCHER			09/07	RON DARB	Υ		2	WEAV	/ERVILLE/0700	WEAVER	RVILLE/1900
6. Control Operations/Work As	ssignments:			•							
TASK: Scout the fire and	develop a	plan to l	keep fire	north of Hy	ampon	Rd.					
PURPOSE: Reduce threa	at of fire in	npacting	communi	ties.							
END STATE: Hayfork an											
7. Special Instructions:	чтуатро		annues alt		•						
Ambulance 3 (Day) at Big											
Ambulance 4 (Day) at Big	g Bar										
8.				n/Group Com							
Function	Channel	RX	Frequency		RX Tone		TX Frequer				Mode
	2		171.5375		107. 107.		164.862		107.2		
TACTICAL	CALCHOR		156.0750		107.		156.075		107.2		
AIR GUARD	16		168.6250		150.	·	168.625		110.9		
9. Prepared By (Resource Unit				ved By (Plan	ning Se	ction Chi			Date	   Time	
JULIE VORACHEK, RESL (T)	,				-		-				
ICS 204 WF (1/14)		C	Controlled	l Unclassifi	ed Info	mation/	/Basic	I		1	Page 1 of 1
				FINA	AL.						-

1. Incident Name:						3.					
MONUMENT NORTH						Bran	nch:		Division/Grou	р	
2. Operational Period:	24 HR										
Date/Time From: 08/25/2021 0700	WED		Date/Time T 8/26/2021 07		THU		40		Z		
4.		<u> </u>		Operation	s Personn	el					
BRANCH DIREC			. ,			FIE		TIONS	JON GLOVER (8/	30)	
DIVISION/GROUP SUPERVIS			GLE (T) (8/30	))					KAREN SCHOLL	(8/30)	
DIVISION/SKOOF SOF EKVI		•	ISEN (T) (8/3	0)					RANDY FOLAND	. ,	30)
5.			Reso	ources Assi	igned this	Period					
Strike Team / Tas Resource Des			LWD		Leader		Number Persons		op Off PT./Time	Pic	k Up PT./Time
O-407 TFLD	<u> </u>		08/26	JOEL BR	ANDT		1		/ERVILLE/0700		ERVILLE/1900
O-377 HEQB			08/25	CHRIST	OPHER BE	ERY	1	WEAVERVILLE/0700 W			ERVILLE/1900
O-378 HEQB (T)			08/25	RYAN L	ONG		1	WEAV	/ERVILLE/0700	WEAV	ERVILLE/1900
C-50 HC1 TEXAS CANYON			08/27	DANNY I	BREUKLAN	IDER	20	WEA	/ERVILLE/0700	WEAV	ERVILLE/1900
C-96 HC21 ASI ARDEN SOL	UTIONS		09/04	JEFF HA	RRISON		20	WEA	/ERVILLE/0700	WEAV	ERVILLE/1900
E-407 ENG3 LPF 343			08/27	NICHOLI	S RILEY		5	WEA	/ERVILLE/0700	WEAV	ERVILLE/1900
E-408 ENG3 LPF 335			08/27	JUSTIN I	MAHAFFE	/	5	WEA	/ERVILLE/0700	WEAV	ERVILLE/1900
E-415 ENG3 AZ-KNF 32			08/27	JACCIE	MAJORS		6	WEAV	/ERVILLE/0700	WEAV	ERVILLE/1900
E-598 ENG6 ARIES FIRE SE	RVICE		08/26	DAN MA	RTIN		3	WEAV	/ERVILLE/0700	WEAV	ERVILLE/1900
E-72 WTS1 NORTHSTATE			08/25	AARON	HARVEY		1	WEAV	/ERVILLE/0700	WEAV	ERVILLE/1900
E-21 WTS2 CATTLE LACK F	RANCH (DS)		09/03	EUGENE	GRAHAM		2	WEAV	/ERVILLE/0700	WEAV	ERVILLE/1900
E-23 WTS2 FORTNER EXC	AVATION		08/30	BOB FO	RTNER		1	WEA	/ERVILLE/0700	WEAV	ERVILLE/1900
E-436 DOZ2 SPRATT			08/26	ERIC SP	RATT		2	WEA	/ERVILLE/0700	WEAV	ERVILLE/1900
E-168 DOZ3 BRAD INGRAM	CONST		08/27	MIKE UN	IDERHILL		2	WEA	/ERVILLE/0700	WEAV	ERVILLE/1900
E-475 DOZ3 LONESTAR EN	ITERPRISES,	INC.	09/02	COREY	SUPACK		2	WEA	/ERVILLE/0700	WEAV	ERVILLE/1900
E-217 GRD LET-ER-BUCK 2	217		09/01	DON AN	DREWS		2	WEAV	/ERVILLE/0700	WEAV	ERVILLE/1900
E-50 SKG1 SOFT TRACK A	TTACK 50 (DS	6)	08/31	JEREMY	NELSON		1	WEAV	/ERVILLE/0700	WEAV	ERVILLE/1900
O-704 REAF			09/05	CHRISS	SHAW		1	WEAV	/ERVILLE/0700	WEAV	'ERVILLE/1900
8.			Divisio	n/Group Co	ommunicat	ion Sun	nmary				
Function	Channe		RX Frequence		RX Tone		TX Freque	ncy N/V	V TX Tone/NA	2	Mode
COMMAND	2		171.5375	-	107.2		164.862		107.2		
TACTICAL	10		168.2500	N	107.:	2	168.250	00 N	107.2		
AIR TO GROUND	13		171.0375	N			171.037	75 N			
TACTICAL	CALCORD -	CH 15	156.0750	N	156.	7	156.075	50 N	156.7		
AIR GUARD	16		168.6250				168.625		110.9		
9. Prepared By (Resource U	nit Leader)		Appr	oved By (P	lanning Se	ction Cł	hief)		Date	Ti	me
GINA TREESH, RESL									08/24/2021	1106	
ICS 204 WF (1/14)			Controlle	d Unclass	ified Infor	mation	n//Basic				Page 1 of 3

FINAL

MONUMENT NORTH     Branch:     Division/Group       2. Operational Period:     24 HR     40     Z       Date/Time From:     0x25/x221 0700     THU     40     Z       4.     Operations Personnel     FEL 0PERATIONS     JON GLOVER (830)       DIVISION/GROUP SUPERVSOR [KBI DUDLEY (830)     PLANNIKG OPERATIONS     JON GLOVER (830)       DIVISION/GROUP SUPERVSOR [KBI DUDLEY (830)     PLANNIKG OPERATIONS     JON GLOVER (830)       0.346 REAF     0822     JOSHUA RIVERA     1     WEAVERVILLE/700     WEAVERVILLE/700       0.346 REAF     0822     JOSHUA RIVERA     1     WEAVERVILLE/700     WEAVERVILLE/700     WEAVERVILLE/700       0.347 RED TEAH 1     0851     RYAN KEOGH     1     WEAVERVILLE/700     WEAVERVILLE/700     WEAVERVILLE/700       0.347 MED TEAH 1     MACARTHUR / JOHNSON     2     WEAVERVILLE/700     WEAVERVILLE/700     WEAVERVILLE/700       0.347 MED TEAH 1     MACARTHUR / JOHNSON     2     WEAVERVILLE/700     WEAVERVILLE/700     WEAVERVILLE/700       0.347 MED TEAH 1     MACARTHUR / JOHNSON     2     WEAVERVILLE/700     WEAVERVILLE/700       0.347 MED TEAH 1     MACARTHUR / JOHNSON     2     WEAVERVILLE/700     WEAVERVILLE/700       0.347 MED TEAH 1     MACARTHUR / JOHNSON     2     WEAVERVILLE/700     WEAVERVILLE/700   <	1. Incident Name:				3.						
Date/Time From: 08/25/2021 0700         Date/Time Tro: 08/25/2021 0700         Date/Time Tro: 08/25/2021 0700         Hu         40         Z           4.         Operations Personal         FIELD OPERATIONS] JON GLOVER (8/30) CHRIS WENNOGLE (1) (8/30)         FIELD OPERATIONS] JON GLOVER (8/30) CHRIS WENNOGLE (1) (8/30)         FIELD OPERATIONS] JON GLOVER (8/30) CHRIS WENNOGLE (1) (8/30)         FIELD OPERATIONS] JON GLOVER (8/30) RANDY FOLAND (1) (8/30)           5.         Resources Assigned this Period         Branch Jask Force / Resource Designator         LWD         Leader         Person         Drop Off PT./Time         Pick Up PT./Time           0.346 REAF         0.829         JOSHUA RUDCAA         1         WEAVERVILLE/1900         WEAVERVILLE/1900           0.346 REAF         0.829         JOSHUA RUDCAA         1         WEAVERVILLE/1900         WEAVERVILLE/1900           0.347 REAF         0.831         RYAN KEDGH         1         WEAVERVILLE/1900         WEAVERVILLE/1900           0.347 REAF         0.831         RYAN KEDGH         1         WEAVERVILLE/1900         WEAVERVILLE/1900           0.347 REAF         0.831         RYAN KEDGH         1         WEAVERVILLE/1900         WEAVERVILLE/1900           0.347 RED TEM 1         MACARTHUR / JOHNSON         2         WEAVERVILLE/1900         WEAVERVILLE/1900           0.357 MED TEM 1	MONUMENT NORTH				Br	anch:			Division/Grou	p	
Lose mining 100::         Constraint 100::         Constraint 100::         Constraint 100::           4         Operations Personnel         FIELD OPERATIONS         JANE LIVINGSTON (800)         FIELD OPERATIONS         JANE LIVINGSTON (800)           DIVISION/CROUP SUPERVISOR         KIRS DUCLE (1) (803)         PLANNING OPERATIONS         KAREN SCHOLL (803)           BRANCH DIRECTOR         JAKE LIVINGSTON (800)         FIELD OPERATIONS         KAREN SCHOLL (803)           S         Resources Assigned this Period         Number         RANDY FOLAND, (7) (803)           S         Resource Designator         LWD         Leader         Number           0:348 REAF         0:823         JOSHUA RIVERA         1         WEAVERVILLE/1000           0:728 SOFR         0:8931         RYAN KE0GH         1         WEAVERVILLE/1000         WEAVERVILLE/1000           0:418.44 SOFR         0:8931         RYAN KE0GH         1         WEAVERVILLE/1000         WEAVERVILLE/1900           0:517 MED TEAU1         MACARTHUR / JOHNSON         2         WEAVERVILLE/1900         Gestrations/100/1000         WEAVERVILLE/1900           0:6410 Operations/Work Assignments:         TASK: Hold existing containment lines from the A/Z break to DP 30. Construct indirect line from DP 30 west along Patison Ridge.         FIELD STATE: Keep fire spread South and East of Patison Ridge.	2. Operational Period:	24 HR									
4.         Operations Personnel           BRANCH DIRECTOR JUKE LIVINGSTON (3/00) CHRIS WENNOLGE (1) (8/30)         FIELD OPERATIONS         JON GLOVER (3/30) RANDY POLAND CH (3/30)           DIVISION/GROUP SUPERVISOR         KRIS DUDLEY (8/30) JUSTEN JOHANSEN (1) (8/30)         PLANNING OPERATIONS         KAREN SCHOLL (8/30) RANDY POLAND (1) (8/30)           5.         Resources Assigned this Period         KAREN SCHOLL (8/30) JUSTEN JOHANSEN (1) (8/30)         PLANNING OPERATIONS         KAREN SCHOLL (8/30) RANDY POLAND (1) (8/30)           6.         Resources Assigned this Period         WEAVERVILLE/0700         WEAVERVILLE/1900           C-346 REAF         08/32         JOSHUA RIVERA         1         WEAVERVILLE/1900           C-728 SOFR         08/04         KAY KUDD         1         WEAVERVILLE/0700         WEAVERVILLE/1900           C-728 SOFR         08/04         KAY KUDD         1         WEAVERVILLE/1900         WEAVERVILLE/1900           C-728 SOFR         08/04         KAY KUDD         1         WEAVERVILLE/1900         WEAVERVILLE/1900           C-728 SOFR         08/04         KAY KUDD         1         WEAVERVILLE/1900         WEAVERVILLE/1900           C-517 MED TEAM 1         MACARTHUR / JOHNSON 2         WEAVERVILLE/1900         Strike during and the XIT MEANSING ASSTREAM	Date/Time From:		Date/Time To:	:		4	40		Z		
Operations Provided           BRANCH DIRECTOR         JAKE LIVINGSTON (8/30)           FIELD OPERATIONS         JOINTELOPERATIONS         JOINTELOPERATIONS         JOINTELOPERATIONS         JOINTELOPERATIONS         JOINTELOPERATIONS         KAREN SCHOLL (8/30)           DIVISION/GROUP SUPPERVISOR         RIS DUDLEY (8/30)         JUSTEN JOHANSEN (7) (8/30)           Secource Assigned this Period           Secource Designator         Lander         Number           OPERATIONS         TOP OF PT // Time         Plok Up PT // Time           OPERATIONS         Number           OPERATIONS         DEVERTORS           OPERATIONS         DEVERTORS           Secource Designator         Lander Assigned this Period           Secource Designator         Lander Persons         Drop Off PT // Time           OPERATIONS         Number           OPERATIONS           ASSOR         OBMA KAY KUDD           OPERATIONS           Colspan= 2         N	08/25/2021 0700 W	VED	08/26/2021 070	0 THU	1						
OHRIG WENNOGLE (T) (8/30)         PLANNING OPERATIONS         KAREN SCHOLL (8/30) RANDY FOLAND (T) (8/30)           5         Resources Assigned this Period         RANDY FOLAND (T) (8/30)           5         Resources Assigned this Period         Number Persons         Drop Off PT./Time Persons         Pick Up PT./Time           0.346 REAF         08/23         JOSHUA RIVERA         1         WEAVERVILLE/7000         WEAVERVILLE/1900           0.728 SOFR         08/04         KAY KUDO         1         WEAVERVILLE/0700         WEAVERVILLE/1900           0.418.64 SOFR         08/31         RYAN KEOGH         1         WEAVERVILLE/1900         WEAVERVILLE/1900           0.517         MED TEAM 1         MACARTHUR / JOHNSON         2         WEAVERVILLE/1900         WEAVERVILLE/1900           6. Control Operations/Work Assignmen	4.		(	Operations Per	rsonnel				•		
PLANNING OPERATIONS         KAREN SCHOLL (8/30)           PLANNING OPERATIONS         KAREN SCHOLL (8/30)           Strike Team / Task Force / Resource Designator         Lander         Planning Drep Off PT./Time         Pick Up PT./Time           O:346         REAF         0.9329         JOSHUA RIVERA         1         WEAVERVILLE/700         WEAVERVILLE/700           0-729         SOFR         0.9324         AV KUDO         1         WEAVERVILLE/700         WEAVERVILLE/700           0-729         SOFR         0.9324         RYAN KEOCH         1         WEAVERVILLE/700         WEAVERVILLE/7900           0-729         SOFR         0.931         RYAN KEOCH         1         WEAVERVILLE/7000         WEAVERVILLE/7900           0-739         SOFR         0.931         RYAN KEOCH         1         WEAVERVILLE/7900         WEAVERVILLE/7900           0-748.64         SOFR         0.831         RYAN KEOCH         1         WEAVERVILLE/7900         WEAVERVILLE/7900           0-749         Control Operations/Work Assignments:         T         MACARTHUR / JOHNSON         2         WEAVERVILLE/7900           7.50         Control Operations/Work Assignments:         T         TASK: Hold existing containment lines from	BRANCH DIRECT		. ,		F	IELD	OPERAT	IONS	JON GLOVER (8/	30)	
JUSTEN JOHANSEN (T) (8/30)       RANDY FOLAND (T) (8/30)         5.       Resource Designator       LVD       Leader       Number       Drop OIF PT./Time       Pick Up PT./Time         0-346 REAF       08/29       JOSHUA RIVERA       1       WEAVERVILLE/1000       WEAVERVILLE/1000         0-729 SOFR       08/31       RYAN KEOGH       1       WEAVERVILLE/1000       WEAVERVILLE/1000         0-418.64 SOFR       08/31       RYAN KEOGH       1       WEAVERVILLE/1000       WEAVERVILLE/1000         6-458.4LDFR 7045       08/31       RYAN KEOGH       1       WEAVERVILLE/1000       WEAVERVILLE/1000         6-5017       MED TEAM1       MACARTHUR / JOHNSON       2       WEAVERVILLE/1000       WEAVERVILLE/1000         6-50101       Oparations/Work Assignments:       TASK: Hold existing containment lines from the A/Z break to DP 30. Construct indirect line from DP 30 west along Patison         Ridge.       Conditionate with Contingency Group.       PURPOSE: Minimize fire spread to the South and West while reducing impact to the infrastructure and other values at risk.         END STATE: Keep fire spread South and East of Patison Ridge.       -       -       -         7. Special Instructions:       -       -       -       -       -         • Resources with (DS) after name work 24 hours, double shifts       -	DIVISION/GROUP SUPERVIS		()())		PLAN	NING	OPERAT	IONS	KAREN SCHOLL	(8/30)	
New Order Assigned in Strendor           Strike Team / Task Force / Resource Designator         LWD         Leader         Number Persons         Drop Off PT //Time         Pick Up PT //Time           0:346 REAF         0:929         JOSHUA RIVERA         1         WEAVERVILLE/0700         REVERVILLE/0700         REVERVILLE/0700         REVERVILLE/0700         REVERVILLE/0700         WEAVERVILLE/0700 </td <td></td> <td></td> <td>. ,</td> <td>)</td> <td></td> <td></td> <td></td> <td></td> <td></td> <td>. ,</td> <td>0)</td>			. ,	)						. ,	0)
Resource Designator         LWD         Laader         Persons         Drop Off PT./Time         Pick Up PT./Time           C-346 REAF         08/29         JOSHUA RIVERA         1         WEAVERVILLE/0700         WEAVERVILLE/1900           O-729 SOFR         09/04         KAY KUDO         1         WEAVERVILLE/0700         WEAVERVILLE/1900           O-418.64 SOFR         08/31         RYAN KEOGH         1         WEAVERVILLE/0700         WEAVERVILLE/1900           C-418.64 SOFR         08/31         RYAN KEOGH         1         WEAVERVILLE/0700         WEAVERVILLE/1900           C-517 MED TEAM 1         DAVE BROWN         1         WEAVERVILLE/0700         WEAVERVILLE/1900           C-517 MED TEAM 1         MACARTHUR / JOHNSON         2         WEAVERVILLE/0700         WEAVERVILLE/1900           6. Control Operations/Work Assignments:         TASK: Hold existing containment lines from the A/Z break to DP 30. Construct indirect line from DP 30 west along Patitison         Ridge.           PURPOSE: Minimize fire spread to the South and West while reducing impact to the infrastructure and other values at risk.         END STATE: Keep fire spread South and East of Patitison Ridge.           7. Special Instructions:         -         Score cajument at Drop Points. Score al equipoment to prevent theft.         GPS all pump locations and turn into Division.           Store equipment at Drop Poin	5.	<b>I</b>	Resou	urces Assigned	I this Period	d					
0.346 REAF       06/29       JOSHUA RIVERA       1       WEAVERVILLE/0700       WEAVERVILLE/0700         0-729 SOFR       09/04       KAY KUDO       1       WEAVERVILLE/0700       WEAVERVILLE/1900         0-729 SOFR       09/04       KAY KUDO       1       WEAVERVILLE/0700       WEAVERVILLE/1900         0-418.64 SOFR       08/31       RYAN KEOGH       1       WEAVERVILLE/1900       WEAVERVILLE/1900         0-418.64 SOFR       08/31       RYAN KEOGH       1       WEAVERVILLE/1900       WEAVERVILLE/1900         0-517 MED TEAM 1       MACARTHUR / JOHNSON       2       WEAVERVILLE/1900       WEAVERVILLE/1900         6 Centrol Operations/Work Assignments:       TASK: Hold existing containment lines from the A/Z break to DP 30. Construct indirect line from DP 30 west along Pattison       Ridge.         PURPOSE: Minimize fire spread South and East of Pattison Ridge.       7       Special Instructions:          • Resources with (DS) after name work 24 hours, double shifts        Control for appropriate flepsoal site.          • Document and parce that may have hazmat of unknown chemicals.       Safety Keogh and Safety Kudo - Branch 40       Safety Keogh and Safety Kudo - Branch 40         Safety Keogh and Safety Kudo - Branch 40       2       171.5375 N       107.2       164.8625 N       107.2			LWD	Le	ader			Dro	op Off PT./Time	Picł	(Up PT./Time
O-418.64 SOFR       08/31       RYAN KEOGH       1       WEAVERVILLE/1900       WEAVERVILLE/1900         E-684       LDFR 7045       DAVE BROWN       1       WEAVERVILLE/1900       WEAVERVILLE/1900         O-517       MED TEAM 1       MACARTHUR / JOHNSON       2       WEAVERVILLE/1900       WEAVERVILLE/1900         6. Control Operations/Work Assignments:       TASK: Hold existing containment lines from the A/Z break to DP 30. Construct indirect line from DP 30 west along Pattison       Ridge. Coordinate with Contingency Group.         PURPOSE:       Minimize fire spread to the South and West while reducing impact to the infrastructure and other values at risk.         END STATE:       Keep fire spread South and East of Pattison Ridge.         7. Special Instructions:       •         •       Resources with (DS) after name work 24 hours, double shifts         •       Contact Kent Collard Bar 717 for information concerning previous dozer lines north of his property.         •       Store equipment at Drop Points. Secure all equipment to prevent theft.         •       Opoument any area that may have hazmat of unknown chemicals.         Safety Keogh and Safety Kudo - Branch 40         Safety Keogh and Safety Kudo - Branch 40         Safety Cowie - All Branches         8.       Division/Group Communication Summary         Function       Channel       RX Frequency N/	-			JOSHUA RIV	ERA						
E-684 LDFR 7045         DAVE BROWN         1         WEAVERVILLE/0700         WEAVERVILLE/1000           C-517 MED TEAM 1         MACARTHUR / JOHNSON         2         WEAVERVILLE/0700         WEAVERVILLE/1000           6. Control Operations/Work Assignments:         MACARTHUR / JOHNSON         2         WEAVERVILLE/10700         WEAVERVILLE/1000           6. Control Operations/Work Assignments:         MACARTHUR / JOHNSON         2         WEAVERVILLE/10700         WEAVERVILLE/1000           7. Special instructions:         NURPOSE: Minimize fire spread to the South and West while reducing impact to the infrastructure and other values at risk.           END STATE: Keep fire spread South and East of Pattison Ridge.         7. Special Instructions:         .           • Contract Kent Collard Bar 717 for information concerning previous dozer lines north of his property.         .         .           • Store equipment at Drop Points. Secure all equipment to prevent theft.         .         .         .           • Document any area that may have hazmat of unknown chemicals.         .         .         .         .           Safety Keogh and Safety Kudo - Branch 40         .         .         .         .         .           Function         Channel         RX Frequency NW         RX Tone/NAC         TX Frequency NW         TX Tone/NAC         Mode           COMMAND	O-729 SOFR		09/04	KAY KUDO			1	WEAV	/ERVILLE/0700	WEAV	ERVILLE/1900
E-684 LDFR 7045         DAVE BROWN         1         WEAVERVILLE/0700         WEAVERVILLE/1000           C-517 MED TEAM 1         MACARTHUR / JOHNSON         2         WEAVERVILLE/0700         WEAVERVILLE/1000           6. Control Operations/Work Assignments:         MACARTHUR / JOHNSON         2         WEAVERVILLE/10700         WEAVERVILLE/1000           6. Control Operations/Work Assignments:         TASK: Hold existing containment lines from the A/Z break to DP 30. Construct indirect line from DP 30 west along Pattison Ridge. Coordinate with Contingency Group.         PURPOSE: Minimize fire spread to the South and West while reducing impact to the infrastructure and other values at risk.           END STATE: Keep fire spread South and East of Pattison Ridge.         7. Special Instructions:         .           • Contact Kent Collard Bar 717 for information concerning previous dozer lines north of his property.         .         .           • Store equipment at Drop Points. Secure all equipment to prevent theft.         .         .         .           • Document any area that may have hazmat of unknown chemicals.         .         .         .         .           Safety Keogh and Safety Kudo - Branch 40         Safety Cowie - All Branches         .         .         .         .           8.         Division/Group Communication Summary         .         .         .         .         .         .           C	0-418.64 SOFR		08/31	RYAN KEOGH	4		1	WEAV	/ERVILLE/0700	WEAV	ERVILLE/1900
O-517     MED TEAM 1     MACARTHUR / JOHNSON     2     WEAVERVILLE/0700     WEAVERVILLE/1900       6. Control Operations/Work Assignments:     TASK: Hold existing containment lines from the A/Z break to DP 30. Construct indirect line from DP 30 west along Pattison Ridge. Coordinate with Contingency Group.     PURPOSE: Minimize fire spread to the South and West while reducing impact to the infrastructure and other values at risk.       FURPOSE: Minimize fire spread South and East of Pattison Ridge.     7. Special Instructions:     .       * Resources with (DS) after name work 24 hours, double shifts     .     .       • Contact Kent Collard Bar 717 for information concerning previous dozer lines north of his property.     .       • Store equipment at Drop Points. Secure all equipment to prevent theft.     .       • GPS all pump locations and turn into Division.     .       • Backhaul all trash to appropriate disposal site.     .       • Doutement any area that may have hazmat of unknown chemicals.       Safety Keogh and Safety Kudo - Branch 40       Safety Cowie - All Branches       8.     Division/Group Communication Summary       Function     Channel     RX Frequency NW     RX Tone/NAC     TX Frequency NW     TX Tone/NAC       Alt To GROUND     2     171.5375 N     107.2     164.8625 N     107.2       Alt To GROUND     13     171.0375 N     171.0375 N     171.0375 N       TACTICAL     16						$\dashv$					
O-517     MED TEAM 1     MACARTHUR / JOHNSON     2     WEAVERVILLE/0700     WEAVERVILLE/1900       6. Control Operations/Work Assignments:     TASK: Hold existing containment lines from the A/Z break to DP 30. Construct indirect line from DP 30 west along Pattison Ridge. Coordinate with Contingency Group.     PURPOSE: Minimize fire spread to the South and West while reducing impact to the infrastructure and other values at risk.       FURPOSE: Minimize fire spread South and East of Pattison Ridge.     7. Special Instructions:     .       * Resources with (DS) after name work 24 hours, double shifts     .     .       • Contact Kent Collard Bar 717 for information concerning previous dozer lines north of his property.     .       • Store equipment at Drop Points. Secure all equipment to prevent theft.     .       • GPS all pump locations and turn into Division.     .       • Backhaul all trash to appropriate disposal site.     .       • Doutement any area that may have hazmat of unknown chemicals.       Safety Keogh and Safety Kudo - Branch 40       Safety Cowie - All Branches       8.     Division/Group Communication Summary       Function     Channel     RX Frequency NW     RX Tone/NAC     TX Frequency NW     TX Tone/NAC       Alt To GROUND     2     171.5375 N     107.2     164.8625 N     107.2       Alt To GROUND     13     171.0375 N     171.0375 N     171.0375 N       TACTICAL     16	E-684 LDER 7045			DAVE BROWN	N		1	WFA\	/ER\/II   E/0700	WEAV	ERVILLE/1900
						N					
TASK: Hold existing containment lines from the A/Z break to DP 30. Construct indirect line from DP 30 west along Pattison Ridge. Coordinate with Contingency Group.         PURPOSE: Minimize fire spread to the South and West while reducing impact to the infrastructure and other values at risk.         END STATE: Keep fire spread South and East of Pattison Ridge. <b>7. Special Instructions:</b> • Resources with (DS) after name work 24 hours, double shifts         • Contact Kent Collard Bar 717 for information concerning previous dozer lines north of his property.         • Store equipment at Drop Points. Secure all equipment to prevent theft.         • GPS all pump locations and turn into Division.         • Backhaul all trash to appropriate disposal site.         • Document any area that may have hazmat of unknown chemicals.         Safety Keogh and Safety Kudo - Branch 40         Safety Cowie - All Branches         8.       Division/Group Communication Summary         COMMAND       2       171.5375 N       107.2         TACTICAL       10       168.2500 N       107.2       164.8625 N       107.2         AIR TO GROUND       13       171.0375 N       17		ooignmento.		WACARTHUR	7 301 11301	N	2	VLAV		VVLAV	
Function         Channel         RX Frequency N/W         RX Tone/NAC         TX Frequency N/W         TX Tone/NAC         Mode           COMMAND         2         171.5375 N         107.2         164.8625 N         107.2         107.2           TACTICAL         10         168.2500 N         107.2         168.2500 N         107.2         107.2           AIR TO GROUND         13         171.0375 N         171.0375 N         171.0375 N         107.2           TACTICAL         CALCORD - CH 15         156.0750 N         156.7         156.0750 N         156.7           AIR GUARD         16         168.6250 N         168.6250 N         110.9         110.9           9. Prepared By (Resource Unit Leader)         Approved By (Planning Section Chief)         Date         Time	END STATE: Keep fire s 7. Special Instructions: • Resources with (DS) • Contact Kent Collard • Store equipment at I • GPS all pump locatio • Backhaul all trash to • Document any area Safety Keogh and Safety Safety Cowie - All Branch	pread South ar ) after name wo d Bar 717 for in Drop Points. Se ons and turn in appropriate di that may have v Kudo - Branch	nd East of Path ork 24 hours, of formation con ecure all equip to Division. sposal site. hazmat of unl	tison Ridge. double shifts cerning prev oment to prev	ious doze vent theft.	er line				r value	es at risk.
COMMAND         2         171.5375 N         107.2         164.8625 N         107.2           TACTICAL         10         168.2500 N         107.2         168.2500 N         107.2           AIR TO GROUND         13         171.0375 N         171.0375 N         171.0375 N         171.0375 N           TACTICAL         CALCORD - CH 15         156.0750 N         156.7         156.0750 N         156.7           AIR GUARD         16         168.6250 N         168.6250 N         110.9         Time	8.		Division	/Group Commu	unication S	umma	ary				
TACTICAL       10       168.2500 N       107.2       168.2500 N       107.2         AIR TO GROUND       13       171.0375 N       171.0375 N       171.0375 N         TACTICAL       CALCORD - CH 15       156.0750 N       156.7       156.0750 N       156.7         AIR GUARD       16       168.6250 N       168.6250 N       110.9       110.9         9. Prepared By (Resource Unit Leader)       Approved By (Planning Section Chief)       Date       Time	Function	Channel	RX Frequency	N/W RX	Tone/NAC	тх	(Frequer	ncy N/V	V TX Tone/NAG		Mode
AIR TO GROUND       13       171.0375 N       171.0375 N       171.0375 N         TACTICAL       CALCORD - CH 15       156.0750 N       156.7       156.0750 N       156.7         AIR GUARD       16       168.6250 N       168.6250 N       110.9       Time         9. Prepared By (Resource Unit Leader)       Approved By (Planning Section Chief)       Date       Time	COMMAND	2	171.5375 N	N	107.2		164.862	5 N	107.2		
TACTICAL       CALCORD - CH 15       156.0750 N       156.7       156.0750 N       156.7         AIR GUARD       16       168.6250 N       168.6250 N       110.9       110.9         9. Prepared By (Resource Unit Leader)       Approved By (Planning Section Chief)       Date       Time					107.2				107.2		
AIR GUARD       16       168.6250 N       168.6250 N       110.9         9. Prepared By (Resource Unit Leader)       Approved By (Planning Section Chief)       Date       Time		-			450 7	+					
9. Prepared By (Resource Unit Leader) Approved By (Planning Section Chief) Date Time					156.7	+-				+	
					na Section					<u> </u>   т:	10
GINA TREESH, RESL PETER BUTTERI, PSC1 08/24/2021 1106					-	omer)	,				
ICS 204 WF (1/14) Controlled Unclassified Information//Basic Page 2 of 3						on//P	2010		08/24/2021	1106	

1. Incident Name:				3.		
MONUMENT NORTH				Branch:	Division/Group	
2. Operational Period:	24 HR					
Date/Time From:		Date/Time To:		40	Z	
08/25/2021 0700	WED	08/26/2021 0700	THU			
4.			s Personne			
BRANCH DIRECT	CHRIS WENN	STON (8/30) OGLE (T) (8/30)		FIELD OPERATIONS	JON GLOVER (8/3	0)
DIVISION/GROUP SUPERVIS			P	LANNING OPERATIONS	KAREN SCHOLL (	3/30)
		ANSEN (T) (8/30)			RANDY FOLAND (1	
7. Special Instructions:						
MEDICAL RESPONSE: Ambulance 3 (Day) at B						
Ambulance 4 (Day) at W						
On this incident CALCO	RD is to be used	d as a local medical ta	ictical cha	nnel if needed to cor	nmunicate with p	on-incident
resources. The comman	nd channel is the	primary channel for a	all medical	l emergencies. CALC	CORD also may b	e used for A/G
communications with no assigned tactical channe		ft. Resources assisting	g in South	n Zone division shou	ld continue to use	regularly
8.		Division/Group Co	ommunicati	on Summarv		
Function	Channel	RX Frequency N/W	RX Tone/		W TX Tone/NAC	Mode
COMMAND	2	171.5375 N	107.2		107.2	
TACTICAL	10	168.2500 N	107.2	168.2500 N	107.2	1
AIR TO GROUND	13	171.0375 N		171.0375 N		
TACTICAL	CALCORD - CH 15	156.0750 N	156.7	156.0750 N	156.7	
AIR GUARD	16	168.6250 N		168.6250 N	110.9	
9. Prepared By (Resource Un	it Leader)	Approved By (Pl	anning Sec	tion Chief)	Date	Time
GINA TREESH, RESL		PETER BUTTE	RI, PSC1		08/24/2021	1106
ICS 204 WF (1/14)		Controlled Unclassi	ified Inforr NAL	nation//Basic		Page 3 of 3

### Division/Group Assignment List (ICS 204 WF)

1. Incident Name:	. Incident Name:								
MONUMENT NORTH					Branc	h:	T	Division/Grou	0
					Diano				~
2. Operational Period:	24 HR				<b>N</b>				
Date/Time From:		Date/Time To			N	IIGHT		A/E	
08/25/2021 0700	WED	08/26/2021 070	00 1	HU					
4.		(= (= =)	Operations	Personn					
BRANCH DIREC	TOR TOGIE WIEHL	. ,			FIELI	D OPERA1	IONS	JON GLOVER (8/3	30)
DIVISION/GROUP SUPERVI		()())			PLANNING	G OPERAT	IONS	KAREN SCHOLL	(8/30)
		, , ,						RANDY FOLAND (	. ,
5.	•	Reso	urces Assigi	ned this	Period				
Strike Team / Ta		1.14/5		1		Number	D		District PT (Time
Resource Des	agnator	LWD		Leader		Persons		D Off PT./Time	Pick Up PT./Time
E-405 ENG3 ANF 314		08/27	THAD THC			5			
E-406 ENG3 CLEVELAND N ENGINE - T3 - 341	IAT'L FOREST -	08/27	JONATHAN	N POLAN	ISKY	5	WEAV	ERVILLE/1900	WILLOW CREEK/0700
E-472 ENG3 AZ 66		08/26	DANIEL M	CCARTY		4	WEAV	ERVILLE/1900	WILLOW CREEK/0700
E-179 ENG5 WILDLANDS F	IRE SERVICE	09/03	ALLAN HA	LLMAN		3	WEAV	ERVILLE/1900	WILLOW CREEK/0700
E-4 ENG6 MT ADAMS WILD	FIRE 623	08/28	PAULA HO	LTER		3	WEAV	ERVILLE/1900	WILLOW CREEK/0700
E-176 ENG6 MT ADAMS WI	LDFIRE 624	08/29	CHUCK NE	WBERR	Y	3	WEAV	ERVILLE/1900	WILLOW CREEK/0700
E-155 WTS2 SANTAQUIN F	IRE 141 (DS)	09/06	NICHOLIS	M CUMN	IINGS	2	WEAV	ERVILLE/1900	WILLOW CREEK/0700
S-19 EQD PUMPZILLA 1 (D		08/25	EMILY DR	AIN		2	WEAV	ERVILLE/1900	WILLOW CREEK/0700
E-585 EMT3	-,	09/04	SHANE OF	2ME		1			WILLOW CREEK/0700
6. Control Operations/Work	Accienter	00/04					MILLO	W BREER 1900	
-	-			Ocati		- 4			
TASK: Hold existing con Provide support to Sout			00 to DP 60	). Conti	nue to pa	atrol and	mop (	up as needed li	n Division A/E.
PURPOSE: Minimize fi	re spread to the s	south and we				o the infr	astruc	ture and other	values at risk.
END STATE: Values at	risk in Trinity Vil	lage and Bur	nt Ranch a	are prot	ected.				
7. Special Instructions:									
Resources with (DS) af	ter name work 24	4 hours, dout	ole shifts						
Safety Nash - Night Saf	fety								
On this incident CALCO	ORD is to be used	d as a local n	nedical tact	tical cha	annel if r	needed to	o com	municate with r	non-incident
resources. The comman									
communications with no assigned tactical chann		IT. Resource	s assisting	in Sout	in Zone (	division s	snould	continue to us	e regularly
8.		Division	n/Group Com	munica	tion Sumn	nany			
	Channel					-			) Mada
Function	Channel	RX Frequency	·	RX Tone		TX Frequer	•		C Mode
	5	173.6500		107.		164.812		107.2	
	9	166.7750 171.0375		107.	<u>د</u>	166.775		107.2	
AIR TO GROUND	13 CALCORD - CH 15			156.	7	156.075		156.7	
TACTICAL AIR GUARD	16	168.6250		100.	<i>'</i>	168.625		110.9	
9. Prepared By (Resource U				nnina Sa	ction Chi			Date 110.9	   Time
	III LEAUEI)		pproved By (Planning Section Chief) PETER BUTTERI						
GINA TREESH, RESL	GINA TREESH, RESL						0	8/24/2021	1106

ICS 204 WF (1/14)

1. Incident Name:						3.					
MONUMENT NORTH						Bran	ch:		Division/Grou	C	
2. Operational Period:	24 HR								NORTH		
Date/Time From: 08/25/2021 0700	WED		Date/Time To: 08/26/2021 0700	TH	ίU	I	NIGHT		CONTIN	GE	NCY
4.			0	perations F	Personn	el					
BRANCH DIRECT				-		FIE	LD OPERAT	IONS	JON GLOVER (8/	30)	
DIVISION/GROUP SUPERVIS		GIRARI	D (T) (8/30)						KAREN SCHOLL	(8/30)	
Division/Sicoli Soi Ekvik					•			10143	RANDY FOLAND	` '	
5.			Resour	ces Assign	ed this	Period			1		
Strike Team / Tas Resource Desi			LWD	I	_eader		Number Persons	Dr	op Off PT./Time	Pi	ck Up PT./Time
UNSTAFFED											
6. Control Operations/Work	Assignments	:						I			
7. Special Instructions:											
Safety Nash - Night Safe	ety										
Safety Nash - Night Safety On this incident CALCORD is to be used as a local medical tactical channel if needed to communicate with non-incident resources. The command channel is the primary channel for all medical emergencies. CALCORD also may be used for A/G communications with non-incident aircraft. Resources assisting in South Zone division should continue to use regularly assigned tactical channels.											
8.			Division/0	Group Com	municat	ion Sum	nmary				
Function	Channe	1	RX Frequency N	J/VV F	RX Tone	/NAC	TX Frequer	ncy N/	W TX Tone/NAC	;	Mode
COMMAND	2		171.5375 N		107.2	2	164.862	25 N	107.2		
TACTICAL	11		168.2375 N		107.2	2	168.237	′5 N	107.2		
AIR TO GROUND	13		171.0375 N				171.037				
TACTICAL	CALCORD -	CH 15	156.0750 N		156.		156.075		156.7		
COMMAND	5		173.6500 N		107.2		164.812	25 N	107.2	$-\bot$	
9. Prepared By (Resource Ur	nit Leader)		Approve	ed By (Plan	ning Se	ction Ch	nief)		Date	"	ime
GINA TREESH, RESL				R BUTTERI					08/24/2021	110	06
ICS 204 WF (1/14)			Controlled L	Jnclassifie	ed Infor	mation	//Basic				Page 1 of 1

1. Incident Name:						3.				
MONUMENT NORTH						Branc	h:		Division/Grou	р
2. Operational Period:	24 HR									
Date/Time From:		Date	e/Time To	:		N	light		W / Z	
08/25/2021 0700 WEI		08/26	6/2021 070	оо т	HU					
4.				Operations	Personn					
BRANCH DIRECTOR	JAKE LIVI CHRIS WE		. ,	)		FIEL	D OPERAT	FIONS	JON GLOVER (8/3	30)
DIVISION/GROUP SUPERVISOR		RFIELD-S	SMITH (8/3			PLANNIN	G OPERAT		KAREN SCHOLL RANDY FOLAND	. ,
5.	1			urces Assigr	ed this	Period		I		(1)(0,00)
Strike Team / Task Fo	orce /		11050				Number	Г – Т		[
Resource Designat	or		LWD		Leader		Persons		p Off PT./Time	Pick Up PT./Time
O-594 TFLD			09/04	ASHLEY SA			1			WEAVERVILLE/0700
O-721 TFLD			09/07	TIMOTHY E			1			WEAVERVILLE/0700
E-414.1 TFLD (T)			08/28	EDDIE BE		6	1			WEAVERVILLE/0700
E-673.1 TFLD (T)			09/03	ERIC JACK			1			WEAVERVILLE/0700
C-35 HC1 VENTANA IHC			08/26	HAROLD L			19			WEAVERVILLE/0700
C-71 HC2 FRANCO REFOREST	ATION 71		08/29	JOAN ALC			20			WEAVERVILLE/0700
E-414 ENG3 AZ-KNF 312			08/28	BOB MARK			5			WEAVERVILLE/0700
E-505 ENG3 GREY WOLF			08/30	JEFF CAM	PBELL		4	WEAV	ERVILLE/1900	WEAVERVILLE/0700
E-673 ENG3 ENGINE SACRAMI	ENTO DIST	RICT	09/03	HUGO ERH	HEWAYN		4	WEAV	ERVILLE/1900	WEAVERVILLE/0700
E-179 ENG5 WILDLANDS FIRE S	SERVICE		08/27	CHASE RC	W		3	WEAV	ERVILLE/1900	WEAVERVILLE/0700
E-181 ENG6 BIRDDOG FIRE 627	7		09/07	DAVID CAV	/ANAUG	Н	3	WEAV	ERVILLE/1900	WEAVERVILLE/0700
E-520 ENG6 UT-SWS - E663			08/27	HEBER HE	YDER		3	WEAV	ERVILLE/1900	WEAVERVILLE/0700
E-484 DOZ2			09/07	BARRY BR	OWN IN	С	2	WEAV	ERVILLE/1900	WEAVERVILLE/0700
E-629 DOZ2 ROWBERRY DOZE	R		09/06	CALEB RC	OWBERR	Y	2	WEAV	ERVILLE/1900	WEAVERVILLE/0700
E-50 SKG1 SOFT TRACK ATTAC	CK 50 (DS)		08/31	JEREMY N	ELSON		1	WEAV	ERVILLE/1900	WEAVERVILLE/0700
E-80 WTT1 ROCK CREEK (24 H	R)		09/02	GREG VAV	VSER		2	WEAV	ERVILLE/1900	WEAVERVILLE/0700
E-21 WTS2 CATTLE LACK RANG	CH (DS)		08/30	EUGENE G	GRAHAM		2	WEAV	ERVILLE/1900	WEAVERVILLE/0700
E-22 WTS2 CATTLE LACK RANG	СН		09/04	RANDY HC	DRN		1	WEAV	ERVILLE/1900	WEAVERVILLE/0700
S-21 EQD PUMPZILLA 2 TRINIT	Y DAY (DS)		11/03	WALT MAL	GINNISS	6	2	WEAV	ERVILLE/1900	WEAVERVILLE/0700
•										
8.				n/Group Com	municat		-			
Function	Channel		Frequency		RX Tone		TX Frequer			C Mode
	2		171.5375		107.		164.862		107.2	
TACTICAL	10 CALCHORE		168.2500 156.0750		107. 156.		168.250		107.2	
AIR GUARD			168.6250		100.	<u>'</u>	168.62		110.9	
9. Prepared By (Resource Unit L	-			ved By (Plar	nning Se	ction Chi			Date	 Time
	,			, <u>, , , , , , , , , , , , , , , , , , </u>	330		,		-	
ICS 204 WF (1/14)		C	ontrolled	l Unclassifi	ed Info	mation//	Basic			Page 1 of 2

1. Incident Name:			Unclassing		3.				
MONUMENT NORTH					Branch	h:		Division/Grou	p
2. Operational Period:	24 HR								
Date/Time From: 08/25/2021 0700 WE		Date/Time To: 8/26/2021 070		HU	Ν	IGHT		W/Z	
4.			Operations I	Personn	el				
BRANCH DIRECTOR		. ,			FIELD	D OPERAT	IONS	JON GLOVER (8/	30)
		.,.,	0)						(0/20)
DIVISION/GROUP SUPERVISOF	JULIE PODANY	•	0)		PLANNIN	J OPERAI	IUNS	KAREN SCHOLL RANDY FOLAND	. ,
5.		Resou	irces Assign	ed this	Period	-			-
Strike Team / Task F Resource Designa		LWD		Leader		Number Persons	Dro	op Off PT./Time	Pick Up PT./Time
O-418.111 SOF2		08/30	TOM NASH	l		1	WEA	VERVILLE/1900	WEAVERVILLE/0700
O-93 RES REMS 2		08/31	BENNETT/I		ERY/WE	4	WEA	VERVILLE/1900	WEAVERVILLE/0700
O-677 EMTF EMT4		09/04	WEDGE W		)	1	WEA	VERVILLE/1900	WEAVERVILLE/0700
6. Control Operations/Work Ass	ignments:	1	I			1	1		I
Division W/Z. Provide supp PURPOSE: Minimize fire s END STATE: Keep fire spr 7. Special Instructions:	pread to the so	uth and wes	st while red	ducing				Ū	values at risk.
Resources with (DS) after	name work 24 k	oure doub	lo chifte						
Safety Nash - Night Safety									
Salety Nash - Night Salety									
On this incident CALCORE resources. The command communications with non-i assigned tactical channels	channel is the p ncident aircraft.	rimary char	nnel for all	medica	al emerge	encies. C	CALC	ORD also may	be used for A/G
8.		Division	/Group Com	municat	ion Summ	nary		-	
Function		RX Frequency		RX Tone		TX Frequer	,		C Mode
COMMAND	2	171.5375 N		107.		164.862		107.2	
TACTICAL	10	168.2500 N		107.		168.250		107.2	
TACTICAL	CALCHORD	156.0750 N		156.	1	156.075		156.7	
AIR GUARD	16	168.6250 N				168.625		110.9	
9. Prepared By (Resource Unit L	.eader)	Approv	ved By (Plan	ining Se	ction Chie	et)		Date	Time
ICS 204 WF (1/14)		Controlled	Unclassifie FINA		mation//	Basic			Page 2 of 2

### ASSIGNMENT LIST (ICS 204 WF)

CONTROLLED UNCLASSIFIED

		<u>ASS</u>	IGNMEN		(ICS 204	<u>∔ WF)</u>		LED UNCLASSIFIED
1. Incident Name:			2. Operation	nal Period:			3. Branch	Division
Monum	ent Fire							
South	Zone		Date From:	08/25/21	Date To:	08/26/21	20	DD
			Time From:	0700	Time To:	0700		
4. Operations Person	nel:						Page 1 of 1	Delta-Delta
Operations Section Chief:	ndy Turner				Night Ops:	Steven Ward		
Branch Director:	lark Terran / Rol	pert Rey	nolds (T)		Branch Safety:	Jason Solak	/ Dave Cradd	lock
Division/Group Supervisor:	lint Swensen				Air Attack:			
5. Resources Assigned	:	**	Resources E	Below in Bol	d are 12 Hou	r **		
Resource Identifier	ALS	LWD	Lea	ader	Personnel	Request #	Hours	Reporting Location
STA LAC 1135A			EDWARD	FOSTER	21	E-10242	0700-0700	DP21
T/F XIM 6110			ALEX	SILVA	21	E-10245	0700-0700	DP21
ENG PVT								DP21
ENG PVT								DP21
STG							0700-0700	DP21
DOZ PVT E-10259 DIRE	CT		KEVIN	N FOX	2	E-10259	0700-0700	DP21
DOZ							0700-0700	DP21
W/T PVT E-10126 BUR	TON		LARRY	BURTON	1	E-10126	1900-0700	DP21
W/T PVT E-10130 H2O			GARRETT	MCINNIS	2	E-10130	0700-0700	DP21
W/T PVT E-10132 GREE	R		IRA G	REER	2	E-10132	0700-0700	DP21
W/T PVT E-10283 SIER	RA		RICK AN	DERSON	1	E-10283	1900-0700	DP21
W/T PVT E-10450 AMEF	RICAN		VINCEN	T REALI	2	E-10450	0700-0700	DP21
MAST PVT E-10368 JO	HNS		VIRGIL	JOHNS	1	E-10368	0700-1900	DP21
MAST PVT E-10454 BR	AD		MARK ES	CALERA	2	E-10454	0700-1900	DP21
FALM PVT TREEWORX					1	O-10136	0700-1900	DP21
FALM PVT GARTH FOS	STER				1	O-10140	0700-1900	DP21
FALM PVT CAL VEG			DEREK S	TANDLEE		O-10357	0700-1900	DP21
REMS 7 HIGH PRIORIT	Y				1	O-10035	0700-1900	DP21
6. Work Assignments:	I							
Mop up 200 ft. in from co	ontrol lines.			$\langle \rangle$				
Fall hazard trees that thr	eaten control line	s.						
Hold fire within planned	controlled lines.							
7. Special Instructions:								
Tactical Patrol around str	uctures on Dutch	Creek I	Road and Re	d Hill Road				
REAF Dillion Sheedy and	d ARCH Joe Stol	es will l	be working in	Branch 20 D	ivision DD.			
For emergancy fueling p	lease work with y	our divis	sion to contac	t monument f	ueling on con	nmand.		
8. Communications								
Name	Ch	F	unction	Rx Freq	Rx Tone	Tx Freq	Tx Tone	Notes
CDF C2	1	CC	OMMAND	151.2650	103.5 (T8)	159.3300	151.4 (T14)	
VFIRE 22	3	T/	ACTICAL	154.2650N	156.7 (T6)	154.2650N	156.7 (T6)	
CDF T25	14	AIR T	O GROUND	159.2775	192.8 (T16)	159.2775	192.8 (T16)	A/G TACTICAL
CALCORD	15	M	IEDICAL	156.0750N	156.7 (T6)	156.0750N	156.7 (T6)	MEDICAL COORDINATION
GUARD 23	16	Al	RGUARD	168.6250N		168.6250N	110.9 (T1)	EMERGENCY USE ONLY
9. Prepared by: Name:	ко	Neil			RESL			
						Signature:		
ICS 204			Date/Time:	8/24/2021	2200		Per	sonnel Count: 58
NIMS IAP						CON		SIFIED INFORMATION//BASI

#### CONTROLLED UNCLASSIFIED INFORMATION//BASIC ASSIGNMENT LIST (ICS 204 WF) 1. Incident Name: 2. Operational Period: 3. Branch Division Monument Fire South Zone 20 Date From: 08/25/21 Date To: 08/26/21 HH Time To: Time From: 0700 0700 Hotel-Hotel 4. Operations Personnel: Page 1 of 2 Operations Section Chief: Andy Turner Night Ops: Steven Ward Branch Director: Mark Terran / Robert Reynolds (T) Branch Safety: Jason Solak / Dave Craddock Division/Group Supervisor: Ryan Pack / Darrell Johnson (T) Air Attack 5. Resources Assigned: \*\* Resources Below in Bold are 12 Hour \*\* **Resource Identifier** ALS Personnel LWD Leader Request # Hours Reporting Location STC 0700-0700 DC FIRE STATION STC 0700-0700 DC FIRE STATION T/F XAL 2020 **KENT CARLEN** 16 E-10224 0700-0700 DC FIRE STATION T/F XTR 3286 COLBERT DC FIRE STATION E-10197 0700-0700 STG SHU 9240G CNA MASON CHENOWITH 38 C-10006 0700-0700 DC FIRE STATION STG 0700-0700 DC FIRE STATION STG 0700-0700 DC FIRE STATION **STL DOZ 9360L** MIKE GRISEDALE 0700-1900 **DC FIRE STATION** 6 E-10200 DOZ SHU 2440 AARON FLOURNOY 4 E-10204 0700-0700 DC FIRE STATION DOZ PVT E-10093 SGS ERIC HEFTE 1 E-10093 0700-1900 DC FIRE STATION DOZ PVT E-10095 MN MILLER LELLO MARTINEZ 2 F-10095 0700-0700 DC FIRE STATION 1 DOZ PVT E-10101 MORRIS MATTHEW CRIPPEN E-10101 0700-0700 DC FIRE STATION DOZ PVT E-10102 CHUCK FRY CHUCK FRY 2 E-10102 0700-0700 DC FIRE STATION 2 DOZ PVT E-10103 MEEKER E-10103 0700-0700 JONATHAN MEEKER DC FIRE STATION DOZ PVT E-10105 PHELAN JAROD WELLS 1 E-10105 0700-1900 DC FIRE STATION 2 W/T PVT E-10115 GRISWOLD GARY GRISWOLD E-10115 0700-0700 DC FIRE STATION W/T PVT E-10119 CLASS 1 DARRIN ENOCH 2 E-10119 0700-0700 DC FIRE STATION W/T PVT E-10122 FIRE WATER DANA CLEER 1 E-10122 0700-1900 **DC FIRE STATION** 6. Work Assignments: Fall hazard trees that threaten control lines. Mop up 100 ft. in from control lines. Hold fire within established control lines. Mop up only to the extent necessary to minimize the likelihood of an escape and to secure around structures. 7. Special Instructions: For emergancy fueling please work with your division to contact monument fueling on command.

8. Communications							
Name	Ch	Function	Rx Freq	Rx Tone	Tx Freq	Tx Tone	Notes
CDF C2	1	COMMAND	151.2650	103.5 (T8)	159.3300	151.4 (T14)	
VFIRE 23	4	TACTICAL	154.2950N	156.7 (T6)	154.2950N	156.7 (T6)	
CDF T25	14	AIR TO GROUND	159.2775	192.8 (T16)	159.2775	192.8 (T16)	A/G TACTICAL
CALCORD	15	MEDICAL	156.0750N	156.7 (T6)	156.0750N	156.7 (T6)	MEDICAL COORDINATION
GUARD 23	16	AIRGUARD	168.6250N		168.6250N	110.9 (T1)	EMERGENCY USE ONLY
9. Prepared by: Name:	K O'Ne	eil		RESL			
					Signature:		
ICS 204		Date/Time:	8/24/2021	2200		Per	rsonnel Count: 78
NIMS IAP					CONT		

			ASSIGNME	NT LIST	<u>(ICS 204</u>	<u>4 WF)</u>		LED UNCLASSIFIED
1. Incident Name:			2. Operat	onal Period:			3. Branch	Division
	nent Fire th Zone		Date From	n: 08/25/21	Date To:	08/26/21	20	нн
			Time Fron	n: 0700	Time To:	0700		
4. Operations Perso	nnel:						Page 2 of 2	Hotel-Hotel
Operations Section Chief:	Andy Turner	•			Night Ops:	Steven Ward	I	
Branch Director:	Mark Terran	/ Robe	ert Reynolds (T)		Branch Safety:	Jason Solak	/ Dave Crado	lock
Division/Group Supervisor:	Ryan Pack /	Darrel	l Johnson (T)		Air Attack:			
5. Resources Assigne	d:		** Resources	s Below in Bol	d are 12 Hou	r **		
Resource Identifier		ALS	LWD L	eader	Personnel	Request #	Hours	Reporting Location
W/T PVT E-10128 ON	SITE		RICK	WALTON	1	E-10128	0700-1900	DC FIRE STATION
W/T PVT E-10129 GAS	SAWAY		JULI	O LOPEZ	2	E-10129	0700-0700	DC FIRE STATION
W/T PVT E-10133 PAN	KEY		CHAE	PANKEY	2	E-10133	0700-0700	DC FIRE STATION
W/T PVT E-10274 War	nky		MARK	WARNKY	1	E-10274	0700-1900	DC FIRE STATION
W/T PVT E-10285 SAG	ε		KAELU	N KARMEN	2	E-10285	0700-0700	DC FIRE STATION
MAST PVT E-10357 R	JW		WAD	E FIELDS	1	E-10357	0700-1900	DC FIRE STATIO
MAST PVT E-10366 H	2AO LLC		HAYD	EN OILAR	1	E-10366	0700-1900	DC FIRE STATIO
FALM PVT HUGHES					2	0-10359	0700-1900	DC FIRE STATIO
FALM							0700-1900	DC FIRE STATION
FALM							0700-1900	DC FIRE STATION
FALM							0700-1900	DC FIRE STATION
REMS 2 HIGH PRIORI	ТҮ				1	O-10035	0700-1900	DC FIRE STATION
				1				
<b></b>								
6. Work Assignments								
Construct control lines	•		).					
Insert hose lay to suppo	•	ation.						
Mop up 300 ft from con								
Back haul trash and ex		S.						
7. Special Instructions								
For emergancy fueling	please work v	with yo	ur division to cont	act monument f	ueling on con	nmand.		
Communications								
8. Communications			Europhie in	Dv 5	Dy Terra	Ty	Ty Terra	Niata -
		Ch	Function	Rx Freq	Rx Tone	Tx Freq	Tx Tone	Notes
CDF C2		1	COMMAND	151.2650	103.5 (T8)	159.3300	151.4 (T14)	
		4		154.2950N	156.7 (T6)	154.2950N	156.7 (T6)	
		14	<b>AIR TO GROUN</b>	D 159.2775	192.8 (T16)	159.2775	192.8 (T16)	A/G TACTICAL
CDF T25								
CDF T25 CALCORD		15	MEDICAL	156.0750N	156.7 (T6)	156.0750N	156.7 (T6)	MEDICAL COORDINATIC
VFIRE 23 CDF T25 CALCORD GUARD 23		15 16	MEDICAL AIRGUARD		156.7 (T6)	156.0750N 168.6250N	156.7 (T6) 110.9 (T1)	MEDICAL COORDINATIO
CDF T25 CALCORD	:	15	MEDICAL AIRGUARD	156.0750N		168.6250N	1	
CDF T25 CALCORD GUARD 23	 :	15 16	MEDICAL AIRGUARD eil	156.0750N	156.7 (T6)		1	

ASS				IGNMENT LIST (ICS 204 WF)			CONTROLLED UNCLASSIFIED INFORMATION//BASIC		
1. Incident Name:			2. Operational Period:				3. Branch	Division	
Monur	nent Fire								
Sou	th Zone			Date From: 08/25/21		Date To:	08/26/21	30	NN
				Time From:	0700	Time To:	0700		
4. Operations Perso	onnel:							Page 1 of 2	November-November
Operations Section Chief:	Andy Turner	•				Night Ops:	Steven Ward	. <u></u>	
Branch Director:	oveles	ss (T) Branch Safety: Dave Mo			Dave Morris	ison			
Division/Group Supervisor:	John Capen					Air Attack:			
5. Resources Assigne	ed:		**	Resources E	Below in Bol	d are 12 Hou	r **		
Resource Identifier		ALS	LWD	Lea	ader	Personnel	Request #	Hours	Reporting Location
STC HUU 9121C				DRIGG	S, IVAN	16	E-10180	0700-0700	HWY 3 X CARR CREEK
STC								0700-0700	HWY 3 X CARR CREEK
T/F XLF 1341				JIM UNDERWOOD		17	E-10355	0700-0700	HWY 3 X CARR CREEK
ENG MDC 1				STEVE F	INNERY	3	E-10376	0700-1900	HWY 3 X CARR CREEK
ENG-OR-IFC				CASEY	BROWN	3	E-10392	0700-1900	HWY 3 X CARR CREEK
STG LNU 9147G				JOSH	I LAW	36	C-10012	0700-0700	HWY 3 X CARR CREEK
STG								0700-0700	HWY 3 X CARR CREEK
STG								0700-0700	HWY 3 X CARR CREEK
STG								0700-0700	HWY 3 X CARR CREEK
CRW LNU DELTA 3				JASE IN	IDREBO	15	C-10010	0700-0700	HWY 3 X CARR CREEK
CRW								0700-0700	HWY 3 X CARR CREEK
CRW								0700-0700	HWY 3 X CARR CREEK
CRW								0700-0700	HWY 3 X CARR CREEK
DOZ PVT E-10091 NO	RTH			MIKE S	ALTERS	4	E-10091	0700-0700	HWY 3 X CARR CREEK
DOZ PVT E-10094 MA	RSH			DAN N	IARSH	4	E-10094	0700-0700	HWY 3 X CARR CREEK
DOZ PVT E-10100 SIE	RRAVILLE			CHASE	HAUBER	3	E-10100	0700-0700	HWY 3 X CARR CREEK
W/T PVT E-10004 WA	TER			MICHAEL	SISSON	1	E-10004	0700-1900	HWY 3 X CARR CREEK
W/T PVT E-10125 JOH	INSON			KEN JO	HNSON	2	E-10125	0700-0700	HWY 3 X CARR CREEK
6. Work Assignments	:							•	
Construct control lines	as direct as p	ossible	Э.		$\langle \rangle$				
Prepare indirect contro	I lines for pos	sible fi	ring op	erations.					
Fall hazard trees and ti	rees that threa	aten co	ntrol lir	nes.	•				
Mop up 100 ft. in from	control lines.								
7. Special Instruction	s:								
For emergancy fueling	please work v	with yo	ur divis	ion to contac	t monument	fueling on cor	nmand.		
REAF Cynthia Armentr									
8. Communications									
Name		Ch	F	unction	Rx Freq	Rx Tone	Tx Freq	Tx Tone	Notes
CDF C2		1	CC	DMMAND	151.2650	103.5 (T8)	159.3300	151.4 (T14)	
		5	т/		154 2725N	156 7 (T6)	154 2725N	156 7 (T6)	

#### VFIRE 24 5 TACTICAL 154.2725N 156.7 (T6) 154.2725N 156.7 (T6) CDF T25 AIR TO GROUND 14 159.2775 192.8 (T16) 159.2775 192.8 (T16) A/G TACTICAL CALCORD 15 MEDICAL 156.0750N 156.7 (T6) 156.0750N 156.7 (T6) MEDICAL COORDINATION GUARD 23 16 AIRGUARD 168.6250N 168.6250N 110.9 (T1) EMERGENCY USE ONLY 9. Prepared by: Name: K O'Neil RESL

			Signature:		
ICS 204	Date/Time: 8/24/2021	2200		Personnel Count:	104
NIMS IAP			C		

ASS 1. Incident Name:				2. Operatio	nal Period:			3. Branch	Division
Monument Fire South Zone								J. Dranen	Division
				Date From:	08/25/21	Date To:	08/26/21	30	NN
			Time From:	0700	Time To:	0700			
4. Operations Personnel:					0100		0100	Page 2 of 2	November-Novembe
	1					Night Ops:	Steven Ward		November-Novembe
Operations Section Chief: Andy Turner Branch Director: Rick Valles / Jeff Loveless (T)							Dave Morriso		
Division/Group Supervisor:		Jen Lo	Jveles	5(1)		Air Attack:	Dave Morriso		
			**	Dessuress	Palaw in Pal	d are 12 Hou	**		
5. Resources Assign		AL C				Personnel		Llaura	Departing Leasting
Resource Identifier		ALS	LWD				Request #	Hours	Reporting Location
W/T PVT E-10127 CL							E-10127	0700-0700	HWY 3 X CARR CREEP
W/T PVT E-10201 WE	-				NELLS	1	E-10201	0700-0700	HWY 3 X CARR CREEP
MAST PVT E-10155 E				NICK	BUNDY	1	E-10155	0700-1900	HWY 3 X CARR CREE
MAST PVT E-10356 F	(JW					1	E-10356	0700-1900	HWY 3 X CARR CREEP
HEQB								0700-0700	HWY 3 X CARR CREEK
HEQB								0700-0700	HWY 3 X CARR CREEP
FALM PVT HIGH SIEI						2	O-10356	0700-1900	HWY 3 X CARR CREE
FALM PVT CTS VEN	URES					2	O-10358	0700-1900	HWY 3 X CARR CREE
REMS 1 MONRONGO	)			BEN 🖻	RONE	4	O-10033.1	0700-0700	HWY 3 X CARR CREEP
6. Work Assignments	; ;								
Construct control lines		ossible		Ť					
Prepare indirect contro	•			erations.					
Fall hazard trees and t	-								
Mop up 100 ft. in from									
7. Special Instruction									
For emergancy fueling		ith voi	ır divisi	ion to contac	t monument t	iuelina on con	nmand		
REAF Cynthia Arment	-	-				-			
			NORCS V		ig in Dianon (		ν.		
8. Communications									
Name		Ch	F	unction	Rx Freq	Rx Tone	Tx Freq	Tx Tone	Notes
CDF C2		1		MMAND	151.2650	103.5 (T8)	159.3300	151.4 (T14)	
VFIRE 24		5		CTICAL	154.2725N	156.7 (T6)	154.2725N	156.7 (T6)	
CDF T25		14			159.2775	192.8 (T16)	159.2775	192.8 (T16)	A/G TACTICAL
CALCORD		14		EDICAL	156.0750N	156.7 (T6)	156.0750N	156.7 (T6)	
									MEDICAL COORDINATION
GUARD 23		16		RGUARD	168.6250N		168.6250N	110.9 (T1)	EMERGENCY USE ONLY
9. Prepared by: Name	<b>)</b> :	K O'N	ell			RESL			
ICS 204	1			Date/Time:		2200	Signature:		rsonnel Count: 12

1. Incident Name:			2. Operational Period:			3. Branch	Division
Monument Fire South Zone	)		Date From: 08/25/21 Time From: 0700	Date To: Time To:	08/26/21 0700	30	RR
4. Operations Personnel:						Page 1 of 3	Romeo-Romeo
Operations Section Chief: Andy Turn	er			Night Ops:	Steven Ward	1	
Branch Director: Rick Valle		oveles	s (T)	Branch Safety:	Dave Morris	on	
Division/Group Supervisor: Travis Pet	erson (T)			Air Attack:			
5. Resources Assigned:		**	Resources Below in Bol	d are 12 Hou	r **		
Resource Identifier	ALS	LWD	Leader	Personnel	Request #	Hours	Reporting Location
STA OES 4804A			TAYLOR, JEFF	18	E-10243	0700-0700	DP 34
STA						0700-0700	DP 34
STC SHU 9242C			TIM WHITEHURST	16	E-10183	0700-0700	DP 34
STC OES 6808C			STEVE KEAN	19	E-10250	0700-0700	DP 34
STC						0700-0700	DP 34
STC						0700-0700	DP 34
STC						0700-0700	DP 34
ENG PVT NM 805			BRETT BOWER	1	E-10307	0700-0700	DP 34
ENG XTR HYF 3161			LEROY	2	E-10350	0700-0700	DP 34
ENG PVT B-61			NICK OPAHUANG	3	E-10390	0700-1900	DP 34
STG BDU 9351G			JOSEPH HATCH	32	C-10004	0700-0700	DP 34
STG						0700-0700	DP 34
STG						0700-0700	DP 34
DOZ NEU 2340			KATY MCMANUS	2	E-10164	0700-0700	DP 34
DOZ MEU 1142			ADAM PETERS	2	E-10203	0700-0700	DP 34
DOZ PVT E-10092 HERTZIG			DON CALDWELL	2	E-10092	0700-0700	DP 34
DOZ PVT E-10097 JOHNSON			MATT JOHNSON	2	E-10097	0700-0700	DP 34
DOZ PVT E-10098 EJ PIOLIT			EDWARD PONTE	2	E-10098	0700-0700	DP 34

#### 7. Special Instructions:

For emergancy fueling please work with your division to contact monument fueling on command. REAF Dillion Sheedy and REAF Andrew Christie will be working in Branch 30 Division RR.

CALCORD GUARD 23	15 16	MEDICAL AIRGUARD	156.0750N 168.6250N	156.7 (T6)	156.0750N 168.6250N	156.7 (T6) 110.9 (T1)	MEDICAL COORDINATION
CDF T25		AIR TO GROUND	159.2775	192.8 (T16)		192.8 (T16)	A/G TACTICAL
CDF T26	6	TACTICAL	159.2925N	192.8 (T16)	159.2925N	192.8 (T16)	
CDF C2	1	COMMAND	151.2650	103.5 (T8)	159.3300	151.4 (T14)	
Name	Ch	Function	Rx Freq	Rx Tone	Tx Freq	Tx Tone	Notes

1. Incident Name:			2. Operatio	nal Period:			3. Branch	Division
Monument Fire South Zone			Date From: Time From:	08/25/21 0700	Date To: Time To:	08/26/21 0700	30	RR
4. Operations Personnel:							Page 2 of 3	Romeo-Romeo
Operations Section Chief: Andy Turn	er				Night Ops:	Steven Ward		
Branch Director: Rick Valles		oveless	; (T)			Dave Morris		
Division/Group Supervisor: Travis Pete			(-)		Air Attack:			
5. Resources Assigned:			Resources I	Below in Bol	d are 12 Hou	r **		
Resource Identifier	ALS	LWD		ader	Personnel	Request #	Hours	Reporting Location
DOZ PVT E-10104 A&CC				MOORE	2	E-10104	0700-0700	DP 34
DOZ PVT E-10106 K5 RANCH				KLAUER	2	E-10106	0700-0700	DP 34
DOZ PVT E-10107 K5 RANCH				HGILS	2	E-10107	0700-0700	DP 34
DOZ PVT E-10174 COTTON			MIKE S	TAHEL	2	E-10174	0700-0700	DP 34
DOZ PVT E-10260 STRIKE				CHAVEZ	2	E-10260	0700-1900	DP 34
DOZ PVT E-10261 STRIKE			WES	CURL	1	E-10261	0700-1900	DP 34
DOZ PVT 73 SHASTA				TRIEFF	1	E-10305	0700-1900	DP 34
W/T - HYF 3141				ROY	2	E-10349	0700-0700	DP 34
W/T PVT E-10006 BURGESS				URGESS	1	E-10006	0700-0700	DP 34
W/T PVT E-10116 5 STAR				NNETT		E-10116	0700-0700	DP 34
W/T PVT E-10118 DUNLAP				POLE	1	E-10118	0700-1900	DP 34
W/T PVT E-10120 CLASS 1				ARELLO	1	E-10120	1900-0700	DP 34
W/T PVT E-10276 D&G				BROCK		E-10276	0700-0700	DP 34
W/T PVT E-10281 CONCRETE				THEAD	2	E-10281	0700-0700	DP 34
MAST PVT E-10437 SUNRISE				WILLIAMS	2	E-10437	0700-0700	DP 34
MAST PVT E-10455 FIGAS				FIGAS	1	E-10455	0700-1900	DP 34
				UROCHER	1	O-10137	0700-1900	DP 34
FALM PVT BUNDY'S						O-10139	0700-1900	DP 34
6. Work Assignments: Construct control lines as direct as Mop up 100 ft. in from control lines Prepare indirect control lines for po Insert hose lay to support firing op 7. Special Instructions: For emergancy fueling please wor	s. ossible fineration. k with yo	ring ope	on to contac		-			
REAF Dillion Sheedy and REAF A 8. Communications				-	1		Ty Topo	Notos
Name CDF C2	Ch 1		unction MMAND	Rx Freq 151.2650	Rx Tone 103.5 (T8)	Tx Freq 159.3300	Tx Tone 151.4 (T14)	Notes
CDF T26	6			159.2925N	192.8 (T16)	159.2925N	192.8 (T16)	
CDF T25	14			159.2775	192.8 (T16)	159.2775	192.8 (T16)	A/G TACTICAL
	15	-		156.0750N	156.7 (T6)	156.0750N	156.7 (T6)	MEDICAL COORDINATIC
GUARD 23	16 K O'N		GUARD	168.6250N	RESL	168.6250N	110.9 (T1)	EMERGENCY USE ONLY
	K ()'N	ell			RESI			
9. Prepared by: Name:	NON					Signature:		

	ļ	ASS	IGNMEN	IT LIST	(ICS 204	4 WF)		LED UNCLASSIFIED RMATION//BASIC
1. Incident Name:			2. Operation	nal Period:			3. Branch	Division
Monument Fire South Zone			Date From: Time From:	08/25/21 0700	Date To: Time To:	08/26/21 0700	30	RR
4. Operations Personnel:							Page 3 of 3	Romeo-Romeo
Operations Section Chief: Andy Turne	r				Night Ops:	Steven Ward	l	
Branch Director: Rick Valles	/ Jeff L	oveles	s (T)		Branch Safety:	Dave Morris	on	
Division/Group Supervisor: Travis Peter	son (T)				Air Attack:			
5. Resources Assigned:		**	Resources E	Below in Bol	d are 12 Hou	r **		
Resource Identifier	ALS	LWD	Lea	ader	Personnel	Request #	Hours	Reporting Location
FALM PVT CAL VEG					1	O-10360	0700-1900	DP 34
REMS 5 HIGH PRIORITY					1	O-10035	0700-1900	DP 34
6. Work Assignments: Construct control lines as direct as p Mop up 100 ft. in from control lines. Prepare indirect control lines for pos Insert hose lay to support firing oper 7. Special Instructions:	sible fir ation.	ing op						
For emergancy fueling please work REAF Dillion Sheedy and REAF And	-				-			
8. Communications								
Name	Ch	F	unction	Rx Freq	Rx Tone	Tx Freq	Tx Tone	Notes
CDF C2	1		OMMAND	151.2650	103.5 (T8)	159.3300	151.4 (T14)	
CDF T26	6		ACTICAL	159.2925N	192.8 (T16)	159.2925N	192.8 (T16)	
CDF T25	14		O GROUND	159.2775	192.8 (T16)	159.2775	192.8 (T16)	A/G TACTICAL
CALCORD	15		EDICAL	156.0750N	156.7 (T6)	156.0750N	156.7 (T6)	MEDICAL COORDINATION
GUARD 23	16		RGUARD	168.6250N		168.6250N	110.9 (T1)	EMERGENCY USE ONLY
9. Prepared by: Name:	K O'N				RESL	I		
ICS 204			Date/Time:	8/21/2021	2200	Signature:	Do	rsonnel Count: 2
NIMS IAP				0/24/2021	2200	CON		

#### **ASSIGNMENT LIST (ICS 204 WF)**

CONTROLLED UNCLASSIFIED INFORMATION//BASIC

			100			(165 204	• • • • • •		RMATION//BASIC
1. Incident Name:				2. Operation	nal Period:			3. Branch	Division
	ment Fire Ith Zone			Date From: Time From:	08/25/21 0700	Date To: Time To:	08/26/21 0700	South Cont.	
4. Operations Perso	onnel:							Page 1 of 2	
Operations Section Chief:						Night Ops:	Steven Ward		
	Bryan Farrell					Branch Safety:			
Division/Group Supervisor:	-	ו (T)				Air Attack:			
5. Resources Assigned	· · ·		**	Resources E	Below in Bol	d are 12 Hou	r **		
Resource Identifier		ALS	LWD	Lea	ader	Personnel	Request #	Hours	Reporting Location
ENG J3 CONTRACTI	NG	_		SHAWN	MODICA	3	E-10308	0700-1900	ICP
STG								0700-0700	ICP
DOZ PVT E-10090 T 8	S			SEBASTIAN	MAYNARD	2	E-10090	0700-0700	ICP
DOZ PVT E-10099 ML					MULLER	2	E-10099	0700-0700	ICP
DOZ PVT E-10108 SA				CARMEN		4	E-10108	0700-0700	ICP
DOZ PVT E-10109 PE					LUST	2	E-10109	0700-0700	ICP
DOZ PVT E-10100 LEV					LEWIS	2	E-10110	0700-0700	ICP
DOZ PVT E-10111 HE					HERMAN	3	E-10111	0700-0700	ICP
DOZ PVT E-10112 DA					D DAVIS	1	E-10112	0700-1900	ICP
DOZ PVT E-10113 GC					LTERMANN	3	E-10112	0700-0700	ICP
DOZ PVT E-10438 PA					HATHAWAY	3	E-10438	0700-0700	ICP
DOZ PVT E-10440 SU					/ILLIAMS	2	E-10440	0700-0700	ICP
W/T PVT E-10005 JOI					GURROLA	1	E-10005	0700-1900	ICP
W/T PVT E-10131 PAL		~			MIRANDA	1	E-10131	0700-1900	ICP
W/T PVT E-10289 Act					CATTANEO	1	E-10289	0700-1900	ICP
MAST PVT E-10156 S						1	E-10156	0700-1900	ICP
MAST PVT E-10157 U					REDCORN	2	E-10157	0700-0700	ICP
MAST PVT E-10158 C					KELLY	1	E-10158	0700-1900	ICP
6. Work Assignments				BAILE			2 10100	0100 1000	
Continue indirect line of Construct contingency Fall hazard trees that t 7. Special Instruction	line where requ	iired.	ents.				·		
8. Communications									
Name		Ch	F	unction	Rx Freq	Rx Tone	Tx Freq	Tx Tone	Notes
CDF C2		1		DMMAND	151.2650	103.5 (T8)	159.3300	151.4 (T14)	
CDF T27		7	T Α	ACTICAL	159.3075N	192.8 (T16)	159.3075N	192.8 (T16)	
CDF T25		14		O GROUND	159.2775	192.8 (T16)	159.2775	192.8 (T16)	A/G TACTICAL
CALCORD		15	M	EDICAL	156.0750N	156.7 (T6)	156.0750N	156.7 (T6)	MEDICAL COORDINATION
GUARD 23		16	AIF	RGUARD	168.6250N		168.6250N	110.9 (T1)	EMERGENCY USE ONLY
9. Prepared by: Name	):	K O'N	eil			RESL	Signature:		
ICS 204				Date/Time:	8/24/2021	2200		Pe	rsonnel Count: 34
NIMS IAP							CON	ROLLED UNCLAS	

#### CONTROLLED UNCLASSIFIED INFORMATION//BASIC ASSIGNMENT LIST (ICS 204 WF) 3. Branch 2. Operational Period: 1. Incident Name: Division **Monument Fire** South South Zone Date From: 08/25/21 Date To: 08/26/21 Cont. Time From: 0700 Time To: 0700 4. **Operations Personnel:** Page 2 of 2 Operations Section Chief: Andy Turner Night Ops: Steven Ward Branch Director: Bryan Farrell Branch Safety: Division/Group Supervisor: Levi Randolph (T) Air Attack: 5. Resources Assigned: \*\* Resources Below in Bold are 12 Hour \*\* **Resource Identifier** ALS LWD Leader Personnel Request # Hours Reporting Location MAST PVT E-10159 OROVILLE DANIEL KELLY 1 E-10159 0700-1900 ICP MAST PVT E-10161 SISKIYOU 2 0700-1900 ICP **DENNIS LANGE** E-10161 MAST PVT E-10162 RUBINI DOMINIC RUBINI 1 E-10162 0700-1900 ICP EXC PVT E-10446 TWO BRO'S **STEVE CLARK** E-10446 0700-1900 ICP **EXC PVT E10484 WALBERG BRIAN BELOIT** ICP 1 E-10484 0700-1900 GRD 0700-1900 ICP CHIP PVT E-10485 BUNDY JUSTIN GARRET 2 E-10485 0700-1900 ICP CHIP PVT E-10486 BUNDY JEFF BAKER 1 E-10486 0700-1900 ICP 2 FALM PVT E-10138 KLEE TREE JASON KLEE E-10138 ICP 0700-1900 **HEQB POBURKO JASON POBURKO** 1 0700-1900 ICP **HEQB HUGHES** 0700-1900 ICP **HEQB WASHBURN** JED WASHBURN 1 O-10164 0700-1900 ICP 6. Work Assignments: Continue indirect line construction improvements. Construct contingency line where required. Fall hazard trees that threaten control lines. 7. Special Instructions:

8. Communications							
Name	Ch	Function	Rx Freq	Rx Tone	Tx Freq	Tx Tone	Notes
CDF C2	1	COMMAND	151.2650	103.5 (T8)	159.3300	151.4 (T14)	
CDF T27	7	TACTICAL	159.3075N	192.8 (T16)	159.3075N	192.8 (T16)	
CDF T25	14	AIR TO GROUND	159.2775	192.8 (T16)	159.2775	192.8 (T16)	A/G TACTICAL
CALCORD	15	MEDICAL	156.0750N	156.7 (T6)	156.0750N	156.7 (T6)	MEDICAL COORDINATION
GUARD 23	16	AIRGUARD	168.6250N		168.6250N	110.9 (T1)	EMERGENCY USE ONLY
9. Prepared by: Name:	K O'N	eil		RESL			
					Signature:		
ICS 204		Date/Time:	8/24/2021	2200		Per	sonnel Count: 12
NIMS IAP					CON		SIFIED INFORMATION//BASIC

#### CONTROLLED UNCLASSIFIED INFORMATION//BASIC ASSIGNMENT LIST (ICS 204 WF) 2. Operational Period: 1. Incident Name: 3. Branch Staging **Monument Fire** South Zone Date From: 08/25/21 Date To: 08/26/21 Hayfork Time From: 0700 Time To: 0700 **Operations Personnel:** Page 1 of 1 4. Operations Section Chief: Andy Turner Night Ops: Steven Ward Branch Director: Branch Safety: Division/Group Supervisor: Brandyn Labrue Air Attack: \*\* Resources Below in Bold are 12 Hour \*\* 5. Resources Assigned: **Resource Identifier** ALS LWD l eader Personnel Request # Hours Reporting Location DAN BRADY 0700-1900 W/T PVT E-10007 ROGERS 1 E-10007 W/T PVT E-10010 AMERICAN 0700-1900 VINCENT REALI 1 E-10010 W/T PVT E-10011 HARRIS EMER JOHN ZAUBIRER 1 E-10011 0700-1900 W/T PVT E-10117 MCGARR **DENNIS MCGARR** 1 E-10117 0700-1900 W/T PVT E-10121 BLACKCAT SCOTT CALWSON 1 E-10121 0700-1900 W/T PVT E-10123 CNH JAMES CALDWELL 1 E-10123 0700-1900 W/T PVT E-10124 IGRAM **RYAN GRABLE** 1 E-10124 0700-1900 W/T PVT E-10202 TULE RIVER **KEVIN FRANCO** 1 E-10202 0700-1900 1 W/T PVT E-10278 3J MICHAEL BLUNT E-10278 1900-0700 W/T PVT E-10291 ZABEL FRANK ZABEL 1 E-10291 1900-0700 W/T PVT E-10293 CVR PAUL CLEAVER 1 E-10293 0700-1900 W/T PVT E-10428 CUT ABOVE MITCH MEIER 1 E-10428 0700-1900 DOZ PVT E-10076 HERTZIG 2 E-10076 0700-0700 DOZ PVT E-10439 SCHREDER CORY HALL 4 E-10439 0700-0700 6. Work Assignments: Maintain 3-minute response time. Monitor command frequencies. 7. Special Instructions: W/T's will be used for MRB when operational. 8. Communications Name Ch Function **Rx Freq** Rx Tone Tx Freq Tx Tone Notes CDF C2 COMMAND 151.2650 159.3300 151.4 (T14) 103.5 (T8) 1 CALCORD 15 MEDICAL 156.0750N 156.7 (T6) 156.0750N 156.7 (T6) MEDICAL COORDINATION AIRGUARD GUARD 23 168.6250N 168.6250N 110.9 (T1) 16 EMERGENCY USE ONLY K O'Neil 9. Prepared by: Name: RESL Signature: **ICS 204** Date/Time: 8/24/2021 2200 Personnel Count: 18

NIMS IAP

AIR OPERATIONS SUMMARY		Prepared By: Mike Maguire		Prepared Date:08/24/2021	4/202		Prepared Time: 1800	
1. INCIDENT NAME:			2. OPS PERIOD DATE:		Ë	END TIME:	SUNSET	SUNRISE
Z	Monument North Zone	one 8/25/21		0800		2100	1959	0634
3. REMARKS and F	REMARKS and RISK MITIGATIONS:			4. REAI	DY AL	4. READY ALERT AIRCRAFT:	5. TFR # 1/0550	
All missions will be an	All missions will be analyzed in terms of hazards and risks	and risks.		CA NatG	juard C	CA NatGuard C-822 Hoist - 24/7	Surface/11,500 AGL	AGL
Aerial Hazzard – Win	Insure to brief for all IA missions to include new frequencies, ground contacts and other aircraft. Aerial Hazzard – Wires across Hwv299 and river corridor through the fire.	frequencies, ground c	ontacts and other aircraft.	See Medical Plan	dical Pla	n	Freq: 126.275	
Any item on the 220	) that is in <i>italics</i> denote	s changes from pre	Any item on the 220 that is in <i>italics</i> denotes changes from previous day or special note	<u>.</u>			(1-200)	
6. PERSONNEL	NAME	PHONE #	7. FREQUENCIES	RX/TX	Tone	8. FIXED-WING		
AOBD	Mike Maguire (0-418.13)	) 828-775-1871	A/A (Fixed/TFR)	126.2750		Air Attack:		
ASGS	Greg Scully (0-418.12)	907-240-4660	A/A Rotor North	123.7750		Air Attack: N840AK – Redding	C – Redding	
ASGS(t)	JR Sullivan (O-418.67)	210-396-3304	A/A Rotor South	128.7750		Air Attack: Relief - Redding pool	Redding pool	
ASGS(t)	Seth Ross (0-418.75)	907-419-4627	Air Tactics	169.7250				
HEBM (McFarland)	Susan Bissell (0-418.39)	) 907-482-0251	A/A Rotor Brief South	134.1750		Lead Planes/Airta	Lead Planes/Airtankers - Order through Air Attack	h Air Attack
HEBM(t) (Willow CK)	Dennis Lujano	559-790-1386	A/G Command	171.8625		If air attack is not up-	If air attack is not uporder through Helibase	ise.
HLCO North	Casey Jones	559-832-0192	A/G Tactical North	171.0375		Willow Creek Helibase	base	
HLCO South	Rudy Ynigues	530-515-4440	A/G Tactical South	159.2775	192.8	40 56.570N 123 38.055W	38.055W	
ATGS (Redding)	Gordon Amundson	907-712-4789	DECK (Willow Creek)	168.3500		Redding Airport F	Redding Airport RDD 40 30.354N / 122 18.002W	2 18.002W
UASL	Dustin Wessel	208-821-7055	DECK (Sky Ranch)	163.1000		MRB @ Mill Site 4	MRB @ Mill Site 40 48.293N / 123 28.375W	375W
HEBM(Sky Ranch)	David Lindsey	707-696-6212	TOLC (Sky Ranch)	167.9500	151.4	Sky Ranch Heliba	Sky Ranch Helibase 40 30.07N / 122 22.65W	2 22.65W
AOBD (South Zone)	Niko Matteoli	704-488-2460				<b>UAS</b> UR31 (A-144)	UAS UR31 (A-144) Jordan Black 865-250-3128	250-3128
Dispatch - Aircraft	Laurry/Joni	530-226-2499	CALCORD-Medical	156.0750 1	156.7	UR301/302 [	UR301/302 Dustin Wessel 208-821-7055	21-7055

# 9. HELICOPTERS

**Redding ATB** 

Kelly Mathis

530-226-2795

DispatchRedding Dispatch 6Rivers UAO

Main Main Cole Wallace

530-226-2400 707-441-3644 907-204-1444

AIRGUARD

TX tone 168.6250 110.9

> COSTS: 2021.monument.finance@firenet.gov HB email: <u>willowhelibase2021@gmail.com</u>

Monument Fire CA-SHF-001187 P5N7GJ (0514)

Incident Job Code:

(emergency only)

	-	MAKE/	200		)+ 			T	MAKE/	1	11 1 1 1 1	) + , j	
FAA N#	۲	MODEL	BASE	AVAIL	START	REMARKS	FAA N#	Y	MODEL	BASE	AVAIL	START	REMARKS
61101	۷	0 0 1		0000	0000		1CH	1	BV107 II	Sky Ranch	0800	0830	A-10015
	-		WIIIOW Creek	0000	0000	A-11 EU Mgr: Kevin Doran	5CK	-	HH60L	Sky Ranch	0800	0830	A-10016
	2			0000	0000	A-10 Ell Mar: Cabo Horrora	4CK	-	S-61	Sky Ranch	0800	0830	A-10000
	-	N-IVIAX			0000	A-TO FO INGL GADE LIEITEIA	7FH	1	UH-60A	Sky Ranch	0800	0830	A-10001
		0 0 1 0					0FG	2	2 UH-1H	Sky Ranch	0800	0830	A-10017
178AC	-		Willow Creek	0800	0830	A-34 EU Mgr: Iram Pueblas	080 U	Ν	S58T	Sky Ranch	0800	0830	A-10009
		(tankeu)					3CS	2	2 UH-1H	Sky Ranch	0800	0830	A-10008
520 (FHQB)	Ν	2 205A++	Willow Creek	0800	0830	A-68 EU Mgr: Brad Sellers	9TA	З	3 AS350B3	Sky Ranch	0800	0830	A-10014
223HT	Ν	2 205A++	Willow Creek	0800	0830	A-97 EU Mgr: Kit Compton	отн	ມ		Chi Danch	00800	0230	A-10013
503(2PJ) 3 407	ω	407	Willow Creek	0800	0830	A-152 EU Mgr: Ray Wilson							
	ļ												

NC	INCIDENT RADIO COMMUNICATIONS	OMMUNICATIO		Incide	Incident Name		Date/	Date/Time Pepared		Operational Period Date/Time
PL	PLAN ICS 205			Ξ	onument	Monument North Fire		8/24/21 @	1800	Day-Night 8/25/21 0600 - 8/26/21 0600
				4. BA	SIC RADIO C	4. BASIC RADIO CHANNEL UTILIZATION	NOI			
Ch #	Channel Name	Assignment	<b>RX Frequency</b> Narrowband (N) Wideband (W)	~~~~~~~~~~~~~~~~~~~~~~~~~~~~~~~~~~~~~~	RX Tone/NAC	<b>TX Frequency</b> Narrowband (N) Wideband (W)	<u> </u>	TX Tone/NAC	<b>Mode</b> Digital (D) Analog (A) Mixed (M)	Remarks
-	CMD 1	ALL DIVISIONS	173.8125	z	107.2	168.4750	z	107.2	A	CMD Located on Weaver Bally
Ν	CMD 2	ALL DIVISIONS	171.5375	z	107.2	164.8625	z	107.2	A	CMD located On Hayfork Bally
ы	CMD 3	ALL DIVISIONS	171.0875	z	107.2	164.6000	z	107.2	A	CMD Located on Bully Choop
4	CMD 4	ALL DIVISIONS	173.5000	z	107.2	165.8125	z	107.2	A	CMD Located on Brush Mt.
ъ	CMD 5	ALL DIVISIONS	173.6500	z	107.2	164.8125	z	107.2	A	CMD Located on Ironside Lookout
6	TAC 1	DIV A	168.0500	z	107.2	168.0500	z	107.2	A	NIGHT DIVISION A/E
7	TAC 2	DIV U, River Group West	168.6000	z	107.2	168.6000	z	107.2	A	
8	TAC 3	DIV G Staging	166.7250	z	107.2	166.7250	z	107.2	A	
9	TAC 4	DIV E	166.7750	Ζ	107.2	166.7750	z	107.2	A	DIVISION E DAY AND NIGHT
10	TAC 5	DIV Z, DIV M, DIV W	168.2500	z	107.2	168.2500	z	107.2	A	NIGHT DIVISION Z/W
11	TAC 6	NORTH CONTINGENCY	168.2375	z	107.2	168.2375	z	107.2	A	NORTH CONTINGENCY DAY AND NIGHT
12	A/G CMD	A/G CMD	171.8625	z		171.8625	z		A	Incident Air to Ground Command
13	A/G TAC	ALL DIVISIONS	171.0375	z		171.0375	z		A	Incident Air to Ground Tactical
14	IA-CMD	IA-CMD	171.5750	z		165.0125	z	136.5	A	Shasta Forest Repeater
15	CALCORD	MEDICAL COORDINATION	156.0750	z	156.7	156.0750	z	156.7	A	(TONE 6)
16	EMERGENCY AIR	GUARD	168.6250	z		168.6250	z	110.9	A	EMERGENCY HAILING OF AIRCRAFT
I-205	Prepared By	Ross Atkinson - COML	Rosa	176	indon	Atkingon USE HUMAN REPEATERS	EPE	ATERS W	HEN NEEDED.	DED.

DED.	HEN NEEDED.	≶	REPE	Atteindon USE HUMAN REPEATERS	enson	20	Rosa.	Ross Atkinson - COML	Prepared By	I-205
Emergency (Tone 1)	A	110.9	z	168.6250		z	168.6250	GUARD	EMERGENCY AIR	16
MEDIVAC Coordination (Tone 6)	A	156.7	z	156.0750	156.7	z	156.0750	MEDICAL COORDINATION	CALCORD	15
IA A/G Primary	A		z	167.6000		z	167.6000	AG43 PRI	AIR TO GROUND PRIMARY	14
IA A/G Secondary	A		z	166.8750		z	166.8750	AG08 SEC	AIR TO GROUND SECONDARY	13
Monument North A/G Brush Mountain	A		z	171.0375		z	171.0375	AG TAC	MONUMENT AIR TO GROUND	12
Monument North Command Brush Mountain (Tone 10)	A	107.2	z	165.8125	107.2	z	173.5000	MON CM4	MONUMENT CMD	11
Monument Command Hayfork Bally (Tone 10)	A	107.2	z	164.8626	107.2	z	171.5375	MON CM2	MONUMENT CMD	10
Trinity County Command (Tone 10,13)	A		z	158.7600		z	154.7850	XTR-R	LOCAL GOV RPT	9
I/A Tactical (Tone 16)	A	192.8	z	151.4450	192.8	z	151.4450	CDF T11	TACTICAL	8
I/A Tactical	A		z	167.1125		z	167.1125	RS TAC 5	TACTICAL	7
I/A Tactical	A		z	166.5500		z	166.5500	RS TAC 4	TACTICAL	6
I/A Tactical	A		z	168.2000		z	168.2000	NIFC T2	TACTICAL	ъ
Six Rivers Forest Repeater (Tone 5,6)	A	OST	z	164.1750		z	172.3750	SRF-R	COMMAND	4
CALFIRE Shasta Command (Tone 3,7)	A	OST	z	159.2700		z	151.1600	SHU-L	COMMAND	З
Shasta Service Net (Tone 4,6)	A	OST	z	164.8250		z	171.5000	SERV-R	COMMAND	2
Shasta Forest Repeater (Tone 4,5,6,9)	A	OST	Z	165.0125		z	171.5750	SHF-R	COMMAND	1
Remarks	Mode Digital (D) Analog (A) Mixed (M)	TX Tone/NAC	S Z S	<b>TX Frequency</b> Narrowband (N) Wideband (W)	RX Tone/NAC	≤(Z) <b>c</b>	<b>RX Frequency</b> Narrowband (N) Wideband (W)	Assignment	Channel Name	Ch #
			TION	BASIC RADIO CHANNEL UTILIZATION	ASIC RADIO O	4. B/				
Day-Night 8/25/21 0600 - 8/26/21 0600	1800	8/24/21 @		Monument North IA	Nonumen	7			ICS 205	PLAN
Operational Period Date/Time		Date/Time Pepared	Date/		Incident Name	Incid	ONS		IDENT RADIO (	2 Z

	ICS 20	5 - INCIDE	<b>CS 205 - INCIDENT RADIO COMMUNICATIONS</b>	MUNIC/	ATIONS	PLAN		CONTROLLED UNCLASSIFIED
1. Inc	1. Incident Name:		2. Date/Time Prepared		3. Operational Period:	al Period:		
	Monument Fire South Zone	-ire 1e	Date:		08/24/2021 Date From: 08/25/21	08/25/21	Date To:	08/26/21
	Incident Channels	nels	Time:		Time From:	0700	Time To:	0700
4. Co	4. Communications							
Ch#	Function	Name	Assigned To	Rx Freq	Rx Tone	Tx Freq	Tx Tone	Notes
-	COMMAND	CDF C2	ALL DIVS	151.2650	103.5 (T8)	159.3300	151.4 (T14)	
N	COMMAND	CDF C11	BRANCH 30	151.1675	103.5 (T8)	159.3975	151.4 (T14)	TO BE USED IN BRANCH 30 ONLY
ω	TACTICAL	VFIRE 22	DIV DD	154.2650N	156.7 (T6)	154.2650N	156.7 (T6)	
4	TACTICAL	VFIRE 23	DIV HH	154.2950N	156.7 (T6)	154.2950N	156.7 (T6)	
ъ	TACTICAL	VFIRE 24	DIV NN	154.2725N	156.7 (T6)	154.2725N	156.7 (T6)	
ი	TACTICAL	CDF T26	DIV RR	159.2925N	192.8 (T16)	159.2925N	192.8 (T16)	
7	TACTICAL	CDF T27	SOUTH CONTINGENCY	159.3075N	192.8 (T16)	159.3075N	192.8 (T16)	
ω	TACTICAL	CDF T28	MONUMENT FUELS	151.1825	192.8 (T16)	151.1825	192.8 (T16)	TRAVEL NET FOR MONUMENT FUELS
9								
10								
11								
12								
13	A/G CMD	A/G CMD	ALL DIVS	171.8625N		171.8625N		A/G COMMAND
14	AIR TO GROUND	CDF T25	ALL DIVS	159.2775	192.8 (T16)	159.2775	192.8 (T16)	A/G TACTICAL
15	MEDICAL	CALCORD	ALL DIVS	156.0750N	156.7 (T6)	156.0750N	156.7 (T6)	MEDICAL COORDINATION
16	AIRGUARD	GUARD 23	ALL DIVS	168.6250N		168.6250N	110.9 (T1)	EMERGENCY USE ONLY
17								
18								
19								
20	AIRGUARD	GUARD 23	ALL DIVS	168.6250N		168.6250N	110.9 (T1)	EMERGENCY USE ONLY
5. Spe	Special Instructions							
TO CO	ONFIRM YOU HAVE	E THE MOST CUR	TO CONFIRM YOU HAVE THE MOST CURRENT CLONE, ENSURE YOUR DISPLAY OF CHANNEL 16 OR 20 N HEIGHT AND POWER ARE KEY WHEN USING RADIOS; BE AT A HIGH POINT, USE A MOBILE IF POSSIBLE,	Your displ IIGH Point, I	AY OF CHAI	<b>NNEL 16 OR</b> LE IF POSSI	20 MATCHE BLE, AND U	AATCHES CHANNEL 16 OR 20 OF THE 205 - AND USE RADIO RELAYS WHEN NEEDED
6. Pre	6. Prepared by (Communications Unit Leader): Name: K.Cox	nications Unit Lea	ıder): Name: K.Cox			Signature:	M	
	US - CONIROLLEI		ICS 205 - CONTROLLED UNCLASSIFIED INFORMATION//BASIC		NIMS IAP	NIMS IAP   Date/ 11me:	08/24/21	1930

#### **MONUMENT FIRE NORTH PHONE LIST 08-25**

		NUMENT FIRE
COMMAND	Norm McDonald	907-863-2007
ICT (t)	Chuck Russell	907-205-7570
.OFR	Michelle Weston	907-280-9663
LOFR	Tom Kurth	907-590-3184
.OFR (t)	Cathy Harms Tordoff	907-406-4019
OF1	Tom Hudson	907-538-9306
60F1 (t)	Tom Greiling	907-414-0994
OF2	Craig Cowie	406-273-1904
SOF2	Kim Lemke	715-296-5248
PI01	Kale Casey	970-519-0006
PIO1	Al Nash	406-690-0790
PIO1 (t)	Sam Harrel	907-322-7204
PIO1 (t)	Tim Mowry	907-590-4038
HRSP	Todd Buchholz	541-580-4890
FINANCE		541 500 4050
FSC1	LuAnn Grover	360-624-2315
СОРА	Jason Brandt	208-912-3896
COFA	Jim Eleazer	907-205-8687
TIME	Susan Vonner	208-946-6862
PLANS		200-940-0802
PLANS PSC1	Adam Kabley	202 001 7172
	Adam Kohley	303-981-7173
PSC1	Peter Butteri	907-350-4782
PSC1 (t)	Brandon Padron	928-925-3558
SITL	Mike Butteri	907-388-3089
SITL (t)	Kristy Hajny	402-469-6856
SITL (t)	Darren Finley	907-350-7091
	Angie Enyedi	904-318-4041
FBAN (t)	Erik Valdez	208-312-1692
GISS	Andy Kirsch	907-347-7875
ITSS	Bill Beach	907-388-3504
ITSS	Hannah Semock	907-978-4437
RESL (t)	Julie Vorachek	907-744-2966
RESL (t)	Lisa Saperstein	907-202-2732
DOCL	Chris Oelschlager	270-871-7302
DMOB - Virtual	Alan Martin	907-322-8847
DMOB - Virtual	Fred Noack	360-801-8471
READ Coordinator	Erica Lamb	907-251-5586
Air Res. Advisor	Josh Hall	505-697-1465
LOGISTICS		
LSC1	Tim Durby	602-819-8695
LSC1	Jerri Webster	907-748-0180
LSC1	Janet Ladd	907-830-2046
FACL	Gary Hamilton	928-242-3794
ORDM	Tammatha Whitmer	907-378-0337
BCMG (t)	Jennifer Hrobak	907-322-8499
Medical		
MEDL	Meredith Lund	603-493-9965
MEDL	Greg Chavez	928-242-6698
Communications		
COML	Ross Atkinson	907-370-7088
COML (t)	Greg Loquist	803-412-1042
NCM (t)	Zeb Norris	605-569-2717
NCM	Jozef Drozdowski	989-305-5914
INCM	Dan Fredrickson	505-554-0556
AIR OPS		
AOBD	Mike Maguire	828-775-1871
ASGS	Greg Scully	907-240-4660
HEBM	Susan Bissell	907-240-4660
Bar 717 Ranch	שנאום וושגאוו	507-402-0251
	Don Rumback	025 407 6252
FACL	Don Rumback	925-407-6352
	Pete Irvine	213-431-4041

24 HOUR COVID HOTLINE 425-500-9472 COMMUNICATIONS AND INFORMATION						
Communications	NFORMATION	925-817-9955				
Fire Information		530-628-0039				
VIRTUAL CHECK-IN, FINANO	CE AND DEMOB	300 020 0003				
Check-In: 425-500-9471	Check-In QR Code:	nisi-xesin				
Check-In: 2021.monument.	-					
Finance: 213-431-4035						
Finance: 2021.monument.	finance@firenet.gov					
Demob: 360-801-8471						
2021.monument.demob@f	irenet.gov					
Willow Creek Camp						
PSC2 (t)	Casey Boespflug	307-217-1696				
LSC2	John Kautt	406-390-2146				
LSC2 (t)/FACL/FDUL	Jeff Nauman	208-681-5701				
<u>PIO2</u>	Joan Kluwe	907-223-4351				
BCMG	Corey Shannon	252-452-0870				
GSUL (t)	Rhett Burkman	435-740-4918				
SPUL	John Hoch	907-590-3672				
сомт	Casey Lasota	907-799-9561				
SECM	Steve Korsgren	707-496-0681				
Weaverville Camp						
OPBD (t)	Randy Foland	907-750-0846				
PSC1 (t)	Mike Williams	828-557-1882				
LSC2	Alysa Johnson	907-322-1503				
SECM	Ethan Eley	907-727-1250				
PIO2 (t)	Dawn Gelderloos	303-709-5888				
FACL	Gene Beaudoin	928-358-9141				
FDUL	Darren Ballentine	530-282-9079				
сомт	Shane Harper	530-559-0245				
TIME	Diane Cash	360-726-0288				
Junction City						
GSUL	Dane Smigleski	907-347-7968				
GSUL	Albert Macica	907-750-8546				
SPUL OPERATIONS	Duane Bennett	520-559-9766				
OSC1	Karen Scholl	909-553-7731				
05C1	Jon Glover	907-727-1330				
05C1	Brad Washa	801-558-6998				
Branch 1		801-558-0558				
OPBD	Branden Petersen	907-687-2568				
OPBD	Isaiah Fischer	208-501-3909				
DIVS A	Gordon Meyer	530-643-1420				
DIVS E	Brian Tai	510-590-1620				
DIVS (t) E	Larry Weddle	907-251-6272				
DIVS River Group West	Robert Claytor	423-220-6594				
DIVS (t) River Group West	, Mike Henderson	520-732-9708				
Branch 10						
OPBD	Clinton Northway	907-978-0075				
DIVS U	Jamie Mayor	480-452-4547				
DIVS (t) U	Jacob Bailey	707-834-0842				
Branch 40						
OPBD	Jake Livingston	907-482-0487				
OPBD (t)	Chris Wennogle	530-559-3989				
DIVS Z	Kris Dudley	907-223-8975				
DIVS Z (t)	Justen Johansen	206-786-9272				
DIVS Contingency	Ben Engelhardt	248-321-8984				
DIVS (t) Contingency	Travis McCabe	320-491-2385				
DIVS (t) Staging	Shawn Woodbury	812-454-2786				
Nights						
OPBD	Togie Wiehl Jr	907-699-8144				
OPBD (t)	Trent Girard	423-715-1099				
DIVS A/Z	Hugh Fairfield-Smith	970-471-0223				
DIVS E	Steve Abbott	706-836-7712				

#### Safety Message Monument North Fire August 25, 2021

#### **Questions & Considerations to reinforce Safety**

- Can the resources you are replacing give you a thorough briefing? What information will you want to get from resources you are replacing?
- Can you observe the area or use scouts? What information are the scouts looking for?
- Have escape routes and safety zones been thoroughly scouted? List some ways your crew will scout out an area before you begin working
- Are escape routes and safety zones marked for night use? How do you adjust marking safety zones and escape routes for night use?
- Have potential dangers been located and can they be dealt with? List some dangerous fire behavior you may encounter and how you would deal with it.
- Do you have access to weather and fire behavior forecasts? What is your unit's procedure for obtaining forecasts?
- If you feel that fire behavior is becoming questionable...
  - Remember your LCES
  - Discuss the situation with your supervisor
  - Maintain accountability of personnel

Your Monument North Fire Safety Team

#### Alaska IMT LINE ORDER SUPPLY FORM



Date/Time Order was Placed	Mode of Delivery (CIBCLE ONE)	If Delivery via Ground Support,					
Date/Time Order was Flaced							
	Disking on Consultant state	Where:					
	Picking up -OR- Ground Support	<sup>d Support</sup> When (date/time needed):					
Person placing order (name, position, division)		Order #					
		Order Approved by	/ Division S	SuperviscYES /	NO		
DOES GROUND SUPPORT NEED LINE SUPPORT T	O UNLOAD THEIR TRUCKS?	(CIRCLE ONE)	YES.	NO			
Order received in Communications by (name & til	me)						
Order shipped to line unit by (name & time) (Send	Order shipped to line unit by (name & time) (Send this sheet with order)						
	,						

#	NFES#	ITEM	Unit	Qtv
1		Food, Meals Ready to Eat 48/plt	ВX	. /
		Container, 5 gal, Filled (QB) 36/plt)	EA	
3		Water, Bottled	CS	
4		Drink, Sports	CS	
5	000030	Battery, AA , 24ea/pg	PG	
		Battery, D 12ea/pg	PG	
		Ribbon, Flagging, Pink	RO	
8	000206	Washcloth, Waterless (bath/bag)	EA	
9	000712	Towel, Waterless (bath/bag) 12x3	EA	
10		Fuel, Driptorch, 5 gal	CN	
11		Fuel, Unleaded, 5 gal	CN	
12		Fuel, Diesel 5 gal	CN	
13	001869	Oil, Bar & Chain (1 quart)	QT	
14		Oil, 2 Cycle, <b>*specify size*</b>		
15	000022	Bag, Sleeping	EA	
16	001566	Pad, Sleeping	EA	
17		Sheeting, Plastic (20' x 100')	RO	
18	000222	Tape, Filament, 1" x 60 yds.	RO	
19	000071	Tape, Duct	RO	
20	000533	Cord, Nylon Shroud, (p-cord) Spool	SL	
21	000296	Mcleod	EA	
22	000171	Shovel	EA	
23	000146	Pulaski	EA	
24	001180	Tool, Combi	EA	
25	000070	Fly, Tent 16'x24' (yellow)	EA	
26	000089	Pole, Ridge	EA	
27	000083	Pole, Upright	EA	
28	000021	Bag, Liner, Garbage Can (33 gal)	BX	
		Fusee, (72/bx)	BX	
30	000241	Torch, Drip	EA	

#	NFES#	ITEM	Unit	Qty
31		Hose Lay 1000 ft kit	KT	
32		Hose Lay 1/2 mile kit	KT	
33		Hose Lay, 1 mile kit	KΤ	
34		Pumpkin <b>*specify size</b> *	EA	
35	001050	Belt Weather Kit	KT	
36	001143	Crew First Aid Kit (boden)	KT	
37	000670	Pump, Lightweight Kit	KT	
38	000340	Chainsaw Kit	KΤ	
39	001048	Sprinkler Kit	KΤ	
40	001239	Hose, 1-1/2"	LG	
41	001238	Hose, 1"	LG	
42	001016	Hose, 3/4"	LG	
43	000137	Nozzle, Plastic 1-1/2"	EA	
44	000138	Nozzle, Plastic 1"	EA	
		Nozzle, Twin Tip, Forester	EA	
46	000136	Nozzle, 3/4"	EA	
47	000733	Reducer, 1" to 3/4"	EA	
48	000010	Reducer, 1-1/2" to 1"	EA	
49	000738	Valve, Shut-Off Ball 3/4"	EA	
50	000259	Valve, Gated Wye, 1"	EA	
		Valve, Gated Wye, 1-1/2"	EA	
		Valve, Gated Wye, 3/4"	EA	
53	000230	Tee (inline), 1-1/2" - 1"	EA	
54	000881	Structure Wrap	RO	
55	002490	Staple Gun	EA	
56	002491	Staples, 1/2" (for staple gun - 1000ea	BX	
57	001059	File, Bastard, 12"	EA	
58	000345	File, Round (chainsaw), 7/32"	EA	
59	001149	Pump, Backpack	EA	
60	148/3870	Pump, Mark III w/ Accessory Kit	ΚT	

#### 1000 FT. HOSE LAY KIT 571 LBS ITEM # 31

#### **\*ORDER PUMP SEPARATELY\***

001239	Hose, 100' x 1 1/2"	10	LG
001238	Hose, 100' x 1"	10	LG
000231	1 1/2" Gated "Y"	5	EA
000259	1" Gated "Y"	5	EA
000010	Reducer 1 1/2" > 1"	5	EA
000138	Nozzle, 1"	10	EA
000230	Tee 1 1/2" x 1 1/2" x 1" valve	5	EA

#### 1/2 MILE HOSE LAY KIT 719 LBS. ITEM #32

#### \*ORDER PUMP SEPARATELY\*

001239	Hose, 100' x 1 1/2"	26	LG
001238	Hose, 100' x 1"	13	LG
000231	1 1/2" Gated "Y"	13	EA
000259	1" Gated "Y"	13	EA
000010	Reducer 1 1/2" > 1"	15	EA
000138	Nozzle, 1"	13	EA
000230	Tee 1 1/2" x 1 1/2" x 1" valve	13	EA

#### 1 MILE HOSE LAY KIT 1333 LBS ITEM #33 \*ORDER PUMP SEPARATELY\*

001239	Hose, 100' x 1 1/2"	52	LG	000010	Reducer 1 1/2" > 1"	26	EA
001238	Hose, 100' x 1"	26	LG	000138	Nozzle, 1"	26	EA
000231	1 1/2" Gated "Y"	26	EA	000230	Tee 1 1/2" x 1 1/2" x 1" valve	26	EA
000259	1" Gated "Y"	26	EA				


## Line orders can be placed through Communications *OR* emailed to duane\_bennett@firenet.gov *OR* text to 520-559-2766



## Human Resource Message

## PRACICAL JOKE

prac·ti·cal joke/'praktəkəl jōk/noun:



1. A trick played on someone in order to make them look foolish and to amuse others.

2. Can lead to retaliation, escalation, and injury.

3. Let's not go there.

Todd Buchholz HRSP 541-580-4890

Did you know....speaking of tools...The Mcleod was created in 1905 by Malcolm McLeod, a USFS Ranger at the Sierra National Forest. Who knew Rangers could be so inventive?

#### MONUMENT NORTH FIRE Finance Process CA-SHF-001187

IMPORTANT INFORMATION: If you are a Monument North Resource, i.e., you have a RO # four digits or less (E-489), and you are 'loaned' to the South Zone, **please note SOUTH ZONE or Monument South Zone on your Shift Ticket / CTR.** 

Please send all documents to <u>2021.monument.finance@firenet.gov</u> for all resources.

Email Subject Line: TIME/Resource Order No./ Resource Name/Position Code – Put "TIME," "CTR," or "SHIFT TICKET" in the subject line with your information

(Example: TIME/O-200/SBear/Safety)

Email all documents that pertain to your assignment:

Agency	Agency ADs /	VIPR Resources	Contract / Agency Crews	
Overhead	EFFs			Cooperators
Resource Order	Resource Order	Resource Order	Resource Order	Resource Order
Shift Tickets	Casual Hire Form	VIPR Agreement	Manifest	Agreement
	Shift Tickets	Schedule of Items	Agreement / Contract	Shift Tickets / CTRs
		Inspections	Schedule of Items	
		Shift Tickets	Inspections	
			Crew Time Reports	

Submit Equipment Shift Tickets or Crew Time Reports (CTRs) daily to 2021.monument.finance@firenet.gov

Please include your email address and phone number in the body of the email when sending your documents.

Any questions, please call: FINANCE –	(213) 431-4035 – Weaverville
	(425) 500-9464 – Weaverville
	(425) 500-9475 – Willow Creek

**COMP / CLAIMS** (you can send your paperwork for COMP or CLAIMS to the email addresses below)

Willow Creek

Susan Haggerty <u>susan\_haggerty@firenet.gov</u> (505) 365-3971

## **Monument Fire Demob Unit**

## **Demob Day Approaching?**

As your demob day approaches pay attention to the IAP Demob Schedule. Alert DMOB if there are issues. We can only fix things we know about. 360-801-8471 or email: 2021.monument.demob@firenet.gov

Contact FINANCE 24 hours prior to give them a heads-up you are departing:
 Phone: 213-431-4035 or 425-500-9464 or 425-500-9475 (Finance Information phone only)

- Turn in any outstanding or travel CTRs/Shift Tickets. Make sure they're SIGNED.
- o Confirm no missing financial documentation. See Finance Page for full information

## **Need AIR TRAVEL to get home?**

IF YOUR RETURN METHOD OF TRAVEL IS BY <u>AIR</u>, CONTACT DMOB <u>72-HOURS AHEAD</u> OF YOUR LAST WORK DAY. <u>AIR TRAVEL PHONE: 360-801-8471</u>

**!!!** We are using a virtual check-out process for demob. **!!!** 

Complete instructions are included on the next page, or to ensure you have the latest edition: Use the QR code on the front cover of the IAP to download "Monument Demobilization Instructions"

Questions cheerfully answered. 360-801-8471

#### **Extensions and Crew Swaps**

- > Call the **Check-In/Extensions phone 425-500-9471** to virtually arrange a crew swap.
- Transmission of Red CARD photo is required.
- Completed Extension approval form is required to change last work day.
- CHECK-IN/EXTENSIONS PHONE: 425-500-9471 email: <u>2021.monument.checkin@firenet.gov</u>

CHECK-IN/DEMOB HOURS OF OPERATION: 0630-1300 / 1400-2100

## **Monument North Demob Instructions**

#### On your Day of Demob - STEP <u>1:</u>

**Contact DMOB: 360-801-8471** to activate your virtual Check-Out Sheet. The DMOB can answer your questions about the process and pass on any updates. You will not be able to proceed if you have not talked to the DMOB.

#### **STEP 2:**

Contact the **Supply, Communications** and **Ground Support** representatives in your camp. Tell them (whether in person or on the phone) that you are Demobing and need to be signed off. If using a phone to contact a Unit - TEXTING is preferred over Voice Calling.

**SUPPLY** – see in-person to return issued gear and left over supplies.

If you have nothing to turn in – call or text your full Name & RO# to – **520-559-2766 (Supply).** 

**COMMUNICATIONS** – see in-person to return in any commo gear (Radios, etc.)

If you have nothing to turn in – call or text your full Name & RO# to – **425-500-9474 (Communications)**. **GROUND SUPPORT** – see in-person to return pool NERV Rentals, get an inspection, etc.

Be sure to get inspected BEFORE going through weed wash.

Reminder: All vehicles which have been off-road must go thru weed wash (at Junction City only) If you have no business with GS – call or text your full Name & RO# to – **907-750-8546 (Grnd Support).** 

Other Considerations:

If you are a Trainer or a Trainee, make sure you have closed out with the Training Specialist. Turn in any Unit Logs and Evaluations to Plans.

If you have an I-Pad issued on the fire, return it to Situations.

#### <u>STEP 3:</u>

Contact FINANCE to finalize your paperwork

In Willow Creek Camp: Or Weaverville Camp: } At the <u>Finance Tent</u> – leave your Name, RO #, Phone # & email They will call you when your timesheets are ready to sign

**Other locations:** Please Call 213-431-4035 or 425-500-9464 or 425-500-9475

#### Receive your signed OF-288 or OF-286 <u>BEFORE</u> starting travel.

#### <u>STEP 4:</u>

Contact DMOB at 360-801-8471 DMOB will verify check-out completion.

Be prepared to talk about your actual departure date and time, your anticipated arrival date and time, And where you will be staying if travel includes overnight stops away from fire camp.

#### You must complete <u>all four steps</u> to be released in IROC.

Use the QR code on the front cover of the IAP to get the latest edition of these instructions. Ver 8/22

## Monument North Demob Schedule

## Tentative - Subject to Change

REQ#	KIND	NAME	DEMOB CITY	ST	TRVL METH	DMOB DATE	DPART TIME
C-21	HC2I	RED HAWK	SHINGLE	CA	AOV	08/25	08:00
C-34	HC2I	SMOD AMERICAN RIVER IHC	FOREST HILL	CA	AOV	08/25	08:30
E-34	MAST	EVANS RIGHT OF 34			POV	08/25	08:00
E-42	ES3	S/T LFD 1880C (24 HR)			AOV	08/25	09:00
E-197	PU	CROSBY JR, RICHARD JAMES	ALTURAS	CA	POV	08/25	12:00
E-331	ENG6	WILDLANDS FIRE 22	TALLAHASSE	FL		08/25	07:00
O-301	SCKN	STRAND, JAY CONRAD	ROCHESTER	VT	A/R	08/25	05:00
O-388	RADO	GRAN, ALEXANDRA ADELE	ARCATA	CA	AOV	08/25	07:45
O-391	SPUL	HARKLEROAD, JOHN	TEHACHAPPI	CA	POV	08/25	08:15
O-397	GISS	HARDY, CHARLIE R	REDDING	CA	AOV	08/25	08:45
O-418.65	SOF2	CARTER, DAVID	LAKEWOOD	CO	AOV	08/25	16:00
O-432	AREP	COURSON, MARK E	BENICIA	CA	AOV	08/25	09:15
O-468	DIVS	RADTKE, MATTHEW	FORESTHILL	CA	AOV	08/25	09:45
E-72	WTS1	NORTHSTATE 72				08/26	08:00
E-230	WTS2	CONCHO 230	CONCHO	AZ	POV	08/26	07:00
O-84	FMOD	VOLCANO CREEK	FORESTHILL	CA	POV	08/26	08:40
O-86	FMOD	REDWOOD EMPIRE	SANTA ROSA	CA	POV	08/26	07:50
O-102	REAF	JAMIESON, TRISTAN ANDREW	GULFPORT	MS	A/R	08/26	07:00
O-153	COMT	LASOTA, CASEY	FAIRBANKS	AK	A/R	08/26	18:00
O-336	SEC2	SNELLINGS, ALAN BRENT	FAYETTEVILLE	AR	A/R	08/26	05:00
O-376	HEQB	WINCHESTER, RYAN DOUGLAS	VENTURA	CA	AOV	08/26	08:20
O-377	HEQB	BEERY, CHRISTOPHER SCOTT	VENTURA	CA	AOV	08/26	07:40
O-378	HEQB	LONG, RYAN	VENTURA	CA	REN	08/26	08:00
O-396	SEC2	WEESE, NATHAN F	UPPER LAKE	CA	AOV	08/26	07:20
C-35	HC1	VENTANA IHC	BRADLEY	CA	AOV	08/27	07:00
E-20	DOZ2	LPF 4	SANTA BARBARA	CA	AOV	08/27	08:30
E-226	DOZ3	49 CREEK RANCH	CEDARVILLE	CA	POV	08/27	09:00
E-317	ENG6	UT-SWS 663	ST. GEORGE	UT	POV	08/27	08:00
E-472	ENG3	AZ 66	PRESCOTT	AZ	AOV	08/27	07:30
E-555	ENG6	KENTUCKY			POV	08/27	08:30
E-598	ENG6	ARIES FIRE SERVICE	FLORENCE	MT	POV	08/27	08:00
O-130	ITSS	OWREN, ERIK ARNE	ANCHORAGE	AK	A/R	08/27	05:00
O-205	RADO	VERNARECCI, DEAN	MONTEREY	CA	REN	08/27	09:15
O-280	COMT	KUNZ, JOE W	COSUMNES	CA	AOV	08/27	08:45
O-294	HEBM	GRAVES, IRA	YREKA	CA	AOV	08/27	08:15
O-393	OSC2	SMITH, MICHAEL BRADLEY	BOULDER	СО	A/R	08/27	07:00
O-407	TFLD	BRANDT, JOEL	PINE	AZ	AOV	08/27	07:15
O-408	TFLD	KLINDT, MATTHEW STEVEN	GAINESVILLE	FL	A/R	08/27	12:00
O-410	HEQB	SNYDER, ANDREW	DURHAM	NC	A/R	08/27	08:00
O-453	REAF	BARTZOKIS, KATHERINE	WEAVERVILLE	CA	AOV	08/27	07:45

# **MONUMENT FIRE INFORMATION**



INCIWEB: <u>https://inciweb.nwcg.gov/incident/7750/</u>
 CAL FIRE: <u>https://www.fire.ca.gov/incidents/2021/7/30/monument-fire/</u>
 YOUTUBE: <u>https://tinyurl.com/2021MonumentFire</u> and
 FACEBOOK: <u>https://tinyurl.com/2021MonumentFire</u> and
 <u>https://www.facebook.com/ShastaTrinityNF</u> and
 <u>https://www.facebook.com/CALFIRESHU/</u>
 TWITTER: <u>https://twitter.com/ShastaTrinityNF</u>
 EMAIL: <u>2021.monument@firenet.gov</u>
 PHONE: Fire Information North Zone: 530-628-0039 or
 Fire Information South Zone: (949) 433-2638

Share your Photos and Videos with us by emailing them to: <u>2021.monument@firenet.gov</u>. Don't forget to include a caption: date, time, location, and resources in the photo/video in your email.

#### Please Remember: Pause Before You Post Your Content on Social Media

Before any photos are taken, please keep in mind the sensitivity of the fire areas you are working in. Remember that public-facing posts are a reflection of your agency, the fire and our profession as a whole.

#### Don't Post:

STO	)P

- Fireline personnel not wearing full PPE
- Identifiable structures
- Burning / Burned structures
- Faces of children
- Accident or investigation scenes
- Sensitive natural or cultural resources or QR codes to maps that identify these locations
- Whiteboards / flipcharts with passwords or internal contacts listed

#### If you need to receive mail:

Name of Resource, Phone # and Resource # Monument Fire ICP – Fire Information Holiday Inn Redding Hotel 1900 Hilltop Drive Redding, CA 96002

#### Media Access Law

Media – the California State Penal Code 409.5(D) allows for media to enter scenes of disaster, riot or civil disturbance. Properly identified members of the news media should not be restricted from entering locations specific within the penal code. However, this does not include crime scenes, private property and the news media may not interfere with incident operations. Please always treat the media with courtesy and respect and advise the public information office if there are any issues.



Local Government Resources on CFAA If you have not done so, please check in with your OES Fire & Rescue AREP

> OES JOB AIDS, FORMS, F-42 SAMPLES AND CFAA AGREEMENT



Your OES Fire & Rescue AREPs Chief Patrick Titus 916-634-9225 or Chief Mark Courson 916-281-4484

## Monument Fire Incident Training Program

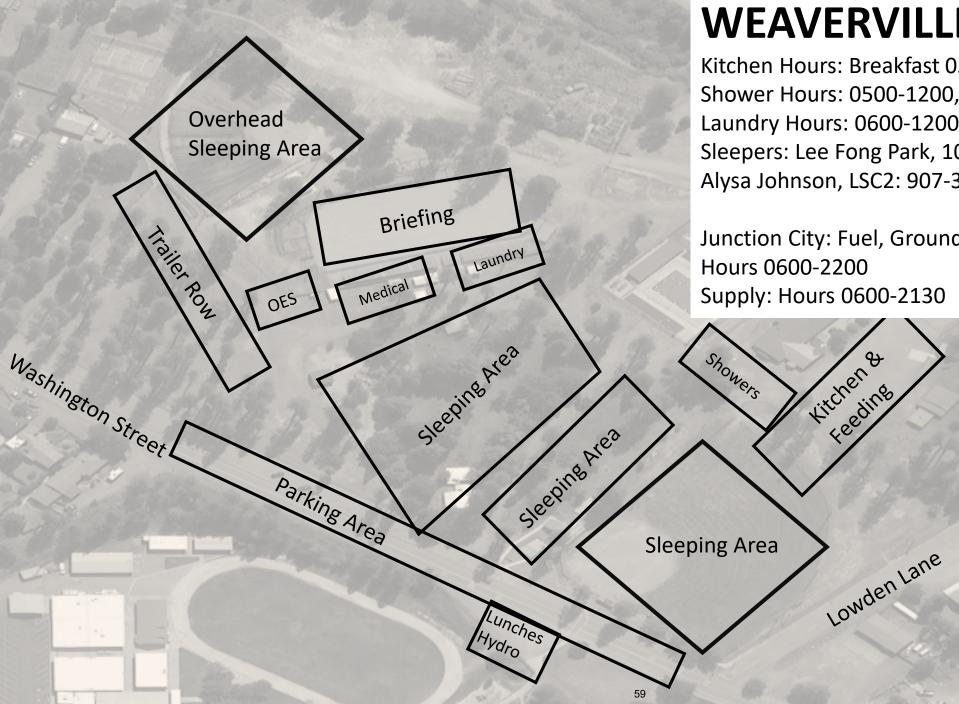
A TNSP is assigned to this incident and will be performing the majority of duties "virtually".

To receive documented credit for your assignment, <u>scan the QR Code or click on the link</u> below to access and complete the Trainee Registration Form. Once registered you will receive additional instructions via text. For training related questions, call Jim Mitchell (TNSP) at 619-247-9396 or email jim\_mitchell@fws.gov



Monument Fire - Incident Trainee Registration Form

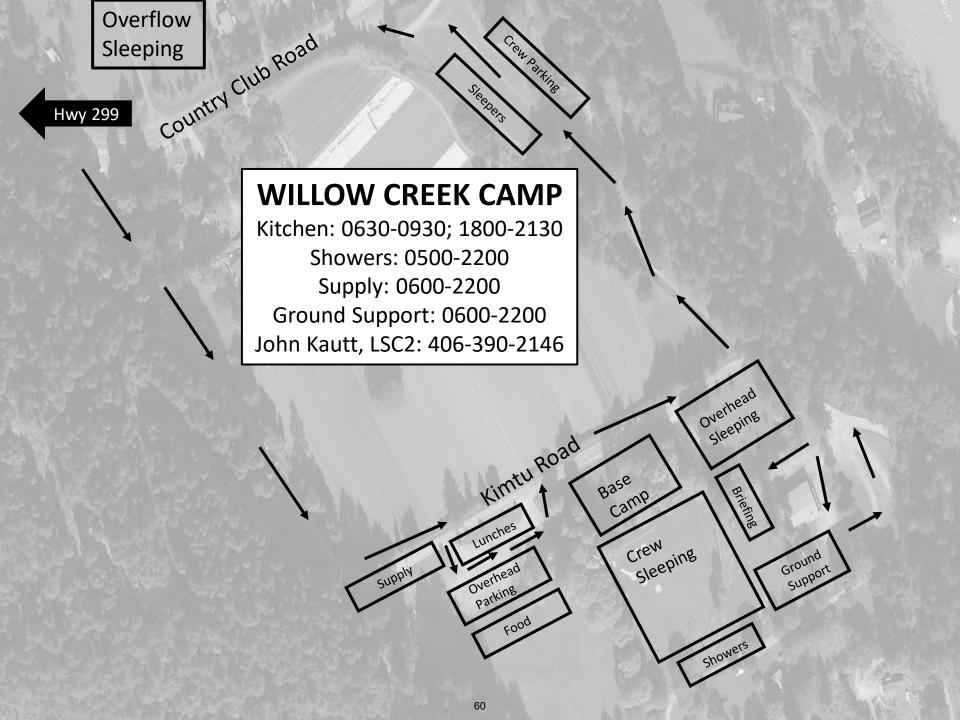
#### PLEASE CONTACT THE TRAINING SPECIALIST ONE DAY PRIOR TO DEMOB TO BEGIN CLOSE-OUT PROCESS



# **WEAVERVILLE CAMP**

Kitchen Hours: Breakfast 0500-1000, Diner 1700-2200 Shower Hours: 0500-1200, 1400-2200 Laundry Hours: 0600-1200; 1600-2200 Sleepers: Lee Fong Park, 101 Lorenz St, Weaverville Alysa Johnson, LSC2: 907-322-1503

Junction City: Fuel, Ground Support, Saw Shop: Supply: Hours 0600-2130



## ACTIVITY LOG (ICS 214)

1. Incident Name:			2. Operational Period:	Date Fror	n: Date To:
				Time Fror	n: Time To:
3. Name:		4. IC	CS Position:		5. Home Agency (and Unit):
6. Resources Assig	gned:				
Nan			ICS Position		Home Agency (and Unit)
7. Activity Log:					
Date/Time	Notable Activities				
8. Prepared by: Name:					Signature:
ICS 214, Page 1			Date/Time:		

## ACTIVITY LOG (ICS 214)

1. Incident Name:		2. Operational Period:	Date From:	Date To:
			Time From:	Time To:
7. Activity Log (cor	ntinuation):			
Date/Time	Notable Activities			
8. Prepared by: Na	ame:	Position/Title:	Signature	:
ICS 214, Page 2		Date/Time:		

## MEDICAL PLAN (ICS 206 WF) Controlled Unclassified Information//Basic

1 Incident/Duciest News			Controlled U							
1. Incident/Project Name     2.       Monument North     2.						Operational Period 8/25/21 0700 - 8/26/21 0700				
3. Ambulance Services						0		0/20	/21 0/	00
Name		Location					Phone/Frequency		Advanced Life Support (ALS) Yes No	
Ambulance 3		Weaverville nights / Staged a repositioned as needed)			Big Bar and		Command		X	
Ambulance 4			ek nights / Staged	l at D	OP 200 and		Command		X	
Trinity County Life Support		Weaverville					911		X	
Willow Creek Ambulance		Willow Cre					911		X	
4. Air Ambulance Services										•
Name			Location Redding	1			ALS		Capa	ability
PHI			Redding				ALS			
CHP H-14,16 (Hoist Day)			Redding				ALS, Hoist (da	ay)		
Cal Fire H-902			Kneeland, Day	•			ALS			
Cal. National Guard C-820 (	24 hr 1	Hoist)	Redding 2000-	0800			ALS Hoist (ni			
5. Medical Aid Stations			Location					A	lvanced Yes	Life Support (ALS) No
Redding ICP			Redding Holida	y Inn					Х	
Frontline Medical			Weaverville FO	В					Х	
Frontline Medical			Willow Creek F	OB				+	Х	
6. Hospitals										
Name Complete Address		GPS Datum – WGS 84 DD° MM.MMM' N - Lat DD°			Travel GND	Time AIR	Phone	He Yes	lipad N o	Level of Care Facility
UC Davis Medical Center Sacramento, CA	2315	MM.MMM' W - Long 315 Stockton Blvd 38°33.28' N, 121°27.35'W			Hrs	1Hrs	(916) 703-6576	X	110	Level 1/ Burn center
				15	Hrs	25		Х		Level 2
Mercy Medical Center Redding, CA		175 Rosaline Ave )°34.32'N, 122°23.17'W		1.5	пrs		530-225-7201	Λ		
, err		Butte St.					550 225 7201	Х		
Shasta Regional Hospital		40°58.53' N, 122°38.69'W			Hrs	25 Min	<del>(530) 244-5353</del>			Stemi/ Stroke
St Joseph Health Eureka, CA		2700 Dolbeer St 40°47.03 N, 124 08.80'W			5 Hrs	20 Mins	(707) 269-4250 Extension #1	Х		Level 3 Stemi
Trinity Hospital Weaverville, CA		aster Ave 4.17N, 122°	56.22W	20	Mins	NA	530-623-5541	Х		Level 4
Mad River Community Hospital	3800	Janes Rd. A 3.72' N ,124	rcata, Ca.	1.5 H	Hrs		(707) 826-8264 Extension #1	Х		Level 4
7 Division   Branch   Grou	р	Area Loc	ation Capability				nd Equipment			
		-	ponders & Capability: Medic Team 2							
Div A		Equipment Available on Scen								
		Medical Emergency Channel								
	ETA for Ambulance to Scene:		e:	Determined by location of resources						
**			d Helispots: ponders & Capability:		To be determined					
		-	-	•	Oberg EMTF, Daniels EMPF, Wellman EMTF					
Div E	Equipment Available on Scene: Medical Emergency Channel:			ALS, BLS, Vacuum splint Command						
					Determined by location resources					
				~.	$\frac{1}{40^{\circ}} \frac{52.02^{\circ}}{N} \qquad \frac{40^{\circ}}{52.020^{\circ}} \frac{52.020^{\circ}}{N}$					
			r			23° 26.92'W 123° 26.920'W				
EMS R		EMS Respo	nders & Capabili	ity:	Unstaffed					
Div G		Equipment Available on Scene			e: NA					
			Emergency Channel: Command							
			nbulance to Scen				y location of res	sourc	es	
		Approved H	lelispots:	6	To be	determi	ned			

	EMS Despenders & Canchility	Unstaffed
D' M	EMS Responders & Capability: Equipment Available on Scene:	NA
Div M	Medical Emergency Channel:	Command
	ETA for Ambulance to Scene:	Determined by location of resources
	Approved Helispots:	To be determined
	EMS Responders & Capability:	Bennett EMTF
Div U	Equipment Available on Scene:	ALS, BLS
	Medical Emergency Channel:	Command
	ETA for Ambulance to Scene:	Determined by location of resources
	Approved Helispots:	To be determined
	EMS Responders & Capability:	Unstaffed
	Equipment Available on Scene:	NA
Div W	Medical Emergency Channel:	Command
	ETA for Ambulance to Scene:	Determined by location of resources
	Approved Helispots:	To be determined
	EMS Responders & Capability:	Medic Team 1
	Equipment Available on Scene:	ALS, BLS, UTV
D:7	Medical Emergency Channel:	Command
Div Z	ETA for Ambulance to Scene:	Determined by location of resources
	Approved Helispot:	40° 37.792'N
	Approved Henspot.	123° 27.712'W
	EMS Responders & Capability:	Kirk AEMF
<b>River Group</b>	Equipment Available on Scene:	BLS
West	Medical Emergency Channel:	Command
VV CSC	ETA for Ambulance to Scene:	Determined by location of resources
	Approved Helispot:	To be determined
	EMS Responders & Capability:	Orme EMTF
Div A/E	Equipment Available on Scene:	BLS
Night	Medical Emergency Channel:	Command
8	ETA for Ambulance to Scene:	Determined by location of resources
	Approved Helispot:	40° 52.02'N 123° 26.92'W
	EMS Responders & Capability:	Warford EMTF, REMS-2
	Equipment Available on Scene:	ALS, BLS, UTV, Vacuum splint
Div W/Z	Medical Emergency Channel:	Command
Night	ETA for Ambulance to Scene:	Determined by location of resources
1 1811	Approved Helispot:	40° 37.792'N
	rippio vou rienspot.	123° 27.712'W
	EMS Responders & Capability:	Unstaffed
Div U	Equipment Available on Scene:	NA
Night	Medical Emergency Channel:	Command
Tugit	ETA for Ambulance to Scene:	Determined by location of resources
	Approved Helispot:	To be determined
	EMS Responders & Capability:	
Carthered		Lukowicz EMTF, REMS-1
Contingency	Equipment Available on Scene:	ALS, BLS, UTV
Day	Medical Emergency Channel:	Command
	ETA for Ambulance to Scene:	Determined by location of resources
	Approved Helispot:	Determined by location of resources
	EMS Responders & Capability:	Unstaffed
Contingency	Equipment Available on Scene:	NA
Night	Medical Emergency Channel:	Command
	ETA for Ambulance to Scene:	Determined by location of resources
	Approved Helispot:	Determined by location of resources

1	7. Prepared By (Medical Unit Leader)	8. Date/Time	9. Reviewed By (Safety)	10. Date/Time
	Mandith I and MEDI Mind Len	8/24/21 1800		8/24/21 1800
Meredith Lun	Meredith Lund MEDL		Tom Greiling SOF1 (t) Approved	

**Special Instructions:** 

**Special Medical Emergency Procedures:** 

Follow the Medical Incident Report (MIR) on the back of the IAP

#### **Fireline (Day and Night Shifts) / Spike Camp Medical Transports and Emergencies:**

**Green** - Provide immediate patient care, Notify Division Medic or EMT on Tac. Medic or EMT will contact MEDL by phone at earliest convenience. Minimize, non-critical, operational radio traffic on Command and maintain situational awareness.

Yellow/Red- Contact Communications on Command with a Medical Incident Report

**ICP/ In town travel-** Dial 911 and notify MEDL at ICP as soon as possible for assistance.

#### Covid- 19 and Firefighter Health Tip of the day:

Wash your hands and don't touch your face... Stay in your "Module of One" or social distance!

## MEDICAL PLAN (ICS 206 WF) Controlled Unclassified Information//Basic

Medical Incident Report						
FOR A NON-EMERGENCY INCIDENT, WORK THROUGH CHAIN OF COMMAND TO REPORT AND TRANSPORT INJURED PERSONNEL AS NECESSARY.						
FOR A MEDICAL EMERGENCY: IDENTIFY ON SCENE INCIDENT COMMANDER BY NAME AND POSITION AND ANNOUNCE "MEDICAL EMERGENCY" TO INITIATE RESPONSE FROM IMT COMMUNICATIONS/DISPATCH.						
Use the following items to communicate situation to communications/dispatch.						
<ol> <li>CONTACT COMMUNICATIONS / DISPATCH (Verify correct frequency prior to starting report)         Ex: "Communications, Div. Alpha. Stand-by for Emergency Traffic."     </li> <li>INCIDENT STATUS: Provide incident summary (including number of patients) and command structure.         Ex: "Communications, I have a Red priority patient, unconscious, struck by a falling tree. Requesting air ambulance to Forest Road 1 at (Lat./Long.) This will be the Trout Meadow Medical, IC is TFLD Jones. EMT Smith is providing medical care."     </li> </ol>						
Severity of Emergency / Transport          Priority          Priority          RED / PRIORITY 1 Life or limb threatening injury or illness. Evacuation need is IMMEDIATE         Ex: Unconscious, difficulty breathing, bleeding severely, 2° – 3° burns more than 4 palm sizes, heat stroke, disoriented.          Priority          YELLOW / PRIORITY 2 Serious Injury or illness. Evacuation may be DELAYED if necessary.          Ex: Significant trauma, unable to walk, 2° – 3° burns not more than 1-3 palm sizes.          GREEN / PRIORITY 3 Minor Injury or illness. Non-Emergency transport          Ex: Sprains, strains, minor heat-related illness.						
Nature of Injury or Illness						
& Mechanism of Injury				Brief Summary of Injury or Illness (Ex: Unconscious, Struck by Falling Tree)		
Transport Request				Air Ambulance / Short Haul/Hoist Ground Ambulance / Other		
Patient Location				Descriptive Location & Lat. / Long. (WGS84)		
Incident Name				Geographic Name + "Medical" (Ex: Trout Meadow Medical)		
On-Scene Incident Commander				Name of on-scene IC of Incident within an Incident (Ex: TFLD Jones)		
Patient Care				Name of Care Provider (Ex: EMT Smith)		
3. INITIAL PATIENT ASSESSMEN	T: Complete this section for each patier	nt as applicable (start wi	ith the most severe patient)			
Patient Assessment: See IRPG pag	e 106					
Treatment:						
4. TRANSPORT PLAN:						
Evacuation Location ( <i>if different</i> ): (D	escriptive Location (drop point, i	intersection, etc.) or	<i>Lat. / Long.</i> ) Patient	s ETA to Evacuation Location:		
Helispot / Extraction Site Size and H	lazards:					
5. ADDITIONAL RESOURCES / EQ	UIPMENT NEEDS:					
Example: Paramedic/EMT, Crews, Immobilization Devices, AED, Oxygen, Trauma Bag, IV/Fluid(s), Splints, Rope rescue, Wheeled litter, HAZMAT, Extrication						
6. COMMUNICATIONS: Identify St	ate Air/Ground EMS Frequenc	ies and Hospital C	contacts as applicab	le		
Function Channel Name/Nur		Tone/NAC *	Transmit (TX)	Tone/NAC *		
COMMAND						
AIR-TO-GRND						
TACTICAL						
7. CONTINGENCY: <u>Considerations:</u> ahead.	If primary options fail, what action	s can be implemente	d in conjunction with pr	imary evacuation method? Be thinking		
8. ADDITIONAL INFORMATION: U	B. ADDITIONAL INFORMATION: Updates/Changes, etc.					
REMEMBER: Confirm ETA's of	resources ordered. Act accord	ding to your level	of training. Be Alert.	Keep Calm. Think Clearly. Act Decisively.		