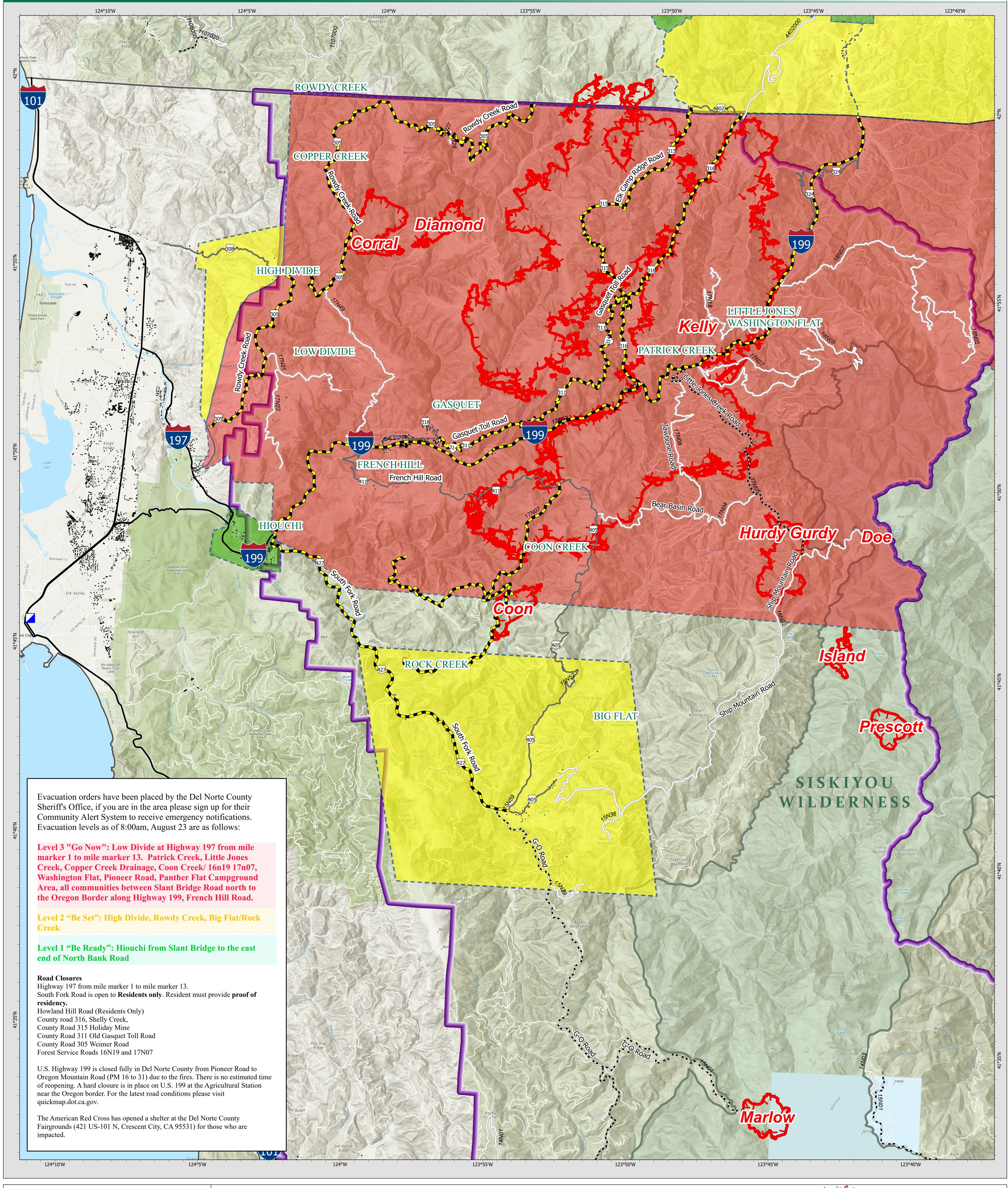
PUBLIC INFORMATION - EVACUATION ORDER





Smith River Complex - South

CA-SRF-000968 8/24/2023

52563 acres Updated 08/23/2023 2100

Wildfire Daily Fire Perimeter National Forest Closure Level 1 Evacuation Zone Level 2 Evacuation Zone Level 3 Evacuation Zone

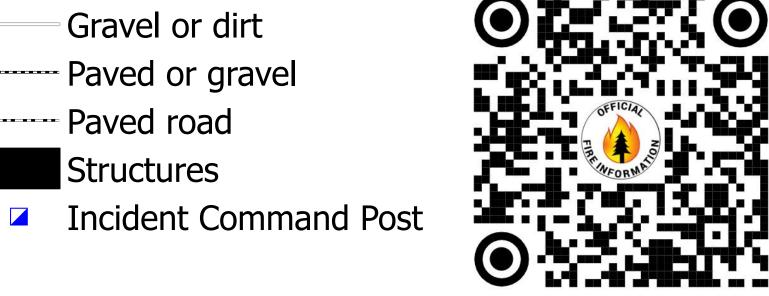
—— Contained

Uncontained ---- Current Road Closures

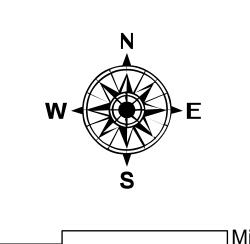
— State Highways County Road

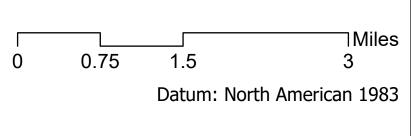
Gravel or dirt

----- Paved or gravel ----- Paved road Structures









CIIMT 15 GISS Updated: 8/24/2023 0428