

118°23'W 118°22'W 118°21'W 118°20'W 118°19'W 118°18'W 118°17'W 118°16'W 118°15'W 118°14'W 118°13'W

36°17'N

36°16'N

36°15'N

36°14'N

36°13'N

36°12'N

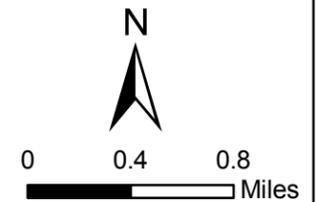
**Indian Fire**  
Operations Map  
CA-INF-001264  
P5K8XS17

Aug 17 2017 0600 DAY  
Operational Period

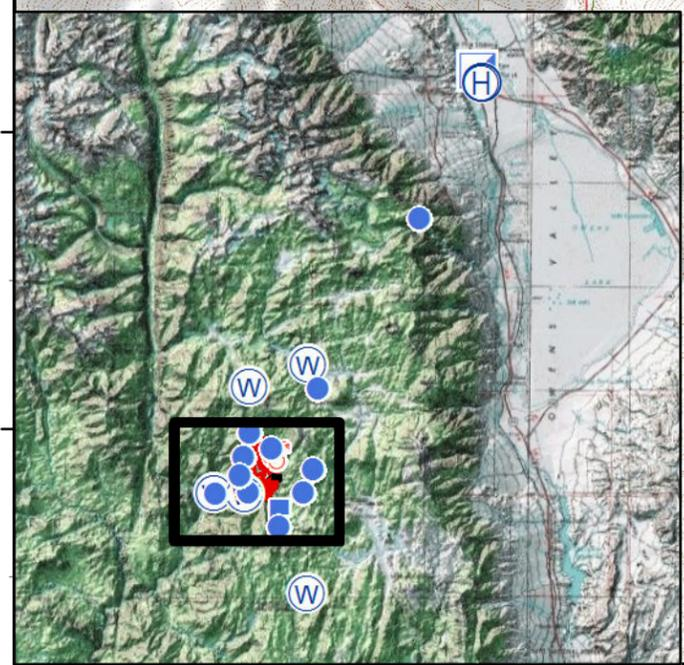
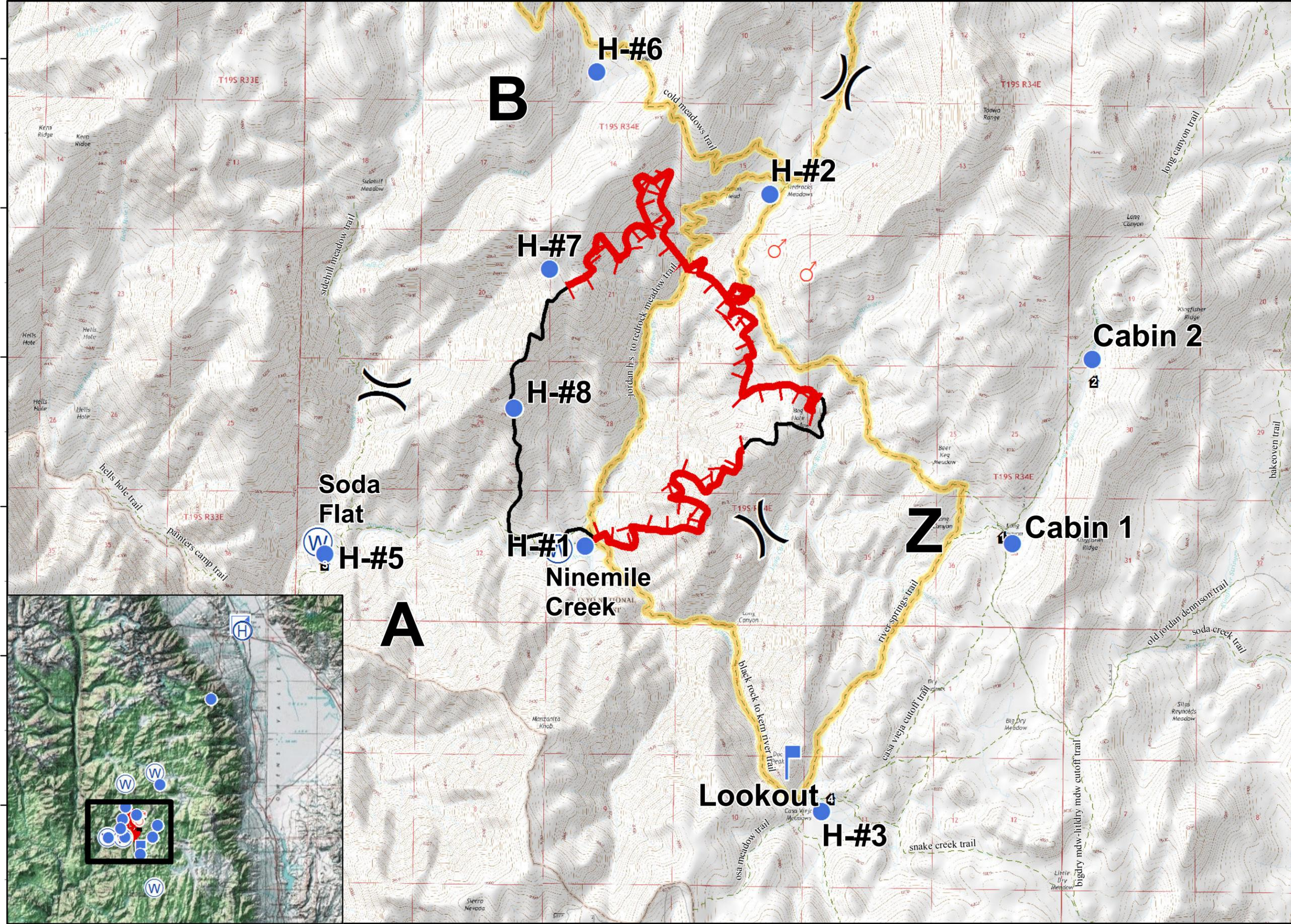
Approx 2,267 acres  
Aug 16 2017 2032

**Legend**

-  Structures
-  Trails
-  Trail Closure
-  Division
-  Helispot
-  Lookout
-  Spot Fire
-  Water Source
-  Uncontrolled Fire Edge
-  Completed Line



NAD 1983 UTM Zone 11N  
Projection: Transverse Mercator  
Datum: North American 1983  
S. Lloyd/M.Hollowell, 8/16/2017



118°22'W 118°21'W 118°20'W 118°19'W 118°18'W 118°17'W 118°16'W 118°15'W 118°14'W 118°13'W