

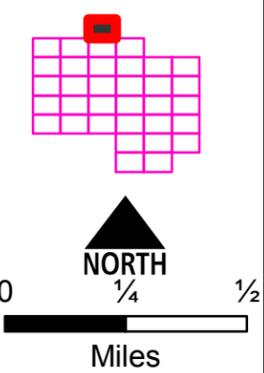
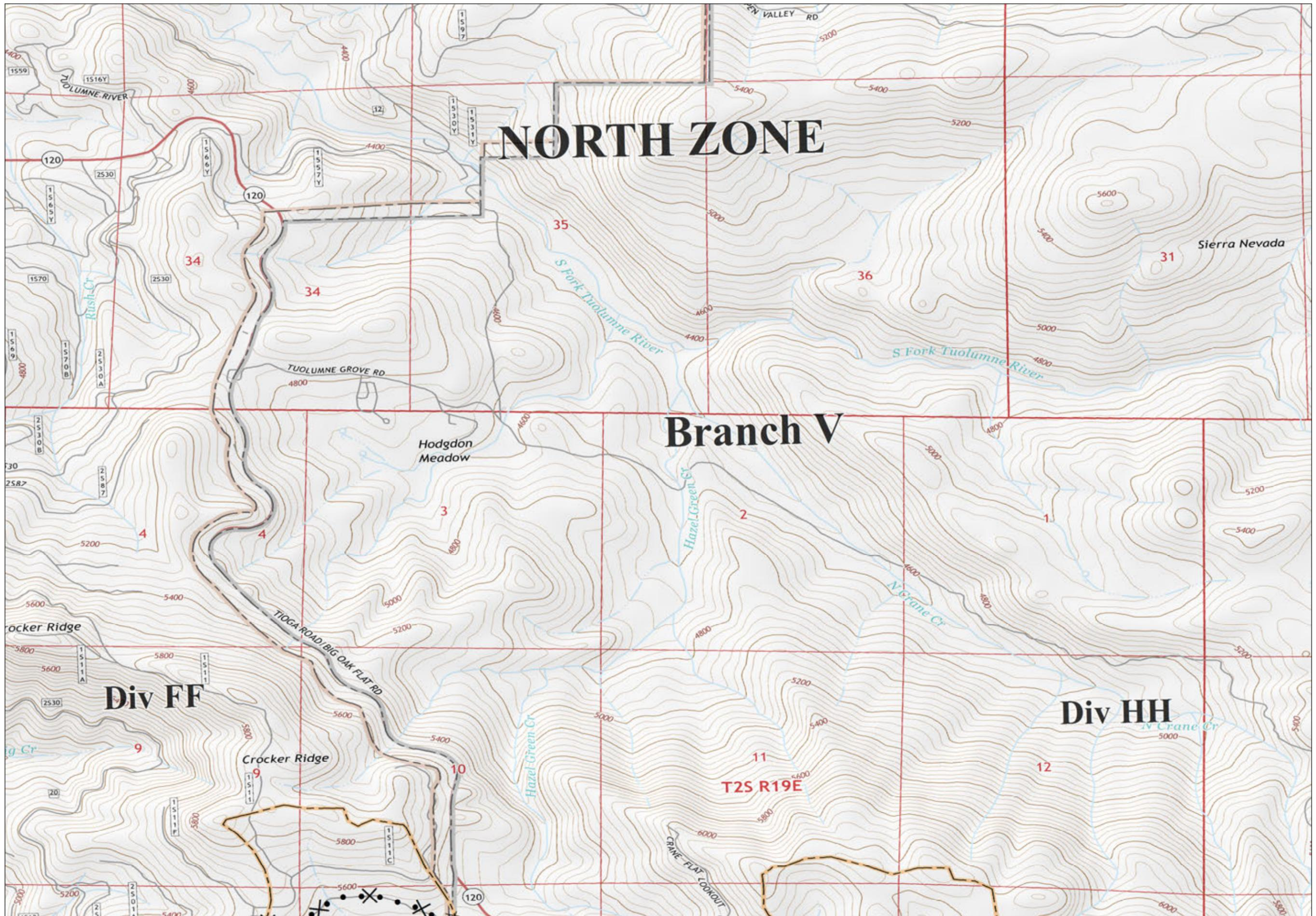
Ferguson
CA-SNF-745

IAP Tiles
07/26/2018
Day Shift

C5



Proposed Dozer Line



Ferguson
CA-SNF-745

IAP Tiles
07/26/2018
Day Shift

D3

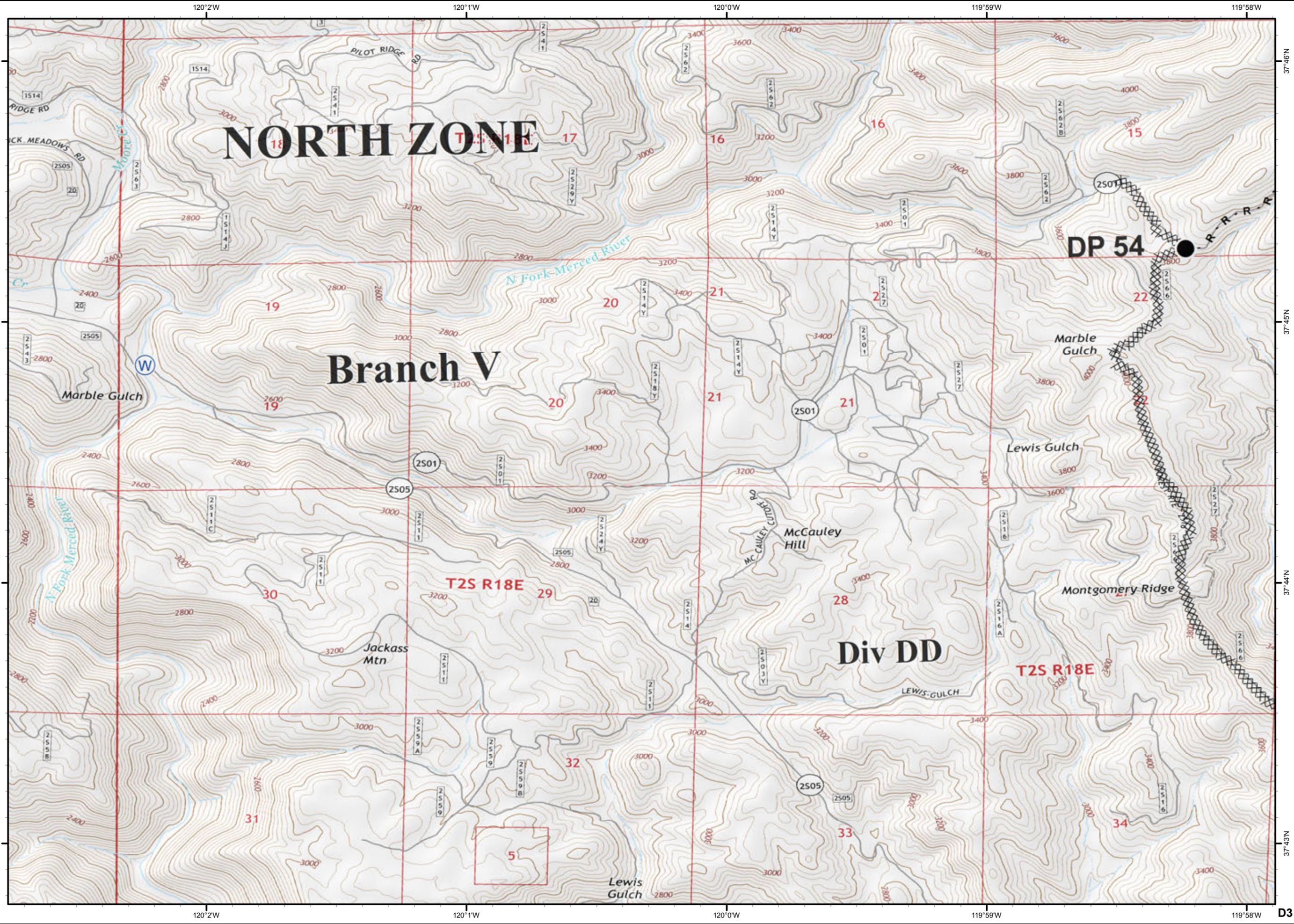
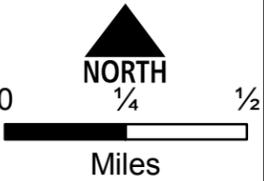
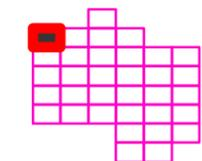


● Drop Point

W Water Source

XXXX Completed Dozer Line

R - R Road as Completed Line



D3

Ferguson
CA-SNF-745

IAP Tiles
07/26/2018
Day Shift

D4



● Drop Point

Ⓡ Repeater

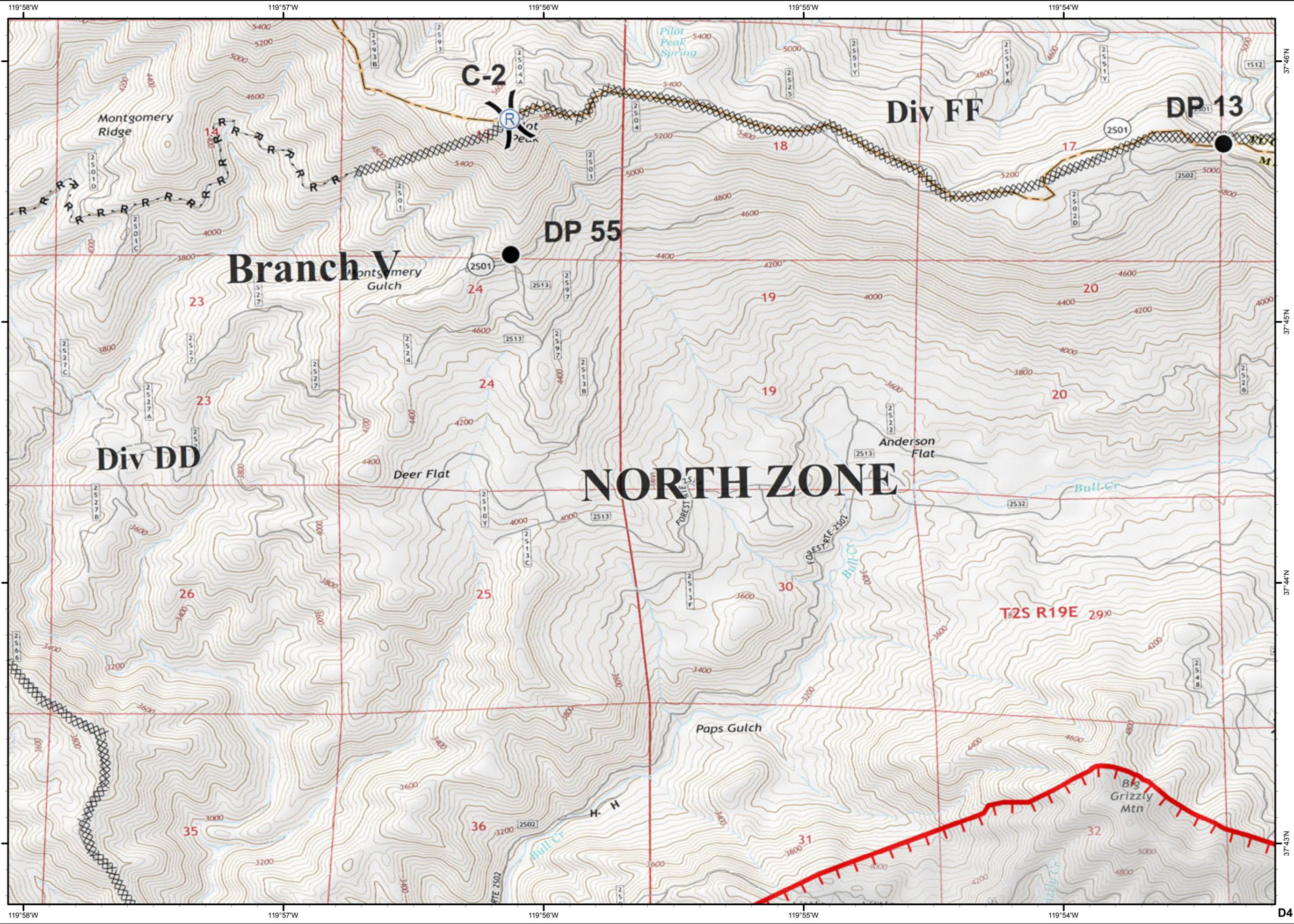
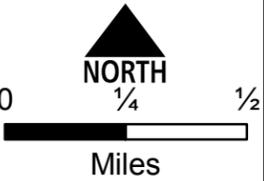
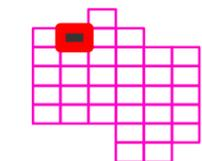
⌋ Division Break

┌ Uncontrolled Fire Edge

XXXX Completed Dozer Line

H - H Completed Hand Line

R - R Road as Completed Line



Ferguson
CA-SNF-745

IAP Tiles
07/26/2018
Day Shift

D5



● Drop Point

⊕ Helibase

⎓ Division Break

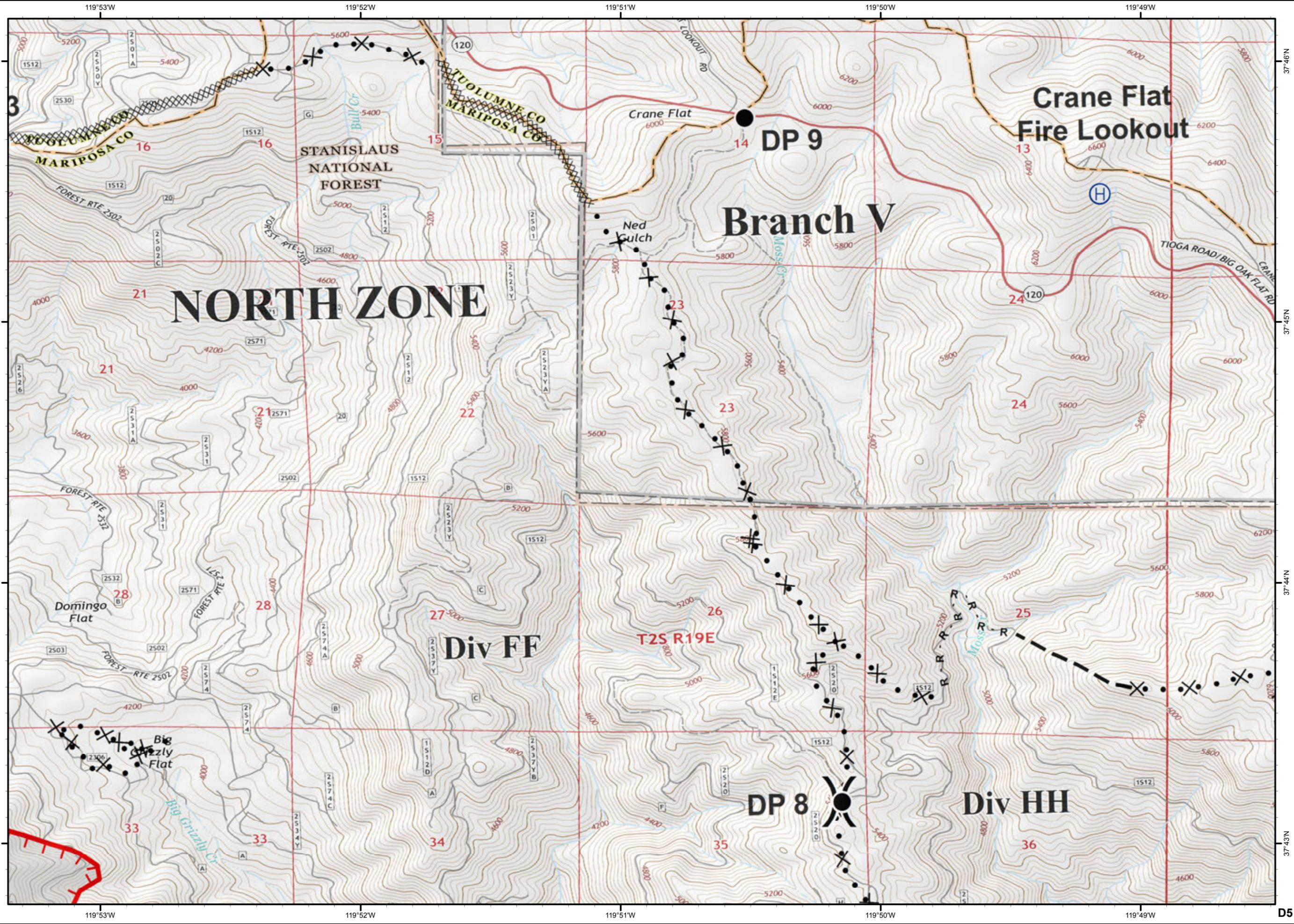
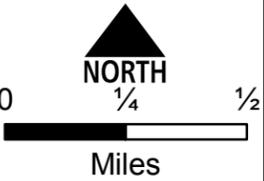
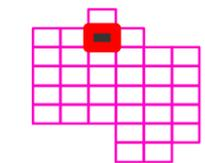
┌ Uncontrolled Fire Edge

⊗ Completed Dozer Line

R - R Road as Completed Line

⊗ Proposed Dozer Line

— Planned Fire Line



D5

Ferguson
CA-SNF-745

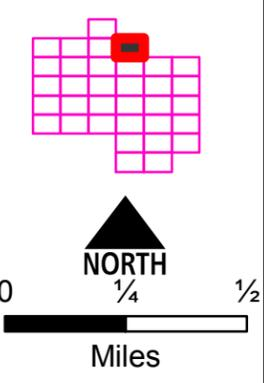
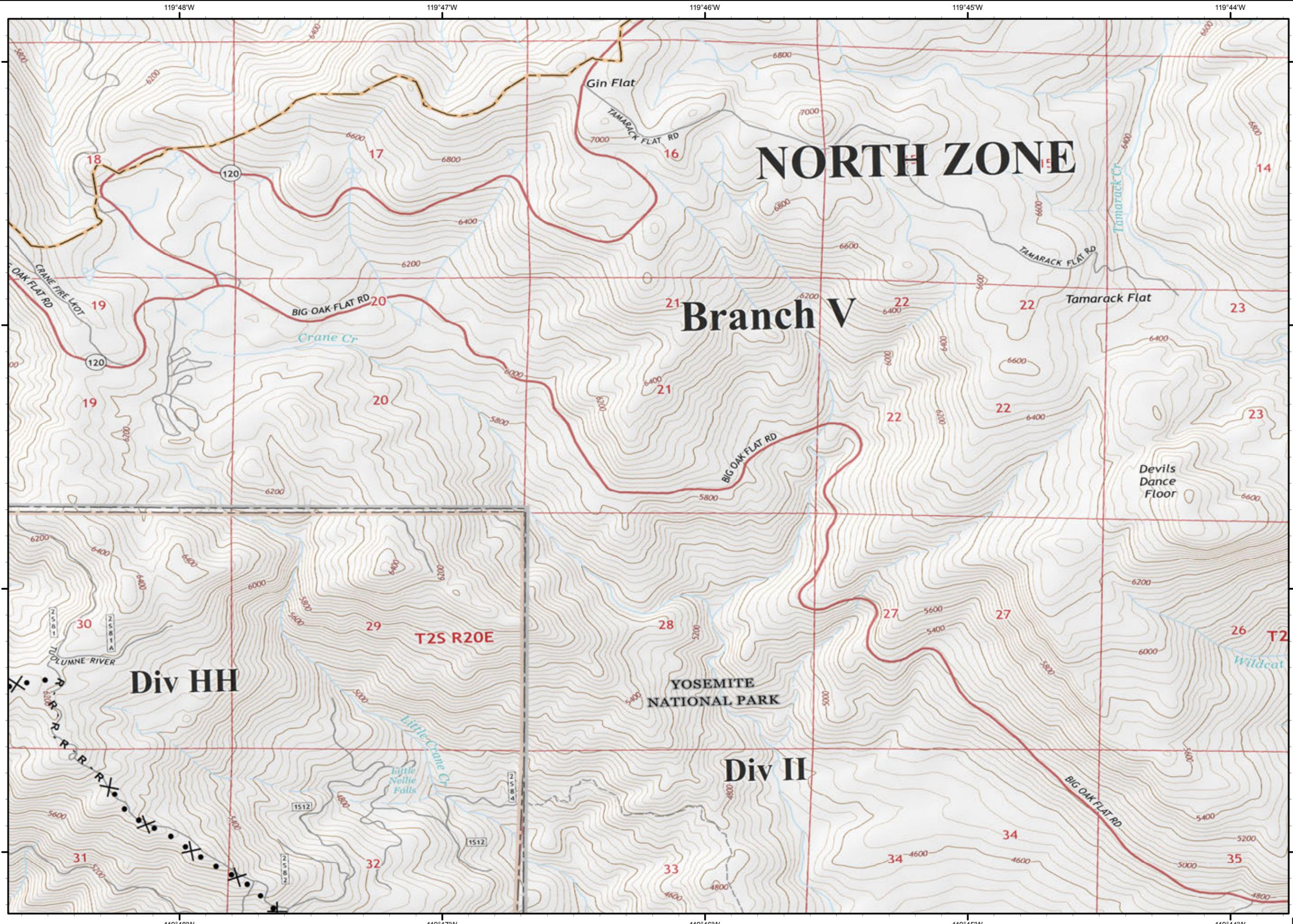
IAP Tiles
07/26/2018
Day Shift

D6



R - R Road as Completed Line

X • Proposed Dozer Line



D6

Ferguson
CA-SNF-745

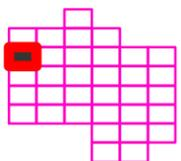
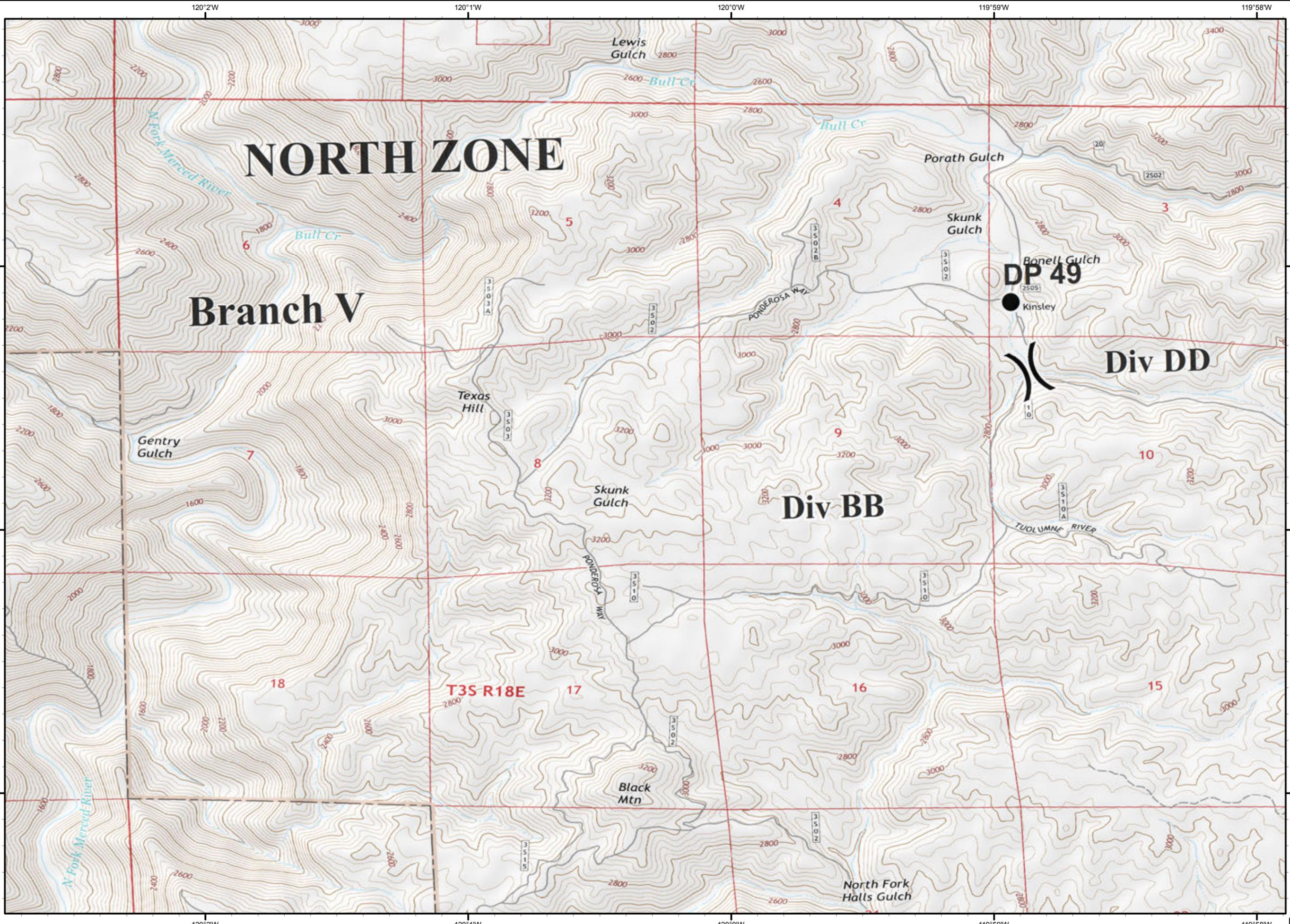
IAP Tiles
07/26/2018
Day Shift

E3



● Drop Point

⎸ Division Break



NORTH



Miles

37°42'N

37°41'N

37°40'N

E3

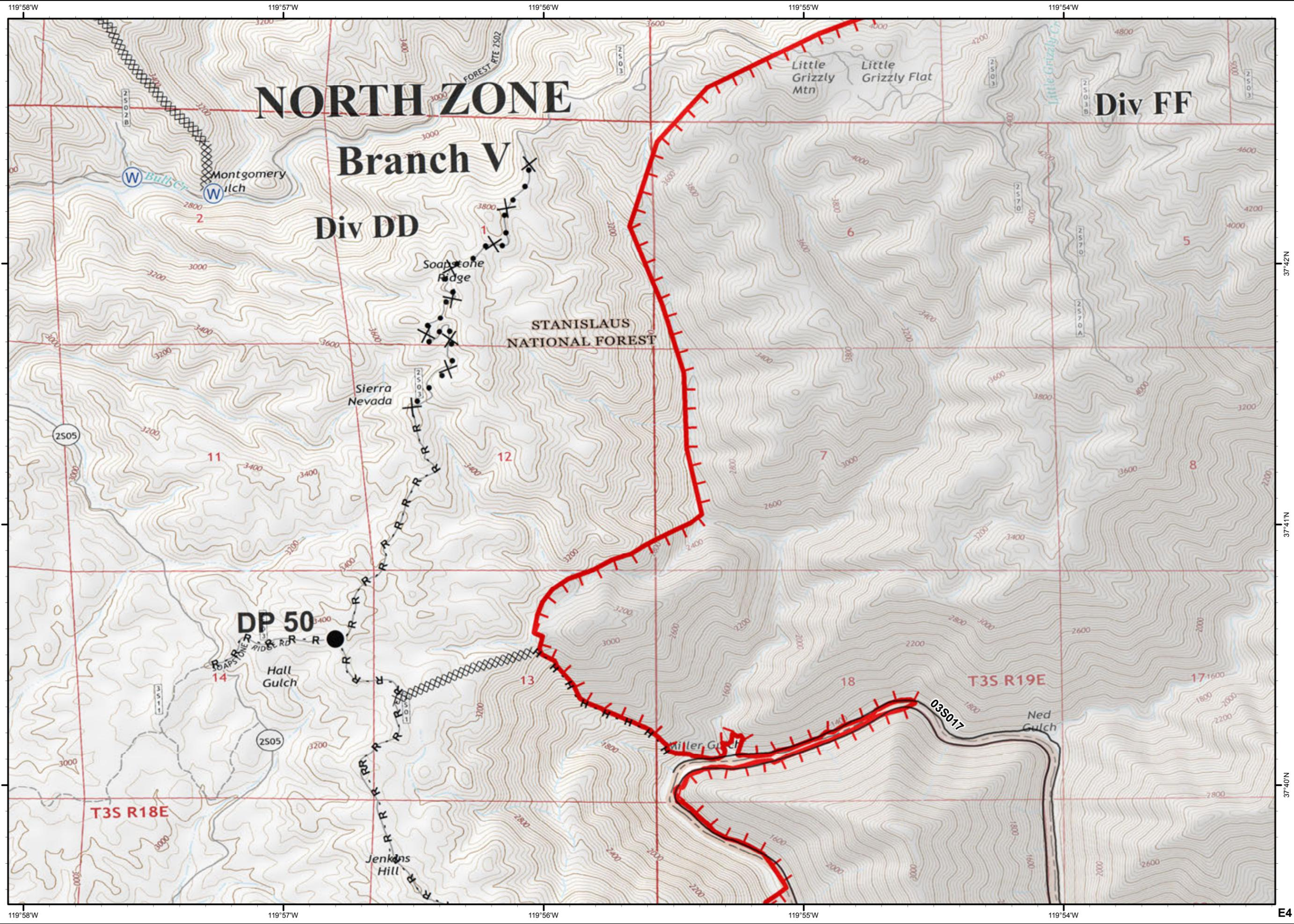
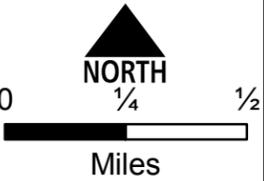
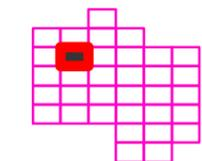
Ferguson
CA-SNF-745

IAP Tiles
07/26/2018
Day Shift

E4



- Drop Point
- W Water Source
- └ Uncontrolled Fire Edge
- XXXX Completed Dozer Line
- H - H Completed Hand Line
- R - R Road as Completed Line
- ⊗ ● Proposed Dozer Line



NORTH ZONE

Branch V

Div DD

Div FF

STANISLAUS
NATIONAL FOREST

DP 50

T3S R18E

T3S R19E

E4

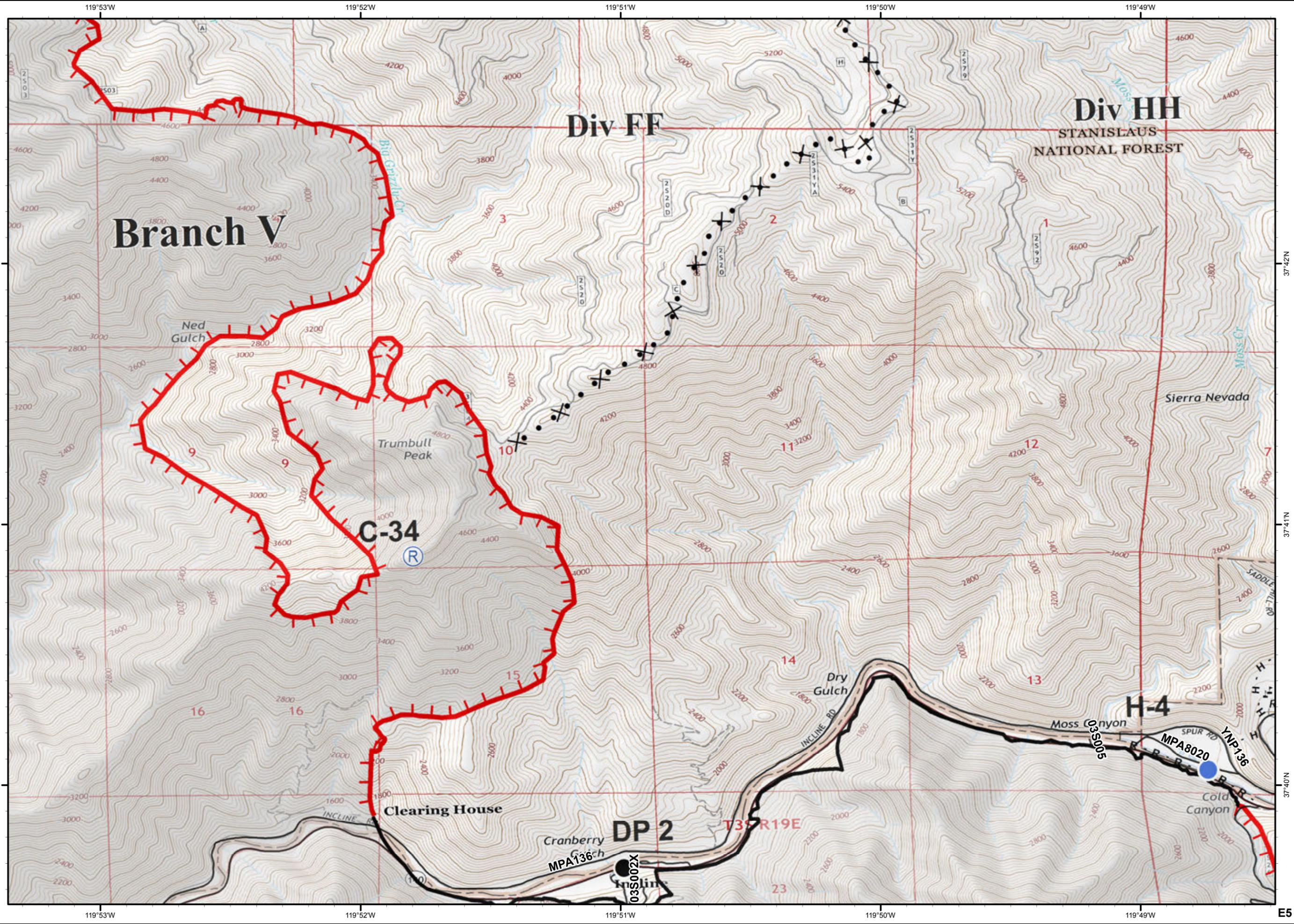
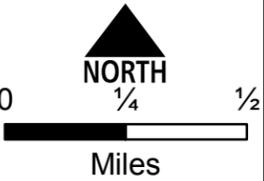
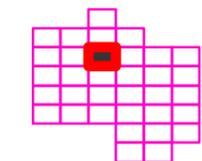
Ferguson CA-SNF-745

IAP Tiles
07/26/2018
Day Shift

E5



- Drop Point
- Helispot
- Ⓜ Repeater
- ▬ Uncontrolled Fire Edge
- ▬ Completed Line
- H - H Completed Hand Line
- R - R Road as Completed Line
- ⊗ ● Proposed Dozer Line



E5

Ferguson
CA-SNF-745

IAP Tiles
07/26/2018
Day Shift

E6



Dip Site



Drop Point



Division Break



Branch Break

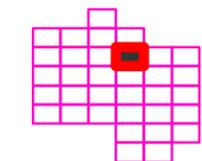
Uncontrolled Fire Edge

Completed Line

H - H Completed Hand Line

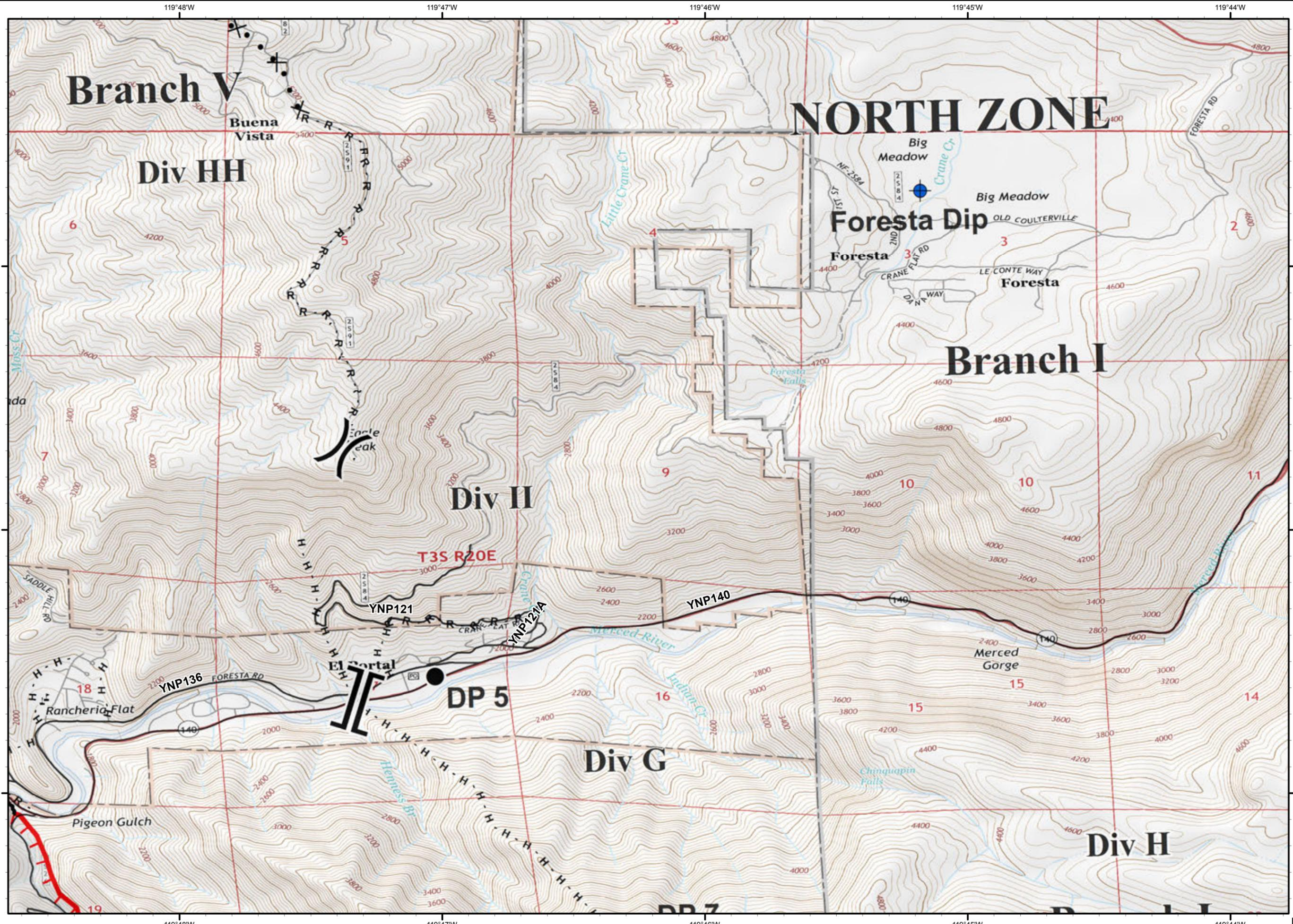
R - R Road as Completed Line

Proposed Dozer Line



0 1/4 1/2

Miles



37°42'N

37°41'N

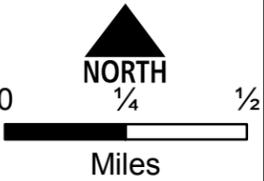
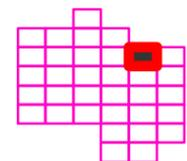
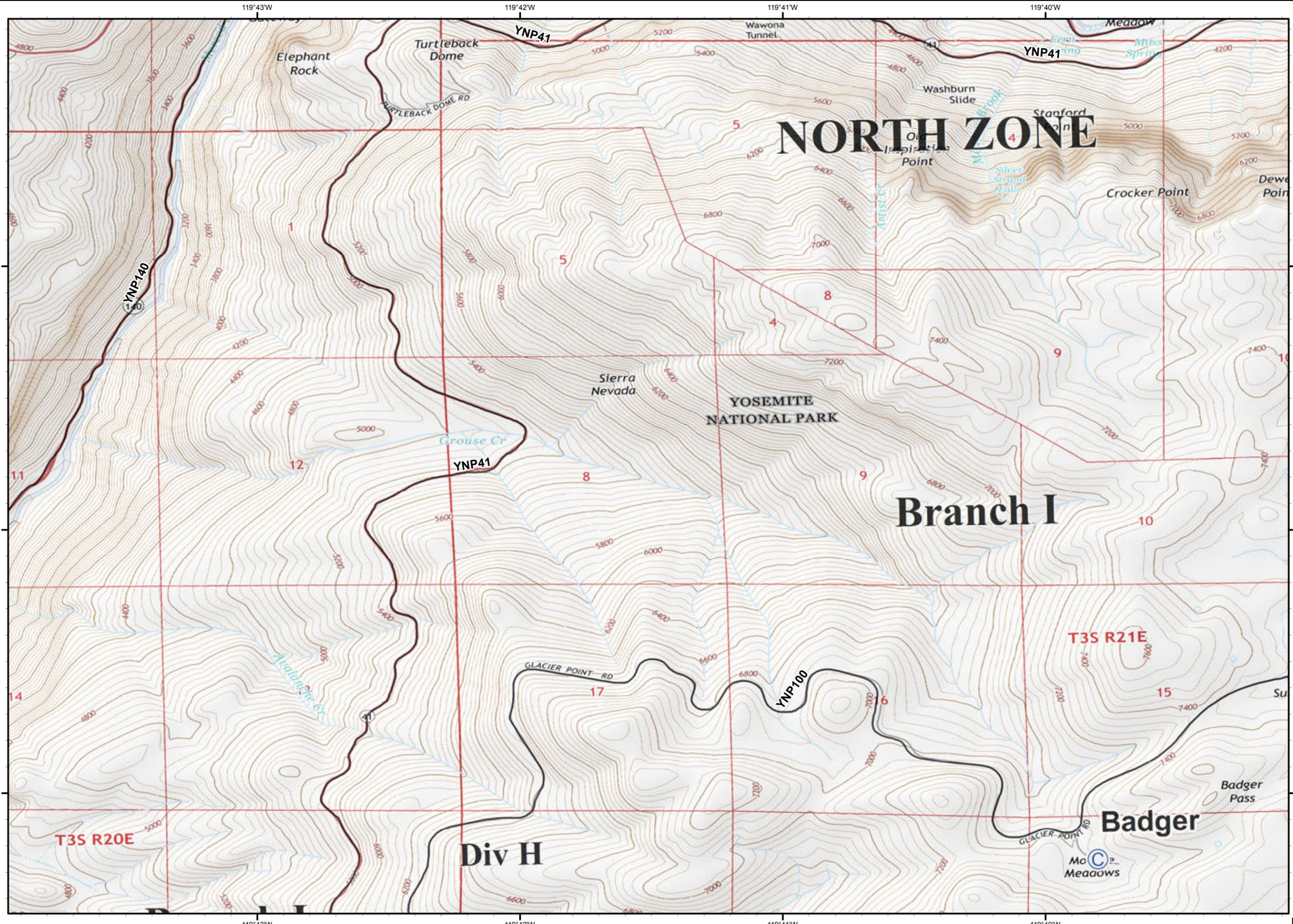
37°40'N

E6

Ferguson
CA-SNF-745

IAP Tiles
07/26/2018
Day Shift

E7

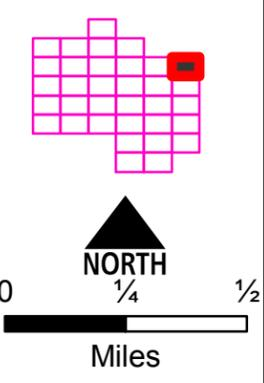
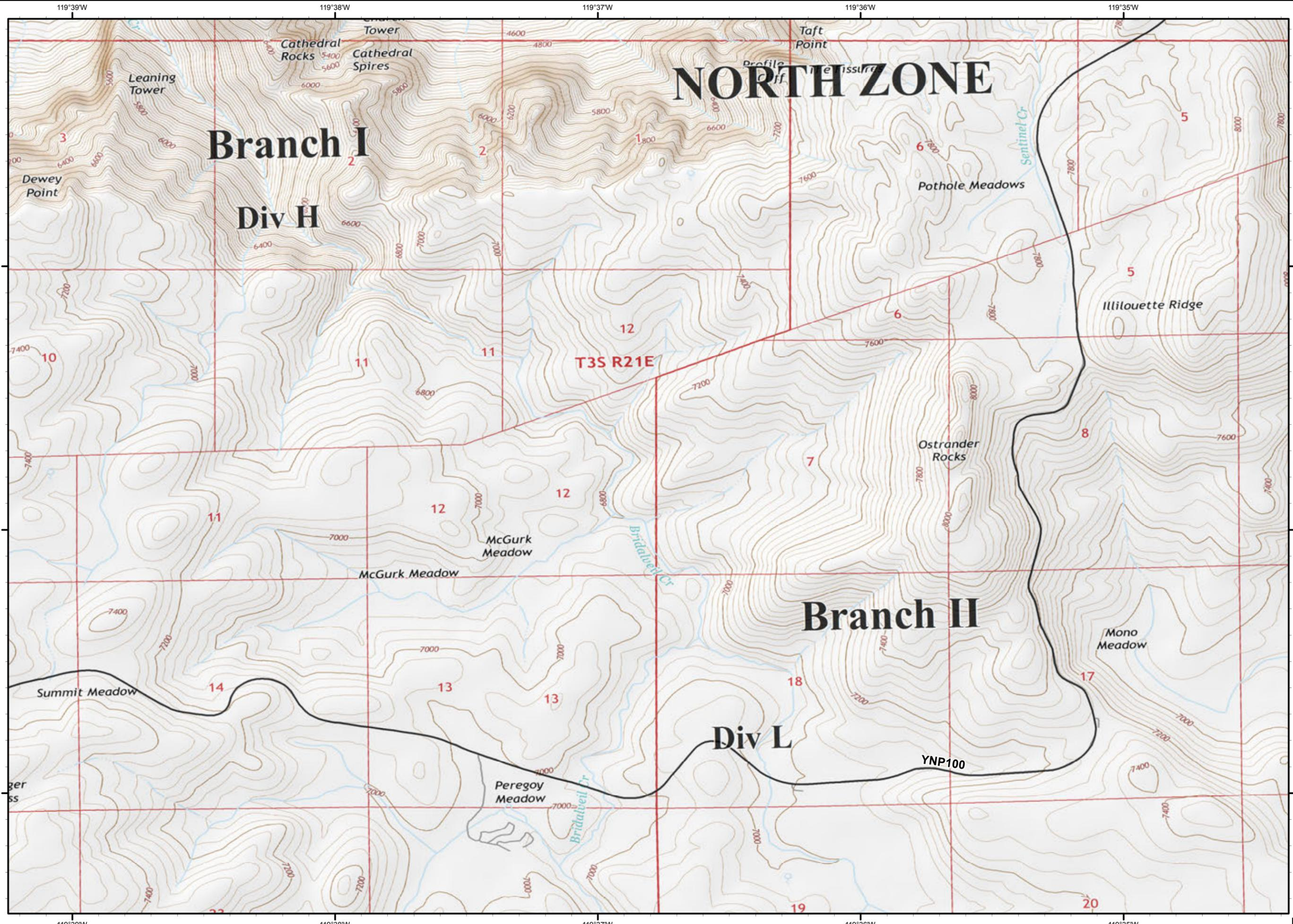


E7

Ferguson
CA-SNF-745

IAP Tiles
07/26/2018
Day Shift

E8



37°42'N

37°41'N

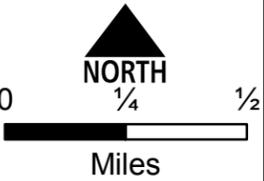
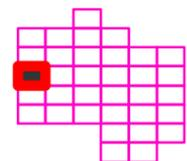
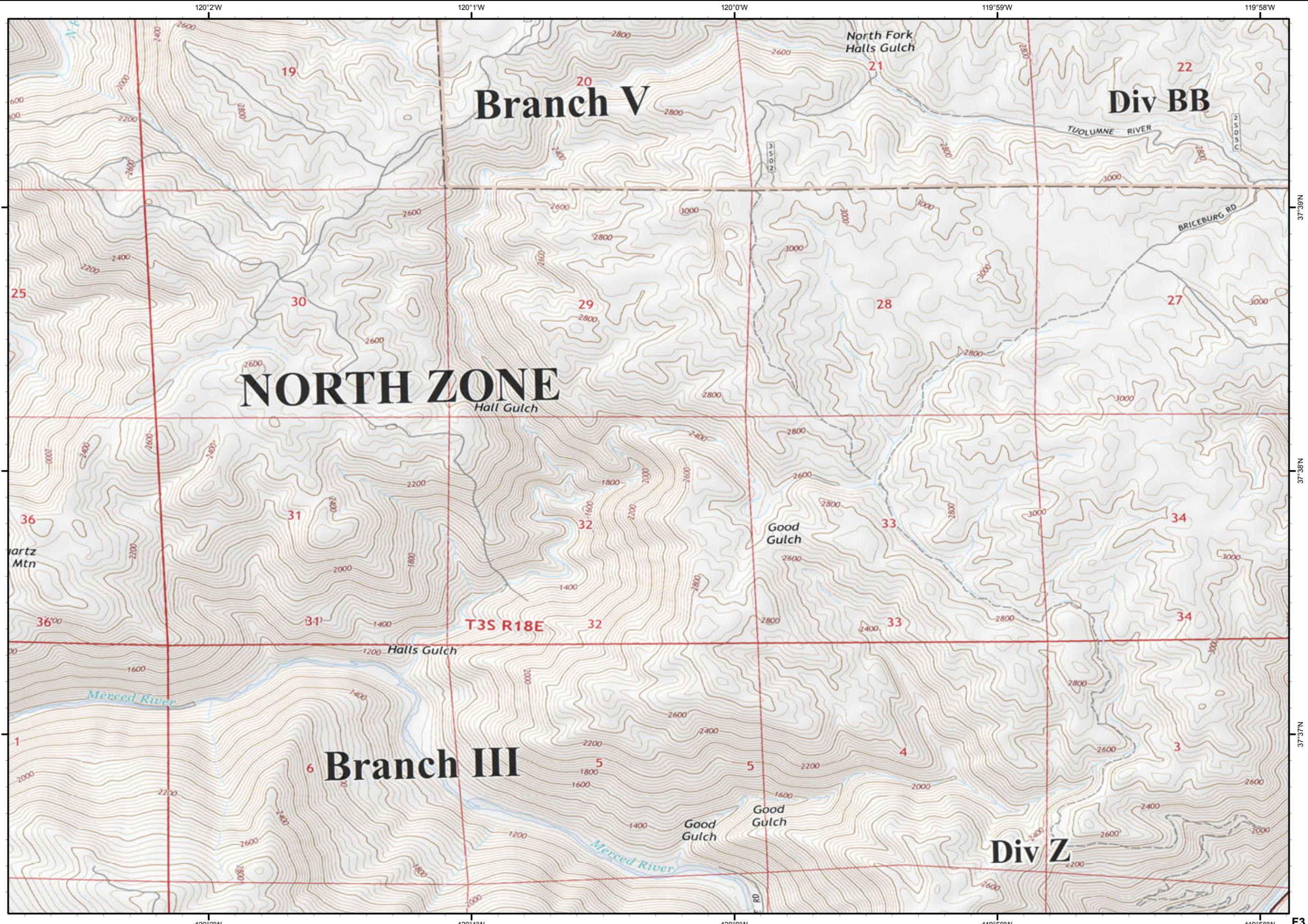
37°40'N

E8

Ferguson
CA-SNF-745

IAP Tiles
07/26/2018
Day Shift

F3



F3

Ferguson
CA-SNF-745

IAP Tiles
07/26/2018
Day Shift

F4




Dip Site



Drop Point



Helispot



Branch Break

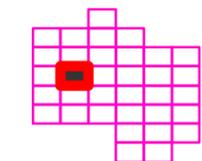
Uncontrolled Fire Edge

Completed Line

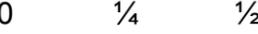
Completed Dozer Line

H - H Completed Hand Line

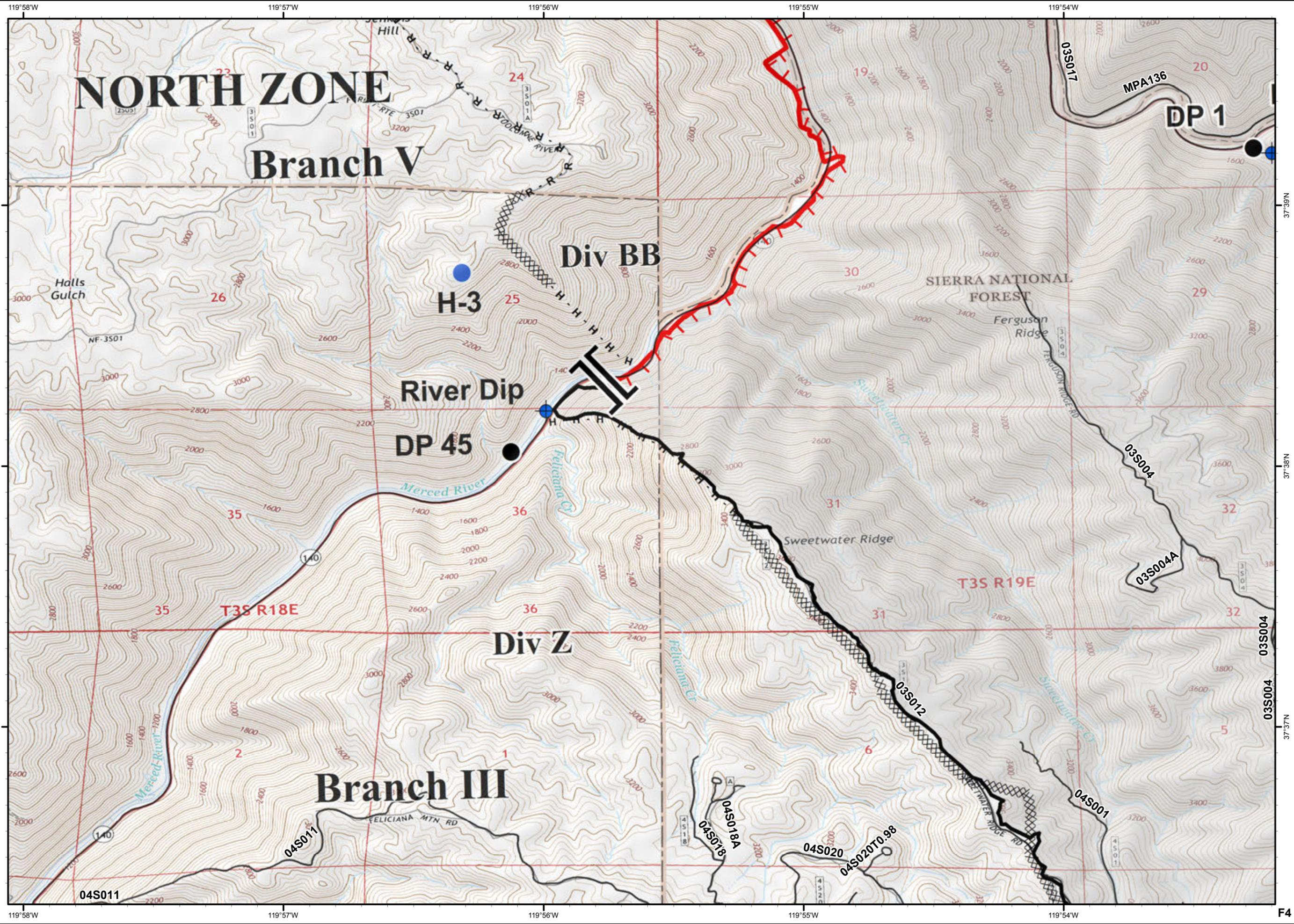
R - R Road as Completed Line



NORTH



Miles



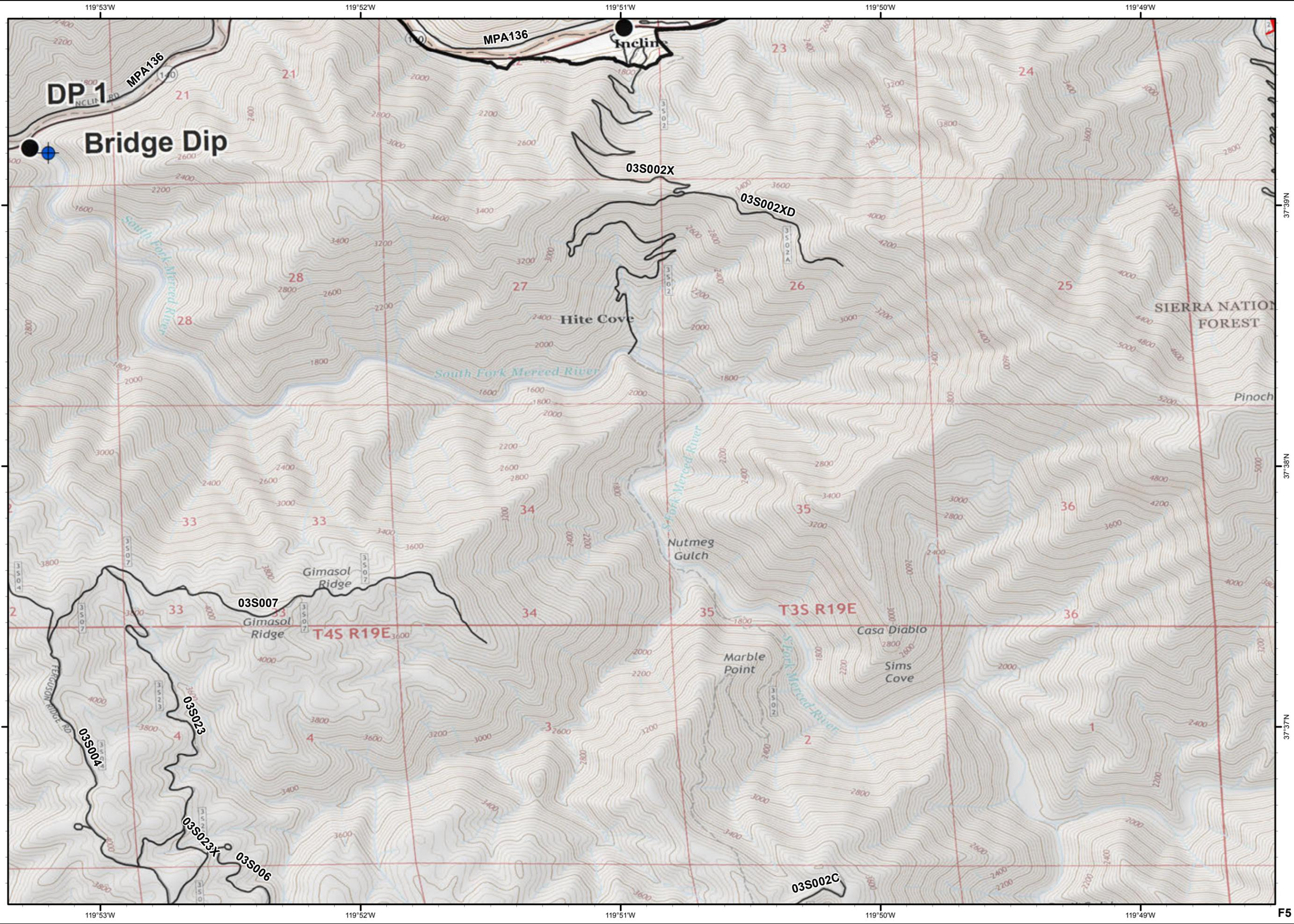
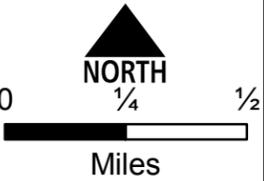
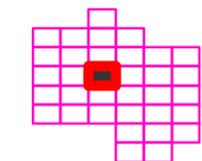
Ferguson CA-SNF-745

IAP Tiles
07/26/2018
Day Shift

F5



- Dip Site
- Drop Point
- Uncontrolled Fire Edge
- Completed Line



37°39'N
37°38'N
37°37'N
F5

Ferguson
CA-SNF-745

IAP Tiles
07/26/2018
Day Shift

F6



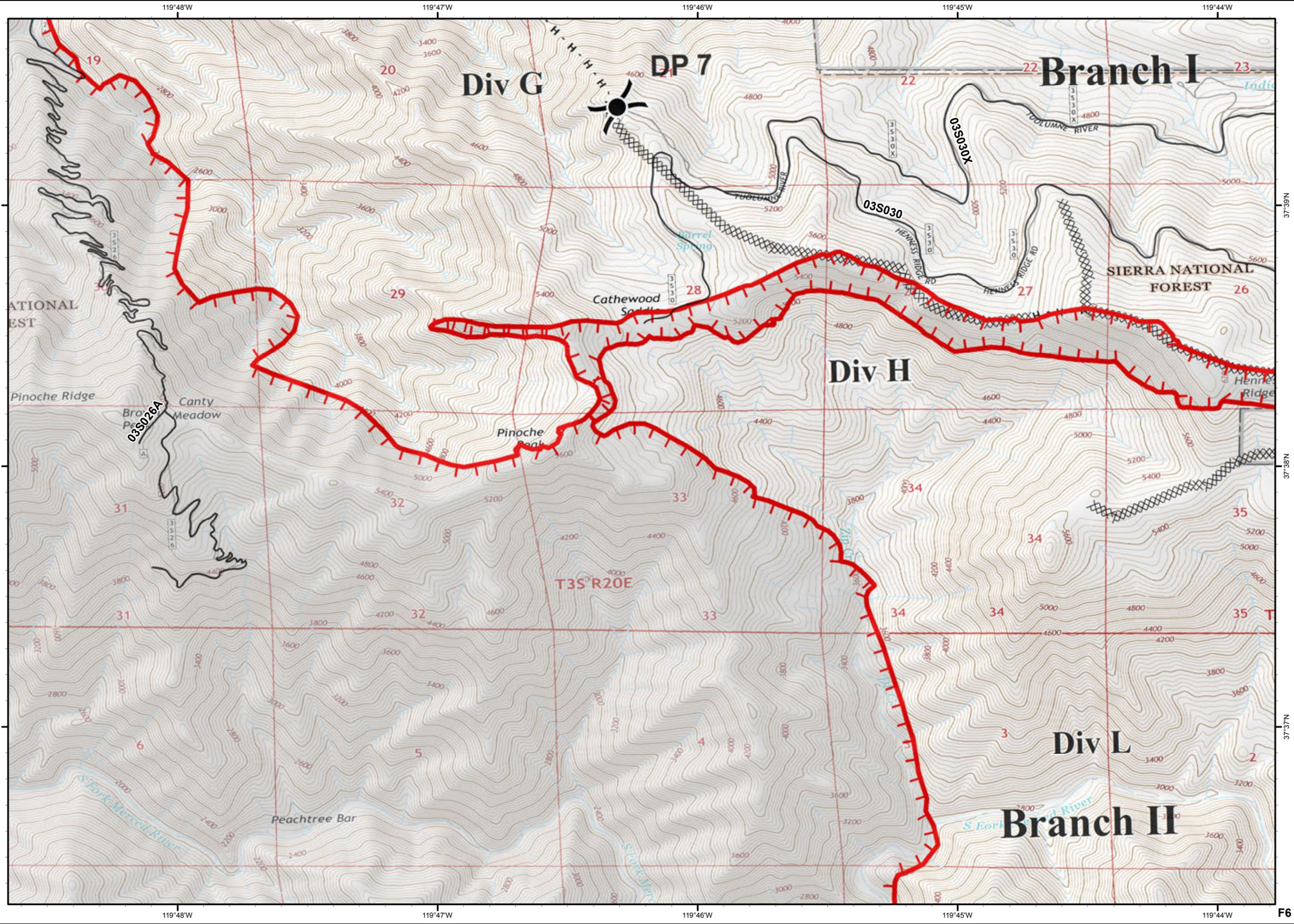
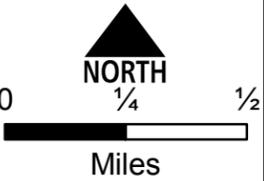
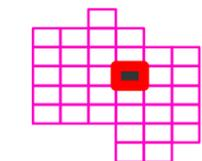
● Drop Point

) Division Break

└─┘ Uncontrolled Fire Edge

XXXX Completed Dozer Line

H - H Completed Hand Line



Ferguson
CA-SNF-745

IAP Tiles
07/26/2018
Day Shift

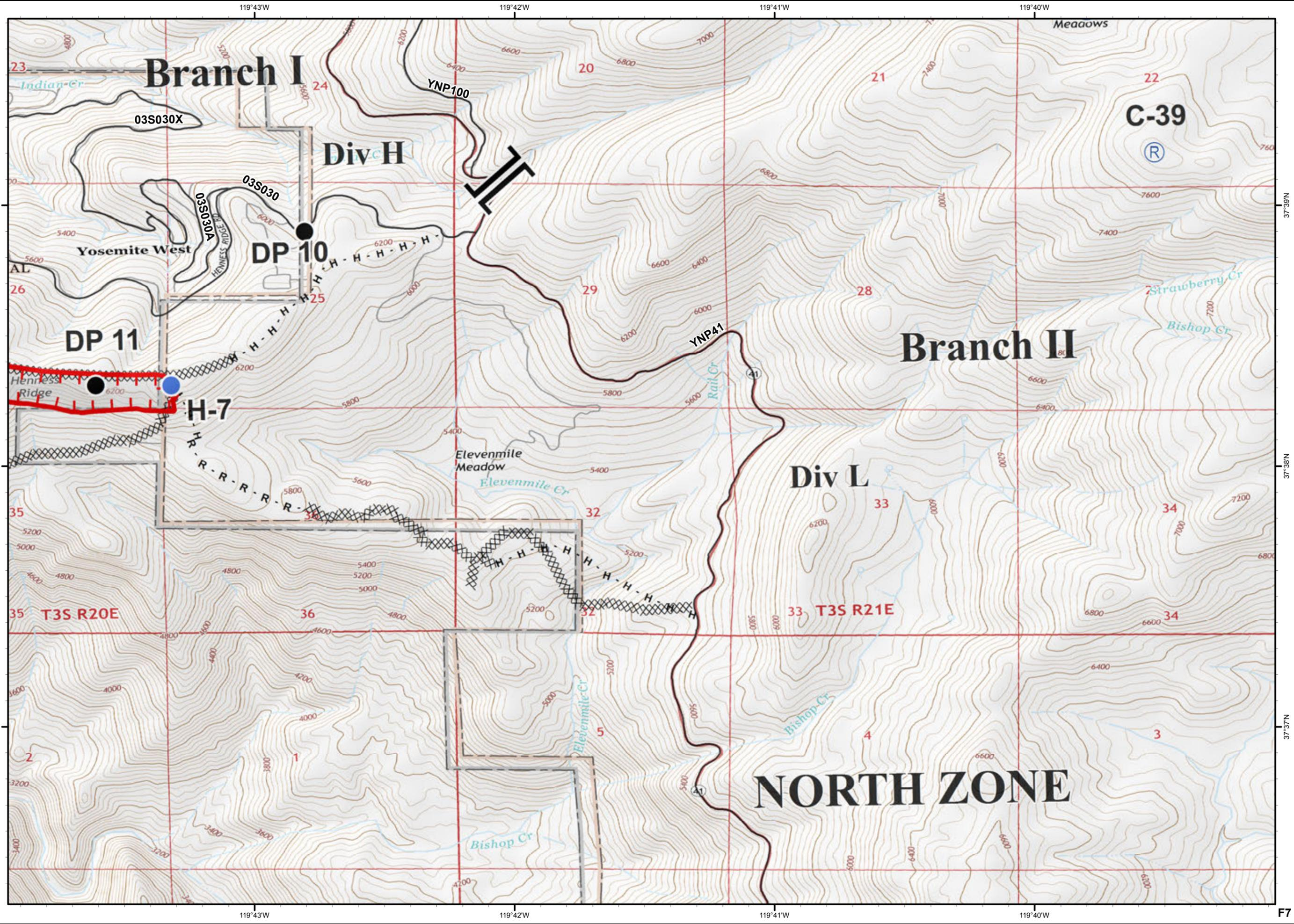
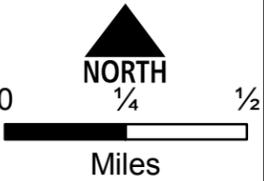
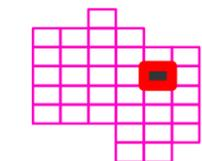
F7



- Camp
- Drop Point
- Helispot
- Repeater



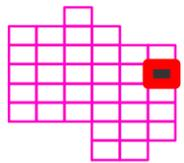
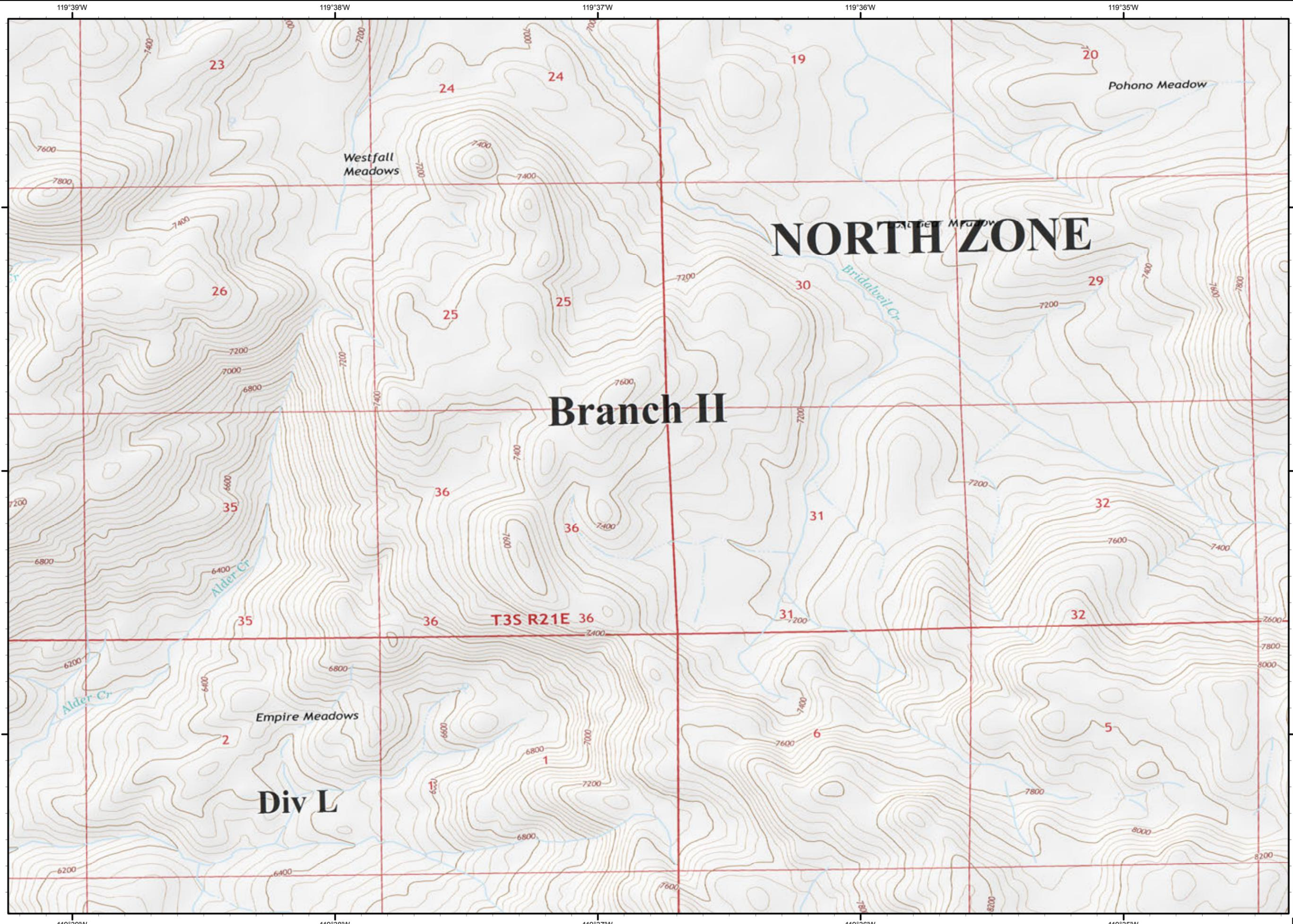
- Uncontrolled Fire Edge
- Completed Dozer Line
- H - H Completed Hand Line
- R - R Road as Completed Line



Ferguson
CA-SNF-745

IAP Tiles
07/26/2018
Day Shift

F8



0 1/4 1/2

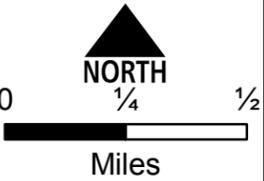
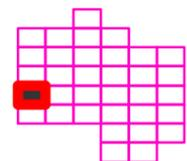
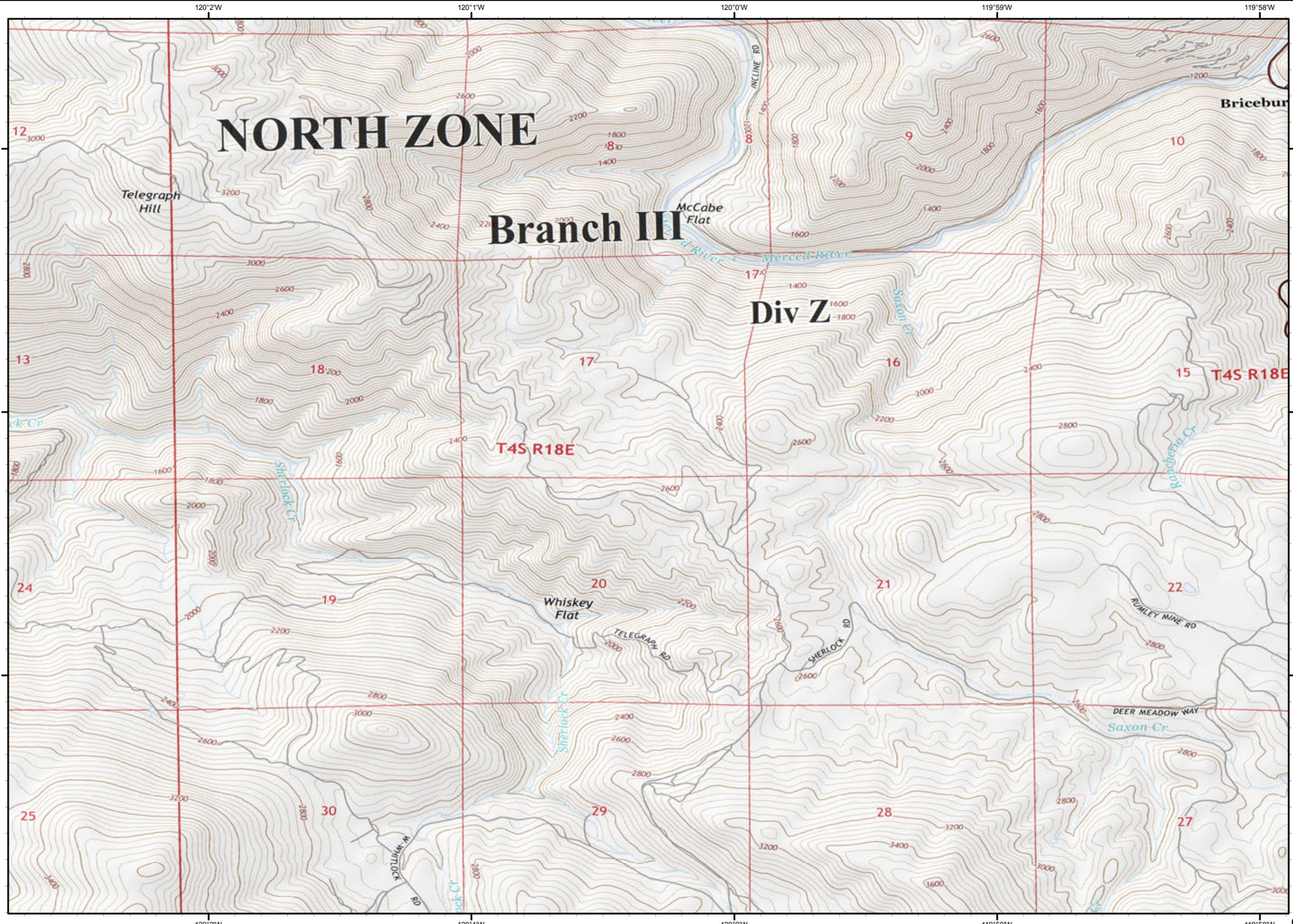
Miles

F8

Ferguson
CA-SNF-745

IAP Tiles
07/26/2018
Day Shift

G3



Ferguson
CA-SNF-745

IAP Tiles
07/26/2018
Day Shift

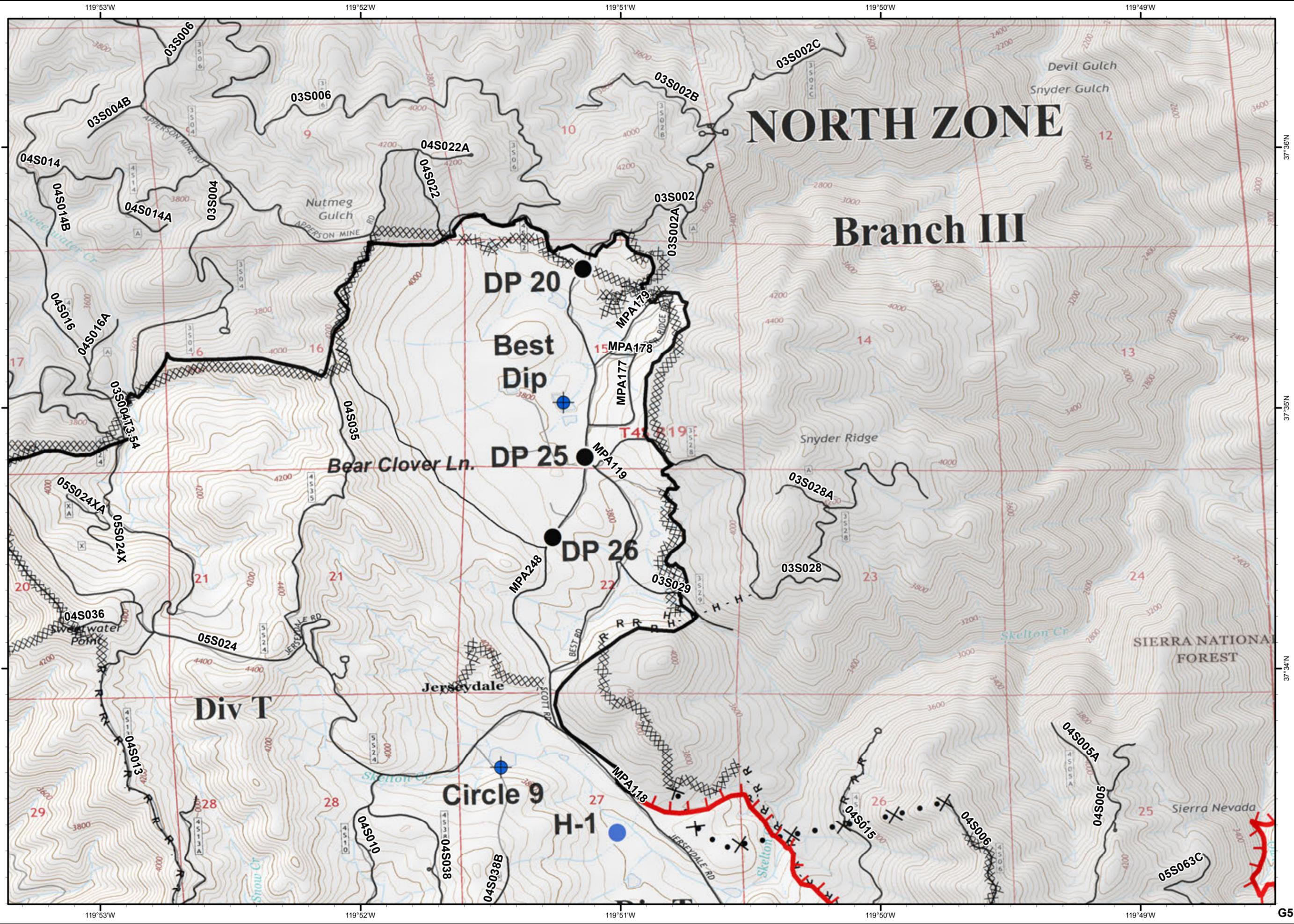
G5



- Dip Site
- Drop Point
- Helispot
- Uncontrolled Fire Edge
- Completed Line
- Completed Dozer Line
- H - H Completed Hand Line
- R - R Road as Completed Line
- Proposed Dozer Line

NORTH

0 1/4 1/2 Miles



37°56'N
37°55'N
37°54'N
G5

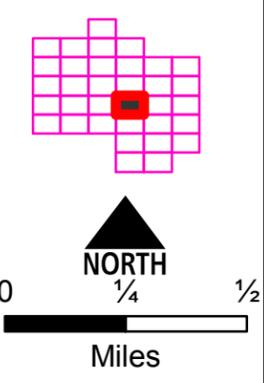
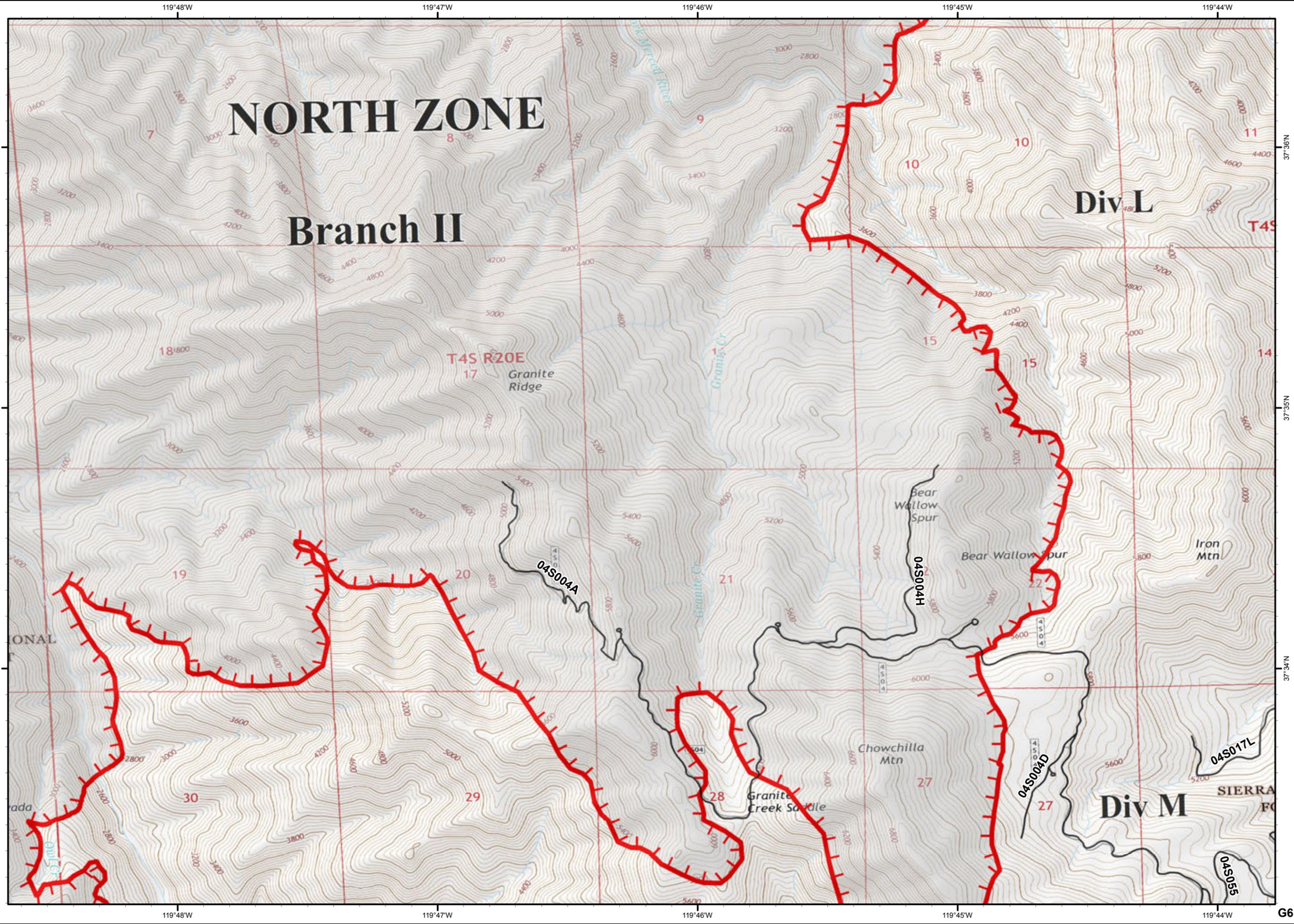
Ferguson
CA-SNF-745

IAP Tiles
07/26/2018
Day Shift

G6



Uncontrolled Fire Edge



G6

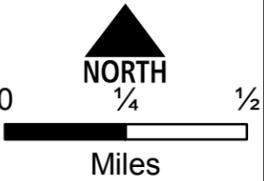
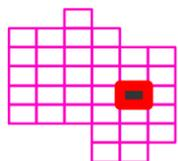
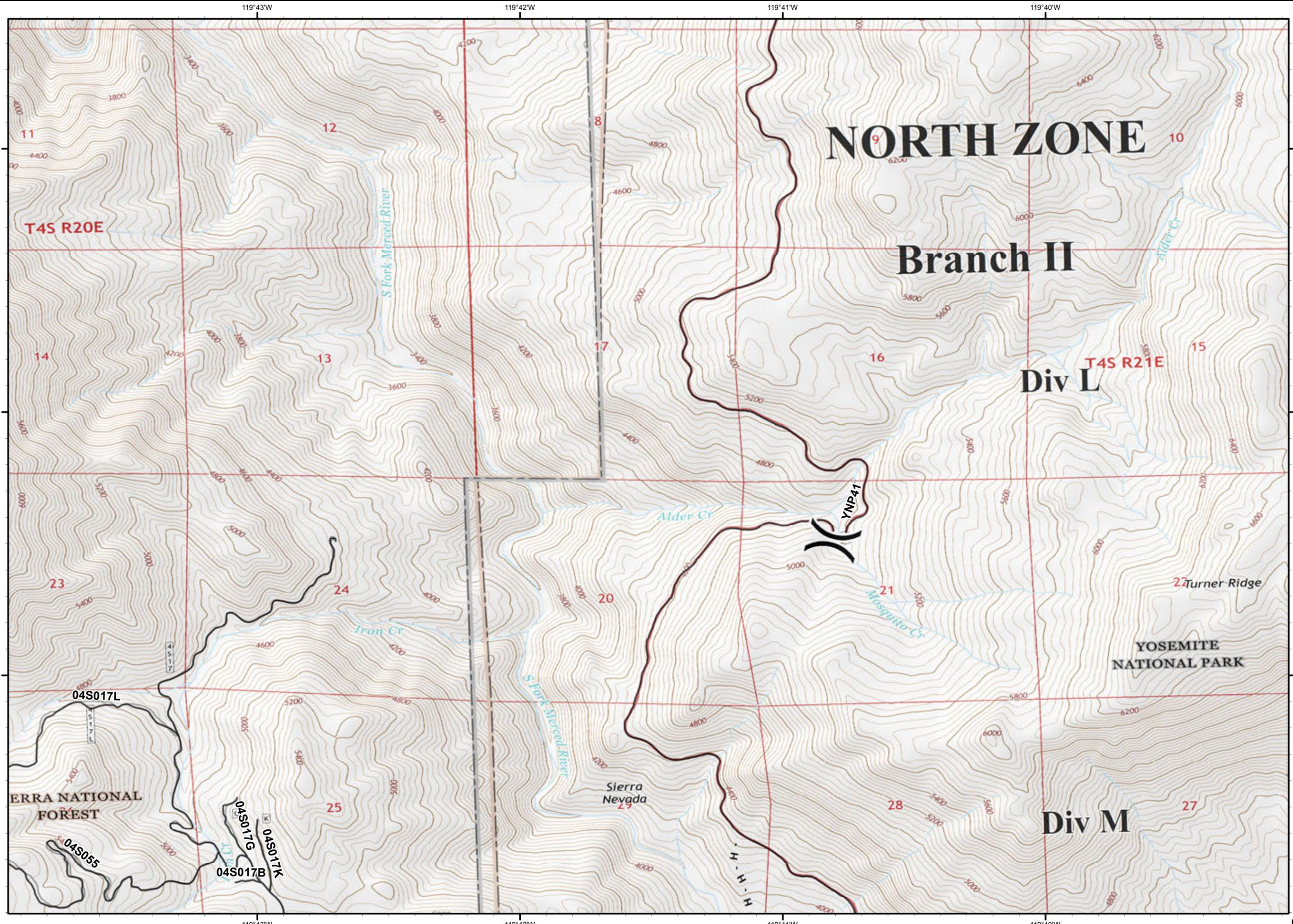
Ferguson
CA-SNF-745

IAP Tiles
07/26/2018
Day Shift

G7



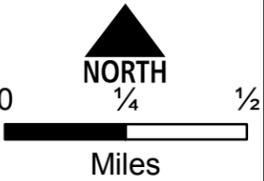
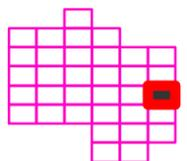
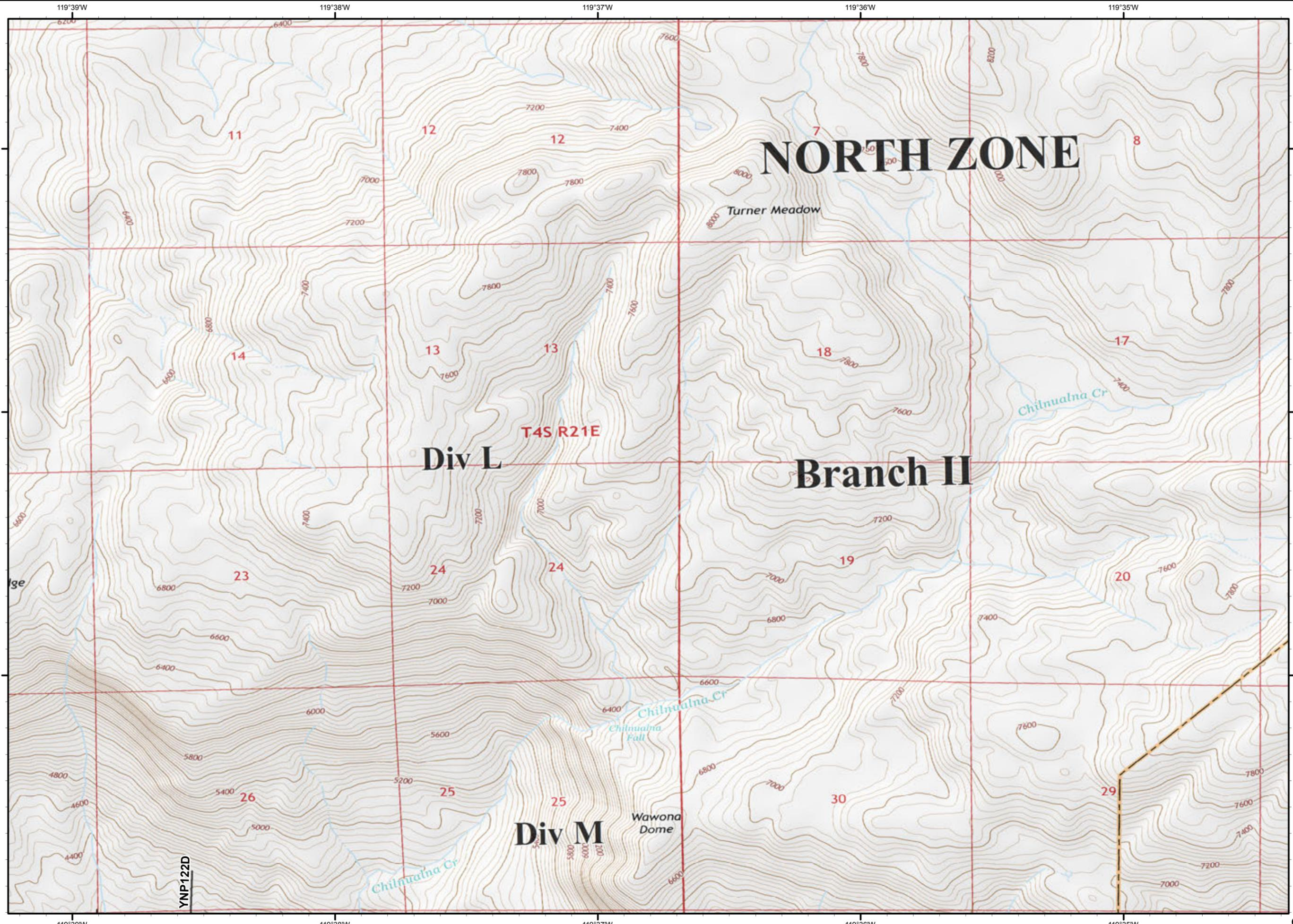
H - H Completed Hand Line



Ferguson
CA-SNF-745

IAP Tiles
07/26/2018
Day Shift

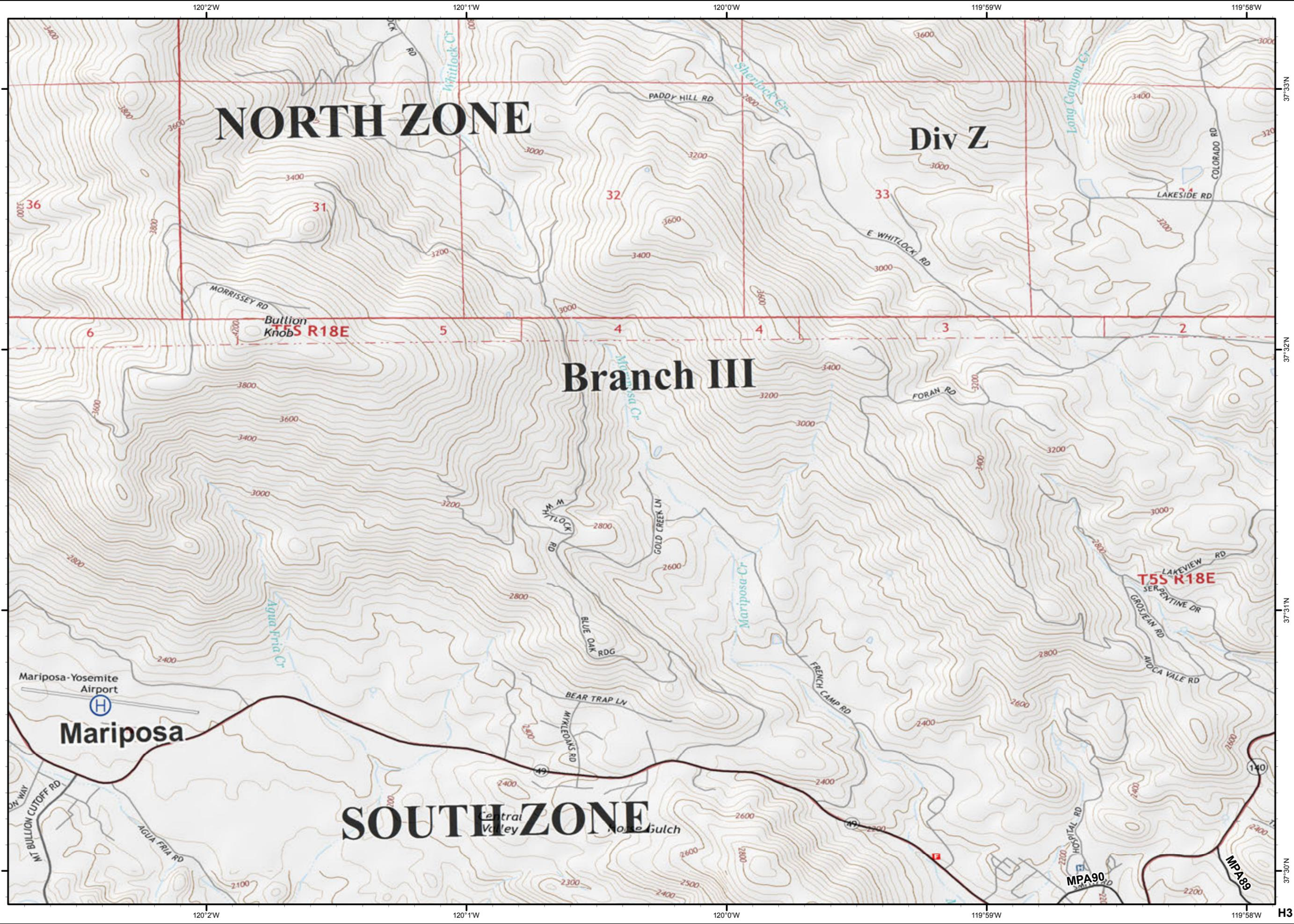
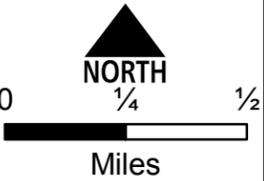
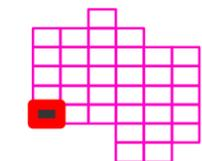
G8



Ferguson
CA-SNF-745

IAP Tiles
07/26/2018
Day Shift

H3



37°33'N
37°32'N
37°31'N
37°30'N

120°2'W 120°1'W 120°0'W 119°59'W 119°58'W

120°2'W 120°1'W 120°0'W 119°59'W 119°58'W

H3

Ferguson
CA-SNF-745

IAP Tiles
07/26/2018
Day Shift

H4



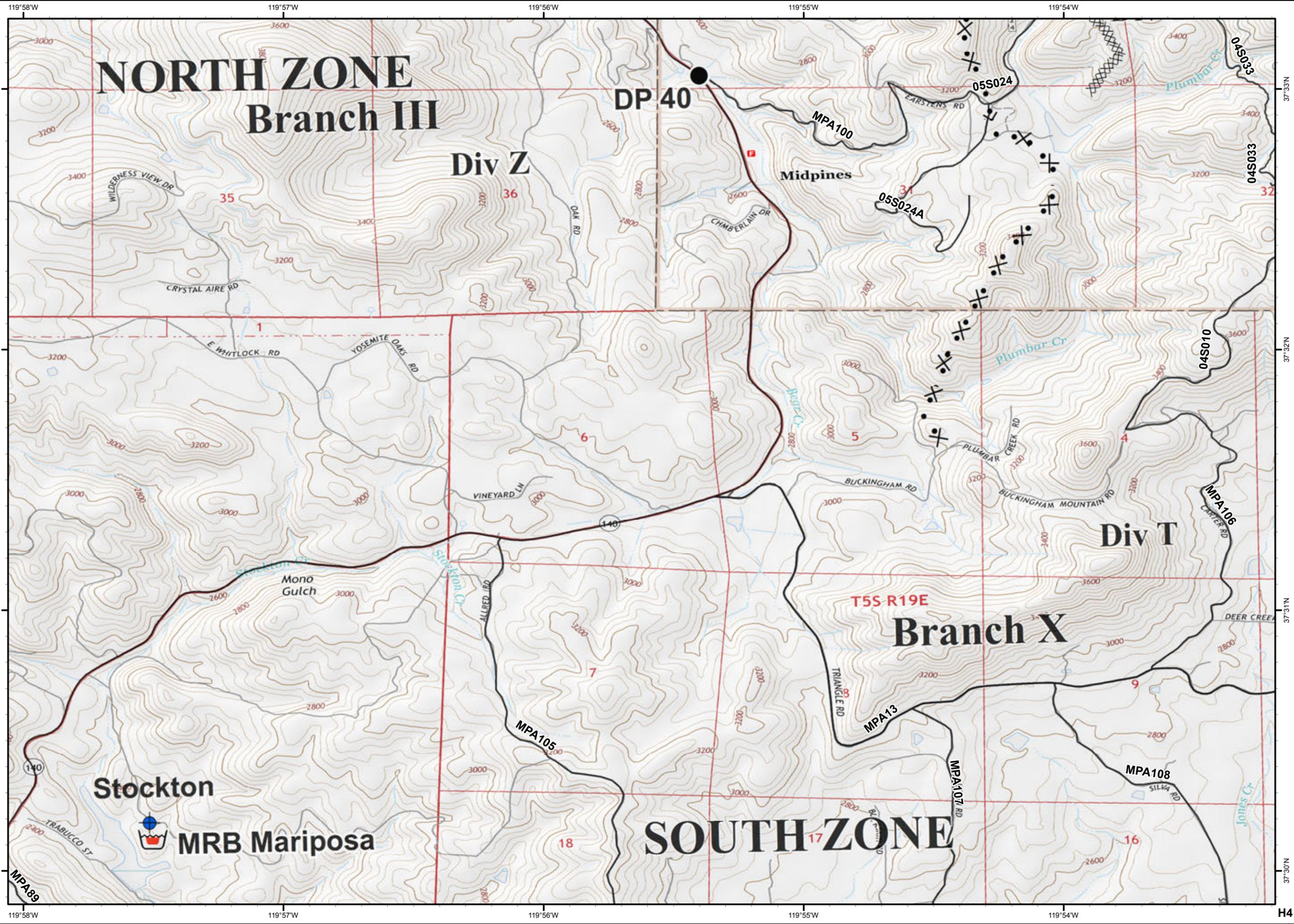
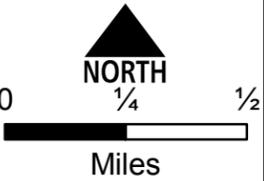
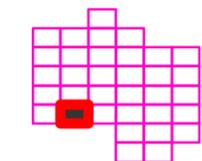
Dip Site

Drop Point

Retardant/Mud Pit

Completed Dozer Line

Proposed Dozer Line



119°58'W 119°57'W 119°56'W 119°55'W 119°54'W 37°33'N 37°32'N 37°31'N 37°30'N H4

Ferguson CA-SNF-745

IAP Tiles
07/26/2018
Day Shift

H6



● Drop Point

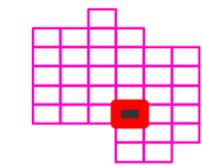
Ⓡ Repeater

⎵ Division Break

└─┘ Uncontrolled Fire Edge

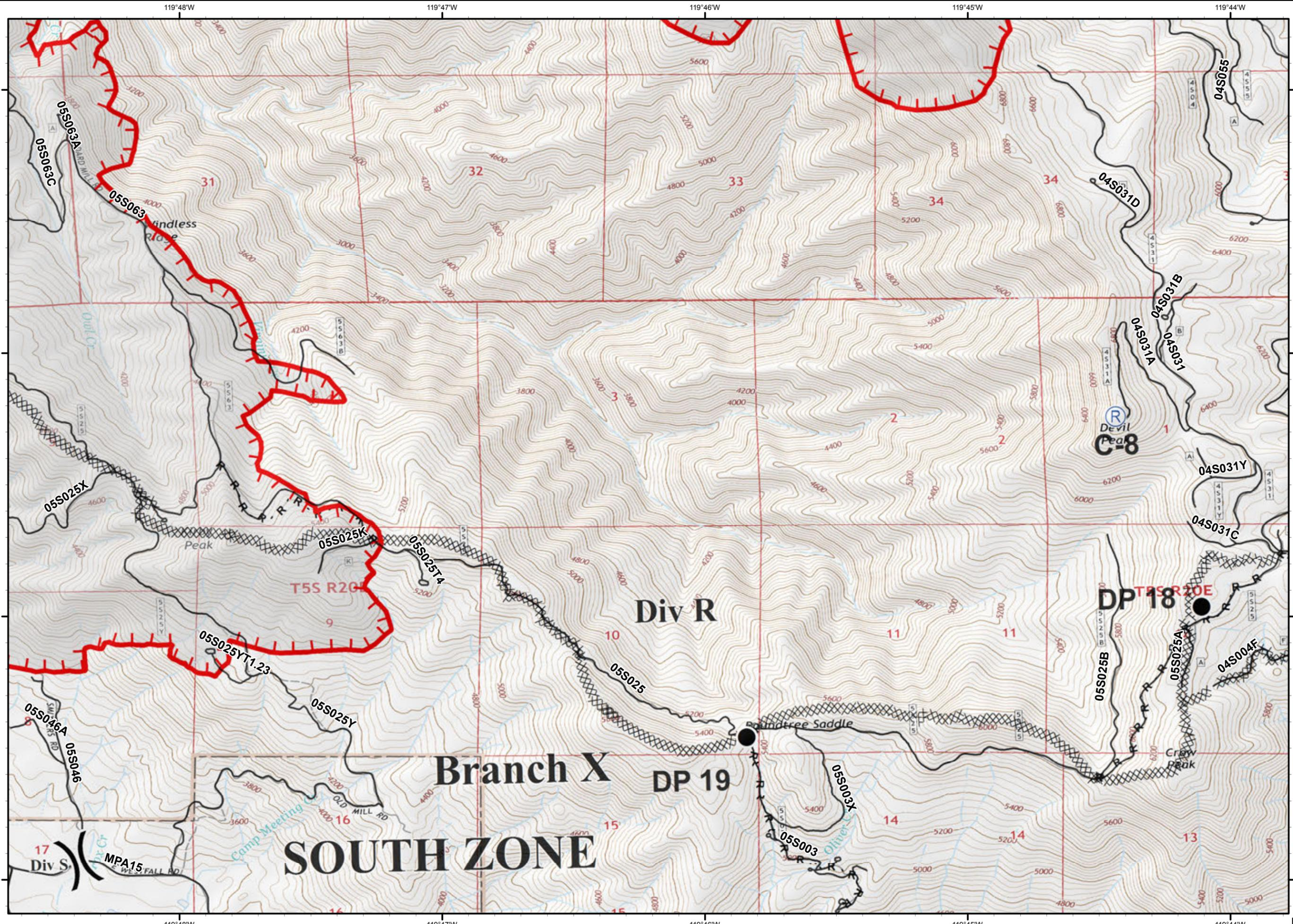
XXXX Completed Dozer Line

R - R Road as Completed Line



0 1/4 1/2

Miles



Ferguson CA-SNF-745

IAP Tiles
07/26/2018
Day Shift

H7



● Drop Point

Ⓜ Water Source

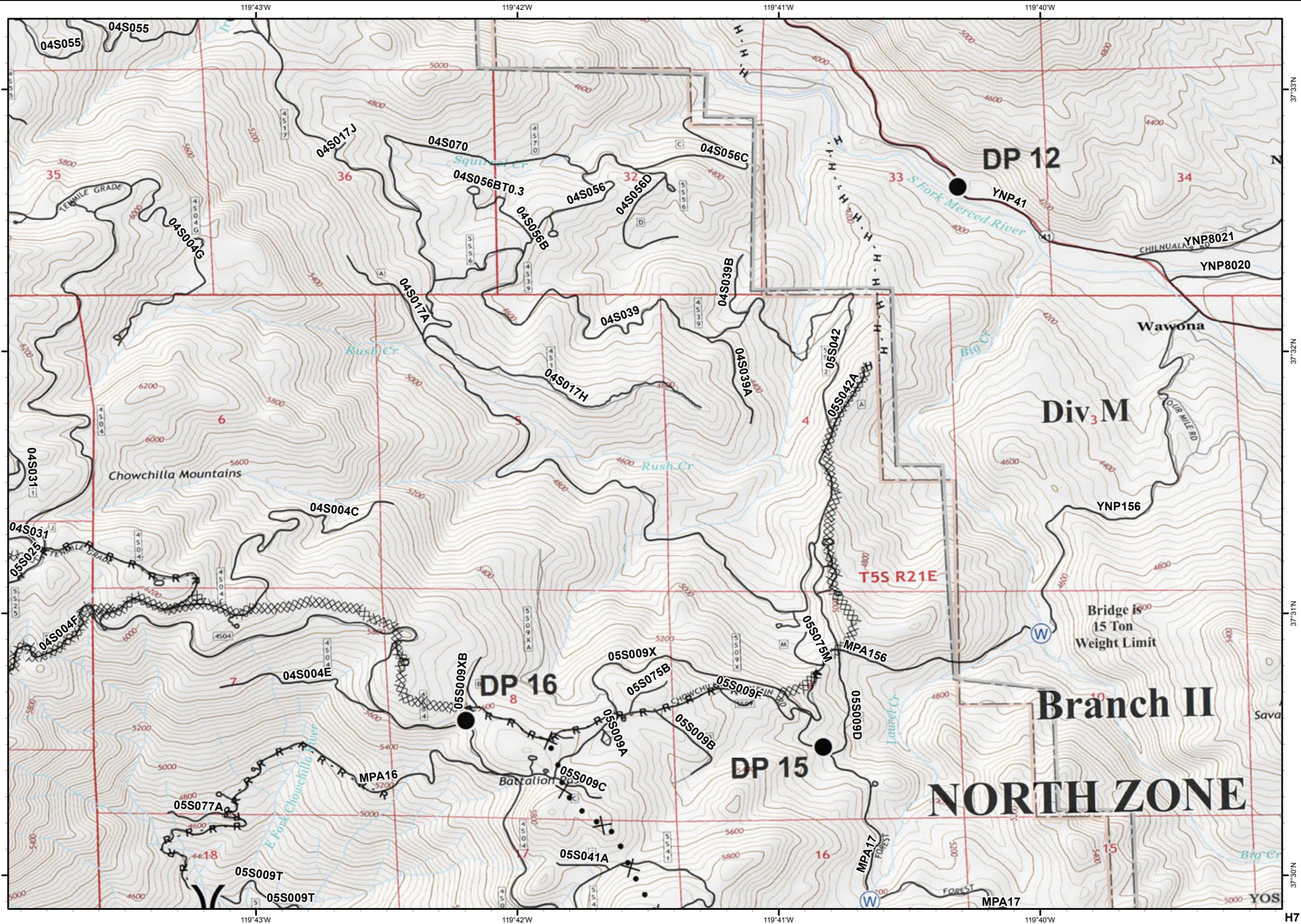
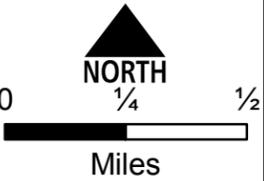
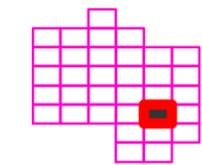
⎓ Division Break

⊗ Completed Dozer Line

H - H Completed Hand Line

R - R Road as Completed Line

⊗ ● Proposed Dozer Line



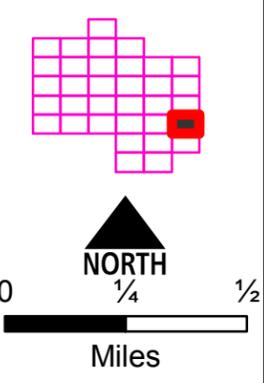
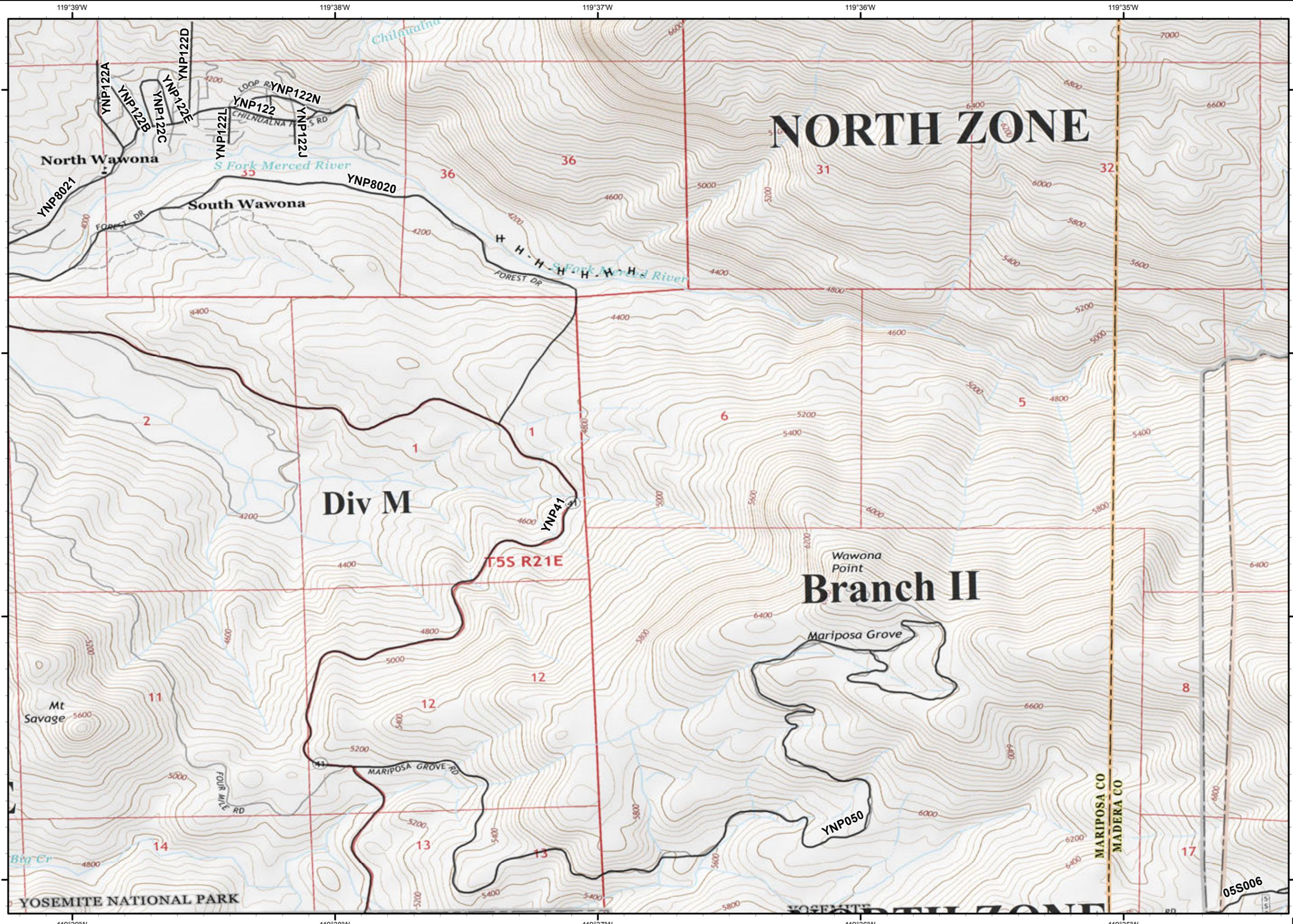
Ferguson
CA-SNF-745

IAP Tiles
07/26/2018
Day Shift

H8



H - H Completed Hand Line



Ferguson
CA-SNF-745

IAP Tiles
07/26/2018
Day Shift

16

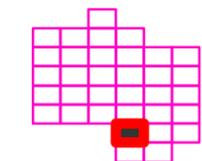


● Drop Point

⌋ Division Break

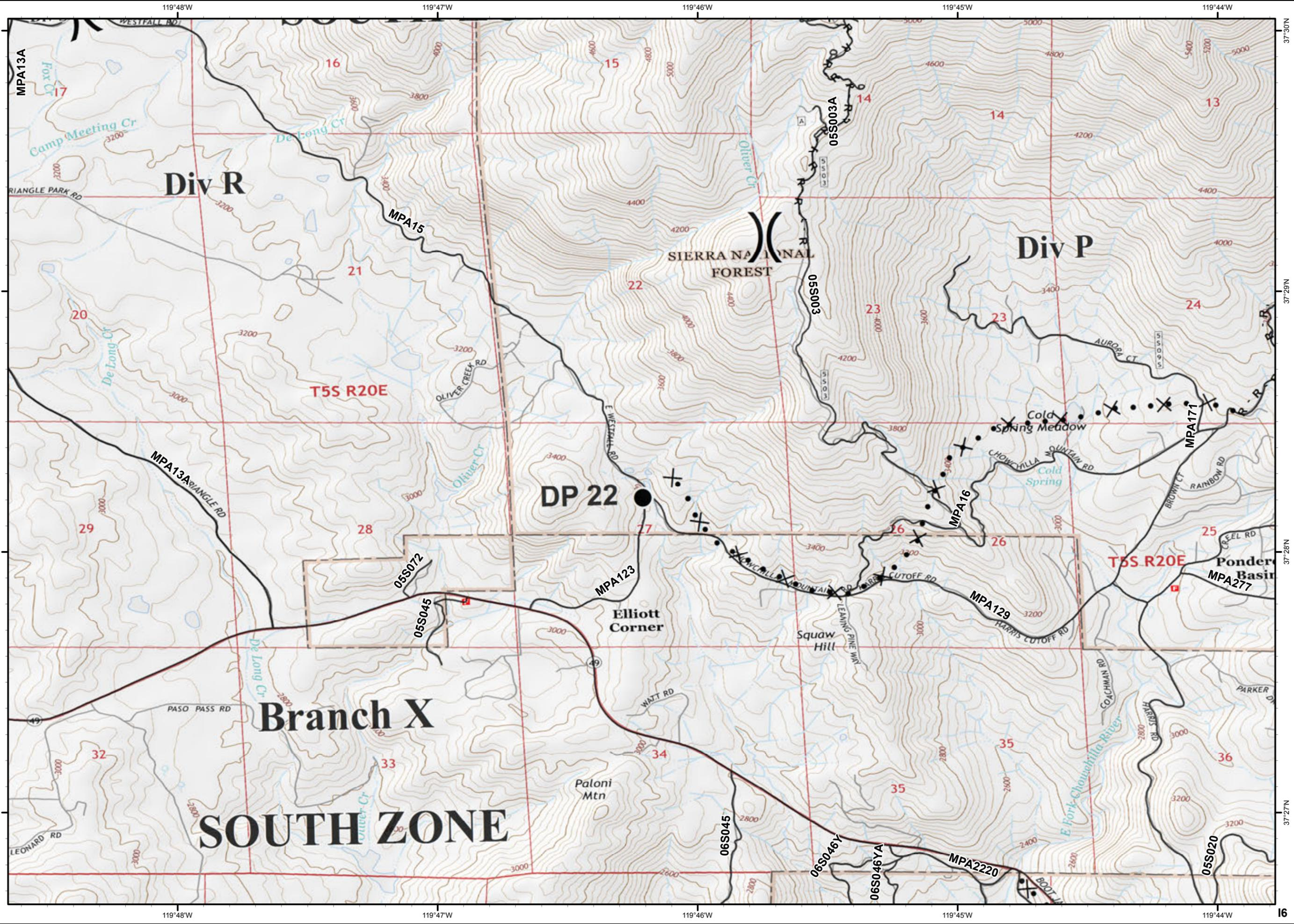
R - R Road as Completed Line

✕ ● Proposed Dozer Line



0 1/4 1/2

Miles



Ferguson
CA-SNF-745

IAP Tiles
07/26/2018
Day Shift

17

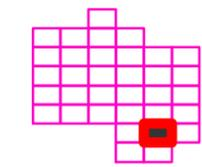


Water Source

Division Break

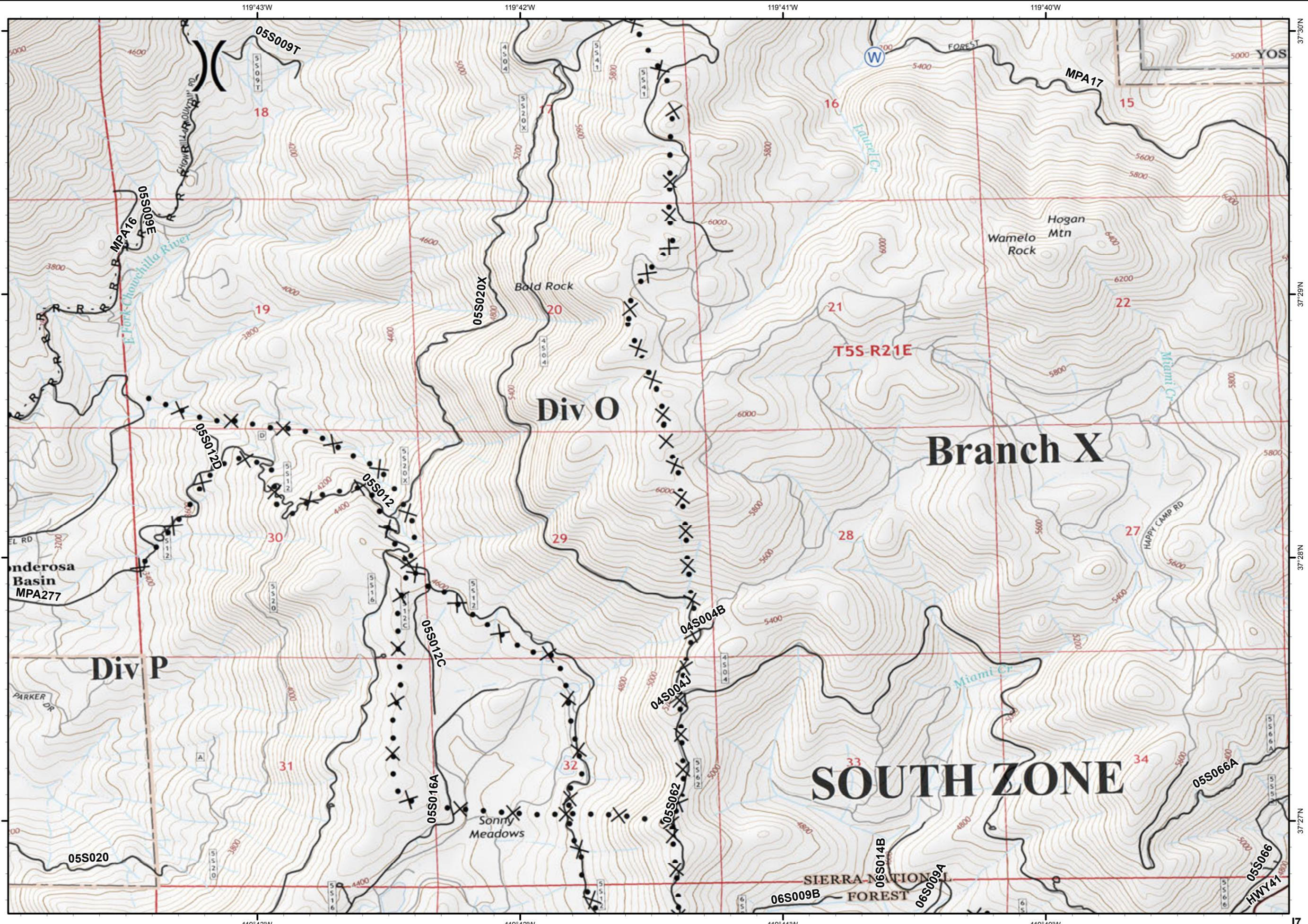
R - R Road as Completed Line

Proposed Dozer Line



0 1/4 1/2

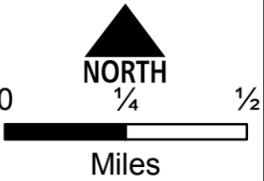
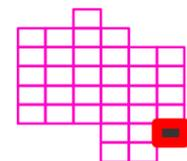
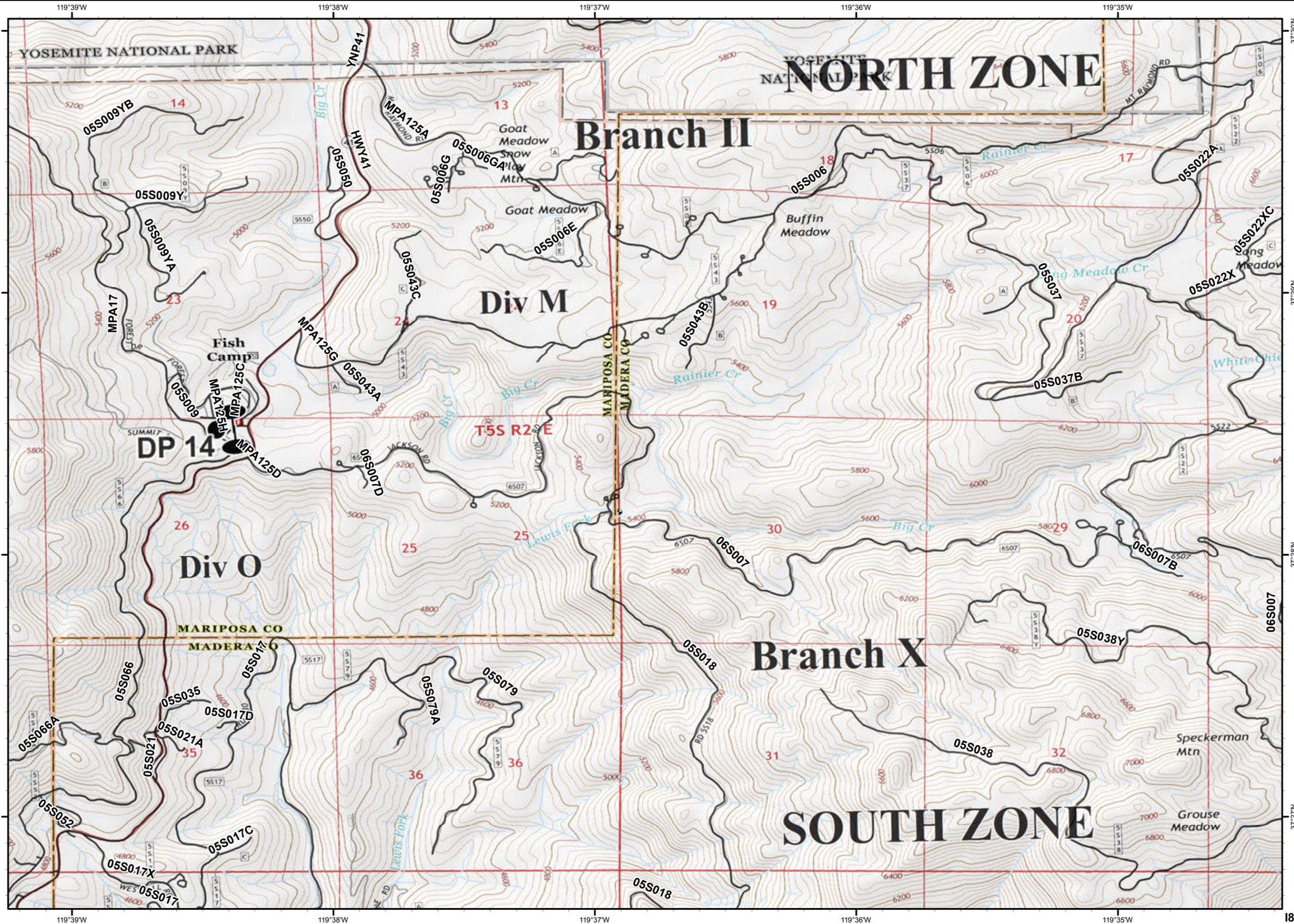
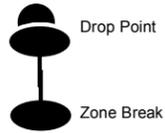
Miles



Ferguson
CA-SNF-745

IAP Tiles
07/26/2018
Day Shift

18



37°30'N
37°29'N
37°28'N
37°27'N
18

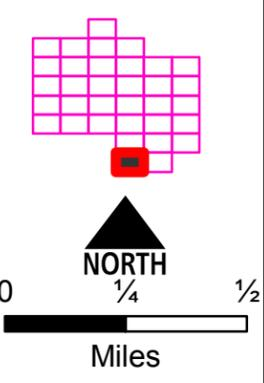
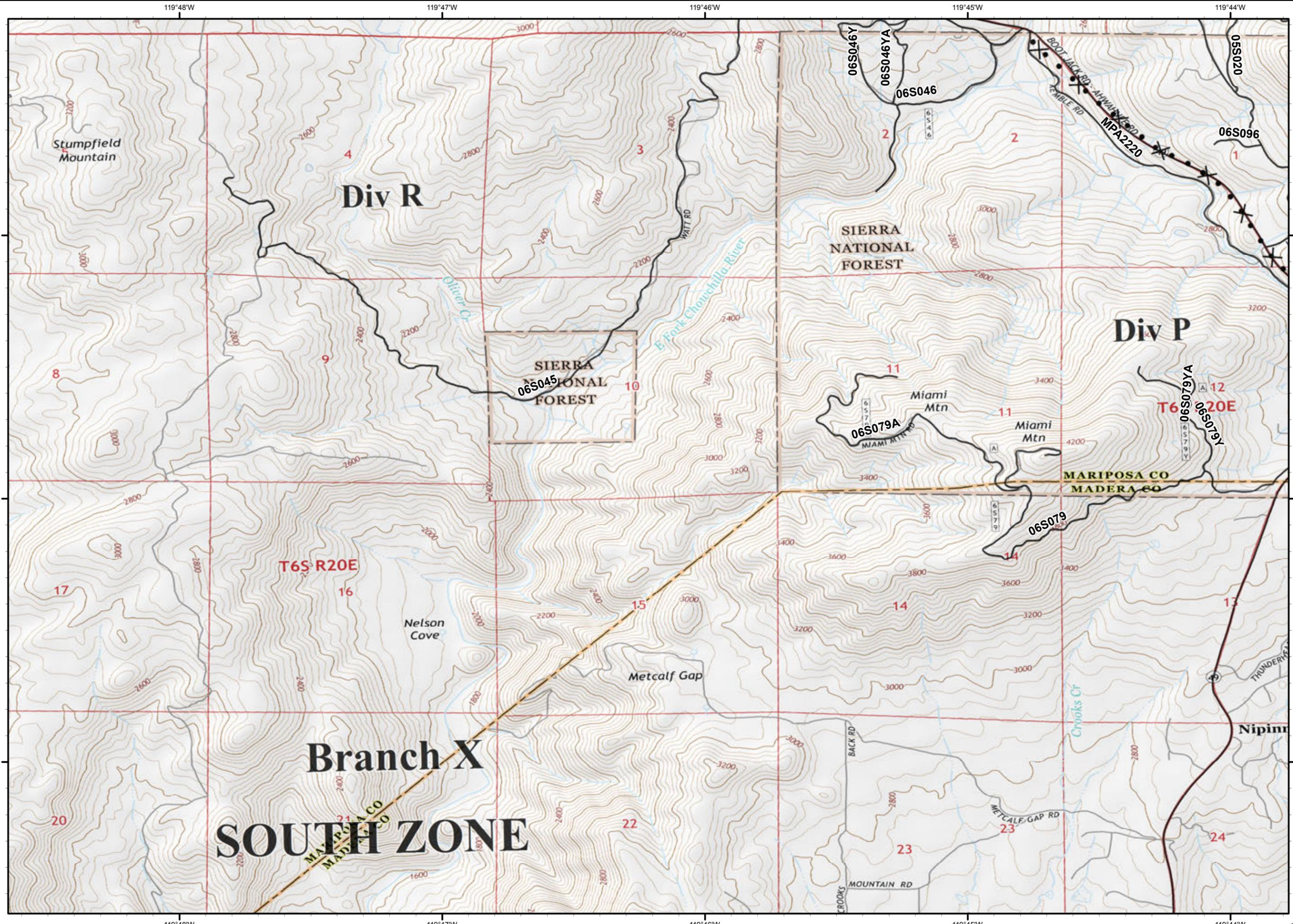
Ferguson
CA-SNF-745

IAP Tiles
07/26/2018
Day Shift

J6



Proposed Dozer Line



Ferguson
CA-SNF-745

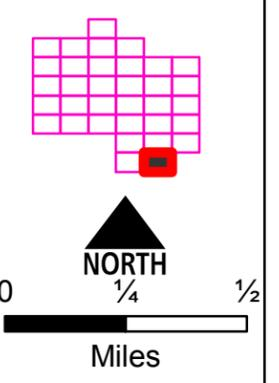
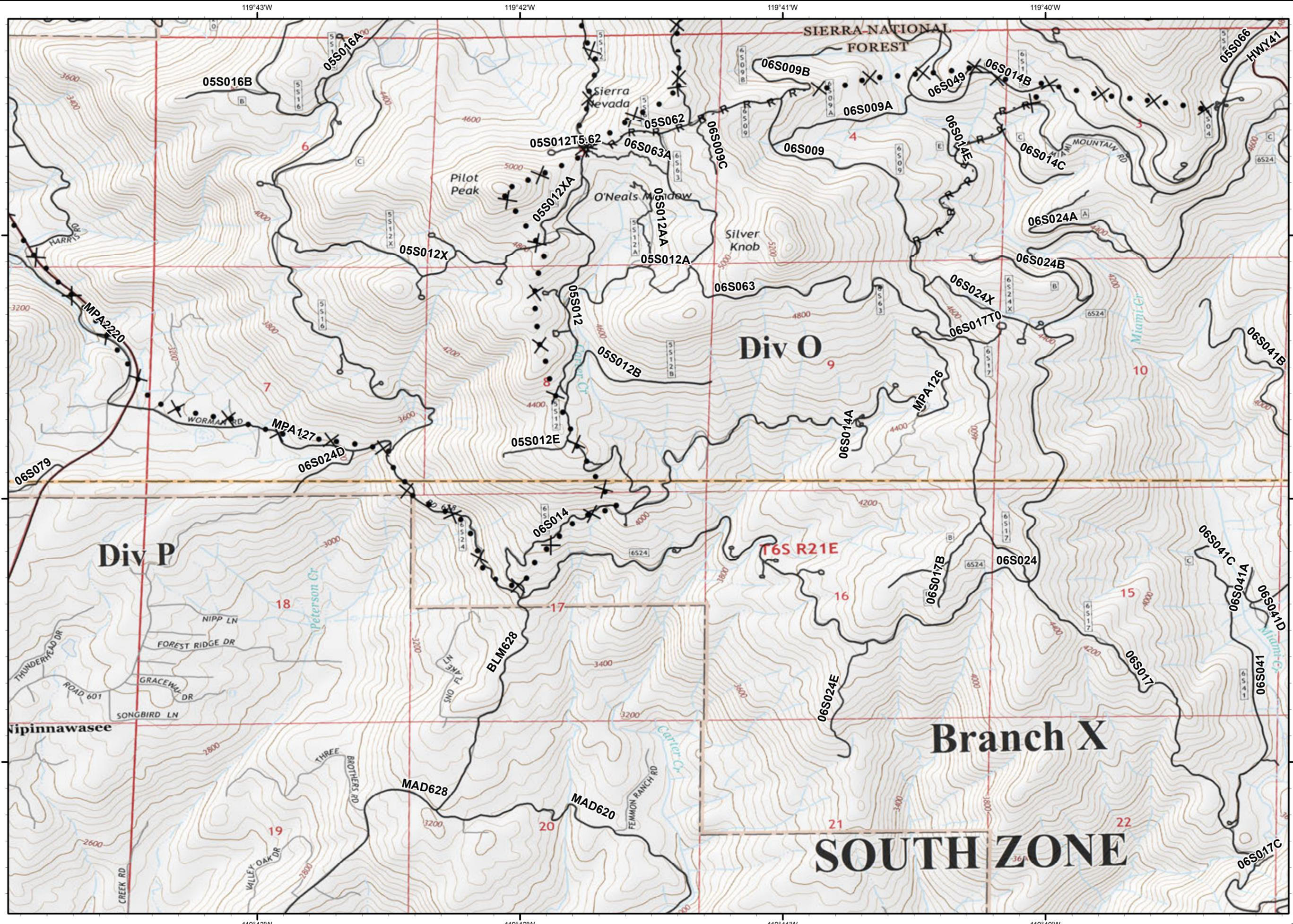
IAP Tiles
07/26/2018
Day Shift

J7



R - R Road as Completed Line

X • Proposed Dozer Line



37°26'N

37°25'N

37°24'N

J7