

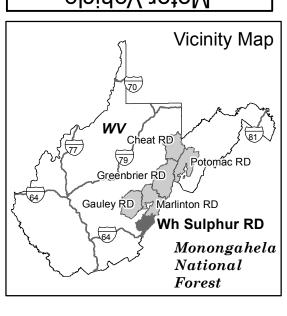
West Virginia Bervice

America's Great Outdoors



Monongahela National Forest White Sulphur Ranger District

Motor Vehicle Use Map

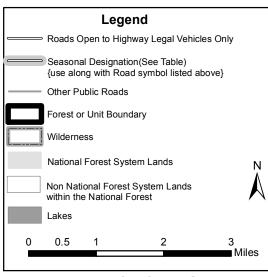


Forest Supervisor's Office 200 Sycamore St. Elkins, WV 26241 Phone: 304-636-1800

White Sulphur Ranger District 410 E. Main St. White Sulphur Springs, WV 24986 Phone: 304-536-2144

http://www.fs.usda.gov/mnf

IN CASE OF EMERGENCY DIAL 911



**EXPLANATION OF LEGEND** Roads Open to Highway Legal Vehicles Only:

These roads are open only to motor vehicles licensed under State law for general operation on all public roads within the State.

Seasonal Designation:

This symbol, used in conjunction with one of the other road or trail symbols, indicates that the road or trail is open only during certain portions of the year. Refer to Seasonal and Special Designation Table for further instructions.

Other Public Roads and Trails:

	— Highways, U.S. — Highways, State — Other Public Roads
These syn	nbols are used to sho

Forest Service does have not jurisdiction over and has not designated for motorized use. These symbols are part of the reference layers showing connections to towns and cities outside the forest boundary.



Travel and Recreate with minimum impact

Respect the environment and the rights of others

Educate yourself plan and prepare before you go Allow for future use of the outdoors by leaving it

better than you found it

Discover the rewards of responsible recreation

For more information on TREAD LIGHTLY! go to www.treadlightly.org or call 1-800-966-9900

The U.S. Department of Agriculture (USDA) prohibits discrimination in all its programs and activities on the basis of race, color, national origin, age, disability, and where applicable, sex, marital status, familial status, parental status, religion, sexual orientation, genetic information, political beliefs, reprisal, or because all or part of an individual's income is derived from any public assistance program. (Not all prohibited bases apply to all programs.) Persons with disabilities who require alternative means for communication of program information (Braille, large print, audiotape, etc.) should contact USDA's TARGET Center at (202) 720-2600 (voice and TDD). To file a complaint of

discrimination, write to USDA, Director, Office of Civil Rights 1400 Independence Avenue, S.W., Washington, D.C. 20250 9410, or call (800) 795-3272 (voice) or (202) 720-6382

(TDD). USDA is an equal opportunity provider and employe

PURPOSE AND CONTENTS OF THIS MAP

The designations shown on this motor vehicle use map (MVUM) were made by the responsible official pursuant to 36 CFR 212.51; are effective as of the date on the front cover of this MVUM; and will remain in effect until superceded by next year's

MVUM. orest Supervisor, Monongahela National Forest

It is the responsibility of the user to acquire the current MVUM. This MVUM shows the National Forest System roads, National Forest System trails, and the areas on National Forest System lands in the White Sulphur Ranger District that are designated for motor vehicle use pursuant to 36 (CFR) 212.51. This MVUM also identifies the vehicle classes allowed on each route and in each area; and any seasonal restrictions that apply on those routes and in those areas.

Designation of a road, trail, or area for motor vehicle use by a particular class of vehicle under 36 CFR 212.51 should not be interpreted as encouraging or inviting use or implying that the road, trail, or area is passable, actively maintained, or safe for travel. Motor vehicle designations include parking along designated routes and at facilities associated with designated routes when it is safe to do so and when not causing damage to National Forest System resources. Seasonal weather conditions and natural events may render designated roads and trails impassable for extended periods. Designated areas may contain dangerous or impassable terrain. Many designated roads and trails may be passable only by high-clearance vehicles or four-wheel-drive vehicles. Maintenance of designated roads and trails will depend on available resources, and many may receive little maintenance.

This motor vehicle use map identifies those roads, trails, and areas designated for the motor vehicle use under 36 CFR 212.51 for the purpose of

enforcing the prohibition at 36 CFR 261.13. This is a limited purpose. The other public roads are shown for information and navigation purposes only and are not subject to designation under the Forest Service travel management regulation. These designations apply only to National

Forest System roads, National Forest System trails, and areas on National Forest System lands.

## PROHIBITIONS

It is prohibited to possess or operate a motor vehicle on National Forest System lands on the Monongahela National Forest other than in accordance with these designations (36 CFR 261.13).

Violators of 36 CFR 261.13 are subject to a fine of up to \$5,000, imprisonment for up to 6 months or both (18 U.S.C. 3571(e)). This prohibition applies regardless of the presence or absence of signs.

This map does not display nonmotorized uses, over-snow uses, or other facilities and attractions on the Monongahela National Forest. Obtain forest visitor information from the local national forest office.

Designated roads, trails, and areas may also be subject to temporary, emergency closures. As a visitor, you must comply with signs notifying you of such restrictions. A national forest may issue an order to close a road, trail, or area on a temporary basis to protect the life, health, or safety of forest visitors or the natural or cultural resources in these areas. Such temporary and/or emergency closures are consistent with the Travel Management Rule (36 CFR 212.52 (b), 36 CFR 261 subpart B).

The designation "road or trail open to all motor vehicles" does not supersede State traffic law.

**OPERATOR RESPONSIBILITIES** Operating a motor vehicle on National Forest System roads, National Forest System trails, and in areas on National Forest System lands carries a greater responsibility than operating that vehicle in a city or other developed setting. Not only must you know and follow all applicable traffic laws, you need to show concern for the environment as well as other forest users. The misuse of motor vehicles can lead to the temporary or permanent closure of any designated road, trail, or area. As a motor vehicle operator, you are subject to State traffic law, including State requirements for licensing, registration, and operation of the vehicle in question.

Motor vehicle use, especially off-highway vehicle use, involves inherent risks that may cause property damage, serious injury, and possibly death to participants. Drive cautiously and anticipate rough surfaces and features, such as snow, mud, vegetation, and water crossings common to remote driving conditions. By your participation, you voluntarily assume full responsibility for these damages, risks, and dangers. Take care at all times to protect yourself and those under your responsibility

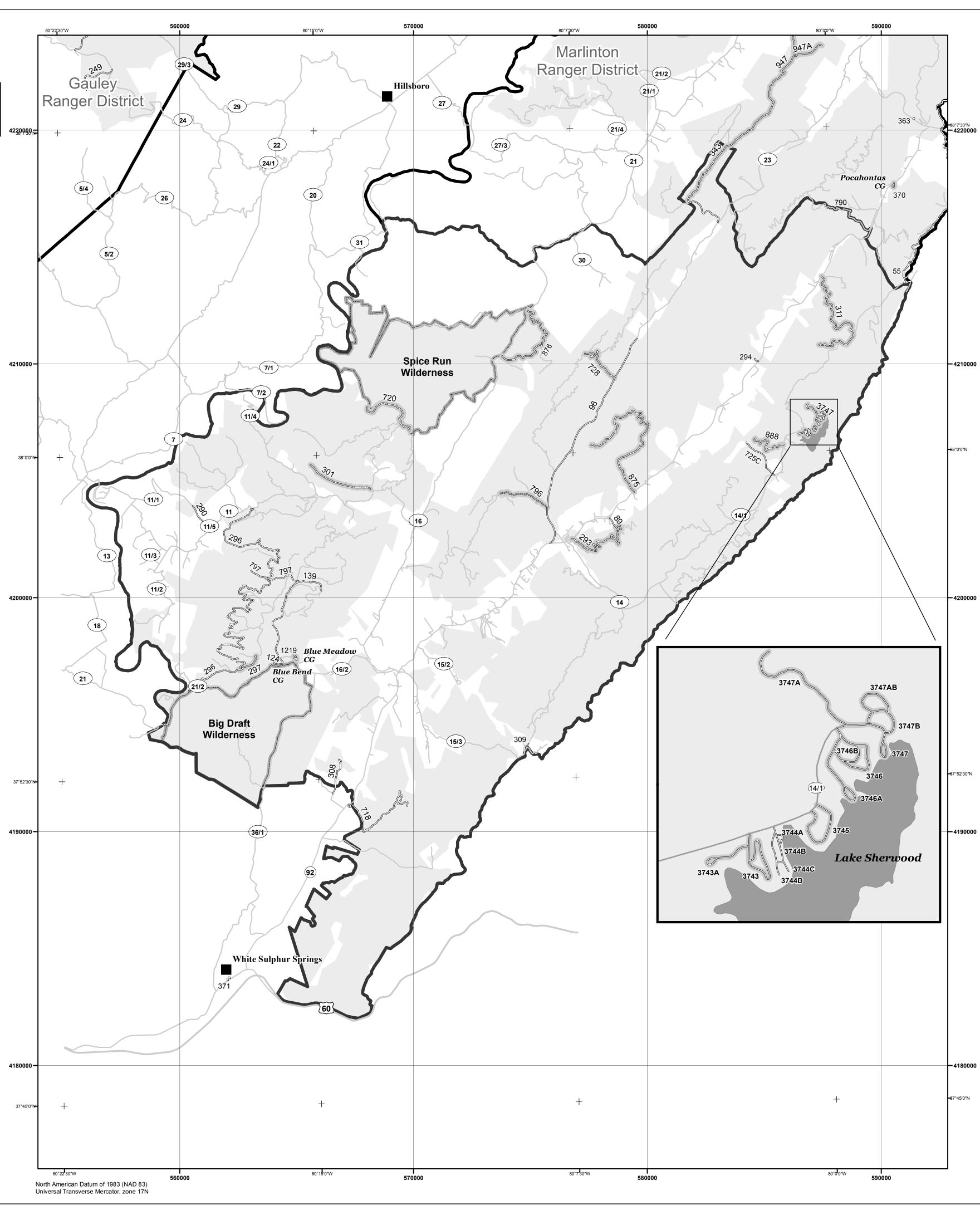
> Much of the Monongahela National Forest is remote. Medical assistance may not be readily available. Cellular telephones do not work in many areas of the Monongahela National Forest. Take adequate food, water, first-aid supplies, and other equipment appropriate for the conditions and expected weather.

ALWAYS REMEMBER TO RESPECT PRIVATE LAND! PROTECT YOUR PRIVILEGE. STAY ON DESIGNATED ROADS, TRAILS AND IN DESIGNATED AREAS.

Read and understand this map in its entirety. If you have questions, please contact the Monongahela National Forest for clarification.

As a motor vehicle operator on a National Forest System road, trail, or area, you must comply with this map, as well as all Federal, State, and local laws and regulations. Compliance with





Route Number	Legend		Special Vehicle Designation	Dates Allowed	Beginning Mile Post	
89		Roads open to	Seasonal Designation	09/01 - 02/28	0.300	0.7
		highway legal vehicles only, with				
124		Seasonal Designation	Concert Designation	04/04 40/04	0.000	
124		Roads open to highway legal vehicles only, with	Seasonal Designation	04/01-10/31	0.000	0.4
		Seasonal Designation				
293		Roads open to highway legal	Seasonal Designation	09/01 - 02/28	0.000	3.20
		vehicles only, with Seasonal				
297		Designation Roads open to	Seasonal Designation	09/01 - 02/28	0.000	2.60
		highway legal vehicles only, with				
001		Seasonal Designation		00/04 00/00		
301		Roads open to highway legal vehicles only, with	Seasonal Designation	09/01 - 02/28	0.000	1.07
		Seasonal Designation				
311		Roads open to highway legal	Seasonal Designation	09/01 - 02/28	0.000	4.40
		vehicles only, with Seasonal				
343		Designation Roads open to	Seasonal Designation	09/01 - 02/28	0.000	4.36
		highway legal vehicles only, with	-			
		Seasonal Designation				
720		Roads open to highway legal	Seasonal Designation	09/01 - 02/28	0.000	2.70
		vehicles only, with Seasonal				
728		Designation Roads open to	Seasonal Designation	09/01 - 02/28	5.050	6.80
		highway legal vehicles only, with				
790		Seasonal Designation Roads open to	Seasonal Designation	09/01 - 02/28	0.000	3.00
790		Roads open to highway legal vehicles only, with	Scasonar Designation	varu i - UZIZO	0.000	3.00
		Seasonal Designation				
796		Roads open to highway legal	Seasonal Designation	09/01 - 02/28	0.000	1.60
		vehicles only, with Seasonal				
875		Designation Roads open to	Seasonal Designation	09/01 - 02/28	0.000	5.60
		highway legal vehicles only, with				
		Seasonal Designation				
876		Roads open to highway legal	Seasonal Designation	09/01 - 02/28	0.000	3.43
		vehicles only, with Seasonal				
888		Designation Roads open to	Seasonal Designation	09/01 - 02/28	0.000	1.50
		highway legal vehicles only, with Seasonal				
947		Designation Roads open to	Seasonal Designation	09/01 - 02/28	0.000	3.60
		highway legal vehicles only, with	j			
		Seasonal Designation				
1219		Roads open to highway legal	Seasonal Designation	04/01-10/31	0.000	0.27
		vehicles only, with Seasonal				
3743		Designation Roads open to	Seasonal Designation	04/23-09/10	0.000	0.45
		highway legal vehicles only, with Seasonal				
3743A		Seasonal Designation Roads open to	Seasonal Designation	04/23-09/10	0.000	0.22
3743A		highway legal vehicles only, with	Seasonal Deorgnation	07720700/10	0.000	0.22
		Seasonal Designation				
3745		Roads open to highway legal	Seasonal Designation	04/23-09/10	0.000	0.34
		vehicles only, with Seasonal				
3746		Designation Roads open to	Seasonal Designation	04/23-09/10	0.000	0.38
C		highway legal vehicles only, with				
3746A		Seasonal Designation Roads open to	Seasonal Designation	04/23-09/10	0.000	0.74
3746A		highway legal vehicles only, with	Sousonai Designation	07120703/10	0.000	0.74
		Seasonal Designation				
3746B		Roads open to highway legal	Seasonal Designation	04/23-09/10	0.000	0.11
		vehicles only, with Seasonal				
3747		Designation Roads open to	Seasonal Designation	04/23-09/10	0.000	0.35
G		highway legal vehicles only, with				
67.77 ·		Seasonal Designation	Casarral Designation	0400 00110	0.000	
3747A		Roads open to highway legal	Seasonal Designation	04/23-09/10	0.000	0.52
		vehicles only, with Seasonal Designation				
3747B		Designation Roads open to highway legal	Seasonal Designation	04/23-09/10	0.000	0.21
		nighway legal vehicles only, with Seasonal				
		Designation Roads open to	Seasonal Designation	04/23-09/10	0.000	0.22
		highway legal vehicles only, with	second boognation	0 1120-00r10	0.000	5.22
		Seasonal			1	