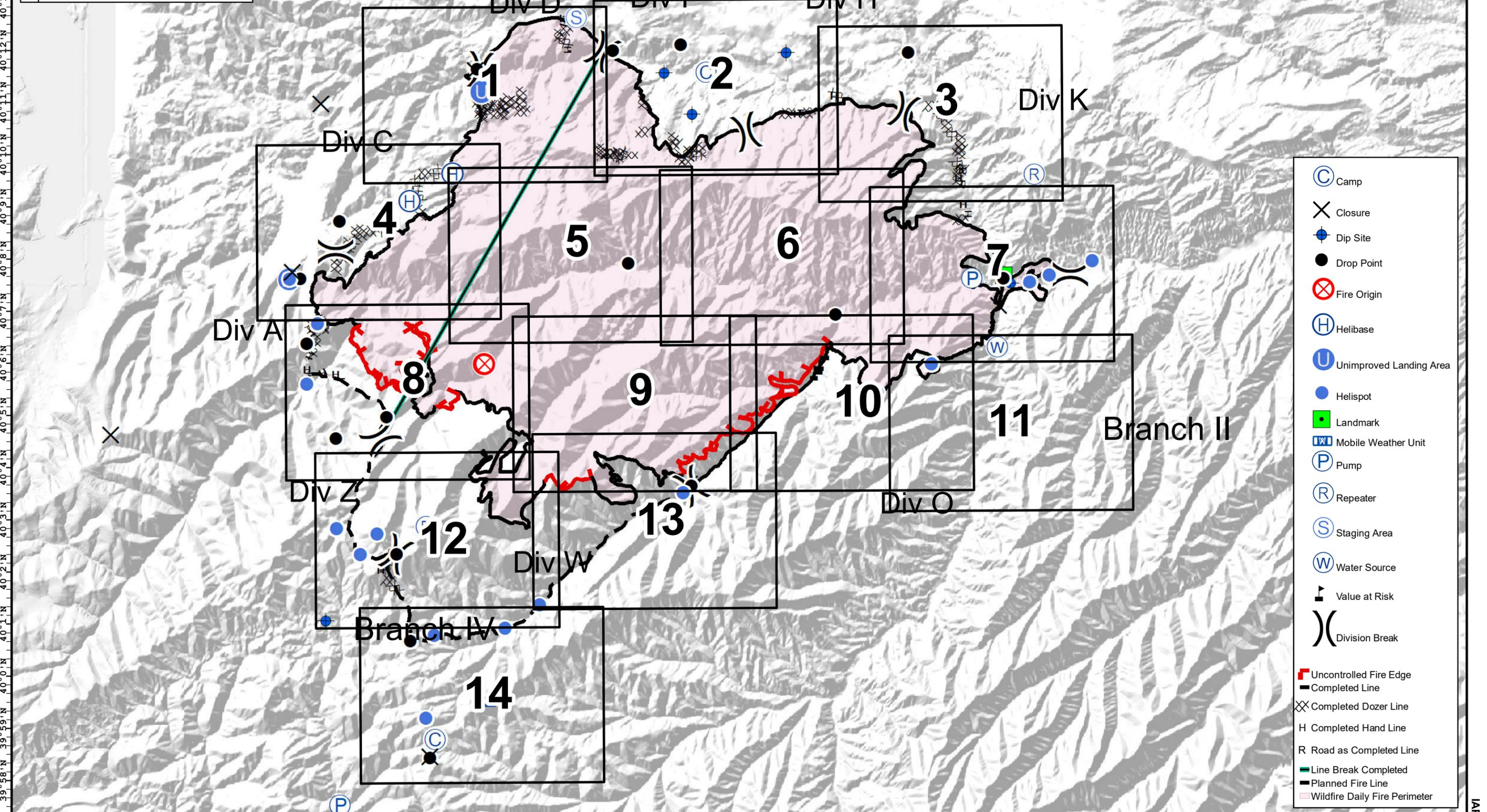


111°9'W 111°7'W 111°5'W 111°3'W 111°1'W 110°59'W 110°57'W 110°55'W 110°53'W 110°51'W 110°49'W 110°47'W 110°45'W 110°43'W 110°41'W 110°39'W 110°37'W 110°35'W 110°33'W

Dollar Ridge
 UT-NES-200383
 07/18/2018 day shift
 56,734 acres
 as of 07/14/2018, 2208 Hrs


Team 5

Branch I

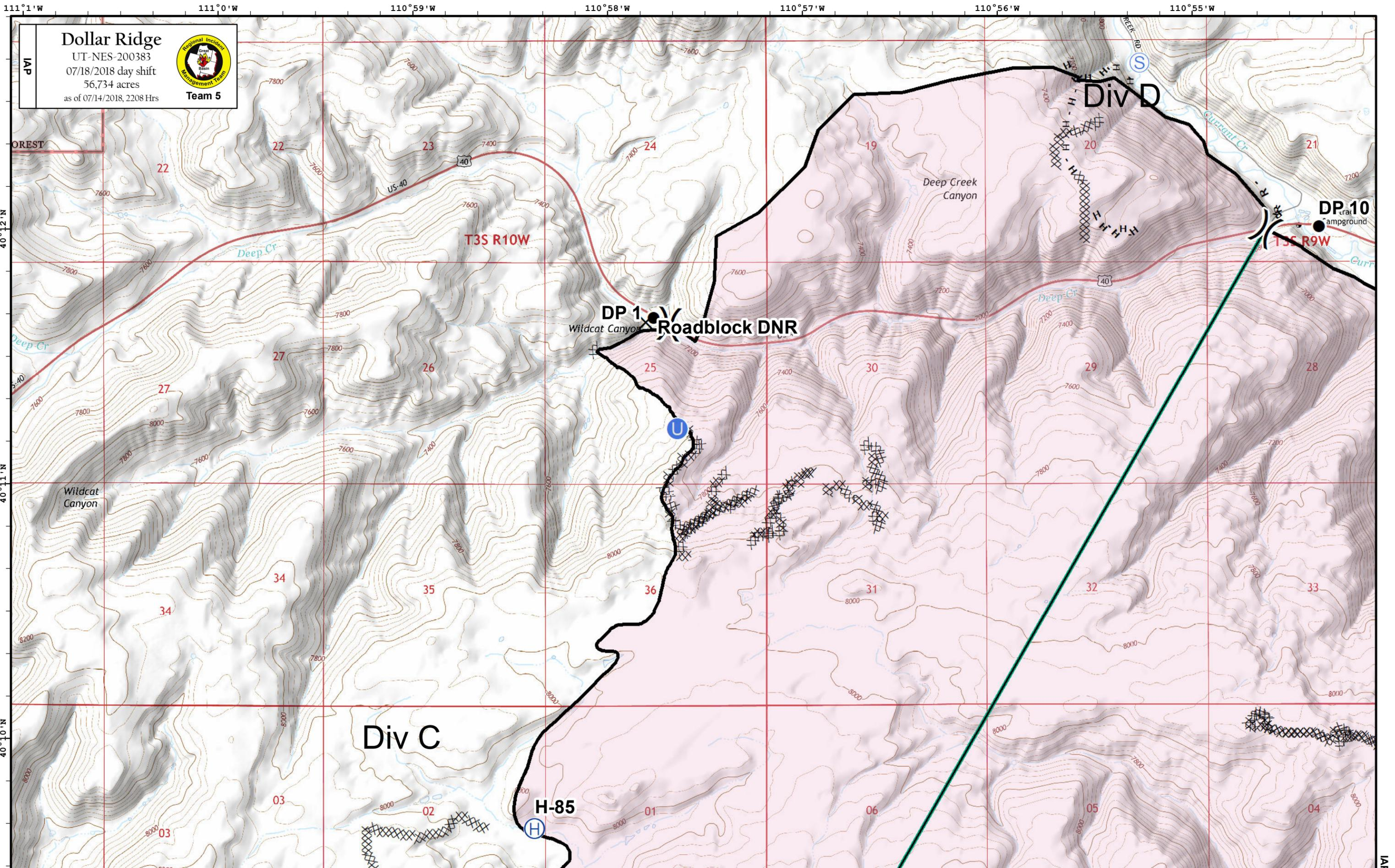


- Camp
- Closure
- Dip Site
- Drop Point
- Fire Origin
- Helibase
- Unimproved Landing Area
- Helispot
- Landmark
- Mobile Weather Unit
- Pump
- Repeater
- Staging Area
- Water Source
- Value at Risk
- Division Break
- Uncontrolled Fire Edge
- Completed Line
- Completed Dozer Line
- Completed Hand Line
- Road as Completed Line
- Line Break Completed
- Planned Fire Line
- Wildfire Daily Fire Perimeter

Coordinate System: NAD 1983 UTM Zone 12N
Map Scale: 1:125,000, 1 inch = 10,417 feet



Admin
 7/17/2018, 22:04 Hrs



Dollar Ridge
 UT-NES-200383
 07/18/2018 day shift
 56,734 acres
 as of 07/14/2018, 2208 Hrs

Team 5



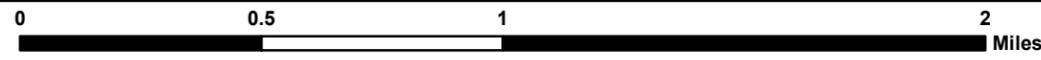
111°1'W 111°0'W 110°59'W 110°58'W 110°57'W 110°56'W 110°55'W

40°12'N

40°11'N

40°10'N

Coordinate System: NAD 1983 UTM Zone 12N
Map Scale: 1:24,000, 1 inch = 2,000 feet



Admin
7/17/2018, 21:59 Hrs

FOREST

22 23 24 19 20 21

7800 7600 7400 7200 7000

US-40

Deep Cr

T3S R10W

Div D

DP.10 Campground

156 R9W

Wildcat Canyon

DP 1 Roadblock DNR

Deep Creek Canyon

25 26 27 28 29 30 31 32 33

7800 7600 7400 7200 7000

U

Wildcat Canyon

34 35 36 37 38 39 40

8000 7800 7600 7400 7200 7000

Div C

H-85

01 02 03 04 05 06

8000 8200 8400 8600 8800 9000

H

8000 8200 8400 8600 8800 9000

03 02 01 06 05 04

8000 8200 8400 8600 8800 9000

H

8000 8200 8400 8600 8800 9000

03 02 01 06 05 04

8000 8200 8400 8600 8800 9000

H

8000 8200 8400 8600 8800 9000

03 02 01 06 05 04

8000 8200 8400 8600 8800 9000

H

8000 8200 8400 8600 8800 9000

03 02 01 06 05 04

8000 8200 8400 8600 8800 9000

H

8000 8200 8400 8600 8800 9000

03 02 01 06 05 04

8000 8200 8400 8600 8800 9000

H

8000 8200 8400 8600 8800 9000

03 02 01 06 05 04

8000 8200 8400 8600 8800 9000

H

8000 8200 8400 8600 8800 9000

03 02 01 06 05 04

8000 8200 8400 8600 8800 9000

H

8000 8200 8400 8600 8800 9000

03 02 01 06 05 04

8000 8200 8400 8600 8800 9000

H

8000 8200 8400 8600 8800 9000

03 02 01 06 05 04

8000 8200 8400 8600 8800 9000

H

8000 8200 8400 8600 8800 9000

03 02 01 06 05 04

8000 8200 8400 8600 8800 9000

H

8000 8200 8400 8600 8800 9000

03 02 01 06 05 04

8000 8200 8400 8600 8800 9000

H

8000 8200 8400 8600 8800 9000

03 02 01 06 05 04

8000 8200 8400 8600 8800 9000

H

8000 8200 8400 8600 8800 9000

03 02 01 06 05 04

8000 8200 8400 8600 8800 9000

H

8000 8200 8400 8600 8800 9000

03 02 01 06 05 04

8000 8200 8400 8600 8800 9000

H

8000 8200 8400 8600 8800 9000

03 02 01 06 05 04

8000 8200 8400 8600 8800 9000

H

8000 8200 8400 8600 8800 9000

03 02 01 06 05 04

8000 8200 8400 8600 8800 9000

H

8000 8200 8400 8600 8800 9000

03 02 01 06 05 04

8000 8200 8400 8600 8800 9000

H

8000 8200 8400 8600 8800 9000

03 02 01 06 05 04

8000 8200 8400 8600 8800 9000

H

8000 8200 8400 8600 8800 9000

03 02 01 06 05 04

8000 8200 8400 8600 8800 9000

H

8000 8200 8400 8600 8800 9000

03 02 01 06 05 04

8000 8200 8400 8600 8800 9000

H

8000 8200 8400 8600 8800 9000

03 02 01 06 05 04

8000 8200 8400 8600 8800 9000

H

8000 8200 8400 8600 8800 9000

03 02 01 06 05 04

8000 8200 8400 8600 8800 9000

H

8000 8200 8400 8600 8800 9000

03 02 01 06 05 04

8000 8200 8400 8600 8800 9000

H

8000 8200 8400 8600 8800 9000

03 02 01 06 05 04

8000 8200 8400 8600 8800 9000

H

8000 8200 8400 8600 8800 9000

03 02 01 06 05 04

8000 8200 8400 8600 8800 9000

H

8000 8200 8400 8600 8800 9000

03 02 01 06 05 04

8000 8200 8400 8600 8800 9000

H

8000 8200 8400 8600 8800 9000

03 02 01 06 05 04

8000 8200 8400 8600 8800 9000

H

8000 8200 8400 8600 8800 9000

03 02 01 06 05 04

8000 8200 8400 8600 8800 9000

H

8000 8200 8400 8600 8800 9000

03 02 01 06 05 04

8000 8200 8400 8600 8800 9000

H

8000 8200 8400 8600 8800 9000

03 02 01 06 05 04

8000 8200 8400 8600 8800 9000

H

8000 8200 8400 8600 8800 9000

03 02 01 06 05 04

8000 8200 8400 8600 8800 9000

H

8000 8200 8400 8600 8800 9000

03 02 01 06 05 04

8000 8200 8400 8600 8800 9000

H

8000 8200 8400 8600 8800 9000

03 02 01 06 05 04

8000 8200 8400 8600 8800 9000

H

8000 8200 8400 8600 8800 9000

03 02 01 06 05 04

8000 8200 8400 8600 8800 9000

H

8000 8200 8400 8600 8800 9000

03 02 01 06 05 04

8000 8200 8400 8600 8800 9000

H

8000 8200 8400 8600 8800 9000

03 02 01 06 05 04

8000 8200 8400 8600 8800 9000

H

8000 8200 8400 8600 8800 9000

03 02 01 06 05 04

8000 8200 8400 8600 8800 9000

H

8000 8200 8400 8600 8800 9000

03 02 01 06 05 04

8000 8200 8400 8600 8800 9000

H

8000 8200 8400 8600 8800 9000

03 02 01 06 05 04

8000 8200 8400 8600 8800 9000

H

8000 8200 8400 8600 8800 9000

03 02 01 06 05 04

8000 8200 8400 8600 8800 9000

H

8000 8200 8400 8600 8800 9000

03 02 01 06 05 04

8000 8200 8400 8600 8800 9000

H

8000 8200 8400 8600 8800 9000

03 02 01 06 05 04

8000 8200 8400 8600 8800 9000

H

8000 8200 8400 8600 8800 9000

03 02 01 06 05 04

8000 8200 8400 8600 8800 9000

H

8000 8200 8400 8600 8800 9000

03 02 01 06 05 04

8000 8200 8400 8600 8800 9000

H

8000 8200 8400 8600 8800 9000

03 02 01 06 05 04

8000 8200 8400 8600 8800 9000

H

8000 8200 8400 8600 8800 9000

03 02 01 06 05 04

8000 8200 8400 8600 8800 9000

H

8000 8200 8400 8600 8800 9000

03 02 01 06 05 04

8000 8200 8400 8600 8800 9000

H

8000 8200 8400 8600 8800 9000

03 02 01 06 05 04

8000 8200 8400 8600 8800 9000

H

8000 8200 8400 8600 8800 9000

03 02 01 06 05 04

8000 8200 8400 8600 8800 9000

H

8000 8200 8400 8600 8800 9000

03 02 01 06 05 04

8000 8200 8400 8600 8800 9000

H

8000 8200 8400 8600 8800 9000

03 02 01 06 05 04

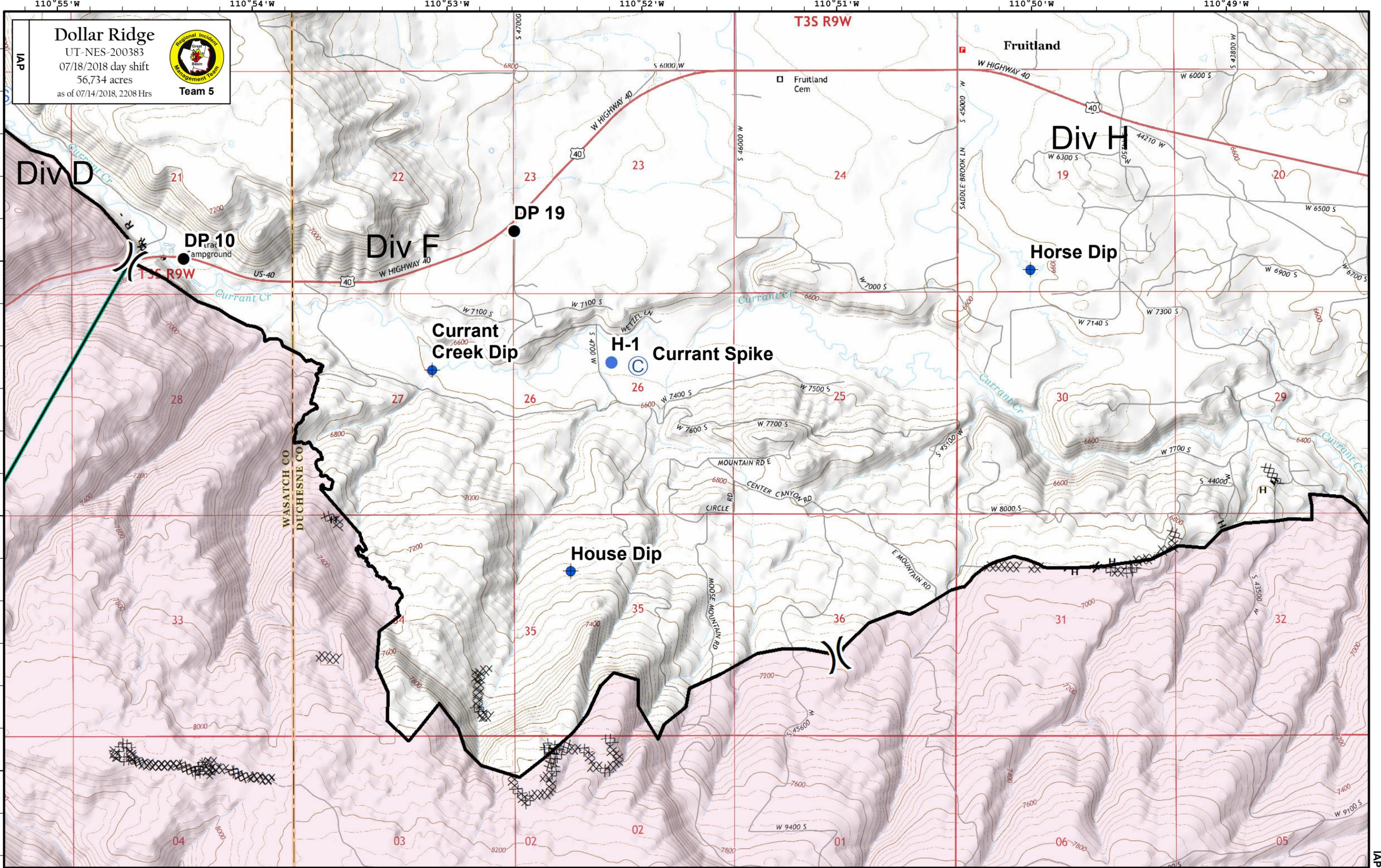
8000 8200 8400 8600 8800 9000

H

8000 8200 8400 8600 8800 9000

03 02 01 06 05 04


8000 8200 8400 8600 8800 9000



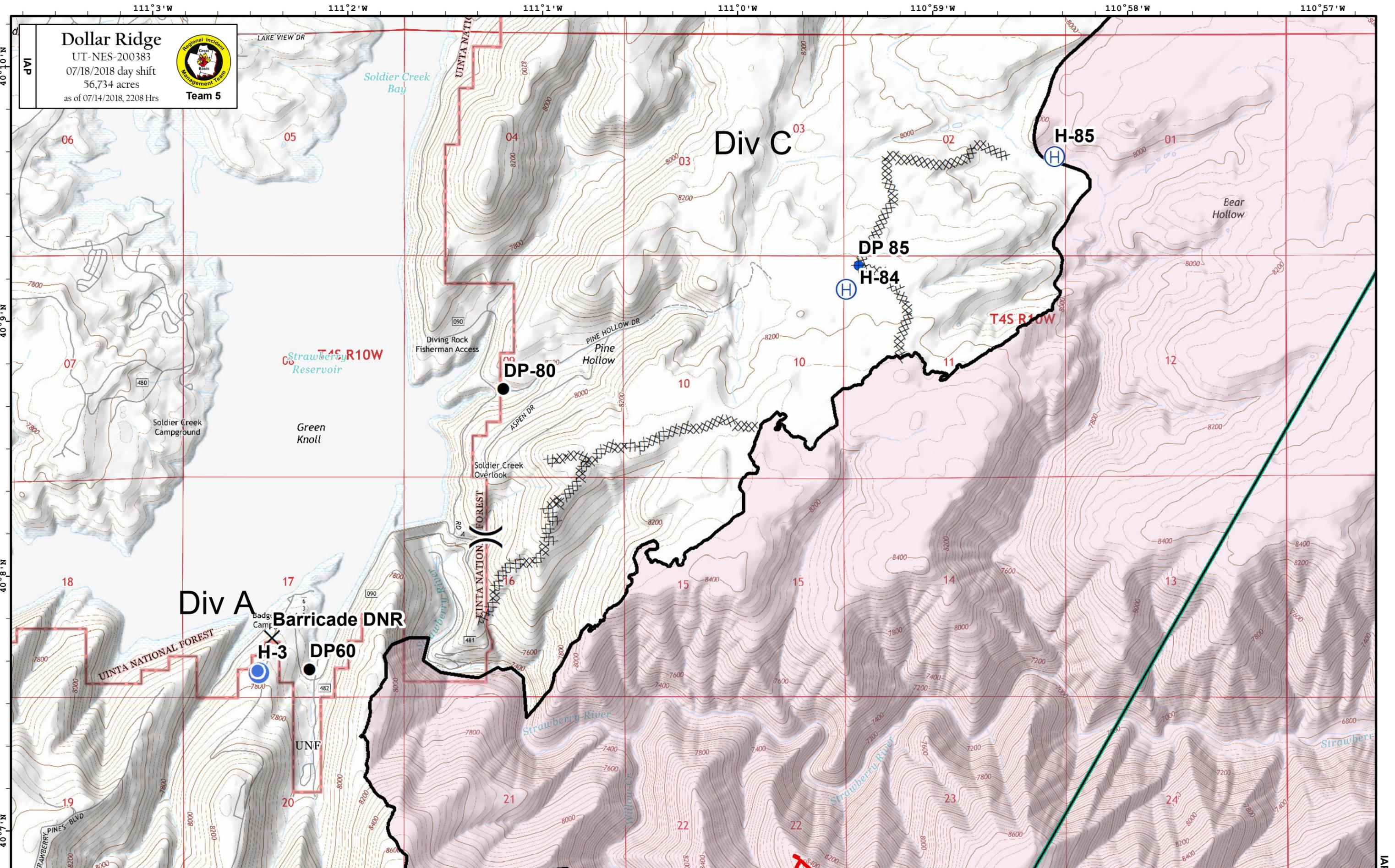
Dollar Ridge
 UT-NES-200383
 07/18/2018 day shift
 56,734 acres
 as of 07/14/2018, 2208 Hrs



Coordinate System: NAD 1983 UTM Zone 12N
 Map Scale: 1:24,000, 1 inch = 2,000 feet



Admin
 7/17/2018, 21:59 Hrs




Dollar Ridge
UT-NES-200383
07/18/2018 day shift
56,734 acres
as of 07/14/2018, 2208 Hrs



40°10'N
40°9'N
40°8'N
40°7'N

111°3'W 111°2'W 111°1'W 111°0'W 110°59'W 110°58'W 110°57'W

Coordinate System: NAD 1983 UTM Zone 12N
Map Scale: 1:24,000, 1 inch = 2,000 feet



Admin
7/17/2018, 22:00 Hrs

110°58'W

110°57'W

110°56'W

110°55'W

110°54'W

110°53'W

110°52'W

Dollar Ridge

UT-NES-200383
07/18/2018 day shift
56,734 acres
as of 07/14/2018, 2208 Hrs



Team 5

IAP

40°9'N

40°8'N

40°7'N

T4S R10W

12

07

08

09

10

11

11

13

18

17

16

15

14

14

24

19

20

21

22

23


T4S R10W

ASHLEY NATIONAL FOREST

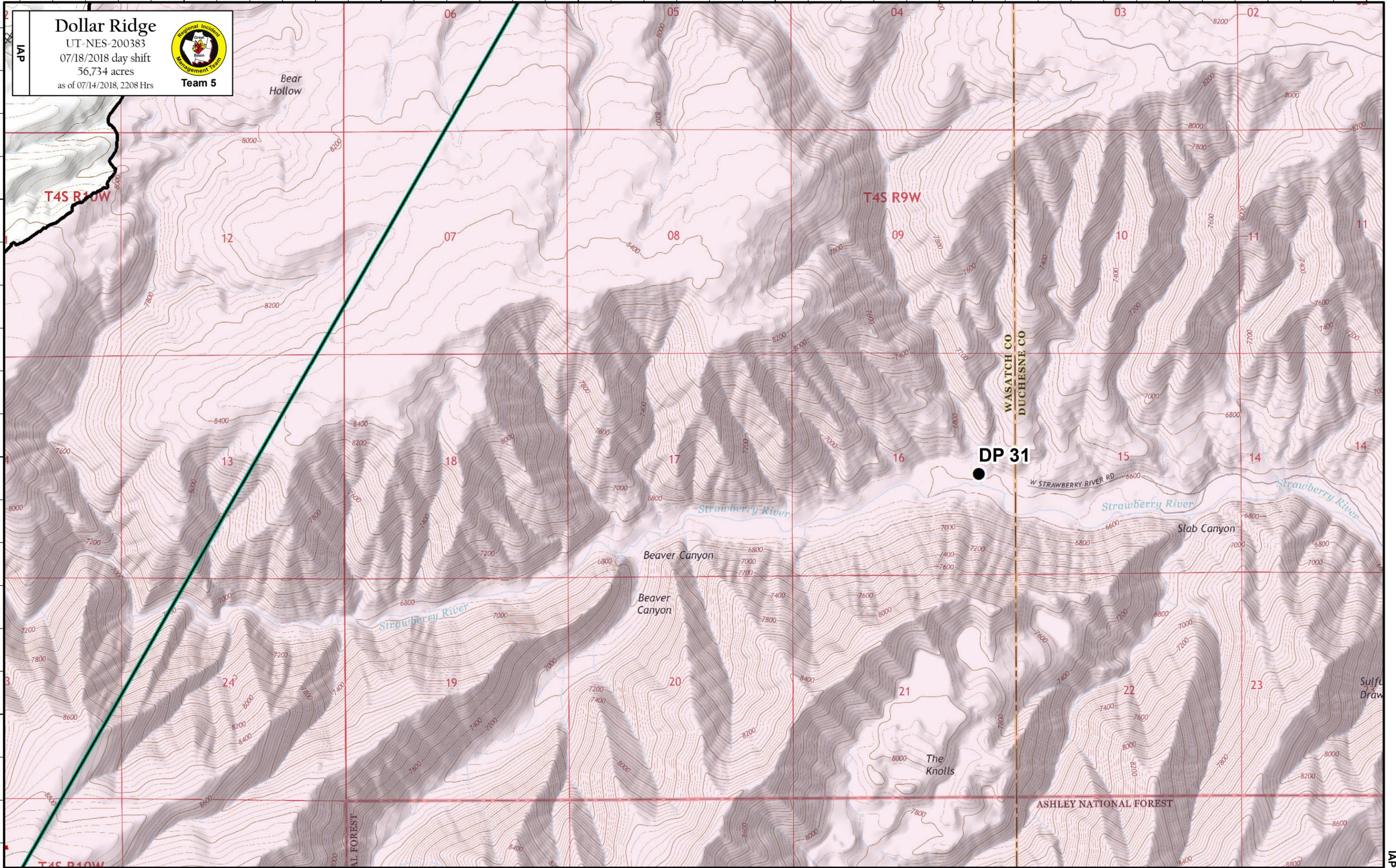
ASHLEY NATIONAL FOREST

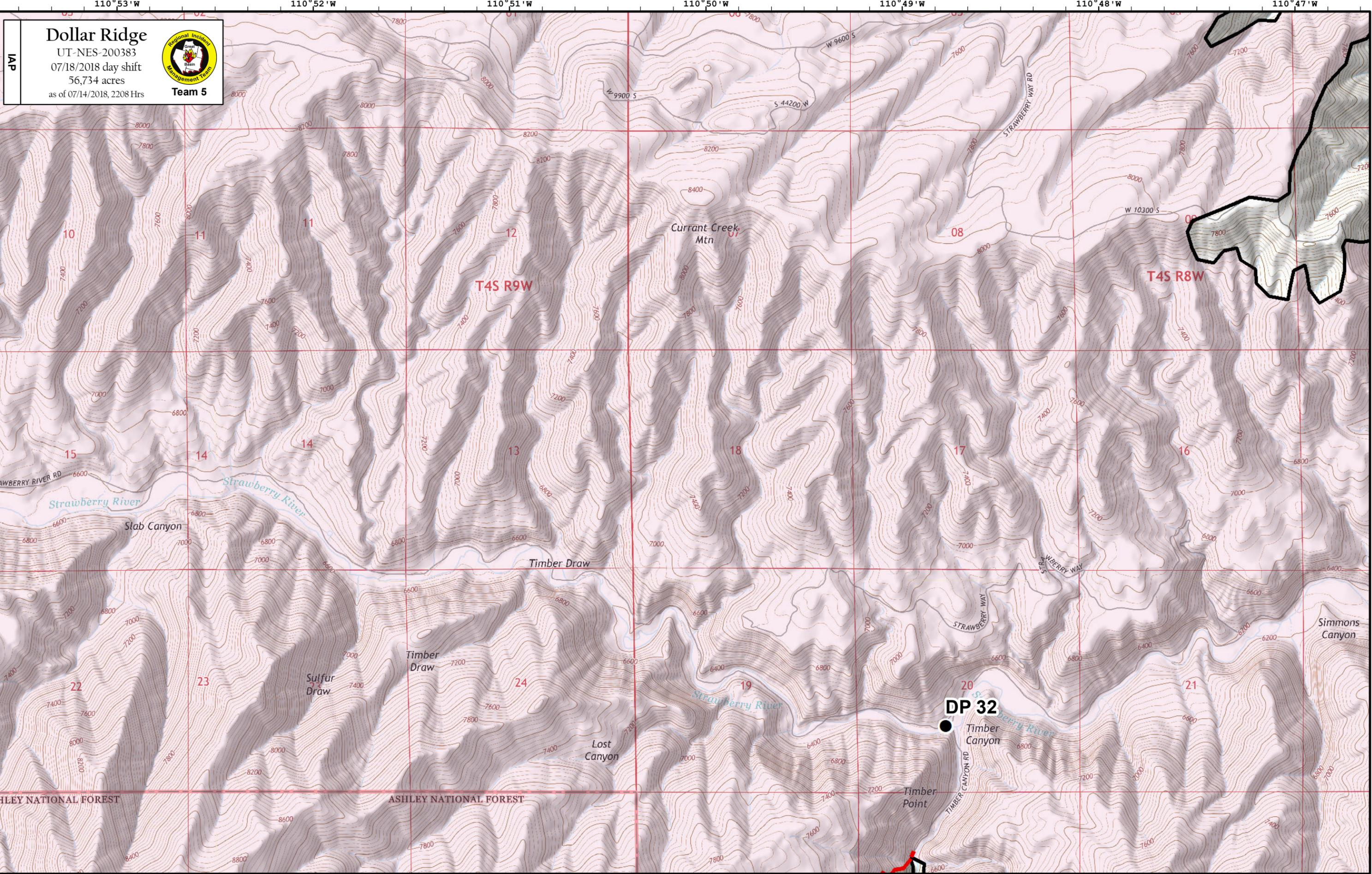
Sulfu Draw

Coordinate System: NAD 1983 UTM Zone 12N
Map Scale: 1:24,000, 1 inch = 2,000 feet



Admin
7/17/2018, 22:00 Hrs



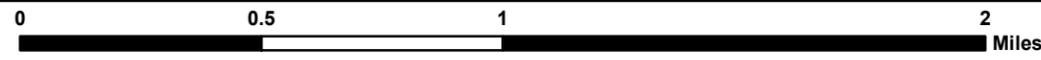


Dollar Ridge
UT-NES-200383
07/18/2018 day shift
56,734 acres
as of 07/14/2018, 2208 Hrs



Team 5

Coordinate System: NAD 1983 UTM Zone 12N
Map Scale: 1:24,000, 1 inch = 2,000 feet



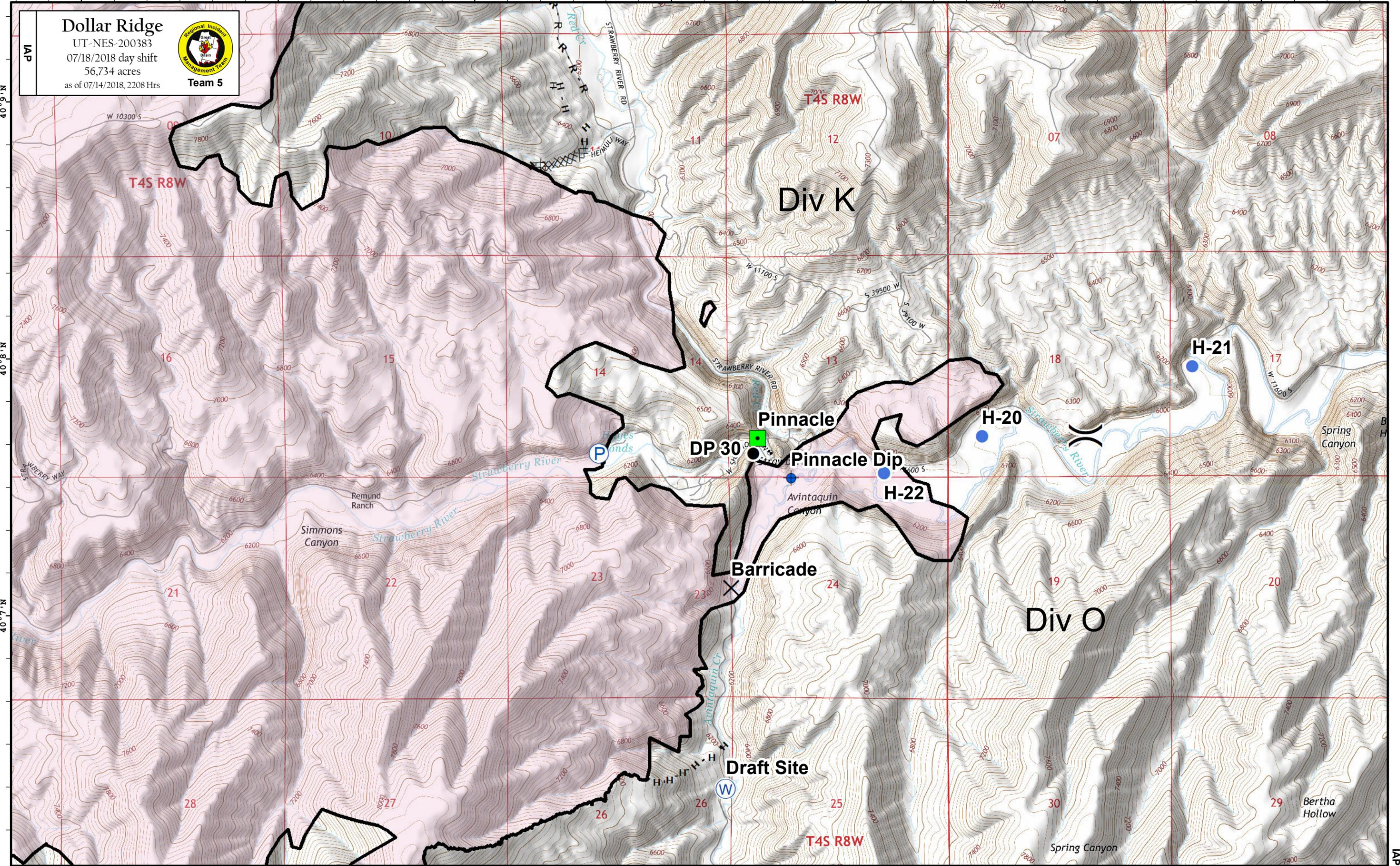
Admin
7/17/2018, 22:01 Hrs

110°48'W 110°47'W 110°46'W 110°45'W 110°44'W 110°43'W 110°42'W

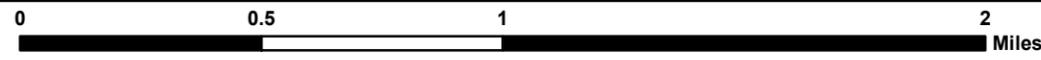
Dollar Ridge
 IAP
 UT-NES-200383
 07/18/2018 day shift
 56,734 acres
 as of 07/14/2018, 2208 Hrs

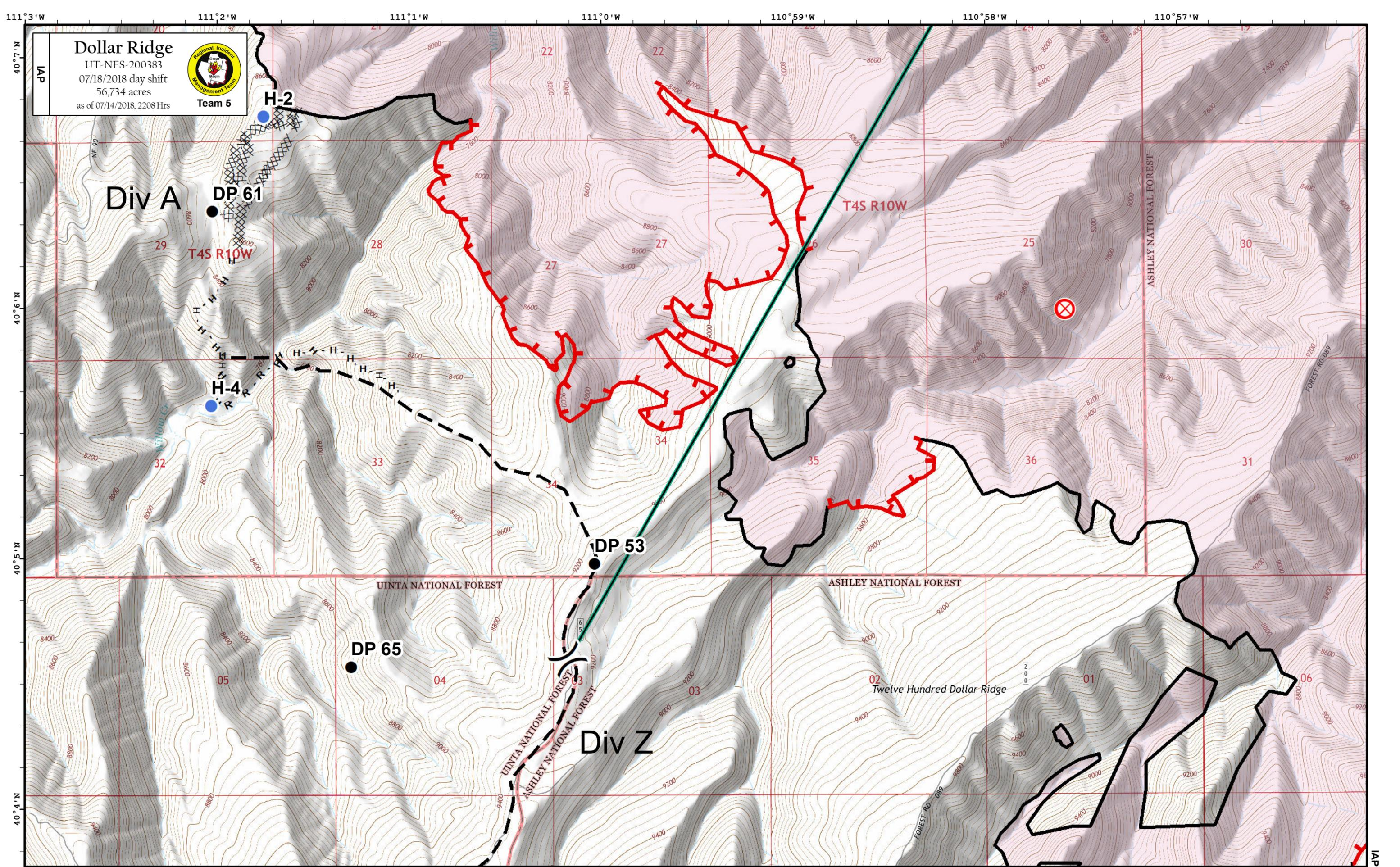


Team 5



Coordinate System: NAD 1983 UTM Zone 12N
 Map Scale: 1:24,000, 1 inch = 2,000 feet






Dollar Ridge
 UT-NES-200383
 07/18/2018 day shift
 56,734 acres
 as of 07/14/2018, 2208 Hrs



Coordinate System: NAD 1983 UTM Zone 12N
Map Scale: 1:24,000, 1 inch = 2,000 feet



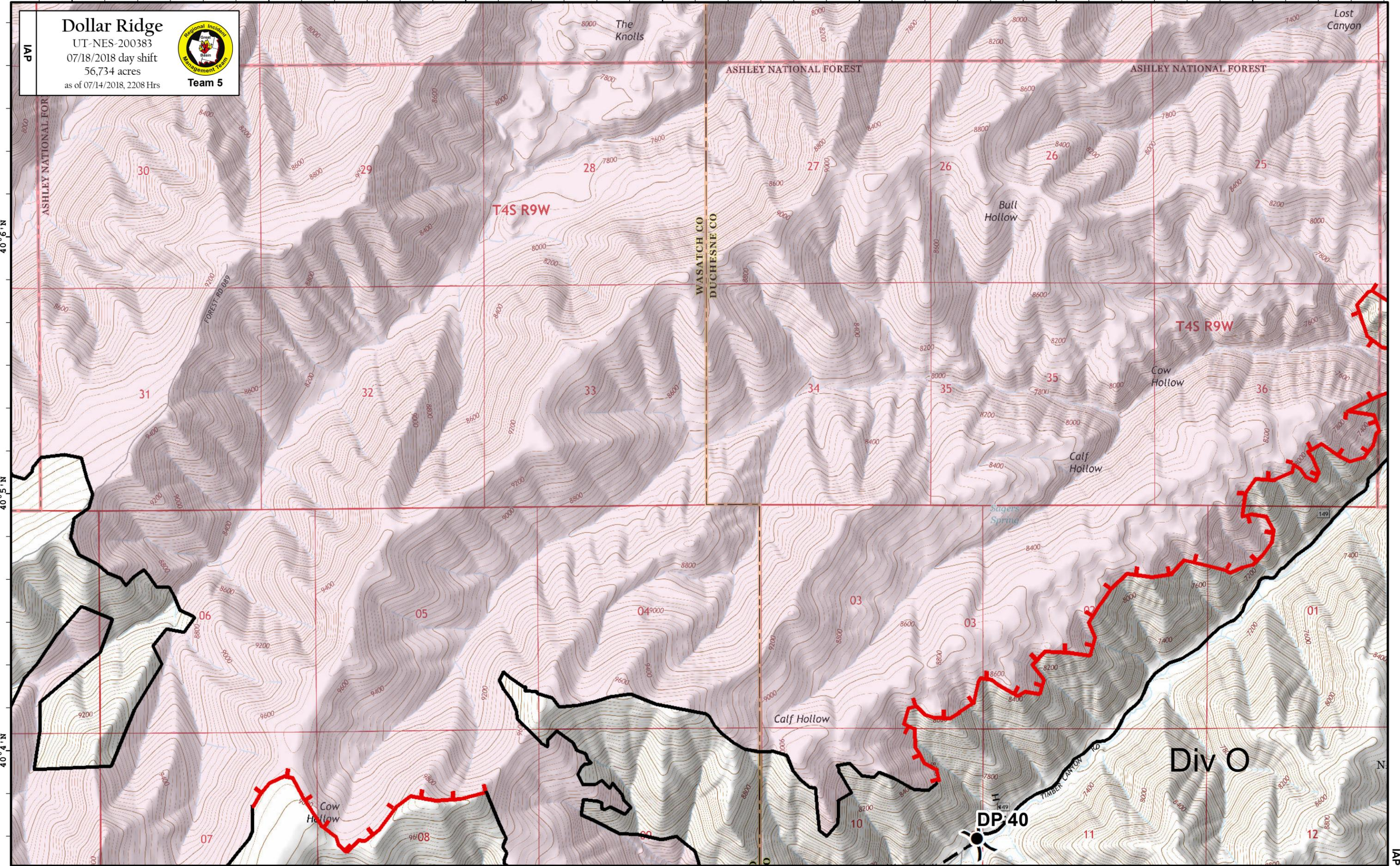
Admin
 7/17/2018, 22:01 Hrs

110°57'W 110°56'W 110°55'W 110°54'W 110°53'W 110°52'W 110°51'W


Dollar Ridge
 UT-NES-200383
 07/18/2018 day shift
 56,734 acres
 as of 07/14/2018, 2208 Hrs



Team 5



Coordinate System: NAD 1983 UTM Zone 12N
Map Scale: 1:24,000, 1 inch = 2,000 feet



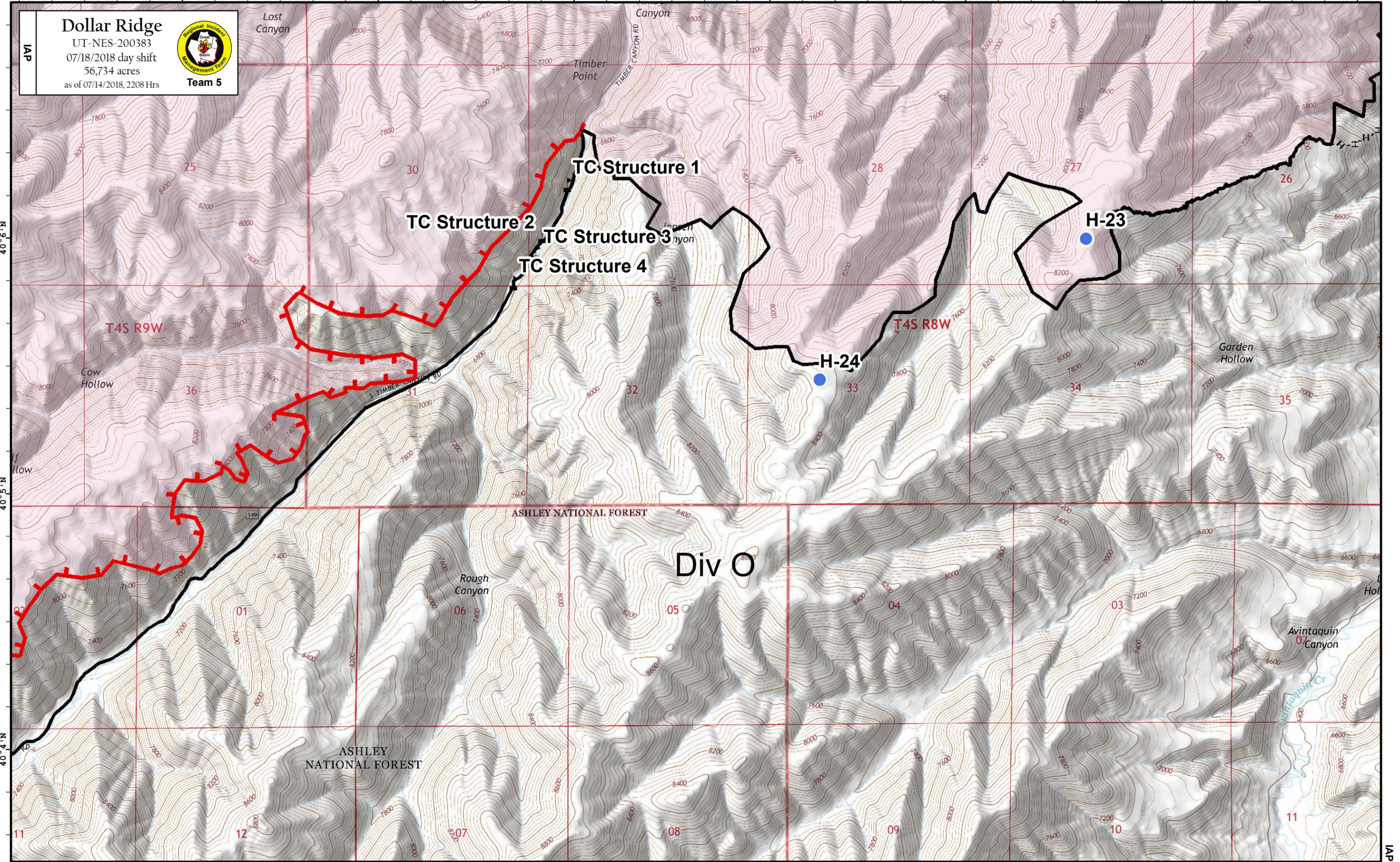
Admin
 7/17/2018, 22:01 Hrs

110°51'W 110°50'W 110°49'W 110°48'W 110°47'W 110°46'W 110°45'W

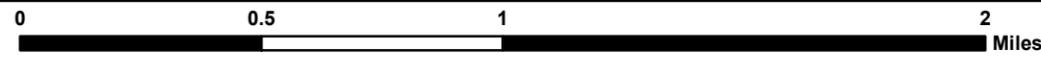
Dollar Ridge
 UT-NES-200383
 07/18/2018 day shift
 56,734 acres
 as of 07/14/2018, 2208 Hrs



Team 5



Coordinate System: NAD 1983 UTM Zone 12N
Map Scale: 1:24,000, 1 inch = 2,000 feet



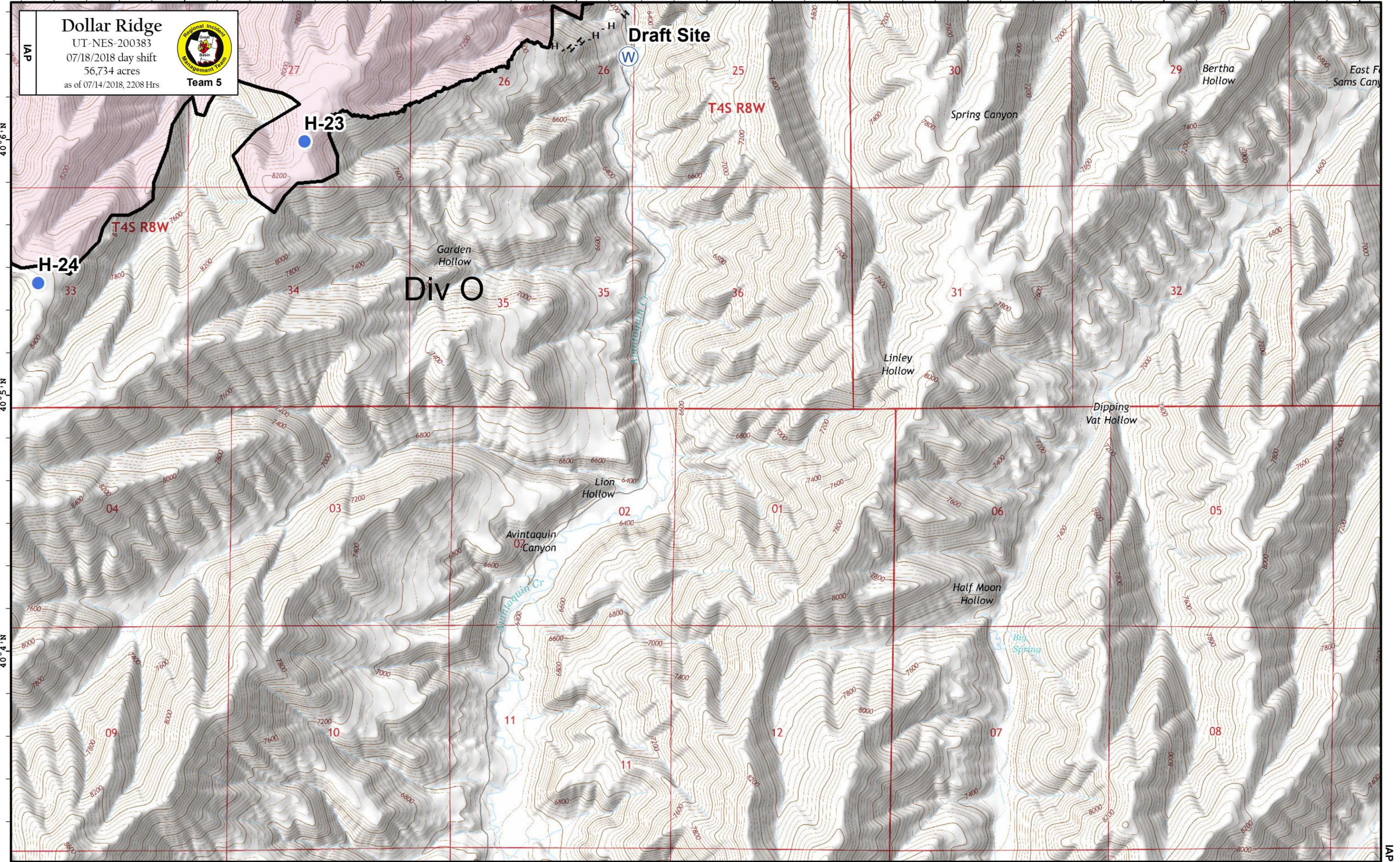
Admin
 7/17/2018, 22:02 Hrs

110°47'W 110°46'W 110°45'W 110°44'W 110°43'W 110°42'W 110°41'W


Dollar Ridge
 UT-NES-200383
 07/18/2018 day shift
 56,734 acres
 as of 07/14/2018, 2208 Hrs



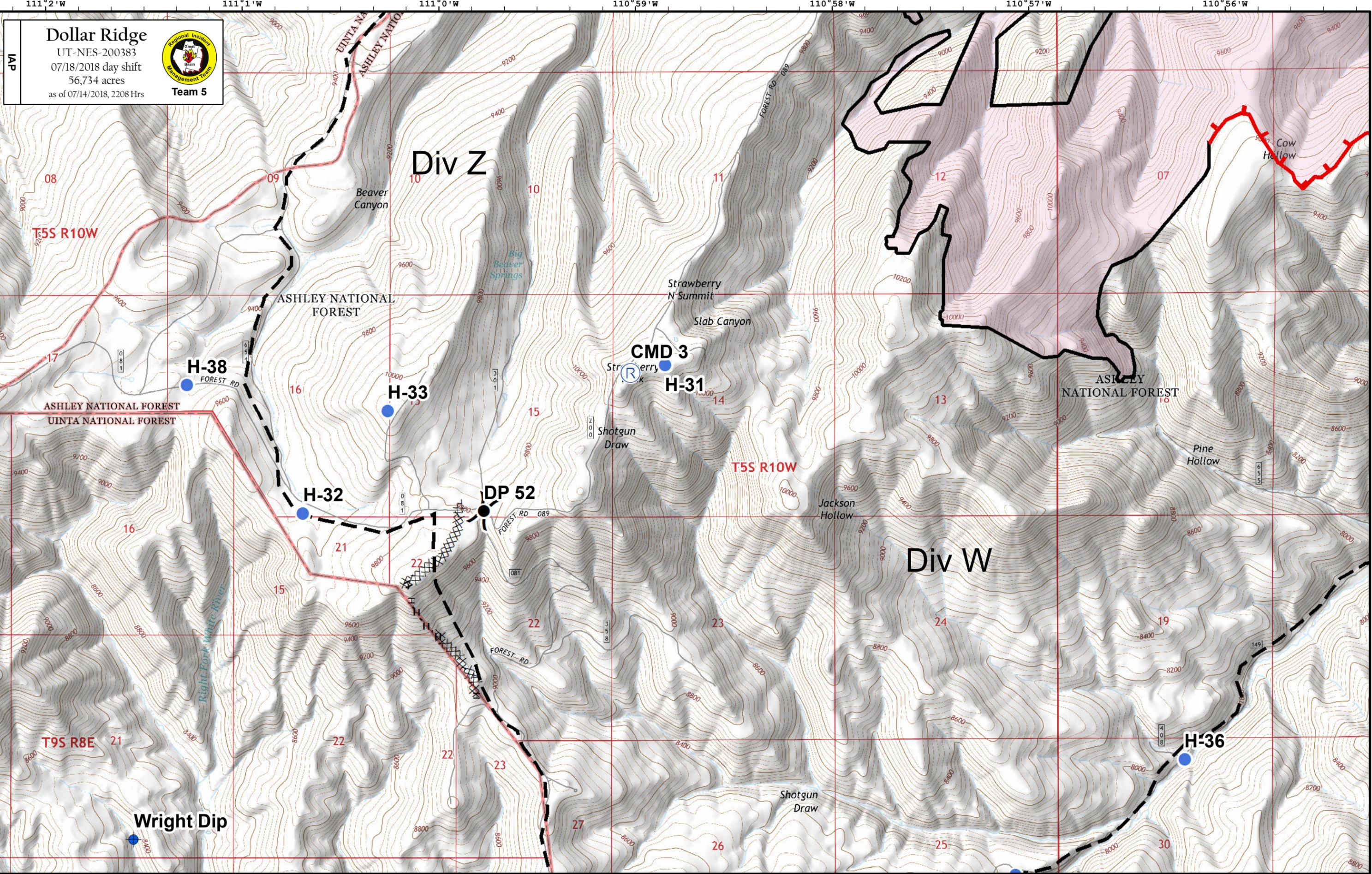
Team 5



Coordinate System: NAD 1983 UTM Zone 12N
Map Scale: 1:24,000, 1 inch = 2,000 feet



Admin
 7/17/2018, 22:02 Hrs



Dollar Ridge
 UT-NES-200383
 07/18/2018 day shift
 56,734 acres
 as of 07/14/2018, 2208 Hrs

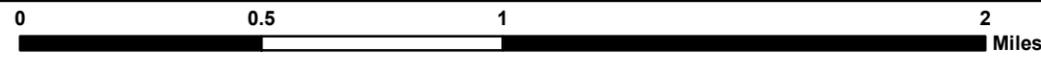


Team 5

40°4'N
40°3'N
40°2'N
40°1'N

111°2'W 111°1'W 111°0'W 110°59'W 110°58'W 110°57'W 110°56'W

Coordinate System: NAD 1983 UTM Zone 12N
Map Scale: 1:24,000, 1 inch = 2,000 feet



Admin
7/17/2018, 22:02 Hrs

110°56'W 110°55'W 110°54'W 110°53'W 110°52'W 110°51'W 110°50'W

Dollar Ridge
 UT-NES-200383
 07/18/2018 day shift
 56,734 acres
 as of 07/14/2018, 2208 Hrs




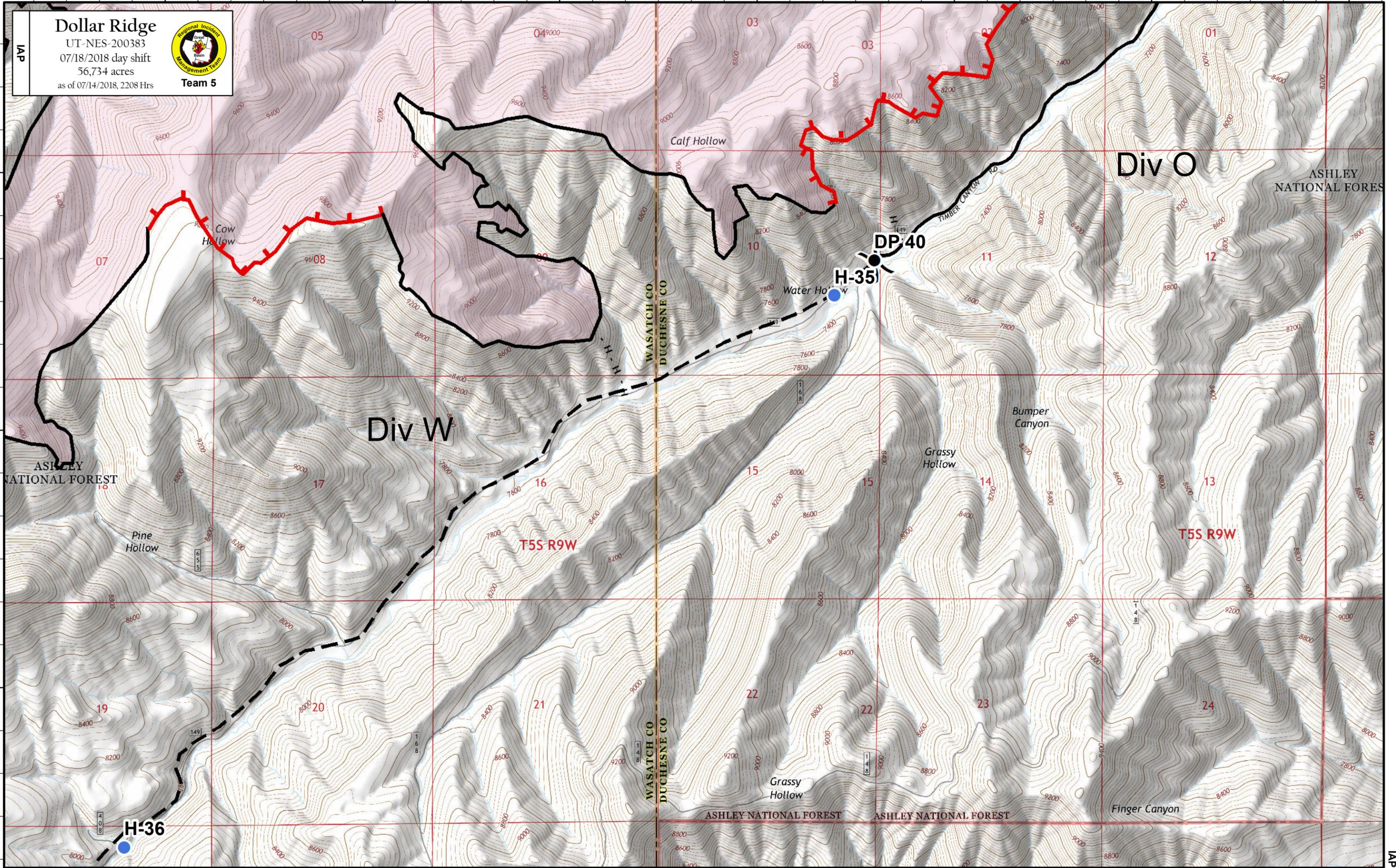
Team 5

40°4'N

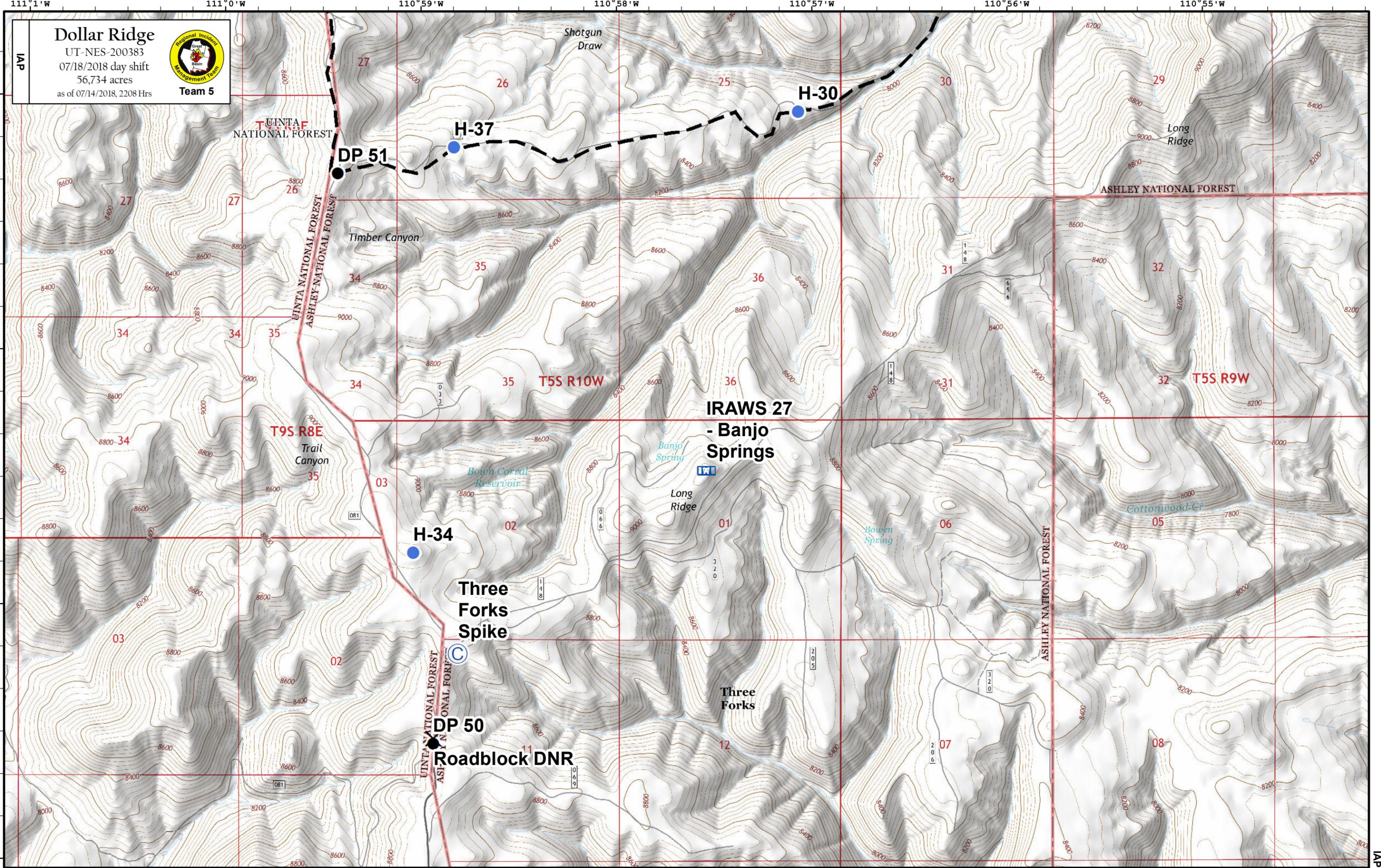
40°3'N

40°2'N

Coordinate System: NAD 1983 UTM Zone 12N
Map Scale: 1:24,000, 1 inch = 2,000 feet



Admin
 7/17/2018, 22:03 Hrs




Dollar Ridge
UT-NES-200383
07/18/2018 day shift
56,734 acres
as of 07/14/2018, 2208 Hrs



40°1'N
40°0'N
39°59'N
39°58'N

111°1'W 111°0'W 110°59'W 110°58'W 110°57'W 110°56'W 110°55'W

Coordinate System: NAD 1983 UTM Zone 12N
Map Scale: 1:24,000, 1 inch = 2,000 feet



Admin
7/17/2018, 22:03 Hrs