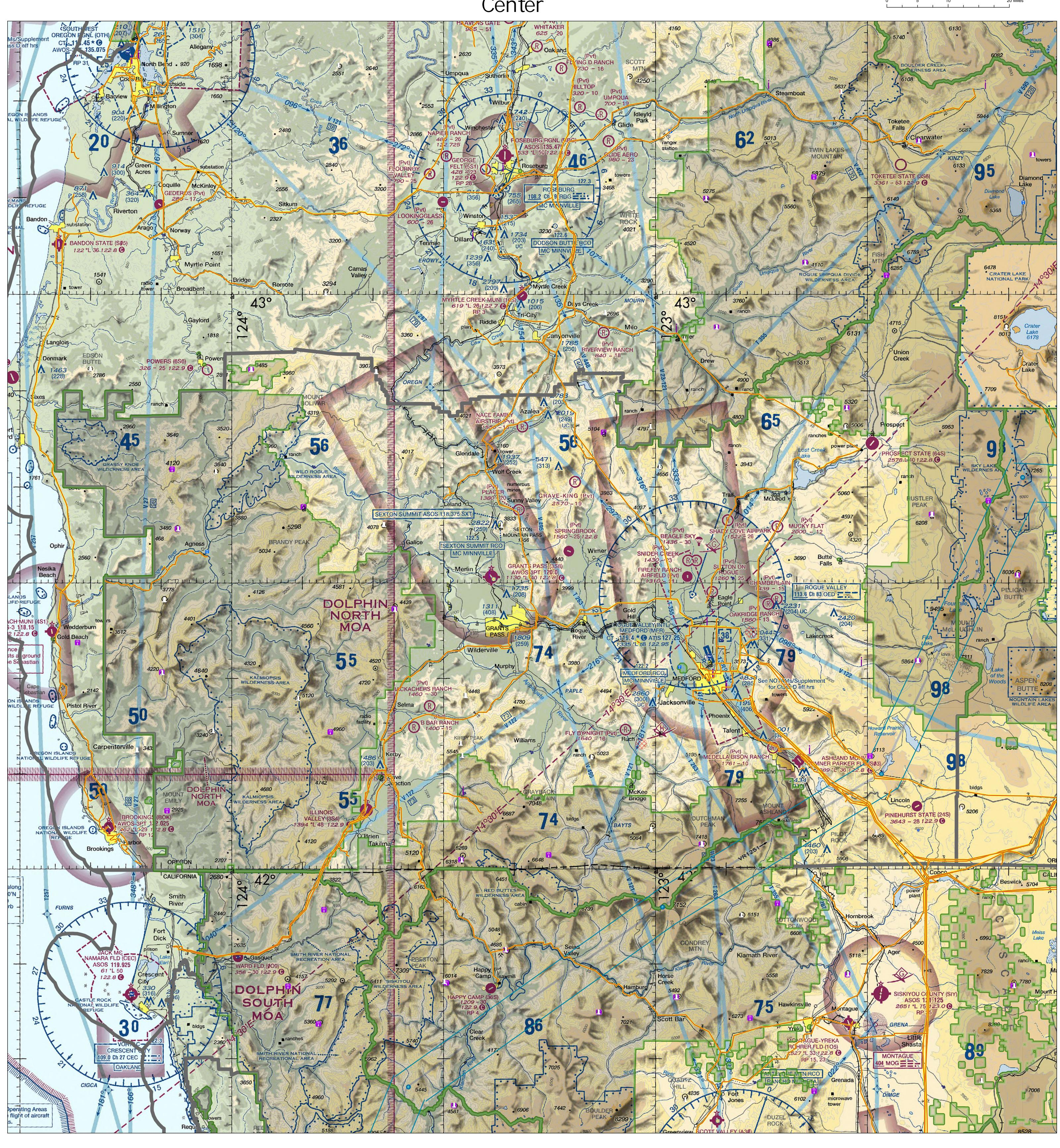


Scale: 1:329,000





TOPOGRAPHIC INFORMATION

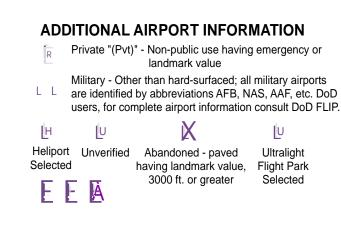
618 (Elevation Base of Tower)

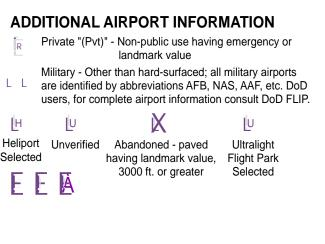
11823 (Elevation of Pass)

— A—— A— Power Transmission Line

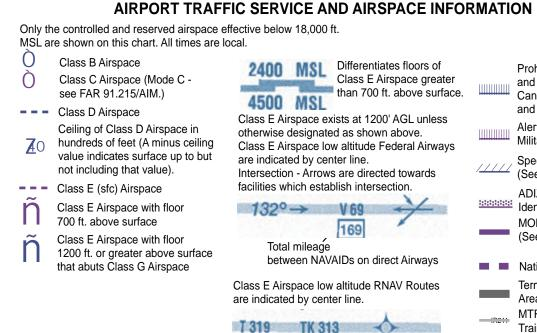
Mountain Pass

Lookout Tower





Rotating airport beacon in operation Sunset to Sunrise






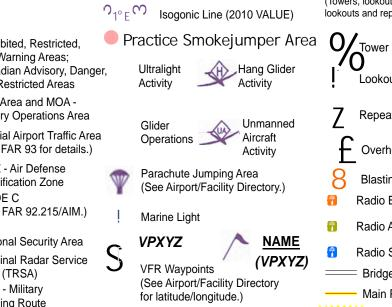
RNAV

Waypoint

(Helicopter

Only)

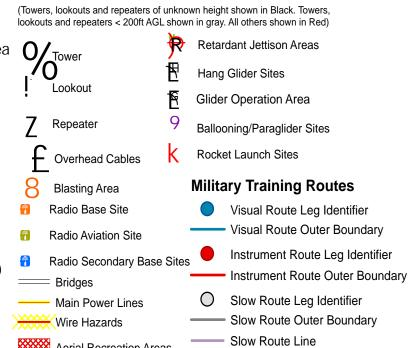





Falcon Avoidance Area

(1000 ft Vertical separation)

MISCELLANEOUS



LOCALLY IDENTIFIED VERTICAL OBSTRUCTIONS



NATIONAL WIND FACILITY HAZARDS (FAA)

◆ AR305AV, AR305BV

The USDA Forest Service makes no warranty as to the accuracy, reliability or completeness of these data for individual or aggregate use with other data. Original data were compiled from various sources. This information may not meet National Map Accuracy Standards. This product was developed through digital means and may be updated without notification.

Note: Not all legend items may appear in the map extent.