

IAP
Bootleg
OR-FWF-210321
07/13/2021 Night Shift
 201,923 acres at 07/13/2021 @ 2240

Page 1 of 56

-  All weather Road
-  Dirt Road
-  4wd trail
-  PLSS Sections
-  PLSS Townships
-  United States Forest Service
-  Fish Presence Streams

1	2	3	4	5	6	7
8	9	10	11	12	13	14
15	16	17	18	19	20	21
22	23	24	25	26	27	28
29	30	31	32	33	34	35
36	37	38	39	40	41	42
43	44	45	46	47	48	49
50	51	52	53	54	55	56

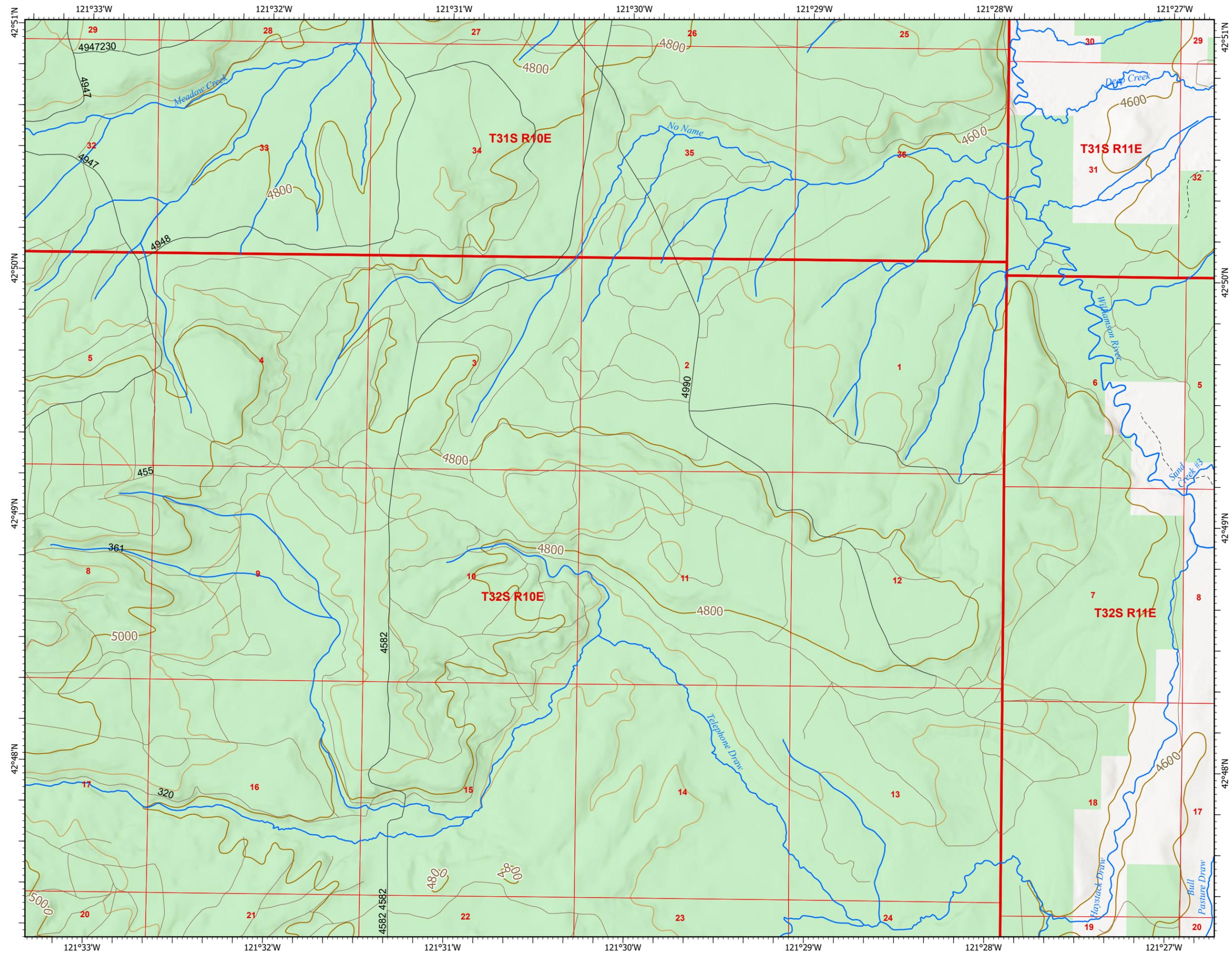
● Sprague River

Bly

0 0.25 0.5 Miles



07/13/2021 1358
 Acres from IR and GPS
 North American 1983 Datum, LatLong Grid



IAP
Bootleg
OR-FWF-210321
07/13/2021 Night Shift
 201,923 acres at 07/13/2021 @ 2240

Page 2 of 56

-  All weather Road
-  Dirt Road
-  4wd trail
-  PLSS Sections
-  PLSS Townships
-  United States Forest Service
-  Fish Presence Streams

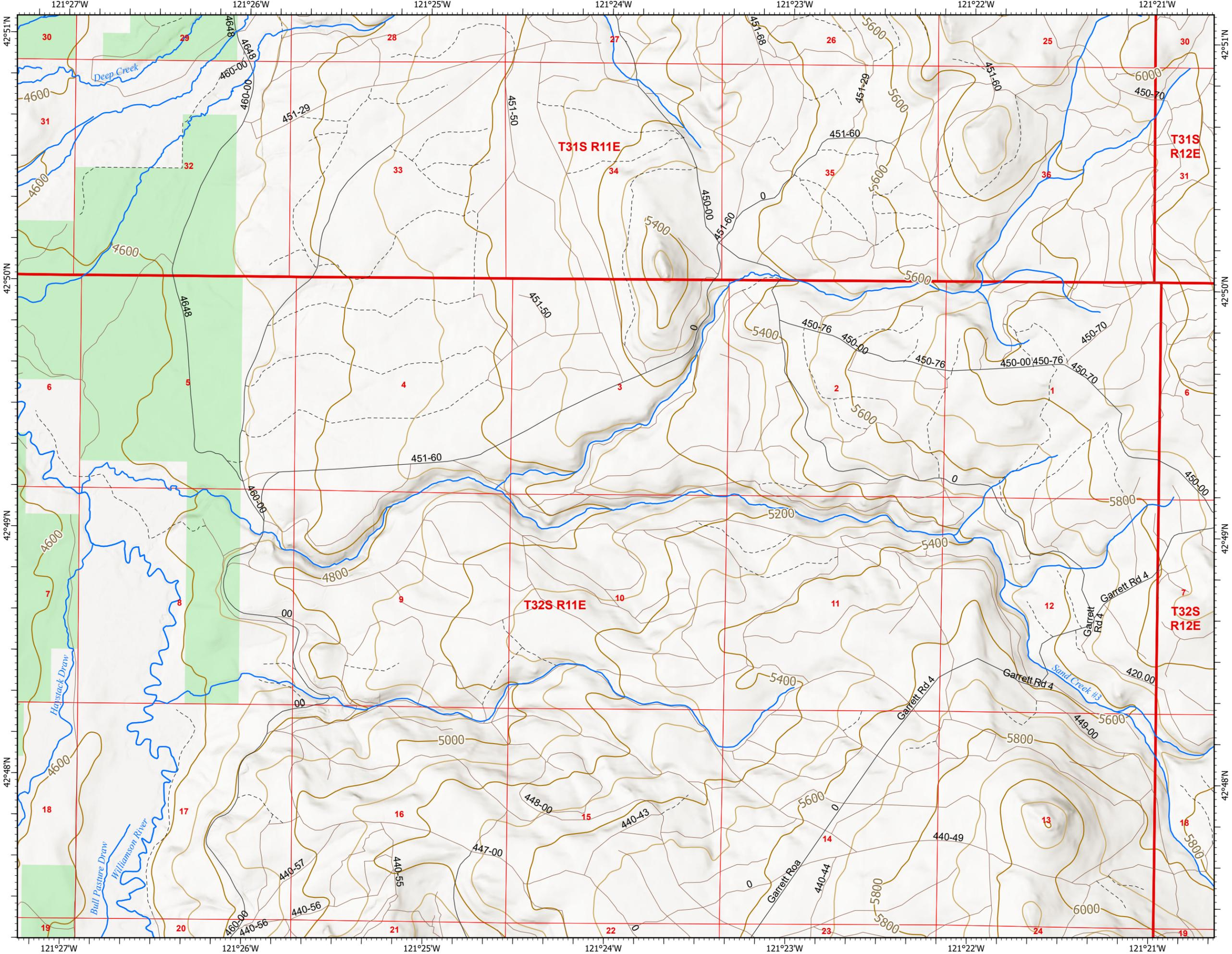
1	2	3	4	5	6	7
8	9	10	11	12	13	14
15	16	17	18	19	20	21
22	23	24	25	26	27	28
29	30	31	32	33	34	35
36	37	38	39	40	41	42
43	44	45	46	47	48	49
50	51	52	53	54	55	56

● Sprague River

0 0.25 0.5 Miles



07/13/2021 1358
 Acres from IR and GPS
 North American 1983 Datum, Lat/Long Grid



IAP
Bootleg
OR-FWF-210321
07/13/2021 Night Shift
 201,923 acres at 07/13/2021 @ 2240

Page 3 of 56

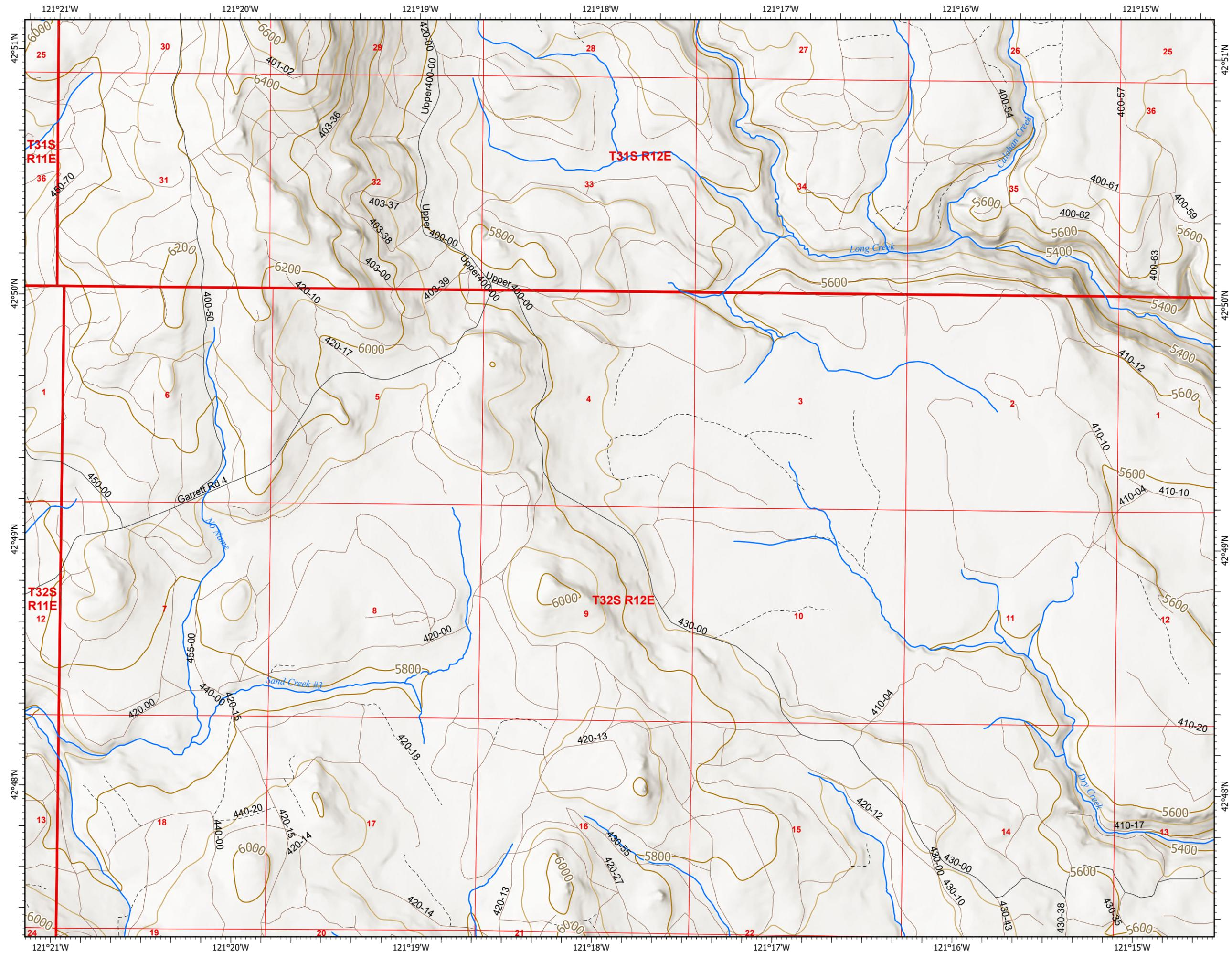
-  All weather Road
-  Dirt Road
-  4wd trail
-  PLSS Sections
-  PLSS Townships
-  Fish Presence Streams

1	2	3	4	5	6	7
8	9	10	11	12	13	14
15	16	17	18	19	20	21
22	23	24	25	26	27	28
29	30	31	32	33	34	35
36	37	38	39	40	41	42
43	44	45	46	47	48	49
50	51	52	53	54	55	56

0 0.25 0.5 Miles



07/13/2021 1358
 Acres from IR and GPS
 North American 1983 Datum, LatLong Grid



IAP
 Bootleg
 OR-FWF-210321
 07/13/2021 Night Shift
 201,923 acres at 07/13/2021 @ 2240

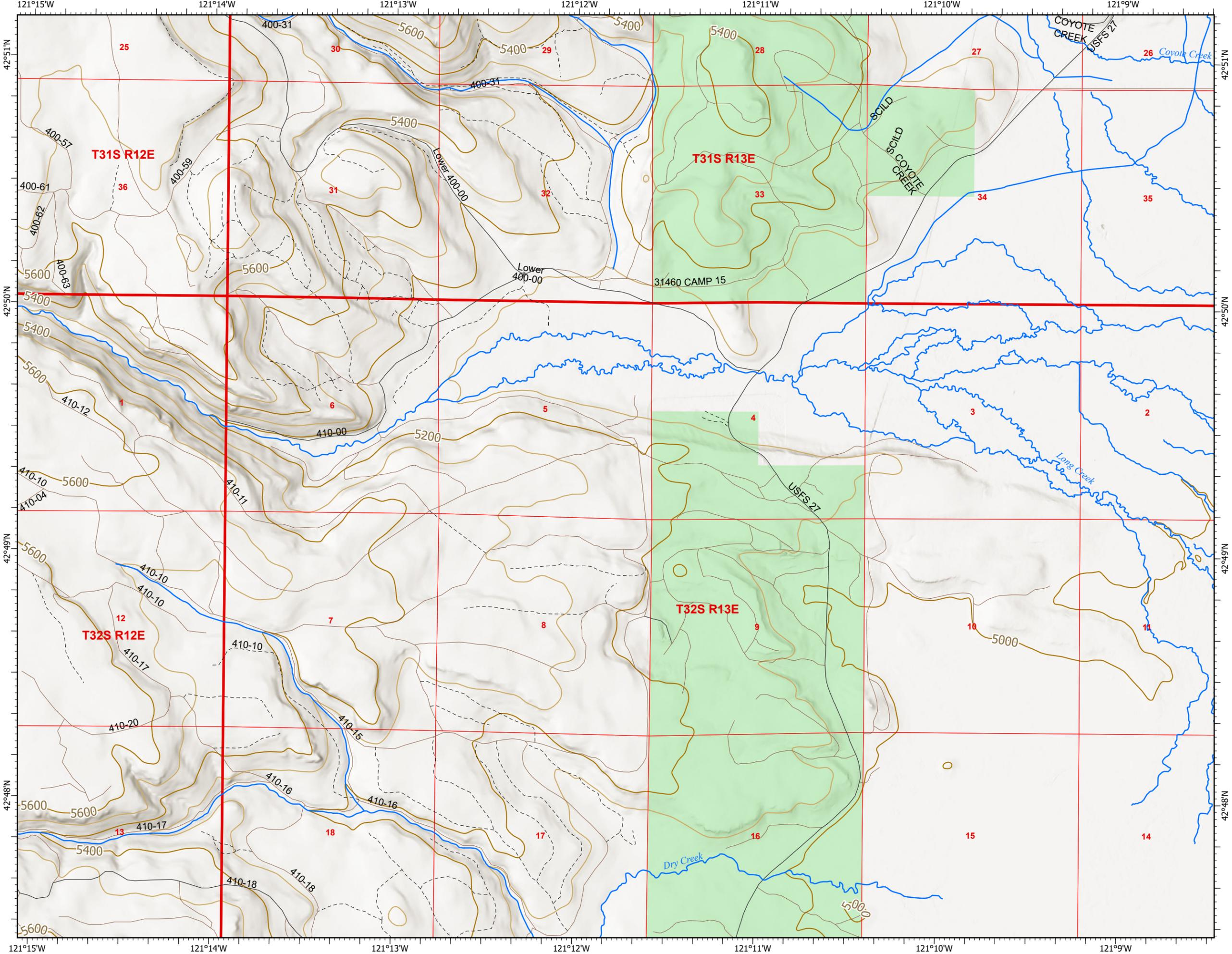
-  All weather Road
-  Dirt Road
-  4wd trail
-  PLSS Sections
-  PLSS Townships
-  United States Forest Service
-  Fish Presence Streams

1	2	3	4	5	6	7
8	9	10	11	12	13	14
15	16	17	18	19	20	21
22	23	24	25	26	27	28
29	30	31	32	33	34	35
36	37	38	39	40	41	42
43	44	45	46	47	48	49
50	51	52	53	54	55	56

0 0.25 0.5 Miles



07/13/2021 1358
 Acres from IR and GPS
 North American 1983 Datum. LatLong Grid



IAP
Bootleg
OR-FWF-210321
07/13/2021 Night Shift
 201,923 acres at 07/13/2021 @ 2240

Page 5 of 56

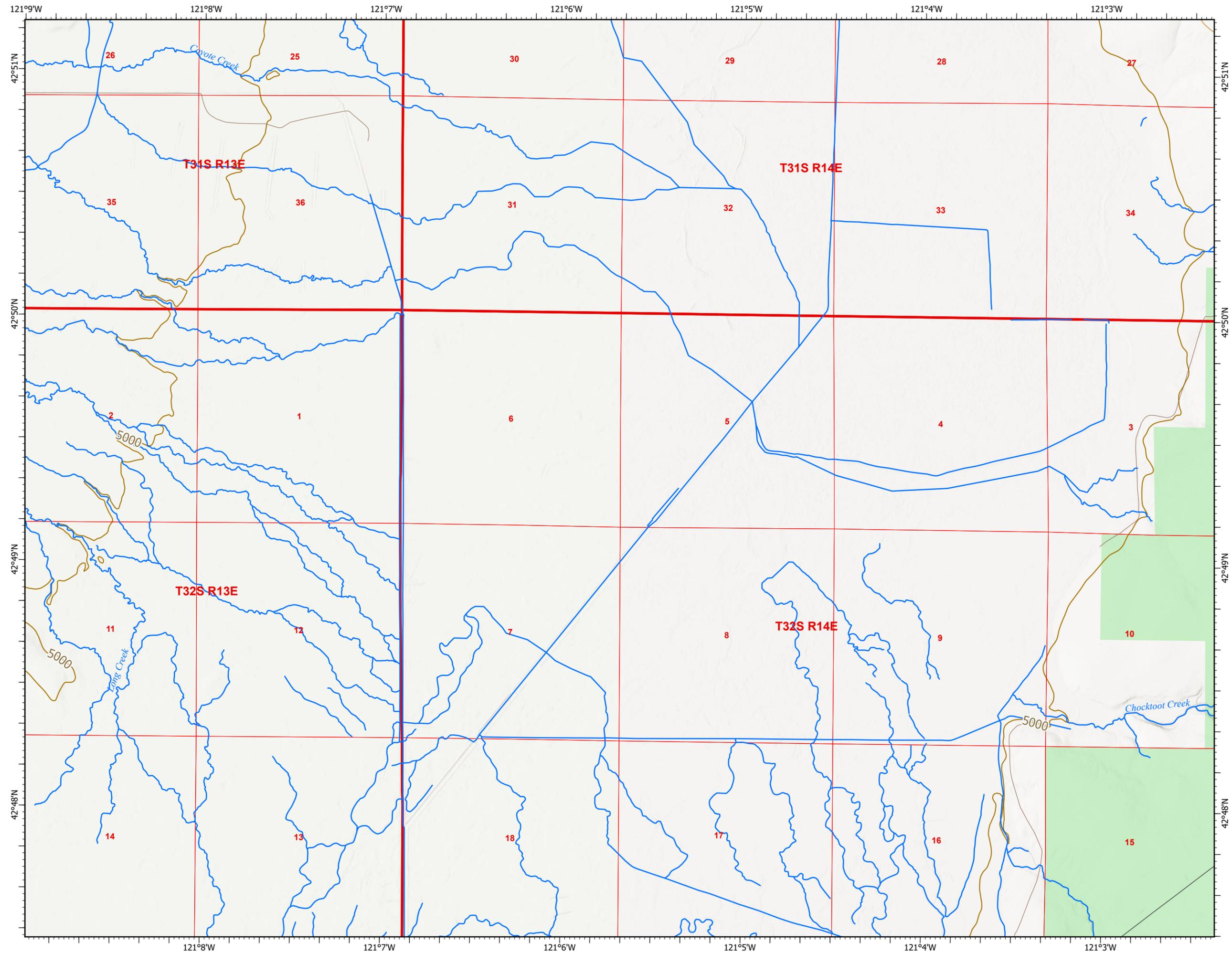
-  All weather Road
-  Dirt Road
-  PLSS Sections
-  PLSS Townships
-  United States Forest Service
-  Fish Presence Streams

1	2	3	4	5	6	7
8	9	10	11	12	13	14
15	16	17	18	19	20	21
22	23	24	25	26	27	28
29	30	31	32	33	34	35
36	37	38	39	40	41	42
43	44	45	46	47	48	49
50	51	52	53	54	55	56

0 0.25 0.5 Miles



07/13/2021 1358
 Acres from IR and GPS
 North American 1983 Datum. LatLong Grid

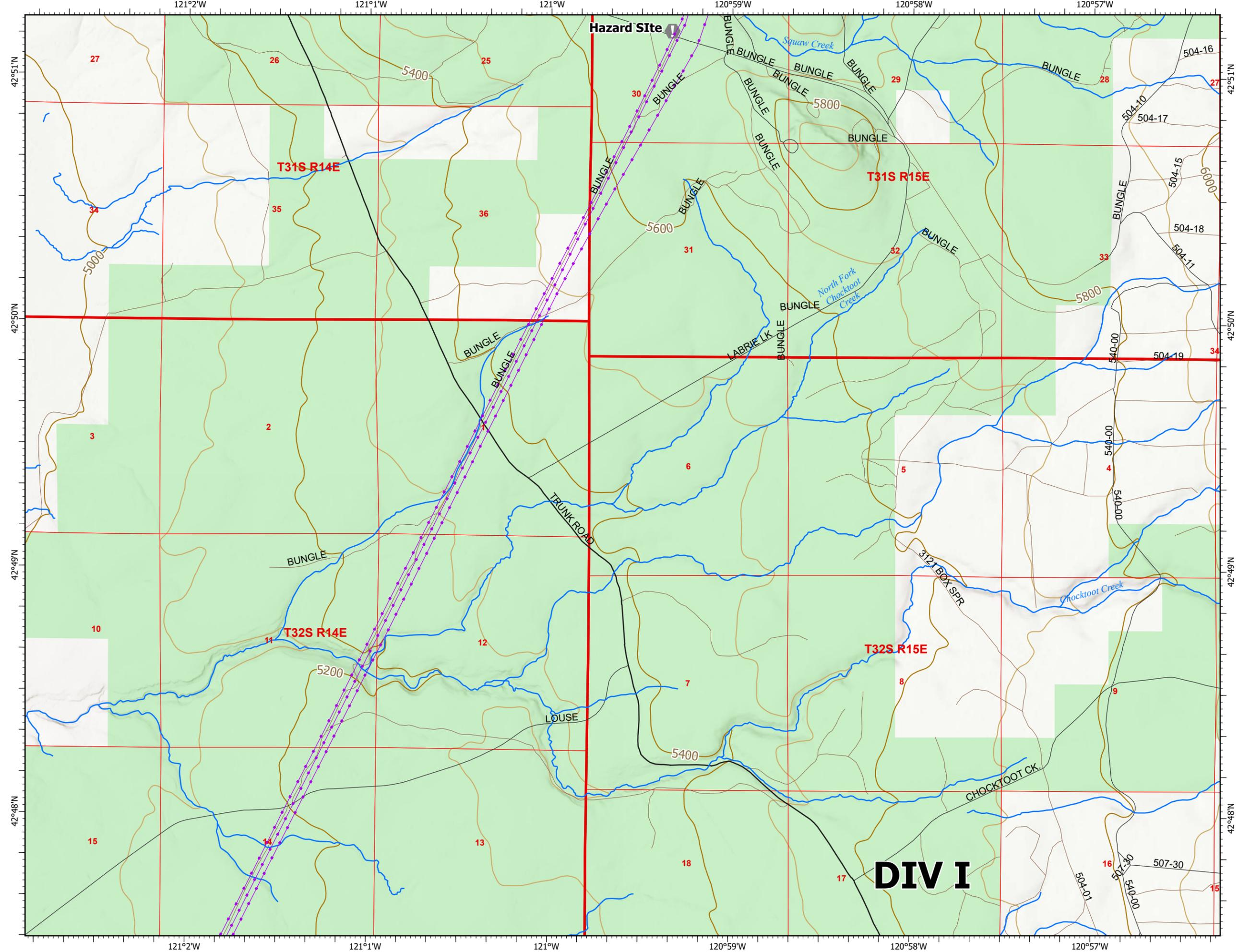


-  Value at Risk
-  Label Point
-  Paved; Highway exit
-  All weather Road
-  Dirt Road
-  PLSS Sections
-  PLSS Townships
-  United States Forest Service
-  Fish Presence Streams
-  Electric Transmission Lines

1	2	3	4	5	6	7
8	9	10	11	12	13	14
15	16	17	18	19	20	21
22	23	24	25	26	27	28
29	30	31	32	33	34	35
36	37	38	39	40	41	42
43	44	45	46	47	48	49
50	51	52	53	54	55	56

● Sprague River
 Bly

0 0.25 0.5 Miles



IAP
 Bootleg
 OR-FWF-210321
 07/13/2021 Night Shift
 201,923 acres at 07/13/2021 @ 2240

Page 7 of 56

-  All weather Road
-  Dirt Road
-  Hiking trail
-  PLSS Sections
-  PLSS Townships
-  United States Forest Service
-  Fish Presence Streams

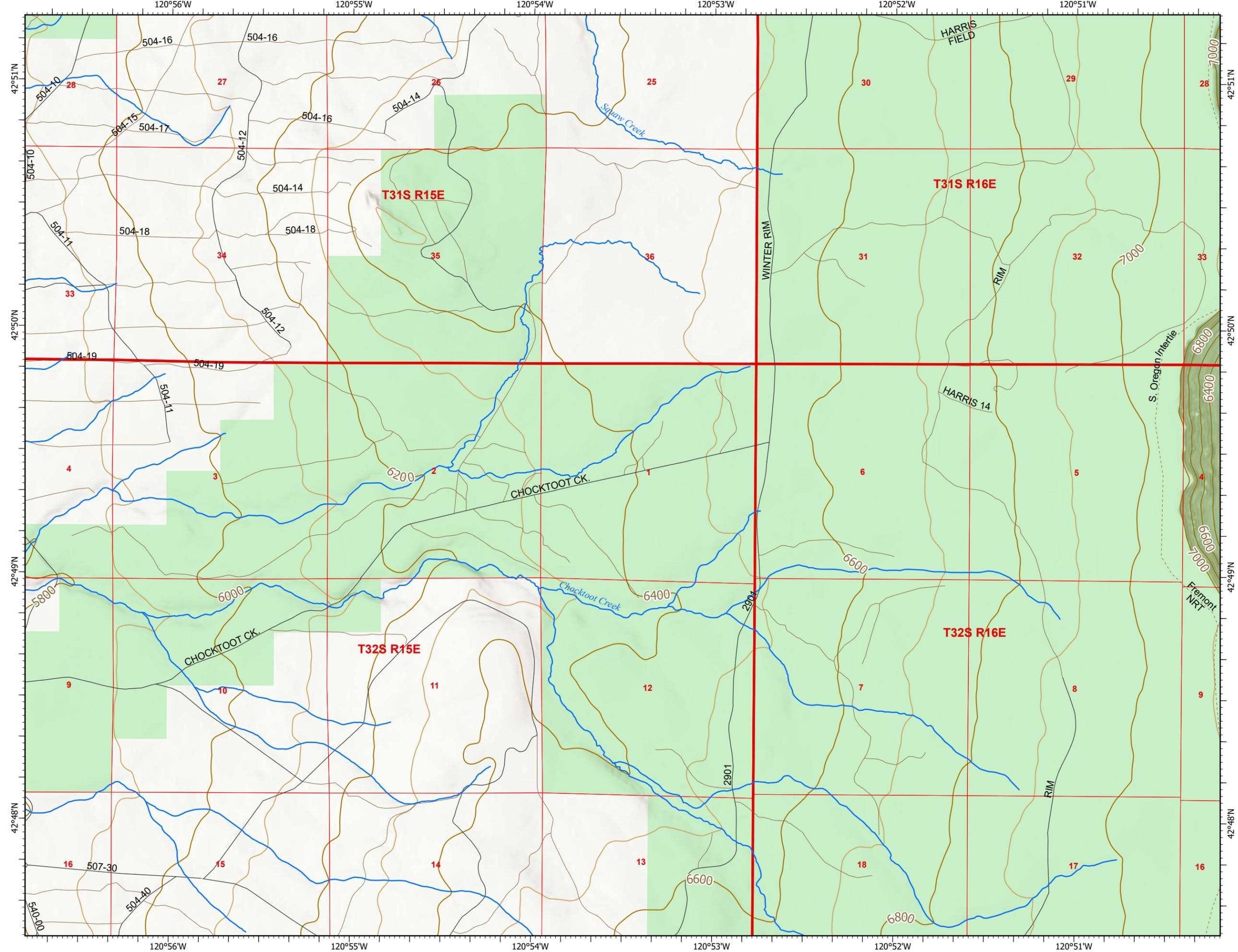
1	2	3	4	5	6	7
8	9	10	11	12	13	14
15	16	17	18	19	20	21
22	23	24	25	26	27	28
29	30	31	32	33	34	35
36	37	38	39	40	41	42
43	44	45	46	47	48	49
50	51	52	53	54	55	56

● Sprague River
 Bly

0 0.25 0.5 Miles



07/13/2021 1359
 Acres from IR and GPS
 North American 1983 Datum, LatLong Grid



IAP
Bootleg
OR-FWF-210321
07/13/2021 Night Shift
 201,923 acres at 07/13/2021 @ 2240

Page 8 of 56

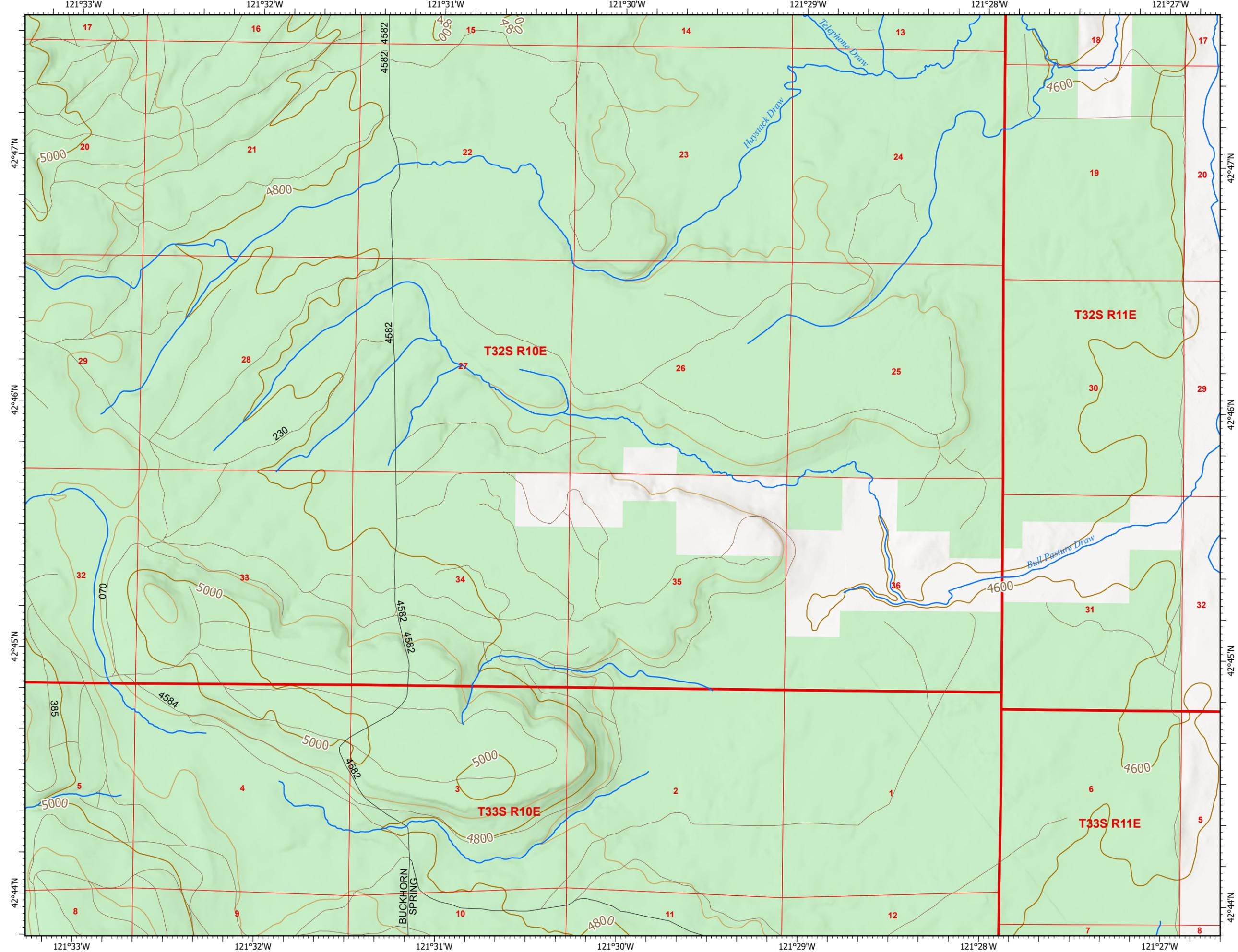
-  All weather Road
-  Dirt Road
-  PLSS Sections
-  PLSS Townships
-  United States Forest Service
-  Fish Presence Streams

1	2	3	4	5	6	7
8	9	10	11	12	13	14
15	16	17	18	19	20	21
22	23	24	25	26	27	28
29	30	31	32	33	34	35
36	37	38	39	40	41	42
43	44	45	46	47	48	49
50	51	52	53	54	55	56

0 0.25 0.5 Miles



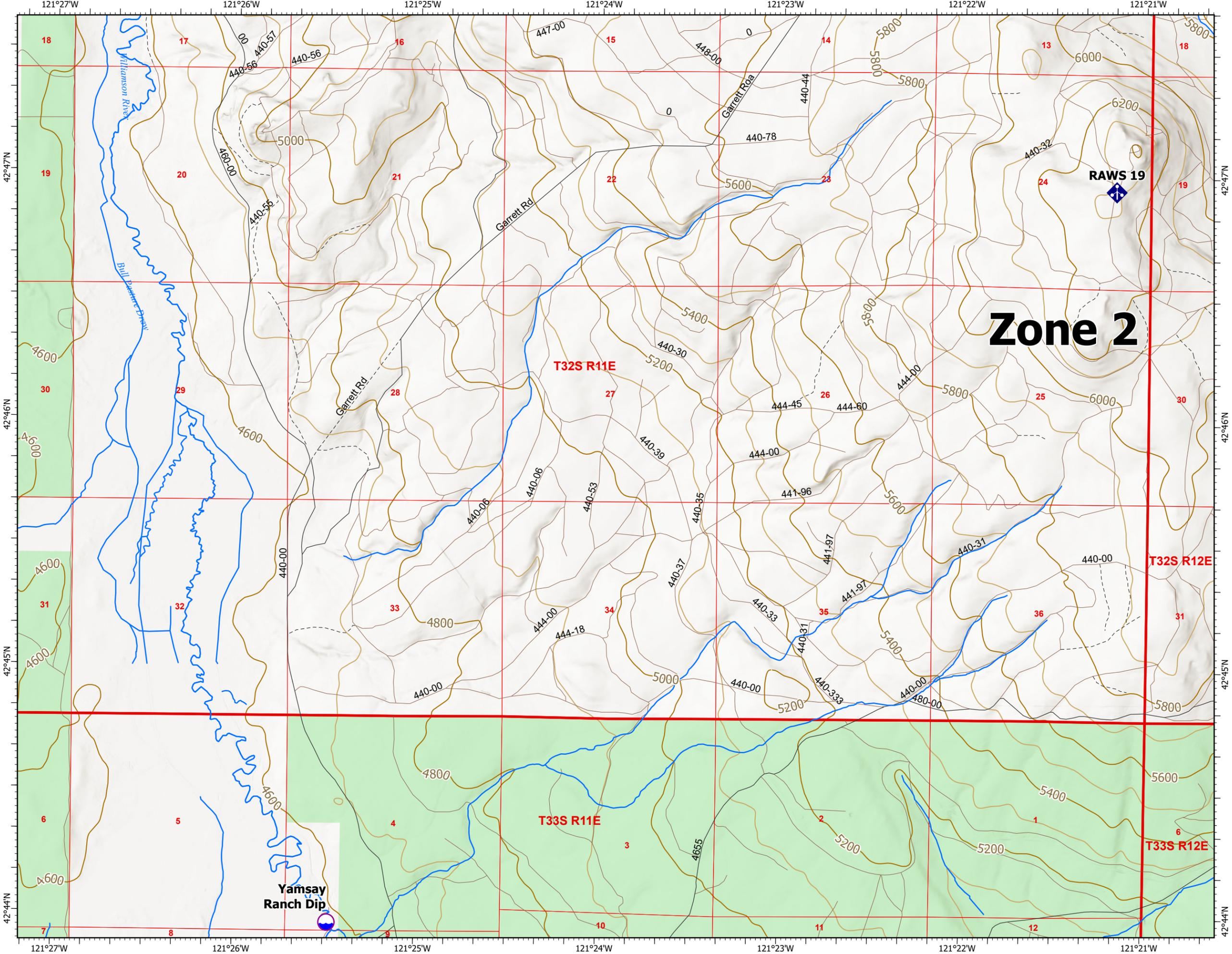
07/13/2021 1359
 Acres from IR and GPS
 North American 1983 Datum, LatLong Grid



-  Dip Site
-  Mobile Weather Unit
-  Label Point
-  All weather Road
-  Dirt Road
-  4wd trail
-  PLSS Sections
-  PLSS Townships
-  United States Forest Service
-  Fish Presence Streams

1	2	3	4	5	6	7
8	9	10	11	12	13	14
15	16	17	18	19	20	21
22	23	24	25	26	27	28
29	30	31	32	33	34	35
36	37	38	39	40	41	42
43	44	45	46	47	48	49
50	51	52	53	54	55	56

0 0.25 0.5 Miles

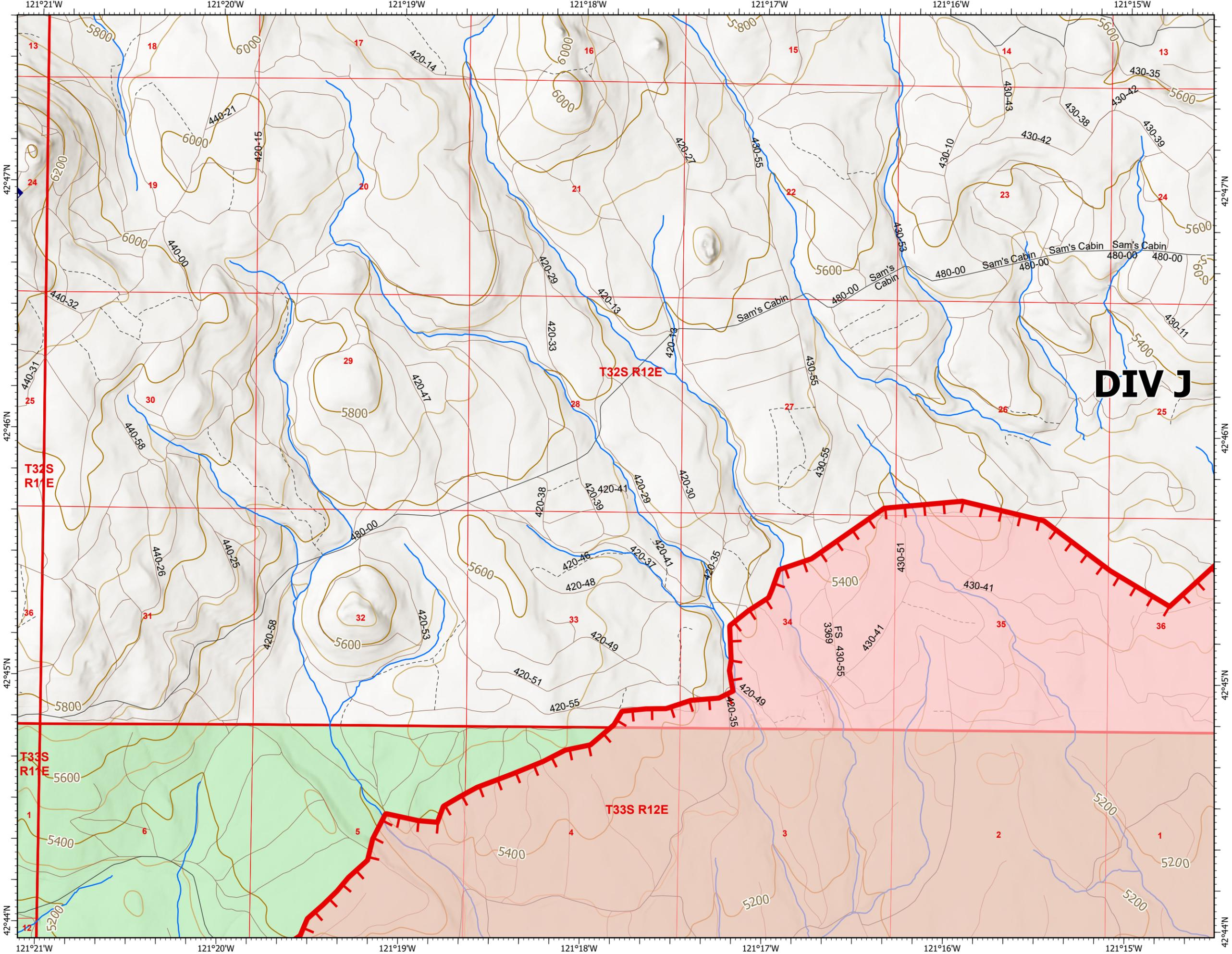


IAP
Bootleg
OR-FWF-210321
07/13/2021 Night Shift
 201,923 acres at 07/13/2021 @ 2240

-  Mobile Weather Unit
-  Wildfire Daily Fire Perimeter
-  Label Point
-  Fire Edge
-  All weather Road
-  Dirt Road
-  4wd trail
-  PLSS Sections
-  PLSS Townships
-  United States Forest Service
-  Fish Presence Streams

1	2	3	4	5	6	7
8	9	10	11	12	13	14
15	16	17	18	19	20	21
22	23	24	25	26	27	28
29	30	31	32	33	34	35
36	37	38	39	40	41	42
43	44	45	46	47	48	49
50	51	52	53	54	55	56

0 0.25 0.5 Miles

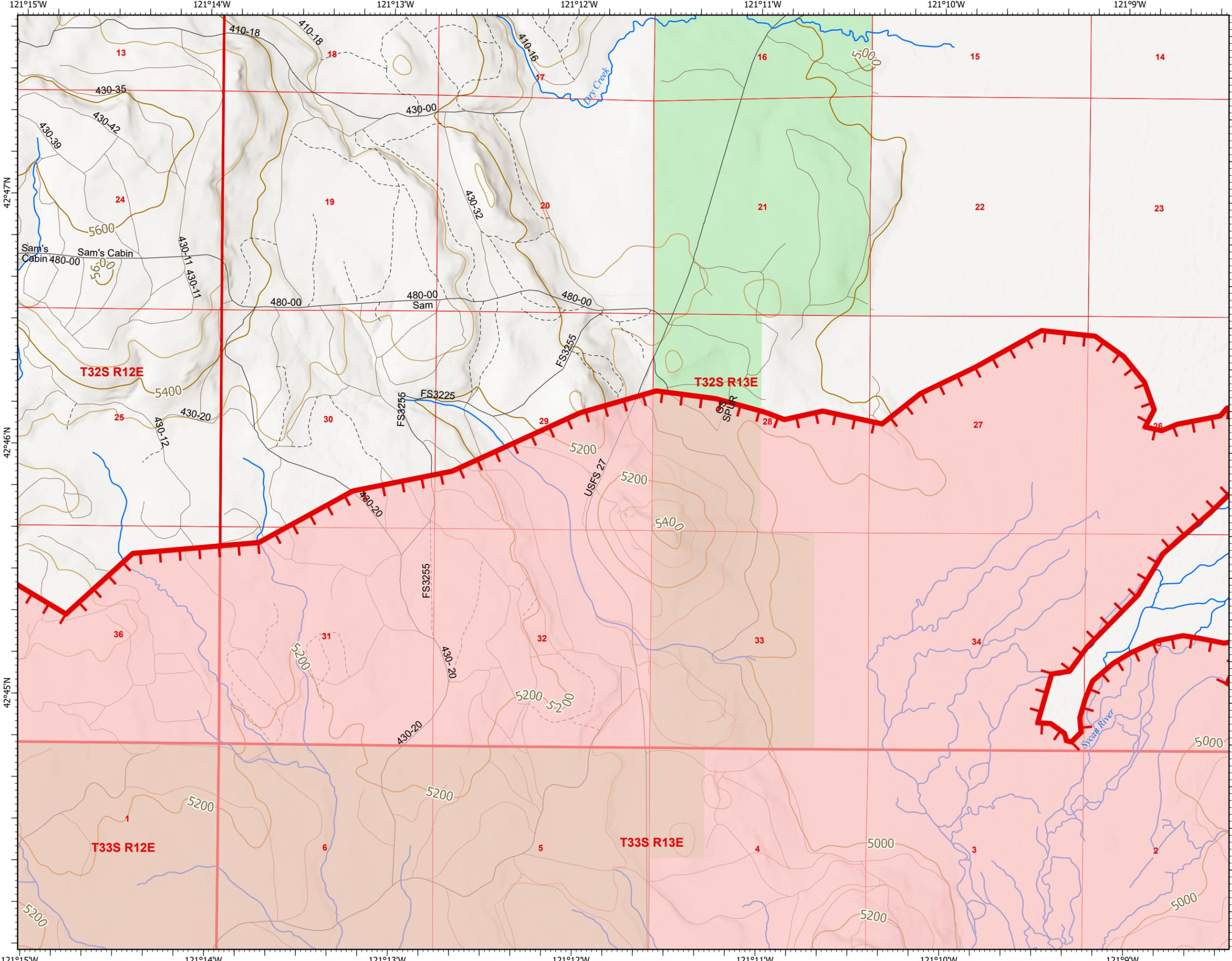


DIV J

IAP
Bootleg
OR-FWF-210321
07/13/2021 Night Shift
 201,923 acres at 07/13/2021 @ 2240

Page 11 of 56

-  Wildfire Daily Fire Perimeter
-  Label Point
-  Fire Edge
-  All weather Road
-  Dirt Road
-  4wd trail
-  PLSS Sections
-  PLSS Townships
-  United States Forest Service
-  Fish Presence Streams



1	2	3	4	5	6	7
8	9	10	11	12	13	14
15	16	17	18	19	20	21
22	23	24	25	26	27	28
29	30	31	32	33	34	35
36	37	38	39	40	41	42
43	44	45	46	47	48	49
50	51	52	53	54	55	56

0 0.25 0.5 Miles



07/13/2021 1359
 Acres from IR and GPS
 North American 1983 Datum. LatLong Grid

IAP
Bootleg
OR-FWF-210321
07/13/2021 Night Shift
 201,923 acres at 07/13/2021 @ 2240

Page 12 of 56

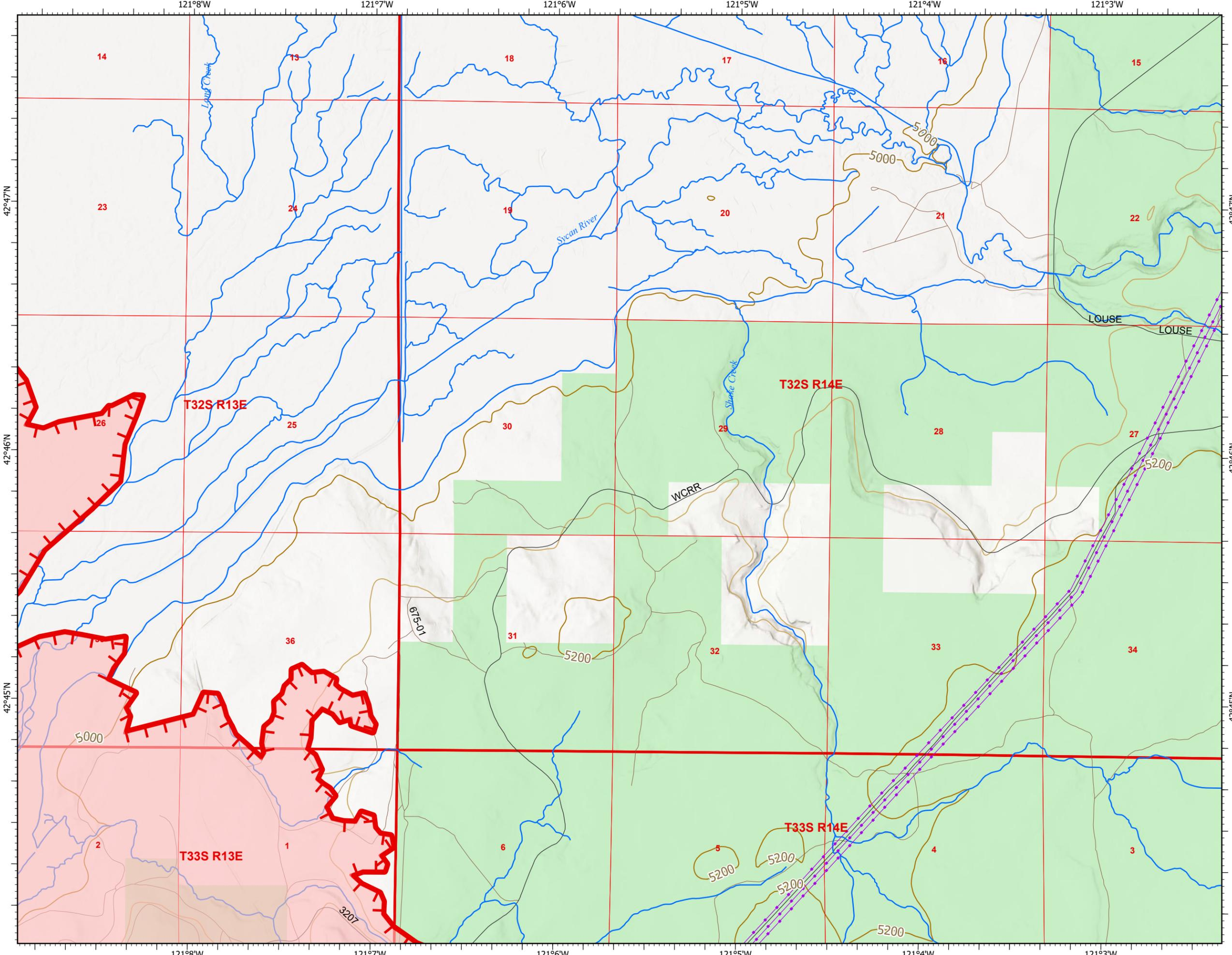
-  Wildfire Daily Fire Perimeter
-  Fire Edge
-  All weather Road
-  Dirt Road
-  PLSS Sections
-  PLSS Townships
-  United States Forest Service
-  Fish Presence Streams
-  Electric Transmission Lines

1	2	3	4	5	6	7
8	9	10	11	12	13	14
15	16	17	18	19	20	21
22	23	24	25	26	27	28
29	30	31	32	33	34	35
36	37	38	39	40	41	42
43	44	45	46	47	48	49
50	51	52	53	54	55	56

0 0.25 0.5 Miles



07/13/2021 1359
 Acres from IR and GPS
 North American 1983 Datum, Lat/Long Grid



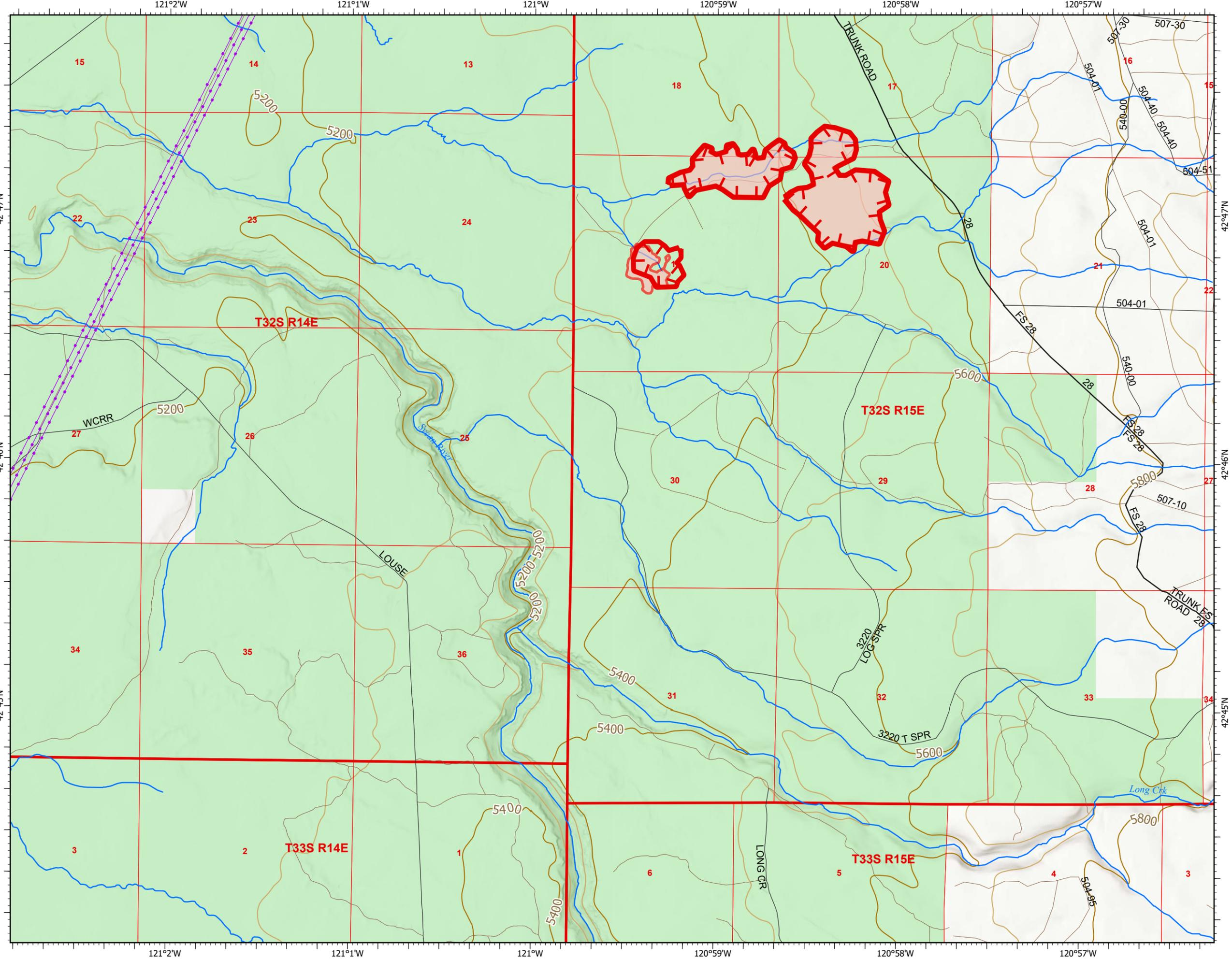
IAP
Bootleg
OR-FWF-210321
07/13/2021 Night Shift
 201,923 acres at 07/13/2021 @ 2240

-  Wildfire Daily Fire Perimeter
-  Label Point
-  Fire Edge
-  Paved; Highway exit
-  All weather Road
-  Dirt Road
-  PLSS Sections
-  PLSS Townships
-  United States Forest Service
-  Fish Presence Streams
-  Electric Transmission Lines

1	2	3	4	5	6	7
8	9	10	11	12	13	14
15	16	17	18	19	20	21
22	23	24	25	26	27	28
29	30	31	32	33	34	35
36	37	38	39	40	41	42
43	44	45	46	47	48	49
50	51	52	53	54	55	56

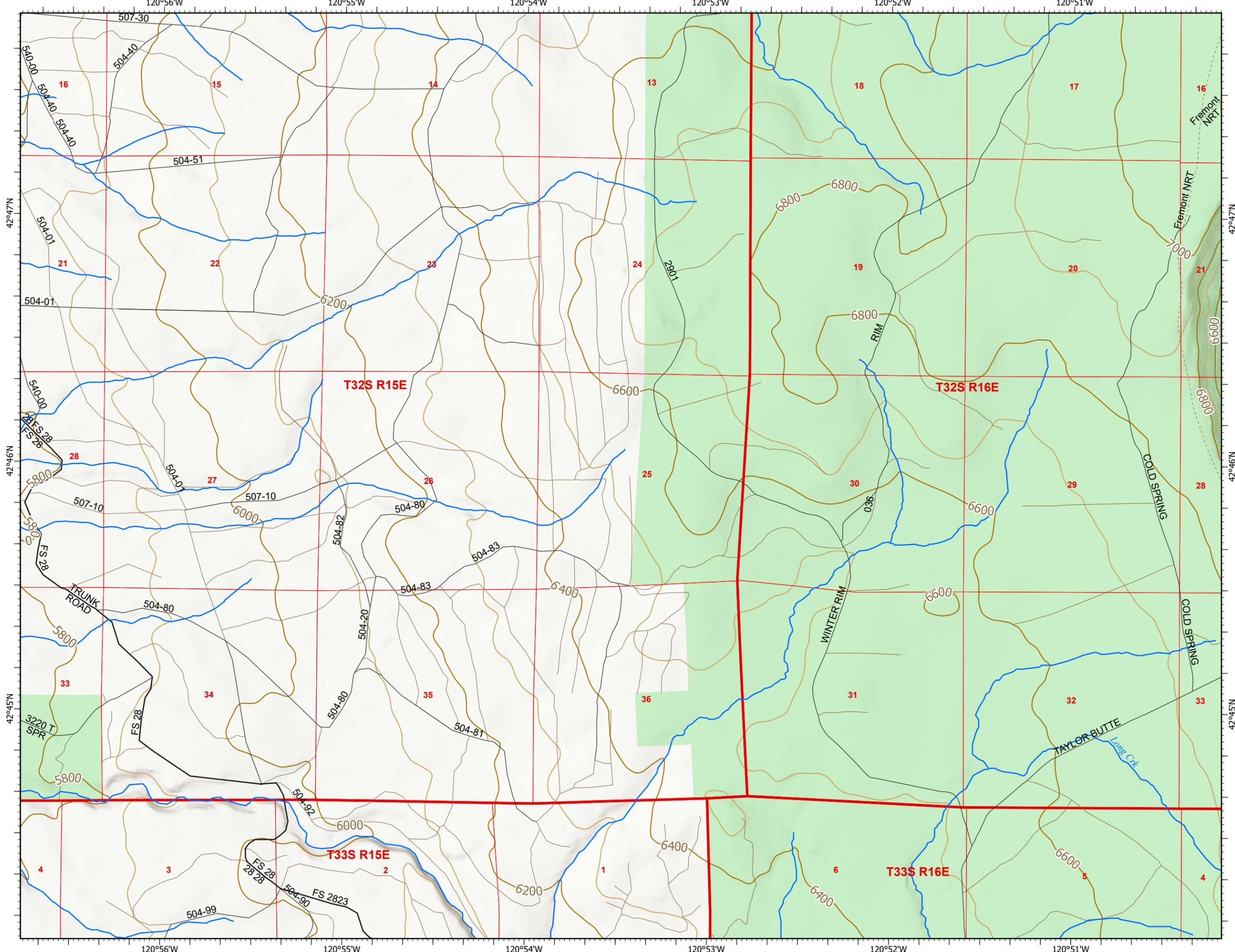
● Sprague River
 Bly

0 0.25 0.5 Miles



IAP
Bootleg
OR-FWF-210321
07/13/2021 Night Shift
 201,923 acres at 07/13/2021 @ 2240

- Paved; Highway exit
- All weather Road
- Dirt Road
- Hiking trail
- PLSS Sections
- PLSS Townships
- United States Forest Service
- Fish Presence Streams



1	2	3	4	5	6	7
8	9	10	11	12	13	14
15	16	17	18	19	20	21
22	23	24	25	26	27	28
29	30	31	32	33	34	35
36	37	38	39	40	41	42
43	44	45	46	47	48	49
50	51	52	53	54	55	56

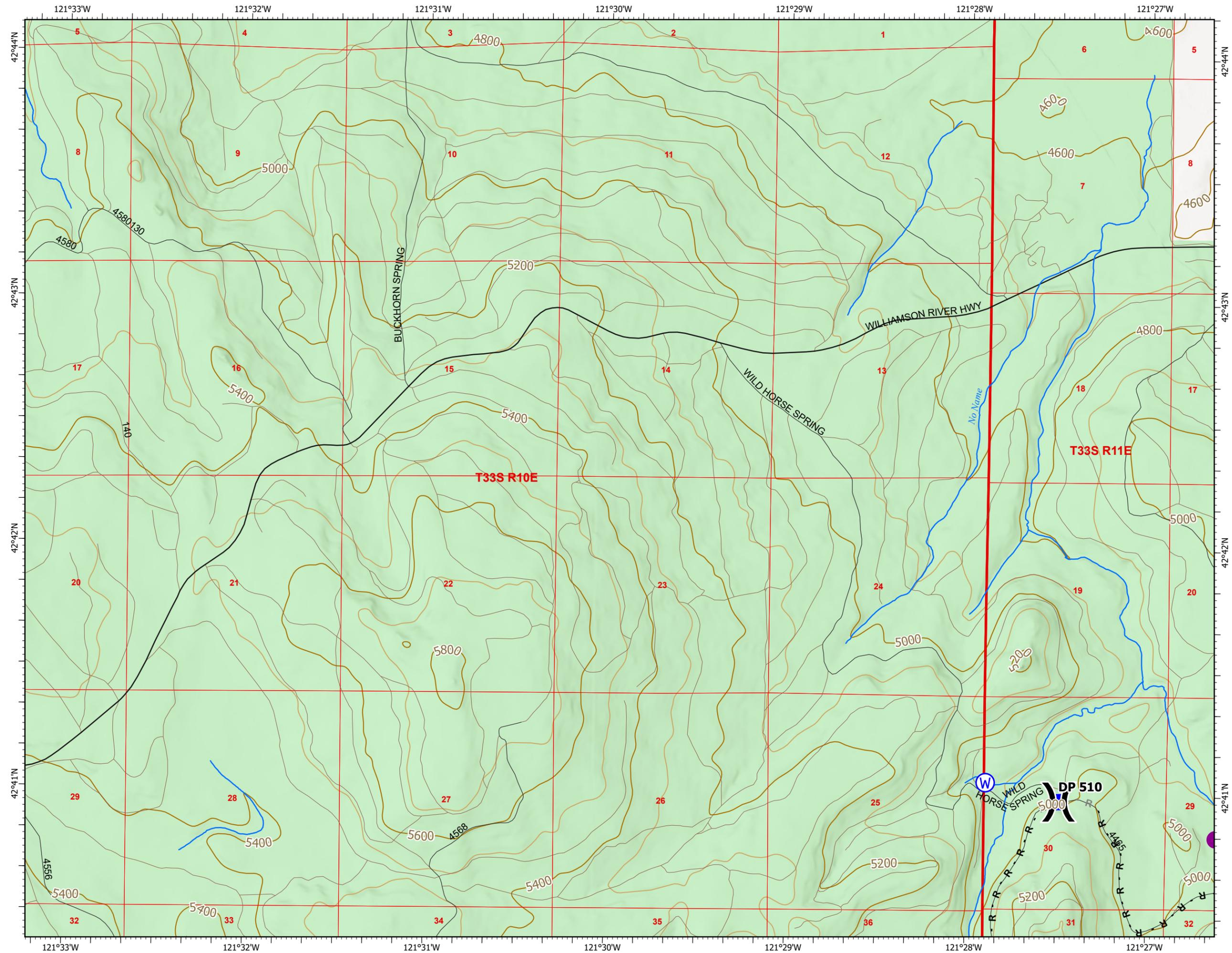

0 0.25 0.5 Miles



- Helispot
- Division Break
- Drop Point
- Water Source
- R · Completed Road as Line
- R · Planned Road as Line
- Paved; Highway exit
- All weather Road
- Dirt Road
- PLSS Sections
- PLSS Townships
- United States Forest Service
- Fish Presence Streams

1	2	3	4	5	6	7
8	9	10	11	12	13	14
15	16	17	18	19	20	21
22	23	24	25	26	27	28
29	30	31	32	33	34	35
36	37	38	39	40	41	42
43	44	45	46	47	48	49
50	51	52	53	54	55	56

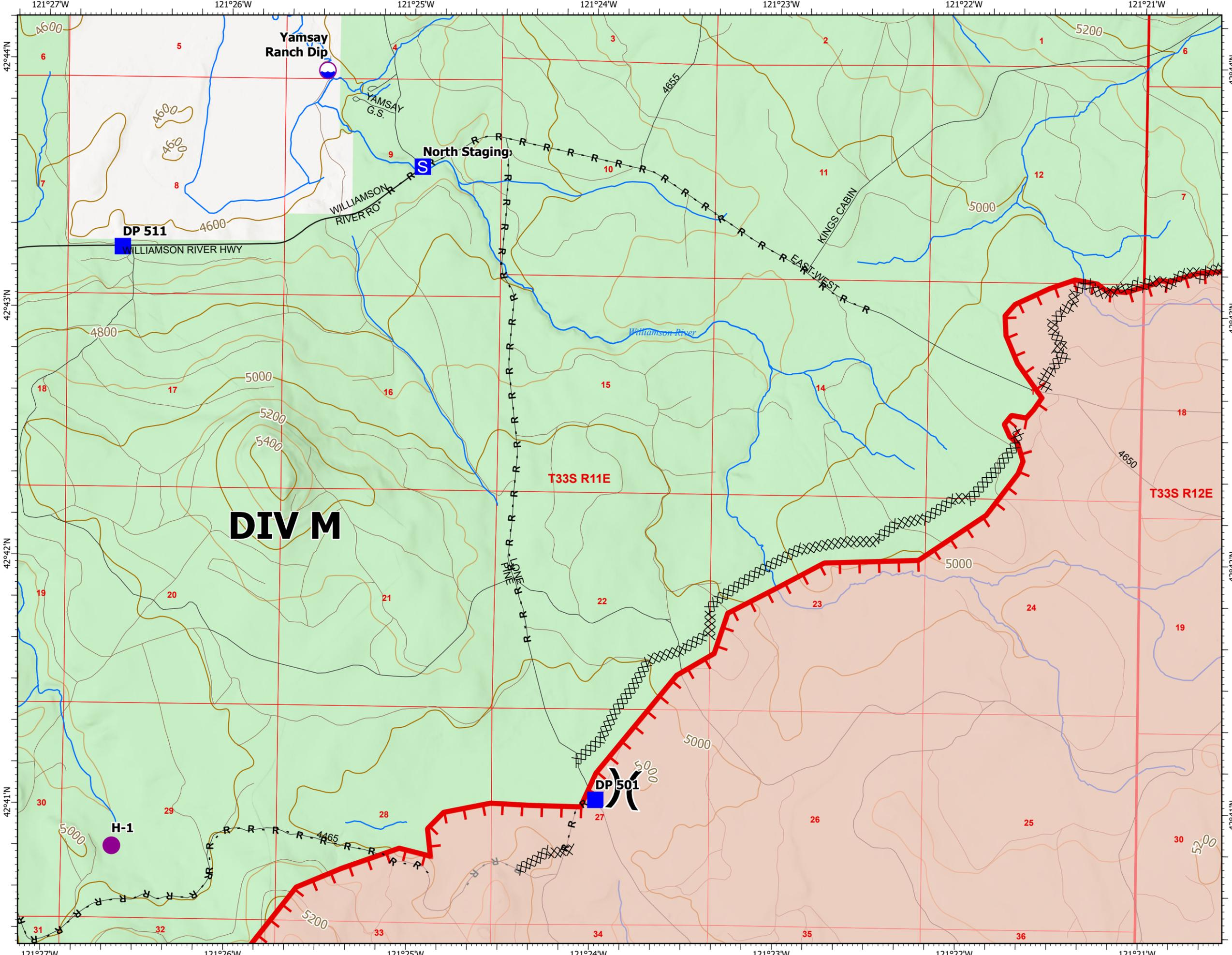
● Sprague River
Bly



-  Dip Site
-  Helispot
-  Division Break
-  Drop Point
-  Staging Area
-  Wildfire Daily Fire Perimeter
-  Label Point
-  Completed Dozer Line
-  Completed Road as Line
-  Planned Road as Line
-  Fire Edge
-  Paved; Highway exit
-  All weather Road
-  Dirt Road
-  PLSS Sections
-  PLSS Townships
-  United States Forest Service
-  Fish Presence Streams

1	2	3	4	5	6	7
8	9	10	11	12	13	14
15	16	17	18	19	20	21
22	23	24	25	26	27	28
29	30	31	32	33	34	35
36	37	38	39	40	41	42
43	44	45	46	47	48	49
50	51	52	53	54	55	56

0 0.25 0.5 Miles



IAP
Bootleg
OR-FWF-210321
07/13/2021 Night Shift
 201,923 acres at 07/13/2021 @ 2240

-  Wildfire Daily Fire Perimeter
-  Completed Dozer Line
-  Fire Edge
-  All weather Road
-  Dirt Road
-  PLSS Sections
-  PLSS Townships
-  United States Forest Service
-  Fish Presence Streams

1	2	3	4	5	6	7
8	9	10	11	12	13	14
15	16	17	18	19	20	21
22	23	24	25	26	27	28
29	30	31	32	33	34	35
36	37	38	39	40	41	42
43	44	45	46	47	48	49
50	51	52	53	54	55	56

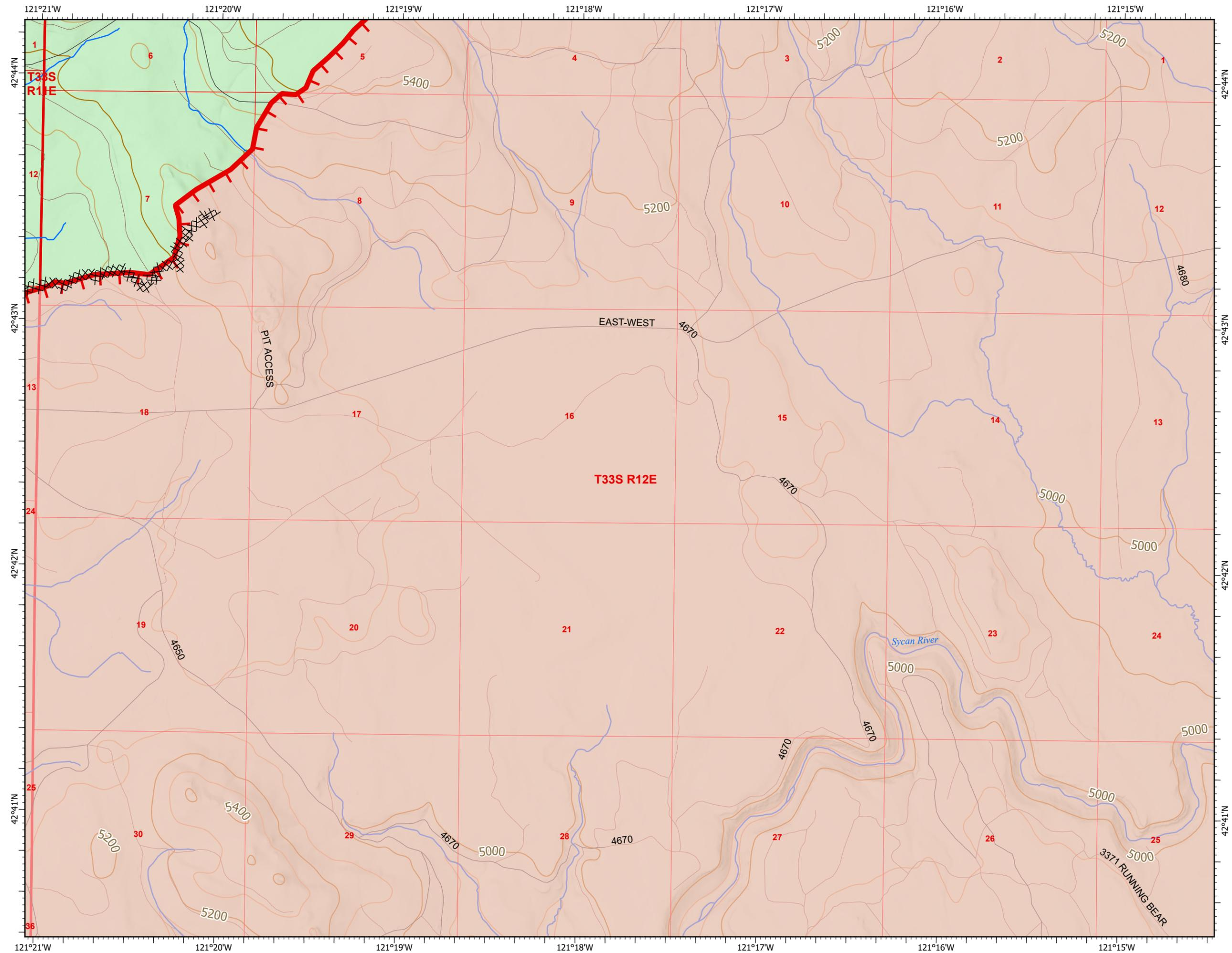
● Sprague River

Bly

0 0.25 0.5 Miles



07/13/2021 1400
 Acres from IR and GPS
 North American 1983 Datum, LatLong Grid




IAP
Bootleg
OR-FWF-210321
07/13/2021 Night Shift
201,923 acres at 07/13/2021 @ 2240

Page 18 of 56

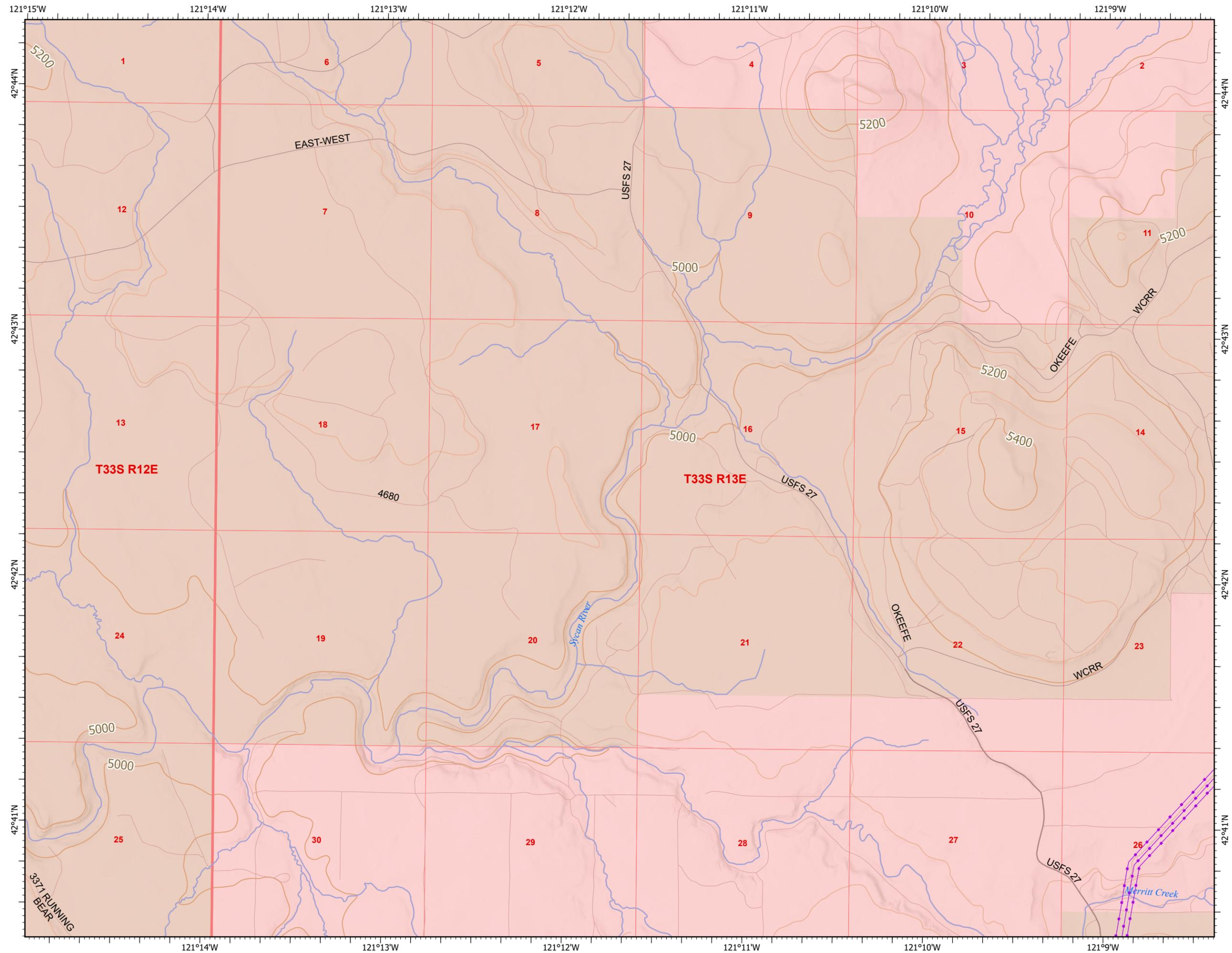
-  Wildfire Daily Fire Perimeter
-  Paved; Highway exit
-  All weather Road
-  Dirt Road
-  In UGB; Paved - Secondary Display
-  PLSS Sections
-  PLSS Townships
-  United States Forest Service
-  Fish Presence Streams
-  Electric Transmission Lines

1	2	3	4	5	6	7
8	9	10	11	12	13	14
15	16	17	18	19	20	21
22	23	24	25	26	27	28
29	30	31	32	33	34	35
36	37	38	39	40	41	42
43	44	45	46	47	48	49
50	51	52	53	54	55	56

0 0.25 0.5 Miles



07/13/2021 1400
 Acres from IR and GPS
 North American 1983 Datum. LatLong Grid



IAP
Bootleg
OR-FWF-210321
07/13/2021 Night Shift
 201,923 acres at 07/13/2021 @ 2240

-  Wildfire Daily Fire Perimeter
-  Fire Edge
-  All weather Road
-  Dirt Road
-  Hiking trail
-  PLSS Sections
-  PLSS Townships
-  United States Forest Service
-  Fish Presence Streams
-  Electric Transmission Lines

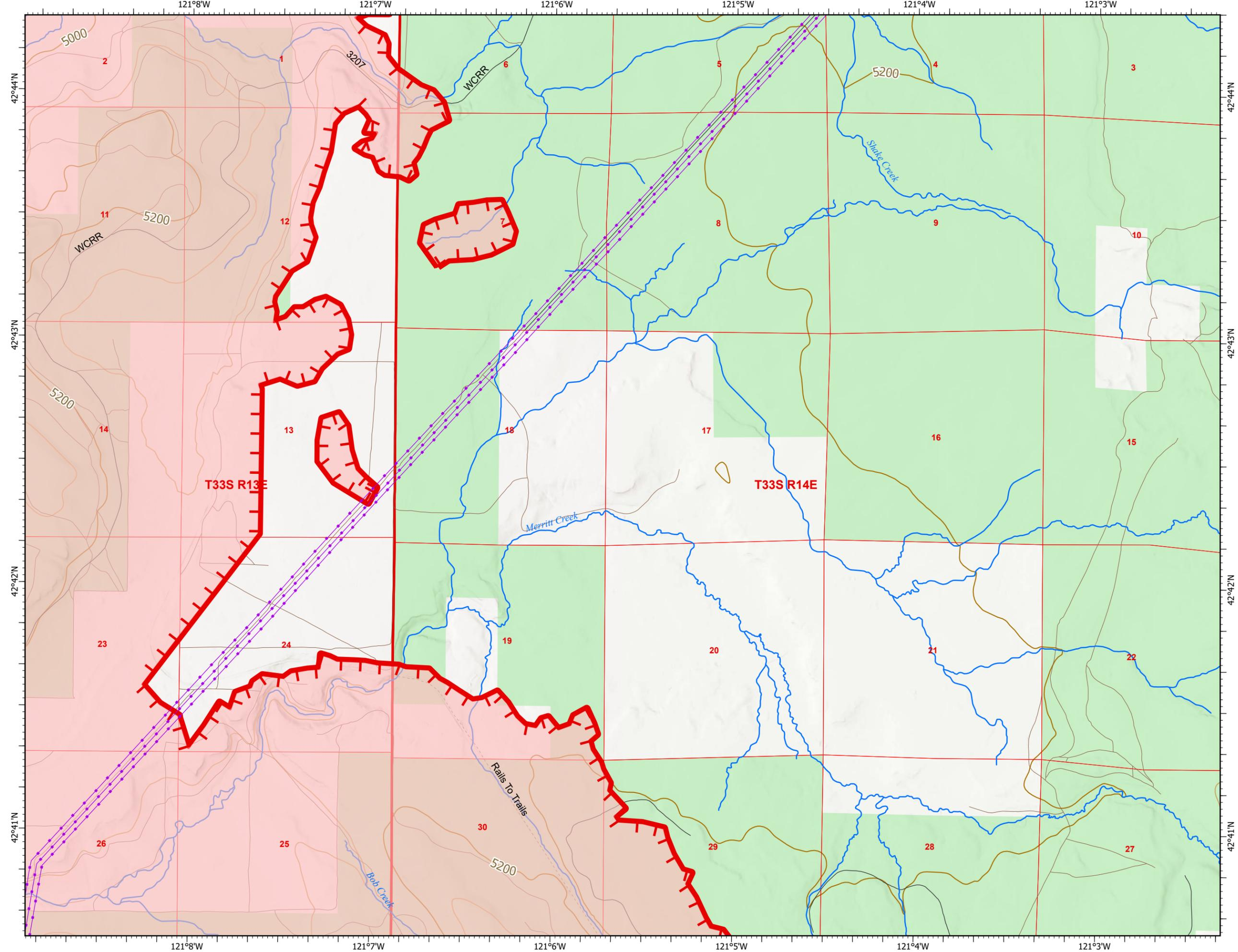
1	2	3	4	5	6	7
8	9	10	11	12	13	14
15	16	17	18	19	20	21
22	23	24	25	26	27	28
29	30	31	32	33	34	35
36	37	38	39	40	41	42
43	44	45	46	47	48	49
50	51	52	53	54	55	56

● Sprague River
 Bly

0 0.25 0.5 Miles



07/13/2021 1400
 Acres from IR and GPS
 North American 1983 Datum. LatLong Grid



IAP
Bootleg
OR-FWF-210321
07/13/2021 Night Shift
 201,923 acres at 07/13/2021 @ 2240

Page 20 of 56

-  Paved; Highway exit
-  All weather Road
-  Dirt Road
-  PLSS Sections
-  PLSS Townships
-  United States Forest Service
-  Fish Presence Streams

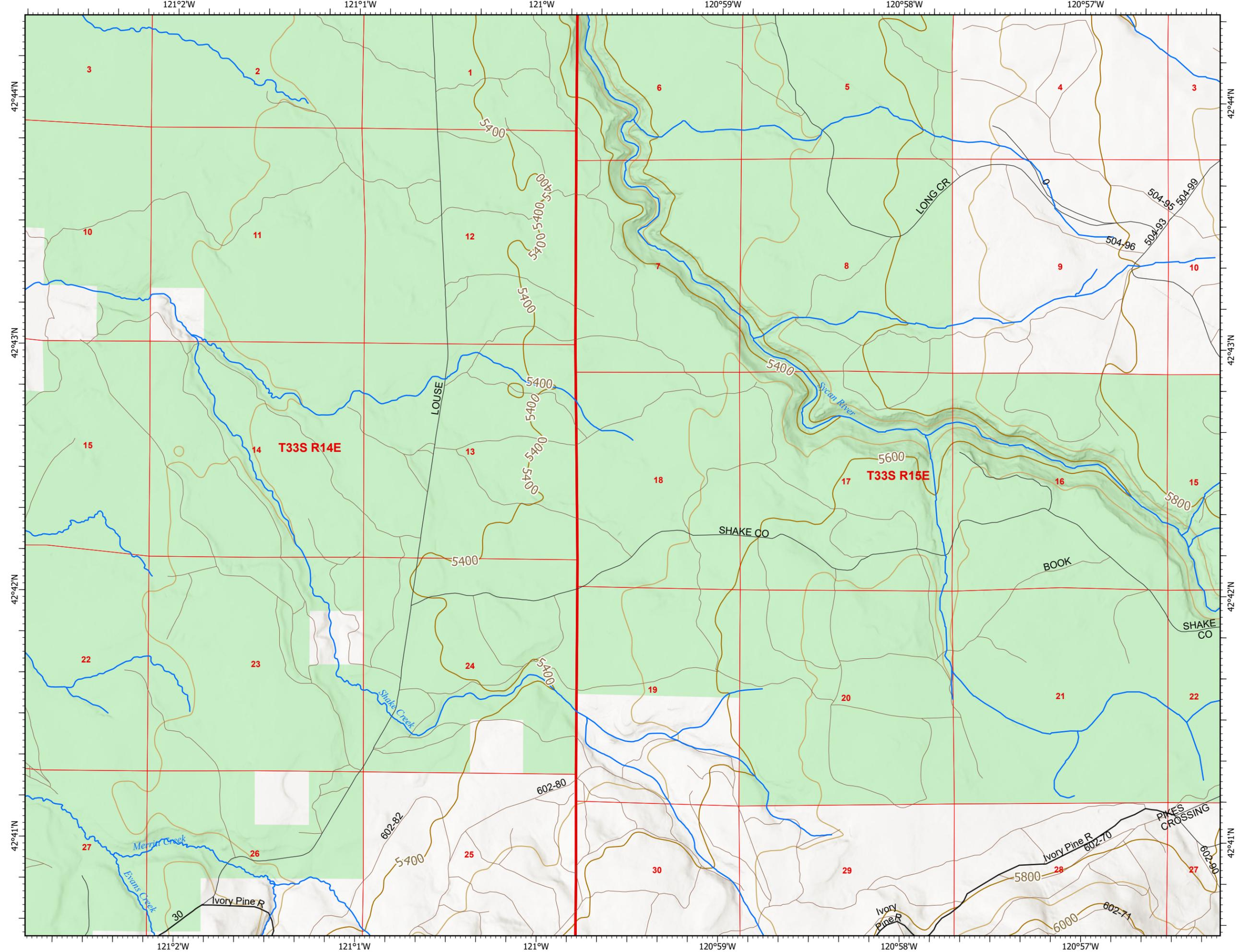
1	2	3	4	5	6	7
8	9	10	11	12	13	14
15	16	17	18	19	20	21
22	23	24	25	26	27	28
29	30	31	32	33	34	35
36	37	38	39	40	41	42
43	44	45	46	47	48	49
50	51	52	53	54	55	56

● Sprague River
 Bly

0 0.25 0.5 Miles



07/13/2021 1400
 Acres from IR and GPS
 North American 1983 Datum. LatLong Grid



IAP
Bootleg
OR-FWF-210321
07/13/2021 Night Shift
 201,923 acres at 07/13/2021 @ 2240

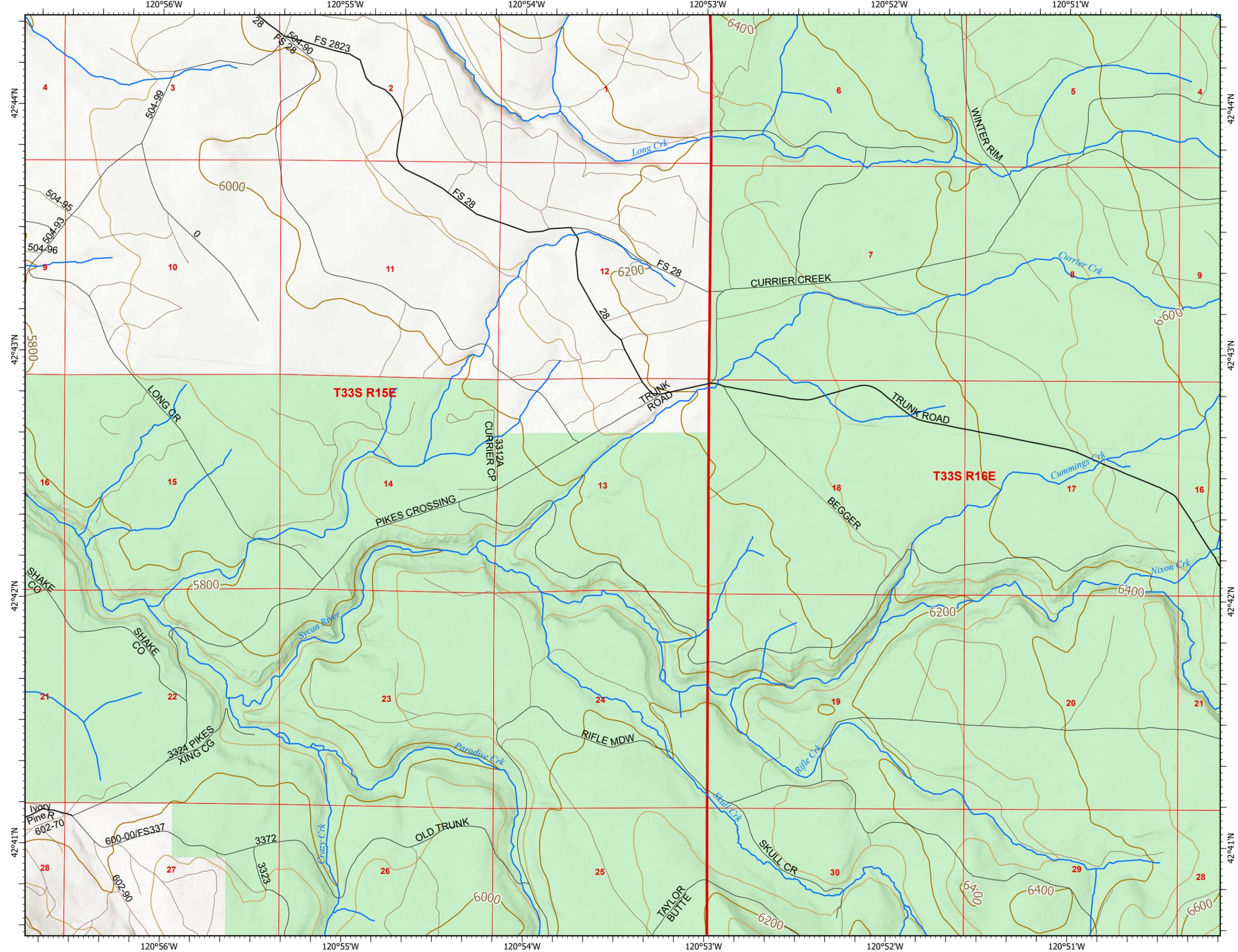
-  Paved; Highway exit
-  All weather Road
-  Dirt Road
-  PLSS Sections
-  PLSS Townships
-  United States Forest Service
-  Fish Presence Streams

1	2	3	4	5	6	7
8	9	10	11	12	13	14
15	16	17	18	19	20	21
22	23	24	25	26	27	28
29	30	31	32	33	34	35
36	37	38	39	40	41	42
43	44	45	46	47	48	49
50	51	52	53	54	55	56

0 0.25 0.5 Miles



07/13/2021 1400
 Acres from IR and GPS
 North American 1983 Datum, LatLong Grid

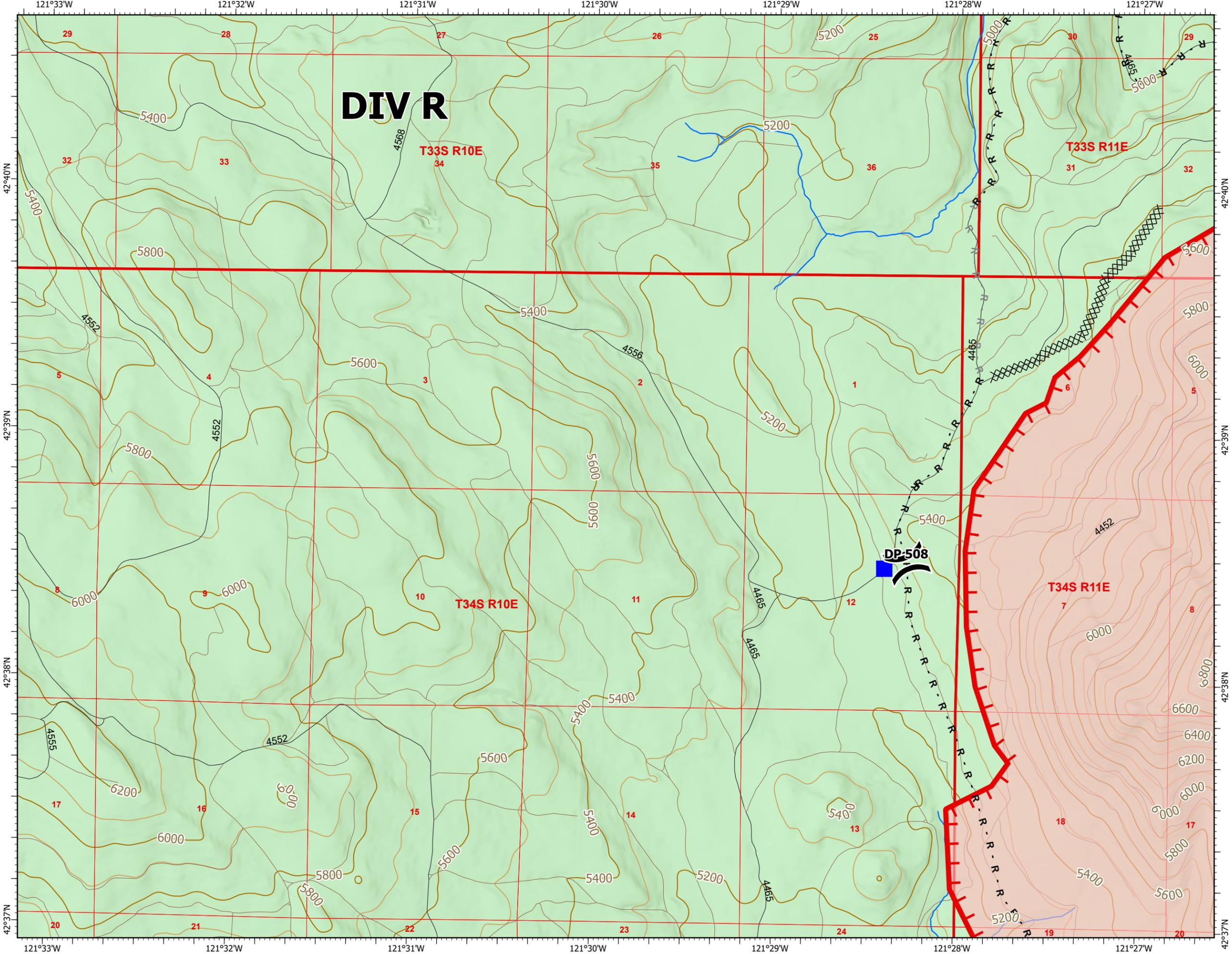


-  Division Break
-  Drop Point
-  Wildfire Daily Fire Perimeter
-  Label Point
-  Completed Dozer Line
-  Completed Road as Line
-  Planned Road as Line
-  Fire Edge
-  All weather Road
-  Dirt Road
-  PLSS Sections
-  PLSS Townships
-  United States Forest Service
-  Fish Presence Streams

1	2	3	4	5	6	7
8	9	10	11	12	13	14
15	16	17	18	19	20	21
22	23	24	25	26	27	28
29	30	31	32	33	34	35
36	37	38	39	40	41	42
43	44	45	46	47	48	49
50	51	52	53	54	55	56

● Sprague River
 Bly

0 0.25 0.5 Miles



IAP
Bootleg
OR-FWF-210321
07/13/2021 Night Shift
 201,923 acres at 07/13/2021 @ 2240

-  Wildfire Daily Fire Perimeter
-  Completed Dozer Line
-  Completed Road as Line
-  Planned Road as Line
-  Fire Edge
-  All weather Road
-  Dirt Road
-  PLSS Sections
-  PLSS Townships
-  United States Forest Service
-  Fish Presence Streams

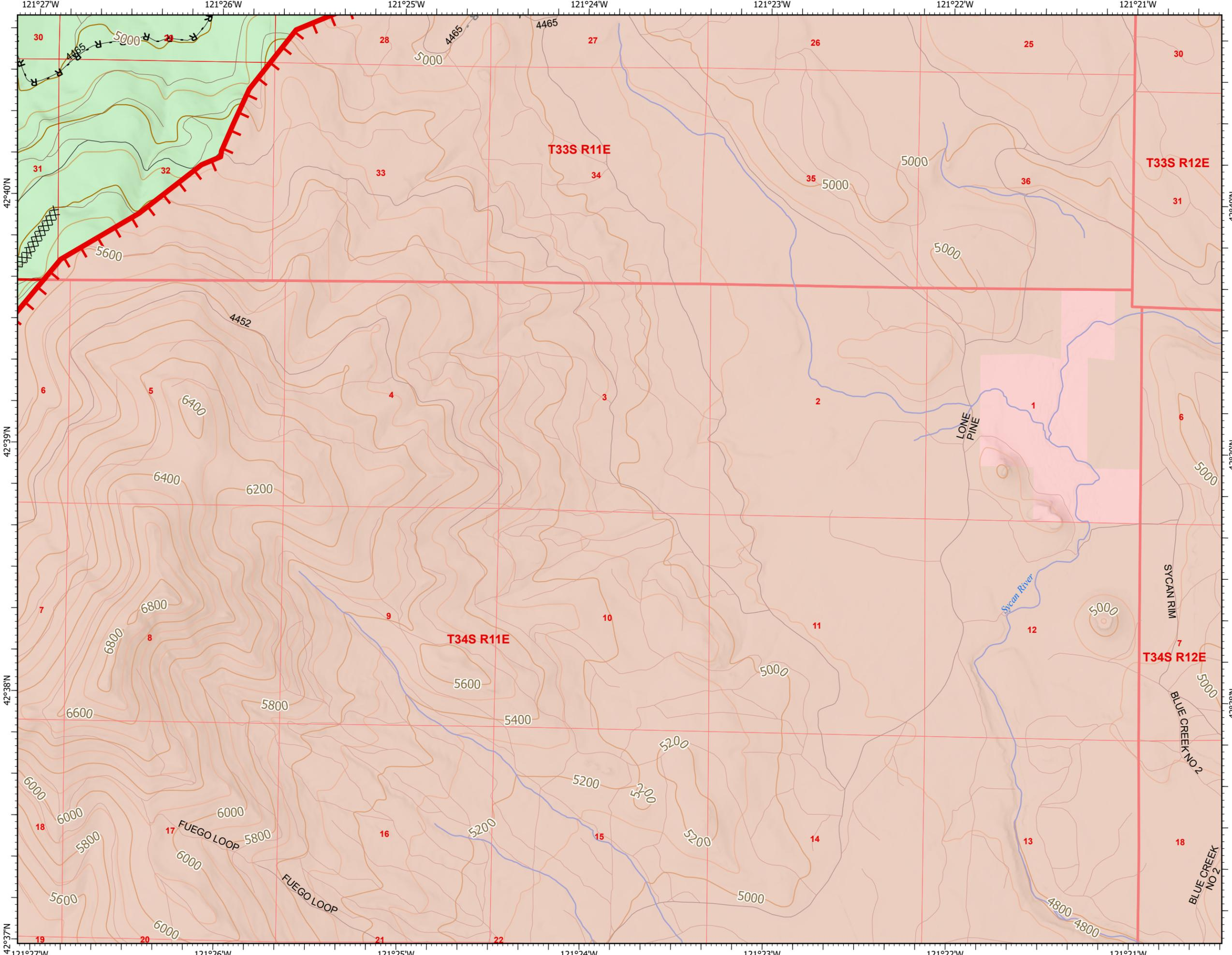
1	2	3	4	5	6	7
8	9	10	11	12	13	14
15	16	17	18	19	20	21
22	23	24	25	26	27	28
29	30	31	32	33	34	35
36	37	38	39	40	41	42
43	44	45	46	47	48	49
50	51	52	53	54	55	56

● Sprague River
 Bly

0 0.25 0.5 Miles



07/13/2021 1400
 Acres from IR and GPS
 North American 1983 Datum, LatLong Grid



IAP
Bootleg
OR-FWF-210321
07/13/2021 Night Shift
 201,923 acres at 07/13/2021 @ 2240

Page 24 of 56

-  Wildfire Daily Fire Perimeter
-  All weather Road
-  Dirt Road
-  PLSS Sections
-  PLSS Townships
-  United States Forest Service
-  Fish Presence Streams

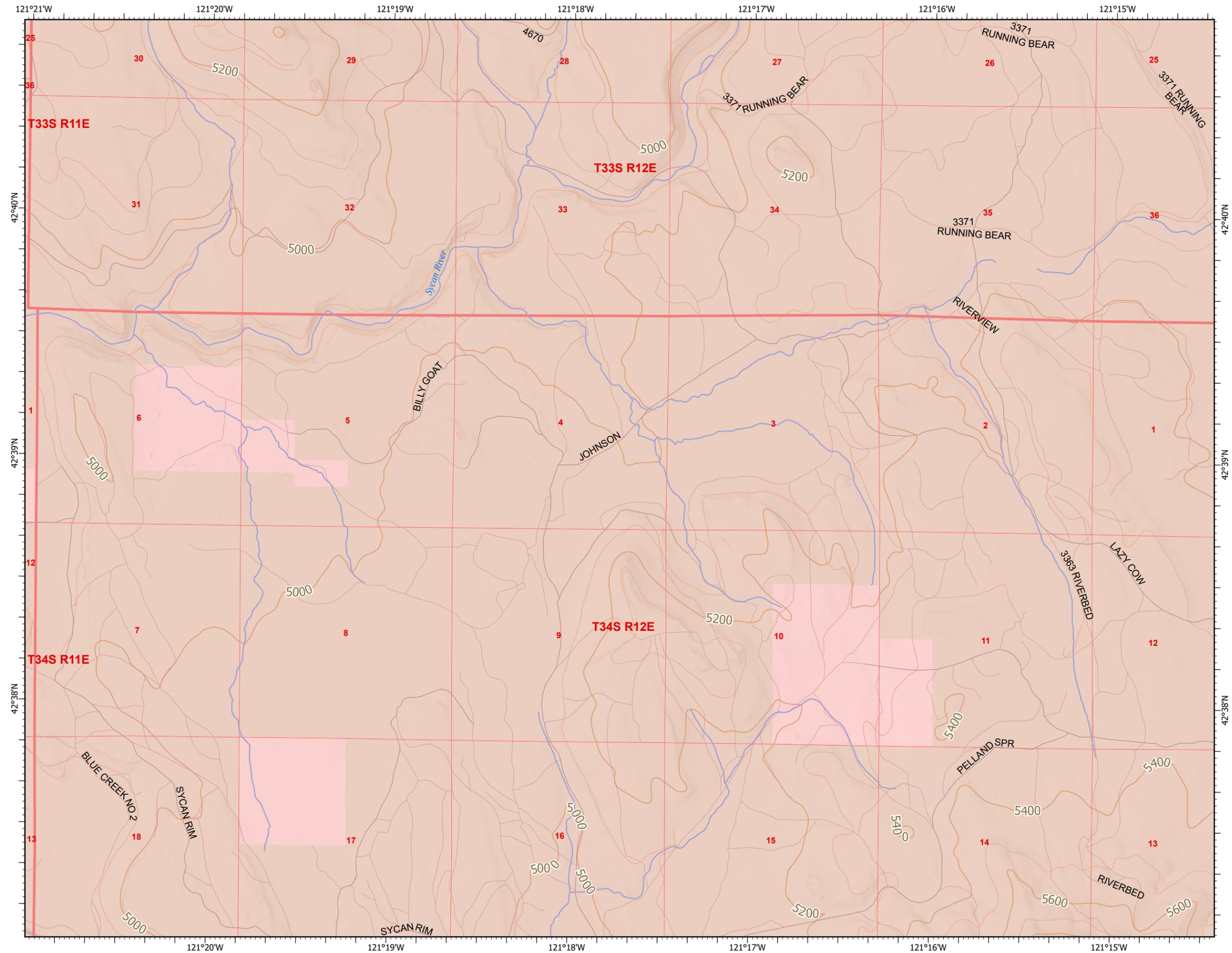
1	2	3	4	5	6	7
8	9	10	11	12	13	14
15	16	17	18	19	20	21
22	23	24	25	26	27	28
29	30	31	32	33	34	35
36	37	38	39	40	41	42
43	44	45	46	47	48	49
50	51	52	53	54	55	56

● Sprague River
 Bly

0 0.25 0.5 Miles



07/13/2021 1400
 Acres from IR and GPS
 North American 1983 Datum, LatLong Grid



IAP

Bootleg

OR-FWF-210321

07/13/2021 Night Shift

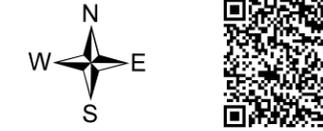
201,923 acres at 07/13/2021 @ 2240

Page 25 of 56

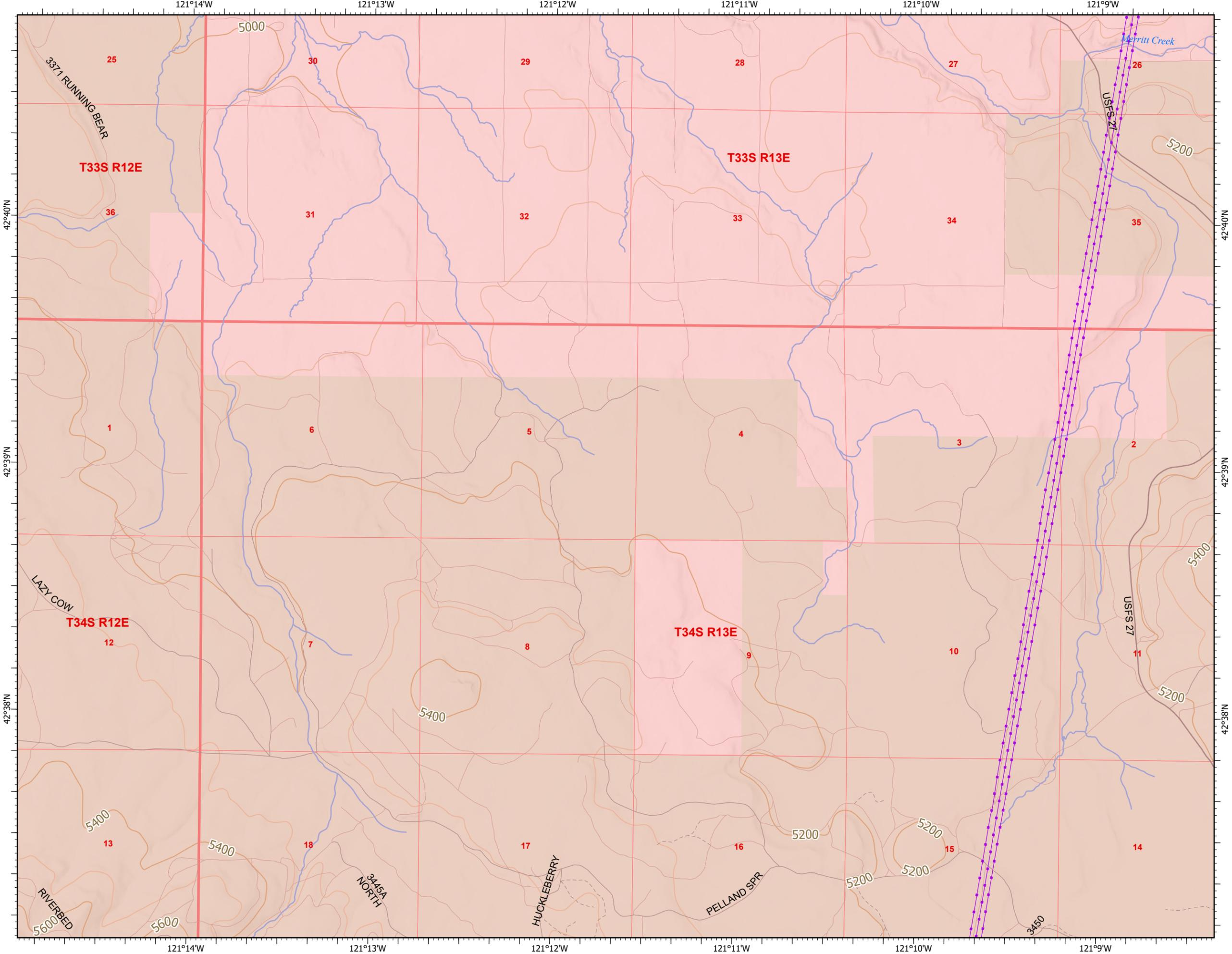
-  Wildfire Daily Fire Perimeter
-  Paved; Highway exit
-  All weather Road
-  Dirt Road
-  4wd trail
-  PLSS Sections
-  PLSS Townships
-  United States Forest Service
-  Fish Presence Streams
-  Electric Transmission Lines

1	2	3	4	5	6	7
8	9	10	11	12	13	14
15	16	17	18	19	20	21
22	23	24	25	26	27	28
29	30	31	32	33	34	35
36	37	38	39	40	41	42
43	44	45	46	47	48	49
50	51	52	53	54	55	56

0 0.25 0.5 Miles



07/13/2021 1400
Acres from IR and GPS
North American 1983 Datum. LatLong Grid



IAP
Bootleg
OR-FWF-210321
07/13/2021 Night Shift
 201,923 acres at 07/13/2021 @ 2240

-  Zone Break
-  Wildfire Daily Fire Perimeter
-  Fire Edge
-  Paved; Highway exit
-  All weather Road
-  Dirt Road
-  Hiking trail
-  4wd trail
-  PLSS Sections
-  PLSS Townships
-  Oregon Department of Forestry (ODF)
-  United States Forest Service
-  Fish Presence Streams
-  Electric Transmission Lines

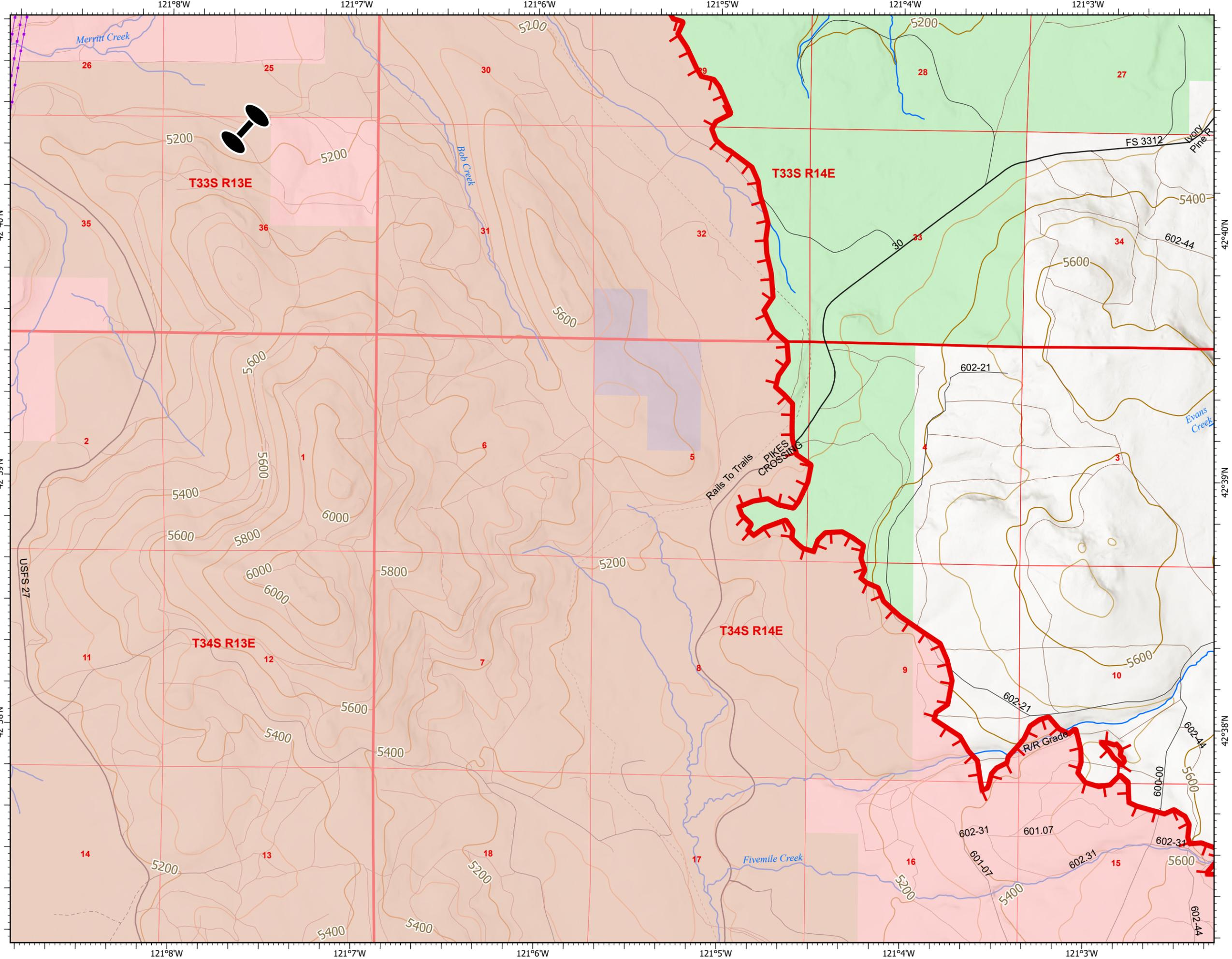
1	2	3	4	5	6	7
8	9	10	11	12	13	14
15	16	17	18	19	20	21
22	23	24	25	26	27	28
29	30	31	32	33	34	35
36	37	38	39	40	41	42
43	44	45	46	47	48	49
50	51	52	53	54	55	56

● Sprague River
 Bly

0 0.25 0.5 Miles



07/13/2021 1400
 Acres from IR and GPS
 North American 1983 Datum. LatLong Grid



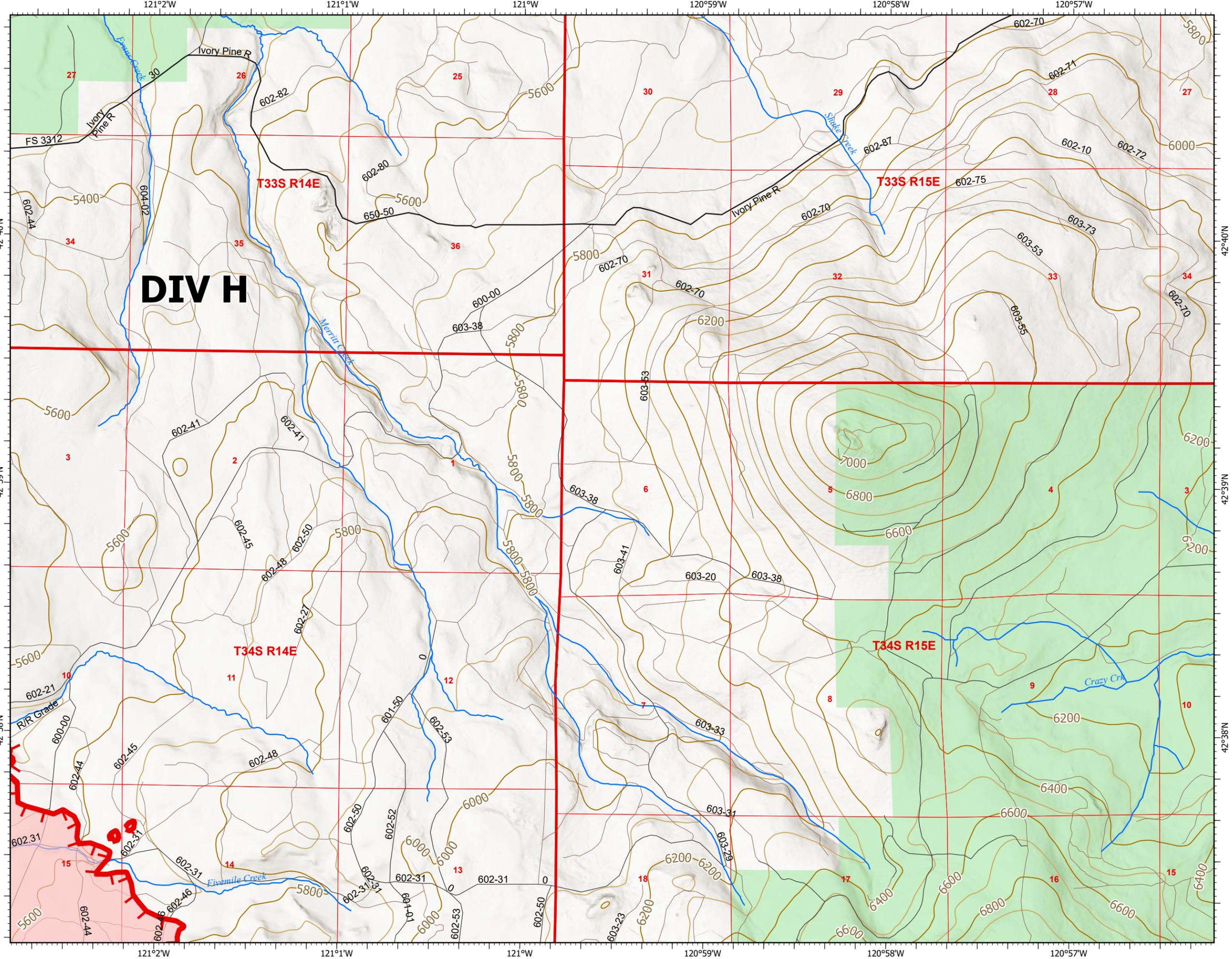
IAP
Bootleg
OR-FWF-210321
07/13/2021 Night Shift
 201,923 acres at 07/13/2021 @ 2240

-  Wildfire Daily Fire Perimeter
-  Label Point
-  Fire Edge
-  Paved; Highway exit
-  All weather Road
-  Dirt Road
-  PLSS Sections
-  PLSS Townships
-  United States Forest Service
-  Fish Presence Streams

1	2	3	4	5	6	7
8	9	10	11	12	13	14
15	16	17	18	19	20	21
22	23	24	25	26	27	28
29	30	31	32	33	34	35
36	37	38	39	40	41	42
43	44	45	46	47	48	49
50	51	52	53	54	55	56

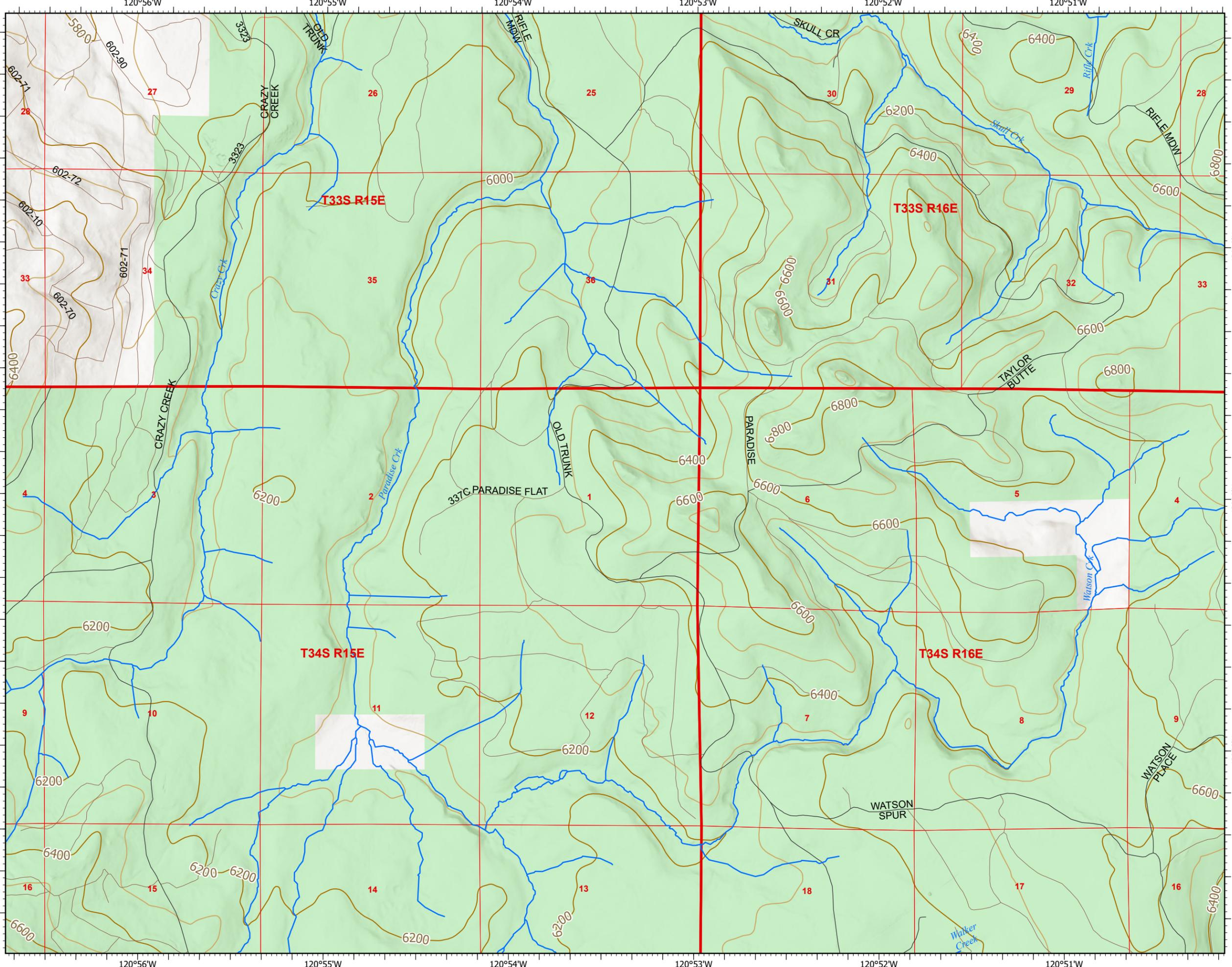
● Sprague River
 Bly

0 0.25 0.5 Miles



IAP
 Bootleg
 OR-FWF-210321
 07/13/2021 Night Shift
 201,923 acres at 07/13/2021 @ 2240

-  All weather Road
-  Dirt Road
-  PLSS Sections
-  PLSS Townships
-  United States Forest Service
-  Fish Presence Streams



1	2	3	4	5	6	7
8	9	10	11	12	13	14
15	16	17	18	19	20	21
22	23	24	25	26	27	28
29	30	31	32	33	34	35
36	37	38	39	40	41	42
43	44	45	46	47	48	49
50	51	52	53	54	55	56

0 0.25 0.5 Miles

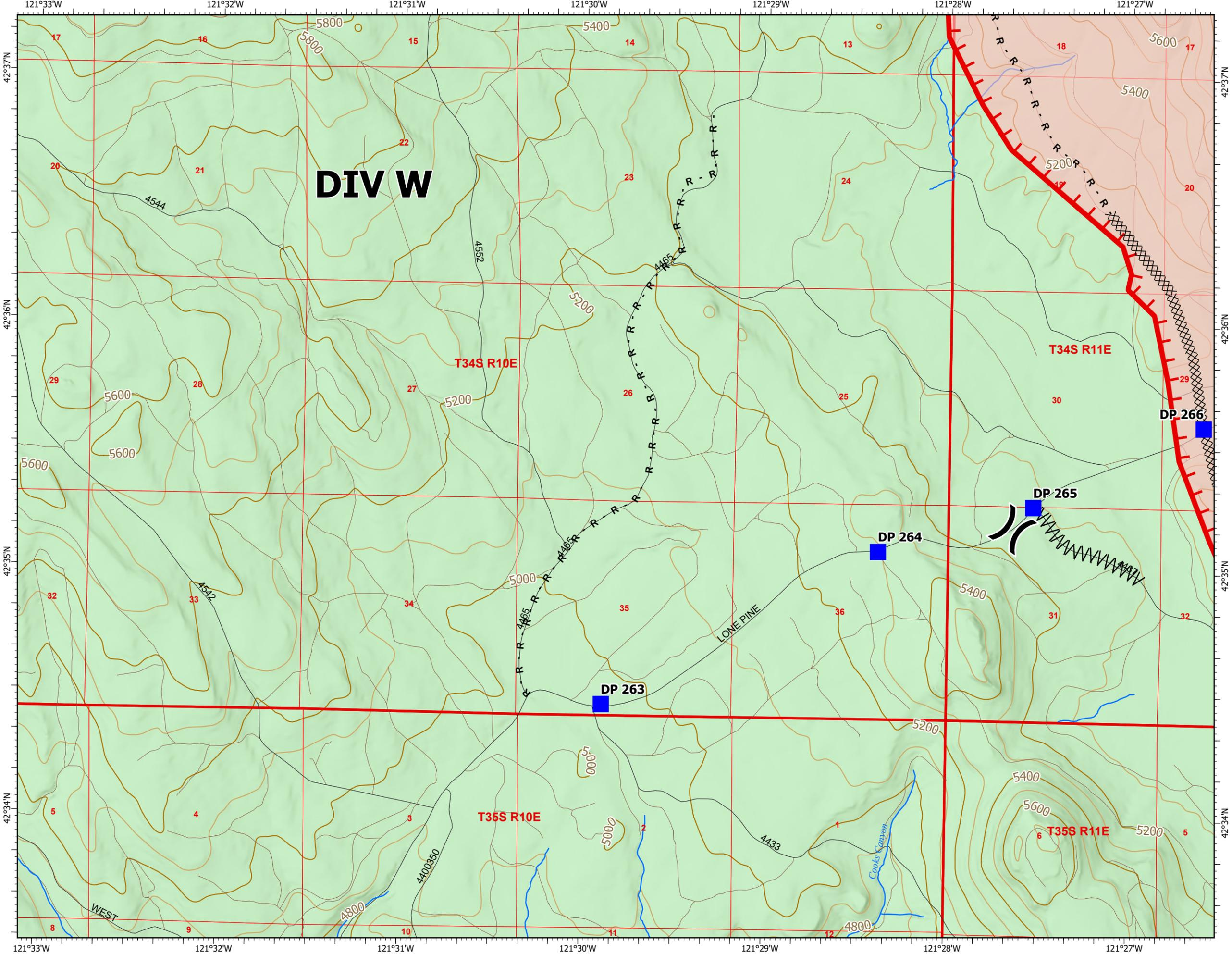


-  Division Break
-  Drop Point
-  Wildfire Daily Fire Perimeter
-  Label Point
-  Completed Dozer Line
-  Completed Fuel Break
-  Completed Road as Line
-  Fire Edge
-  All weather Road
-  Dirt Road
-  PLSS Sections
-  PLSS Townships
-  United States Forest Service
-  Fish Presence Streams

1	2	3	4	5	6	7
8	9	10	11	12	13	14
15	16	17	18	19	20	21
22	23	24	25	26	27	28
29	30	31	32	33	34	35
36	37	38	39	40	41	42
43	44	45	46	47	48	49
50	51	52	53	54	55	56

● Sprague River
 Bly

0 0.25 0.5 Miles



IAP
Bootleg
OR-FWF-210321
07/13/2021 Night Shift
 201,923 acres at 07/13/2021 @ 2240

Page 30 of 56

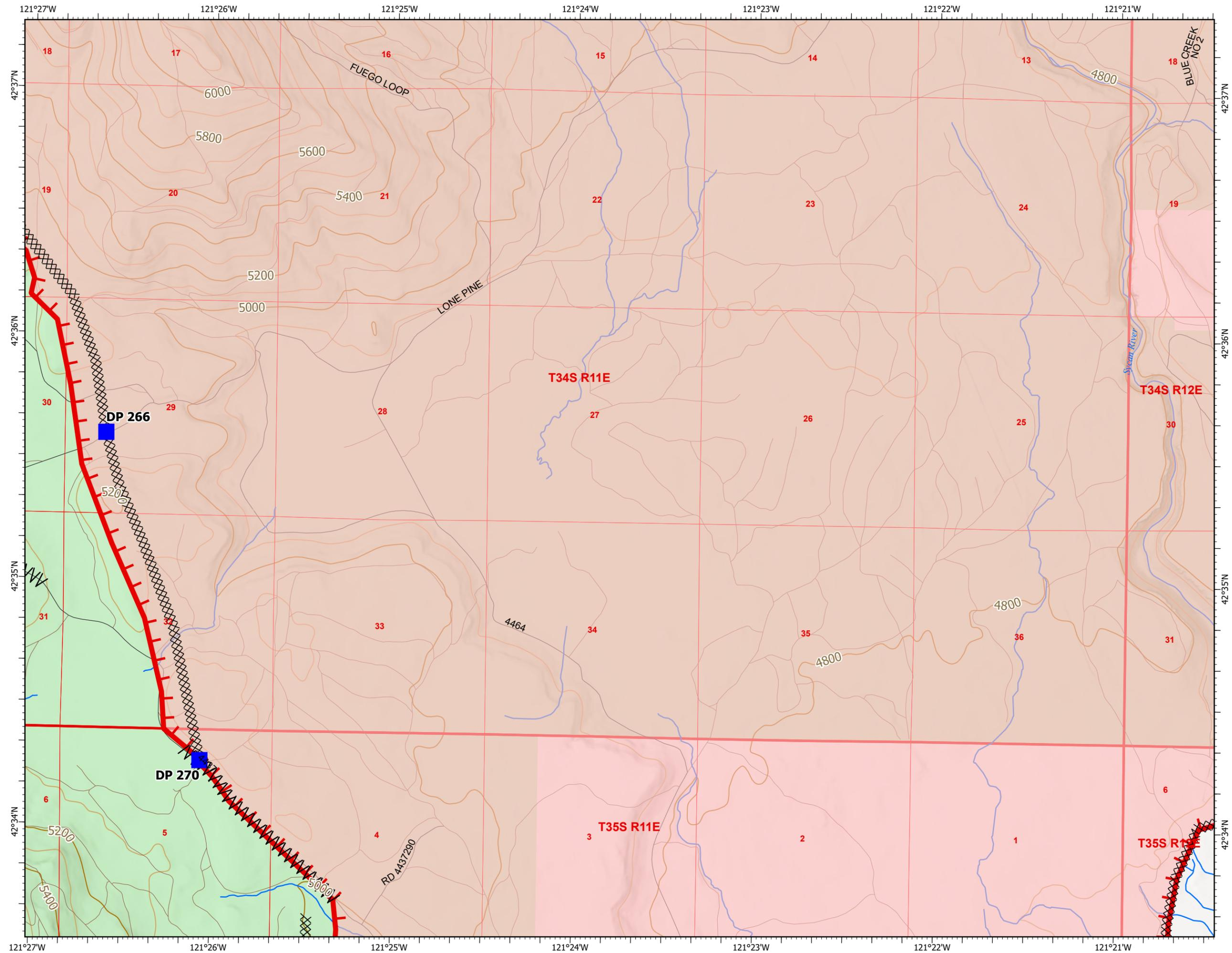
- Drop Point
- Wildfire Daily Fire Perimeter
- ⊗⊗ Completed Dozer Line
- Completed Fuel Break
- Completed Road as Line
- Fire Edge
- All weather Road
- Dirt Road
- PLSS Sections
- PLSS Townships
- United States Forest Service
- Fish Presence Streams

1	2	3	4	5	6	7
8	9	10	11	12	13	14
15	16	17	18	19	20	21
22	23	24	25	26	27	28
29	30	31	32	33	34	35
36	37	38	39	40	41	42
43	44	45	46	47	48	49
50	51	52	53	54	55	56

0 0.25 0.5 Miles



07/13/2021 1401
 Acres from IR and GPS
 North American 1983 Datum. LatLong Grid



IAP
Bootleg
OR-FWF-210321
07/13/2021 Night Shift
 201,923 acres at 07/13/2021 @ 2240

Page 31 of 56

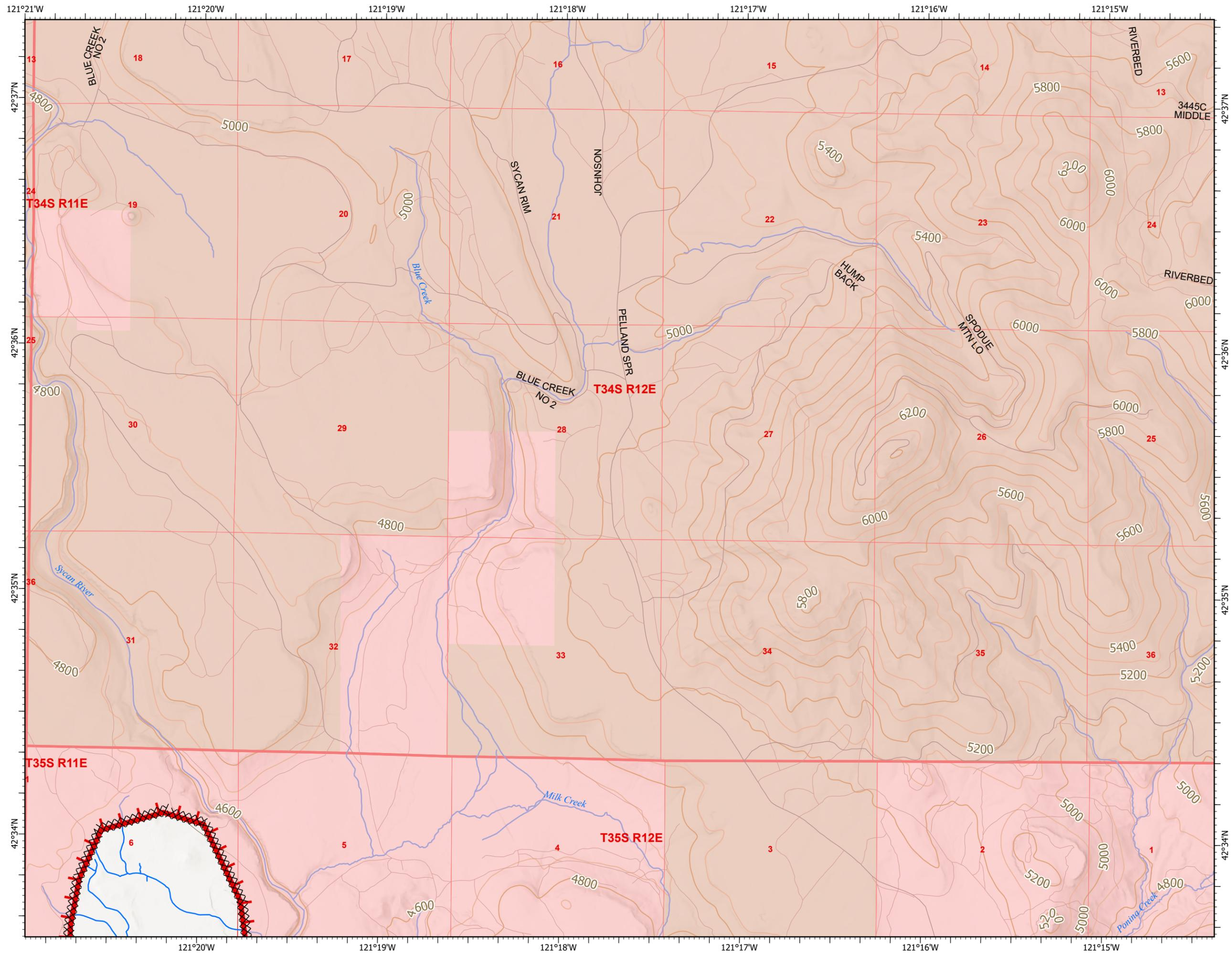
-  Wildfire Daily Fire Perimeter
-  Completed Dozer Line
-  Fire Edge
-  All weather Road
-  Dirt Road
-  PLSS Sections
-  PLSS Townships
-  United States Forest Service
-  Fish Presence Streams

1	2	3	4	5	6	7
8	9	10	11	12	13	14
15	16	17	18	19	20	21
22	23	24	25	26	27	28
29	30	31	32	33	34	35
36	37	38	39	40	41	42
43	44	45	46	47	48	49
50	51	52	53	54	55	56

0 0.25 0.5 Miles



07/13/2021 1401
 Acres from IR and GPS
 North American 1983 Datum, LatLong Grid



IAP
Bootleg
OR-FWF-210321
07/13/2021 Night Shift
 201,923 acres at 07/13/2021 @ 2240

-  Wildfire Daily Fire Perimeter
-  All weather Road
-  Dirt Road
-  4wd trail
-  PLSS Sections
-  PLSS Townships
-  United States Forest Service
-  Fish Presence Streams
-  Electric Transmission Lines

1	2	3	4	5	6	7
8	9	10	11	12	13	14
15	16	17	18	19	20	21
22	23	24	25	26	27	28
29	30	31	32	33	34	35
36	37	38	39	40	41	42
43	44	45	46	47	48	49
50	51	52	53	54	55	56

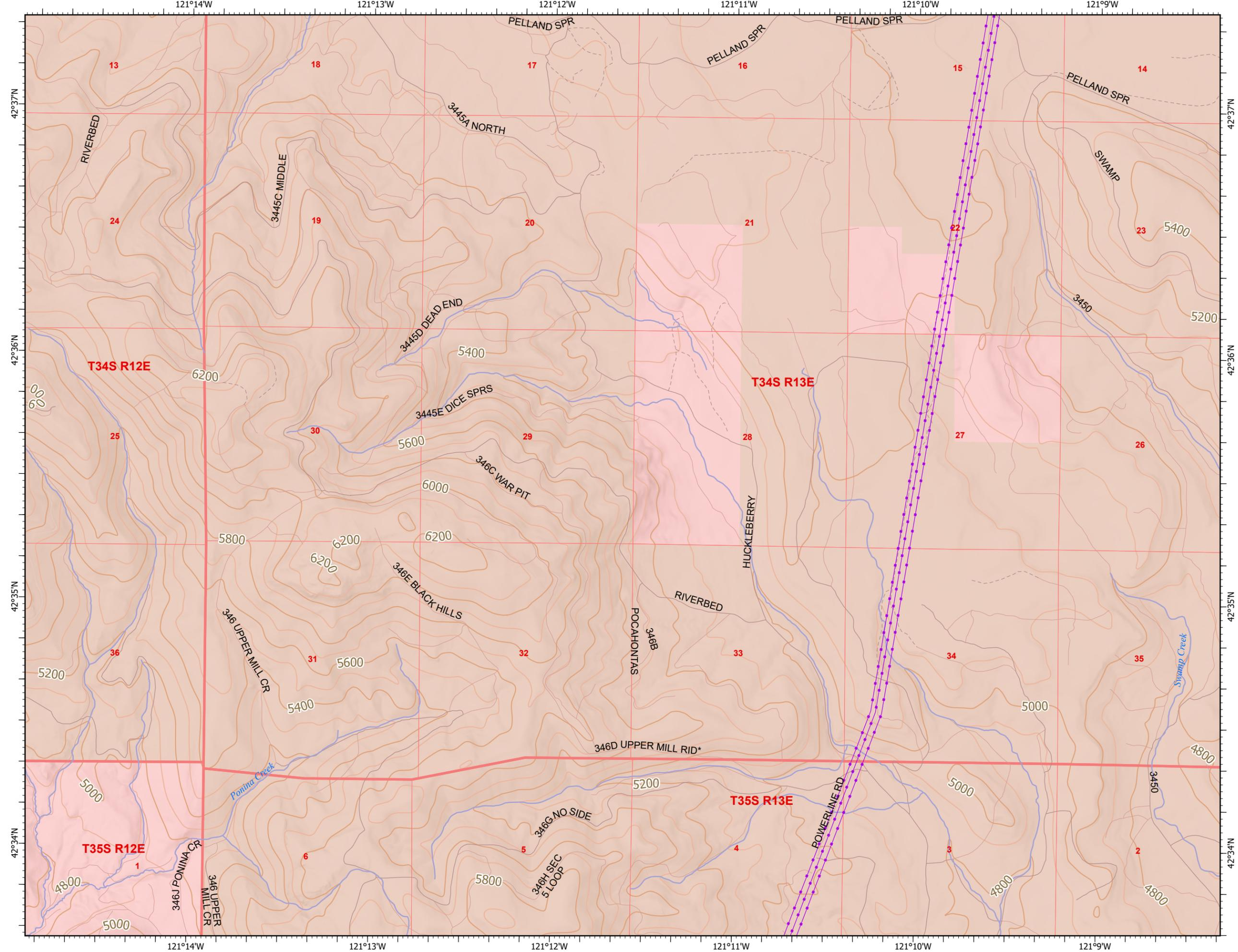
● Sprague River

Bly

0 0.25 0.5 Miles



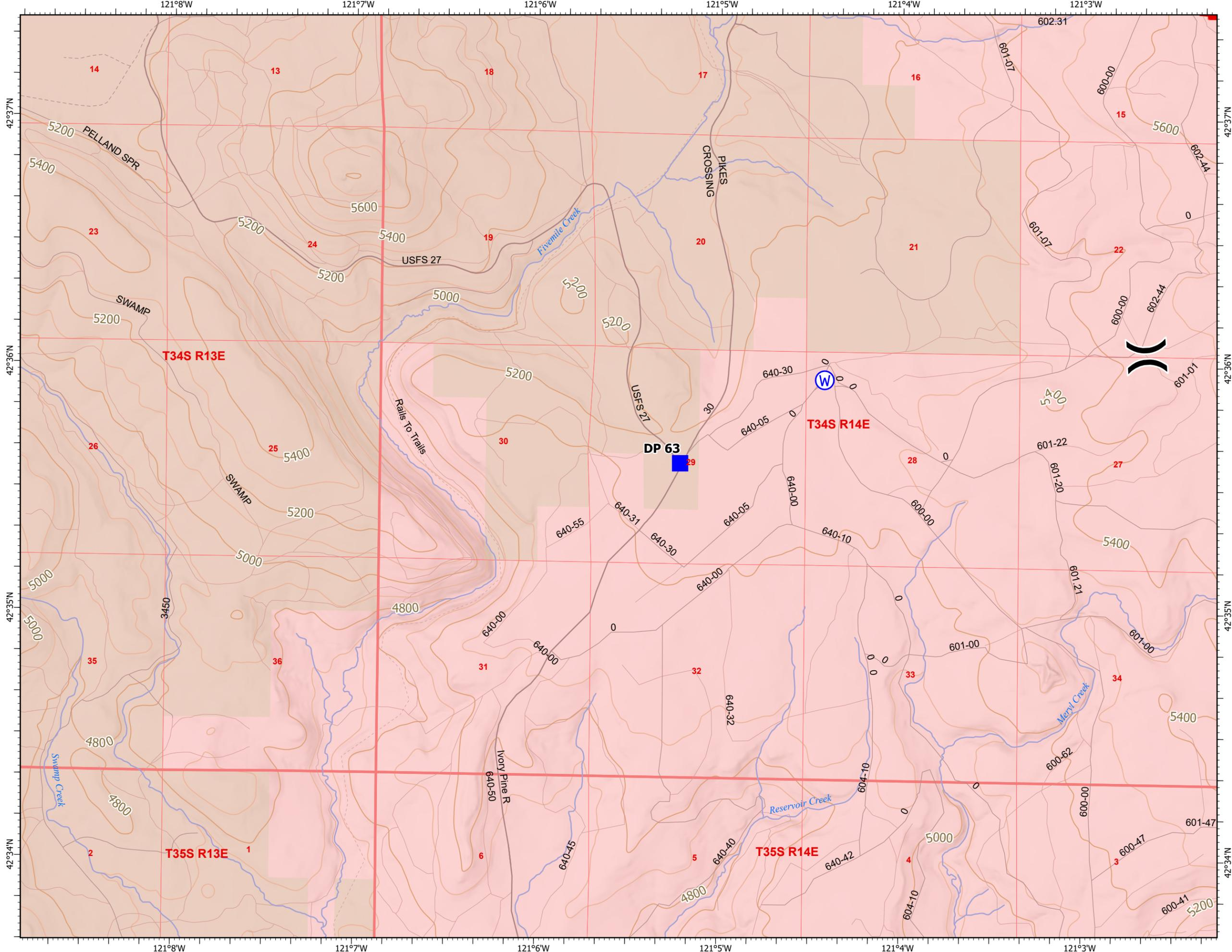
07/13/2021 1401
 Acres from IR and GPS
 North American 1983 Datum, LatLong Grid



-  Division Break
-  Drop Point
-  Water Source
-  Wildfire Daily Fire Perimeter
-  Fire Edge
-  Paved; Highway exit
-  All weather Road
-  Dirt Road
-  Hiking trail
-  4wd trail
-  PLSS Sections
-  PLSS Townships
-  United States Forest Service
-  Fish Presence Streams

1	2	3	4	5	6	7
8	9	10	11	12	13	14
15	16	17	18	19	20	21
22	23	24	25	26	27	28
29	30	31	32	33	34	35
36	37	38	39	40	41	42
43	44	45	46	47	48	49
50	51	52	53	54	55	56

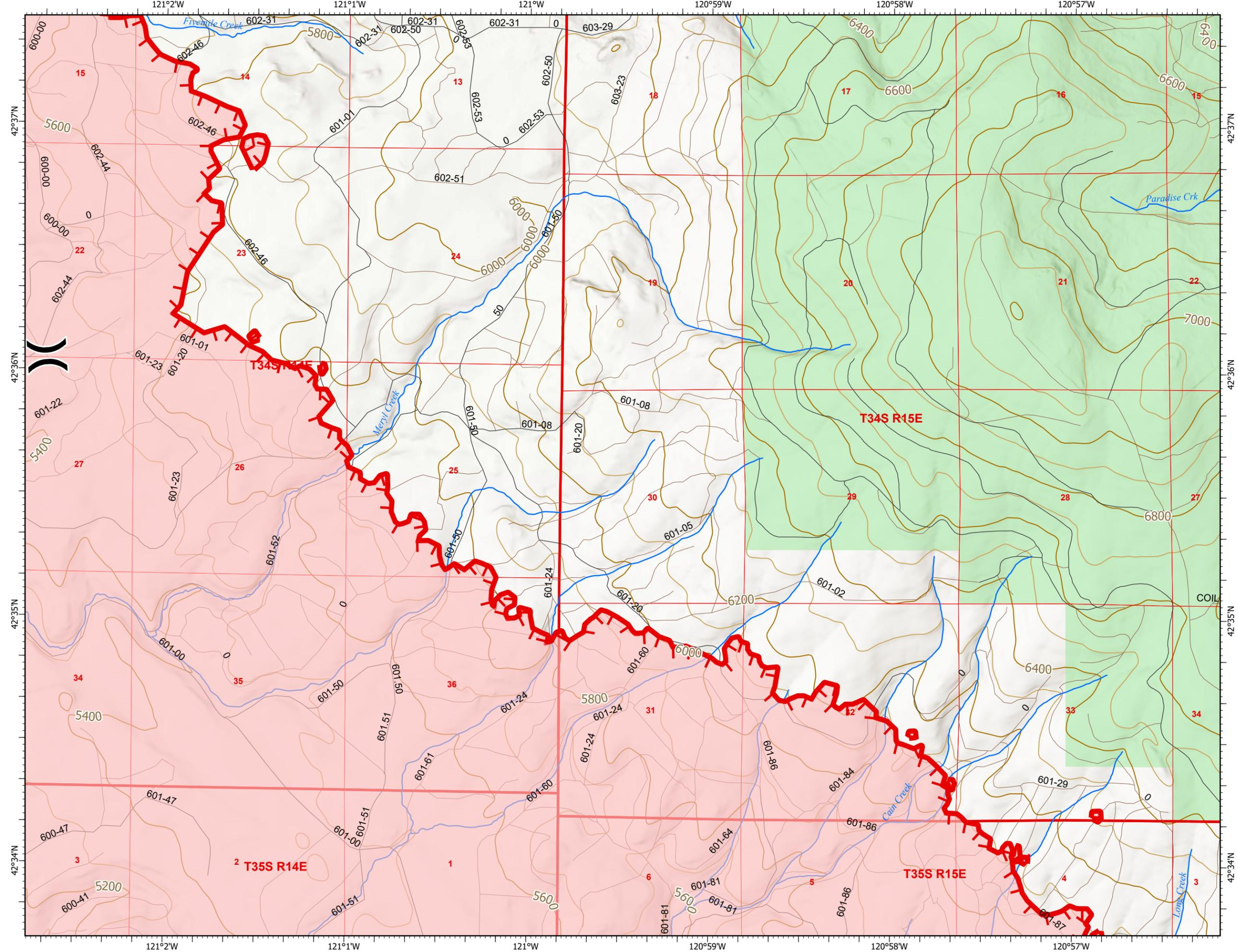
0 0.25 0.5 Miles



-  Division Break
-  Wildfire Daily Fire Perimeter
-  Fire Edge
-  All weather Road
-  Dirt Road
-  4wd trail
-  PLSS Sections
-  PLSS Townships
-  United States Forest Service
-  Fish Presence Streams

1	2	3	4	5	6	7
8	9	10	11	12	13	14
15	16	17	18	19	20	21
22	23	24	25	26	27	28
29	30	31	32	33	34	35
36	37	38	39	40	41	42
43	44	45	46	47	48	49
50	51	52	53	54	55	56

0 0.25 0.5 Miles




IAP
 Bootleg
 OR-FWF-210321
 07/13/2021 Night Shift
 201,923 acres at 07/13/2021 @ 2240

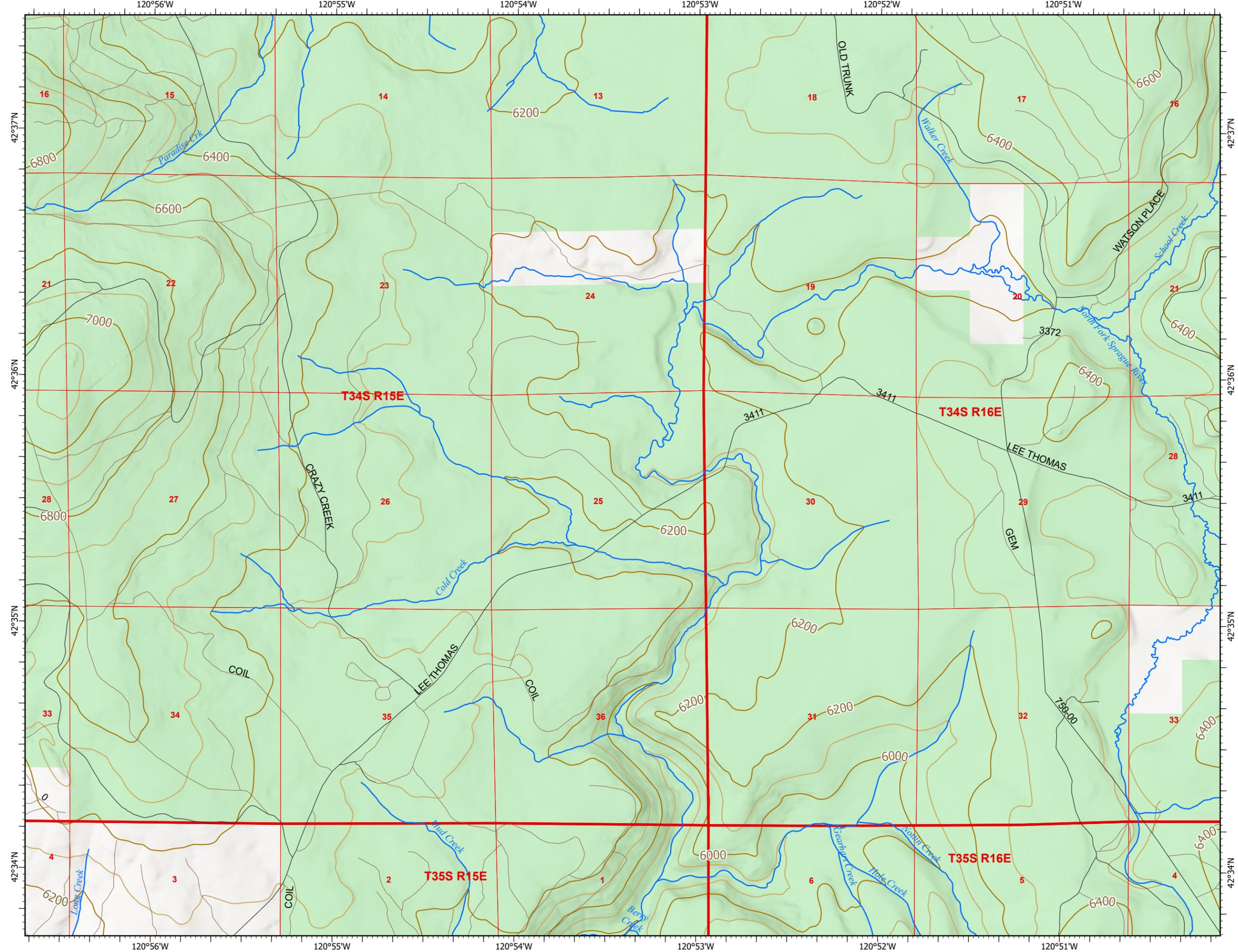
-  All weather Road
-  Dirt Road
-  PLSS Sections
-  PLSS Townships
-  United States Forest Service
-  Fish Presence Streams

1	2	3	4	5	6	7
8	9	10	11	12	13	14
15	16	17	18	19	20	21
22	23	24	25	26	27	28
29	30	31	32	33	34	35
36	37	38	39	40	41	42
43	44	45	46	47	48	49
50	51	52	53	54	55	56

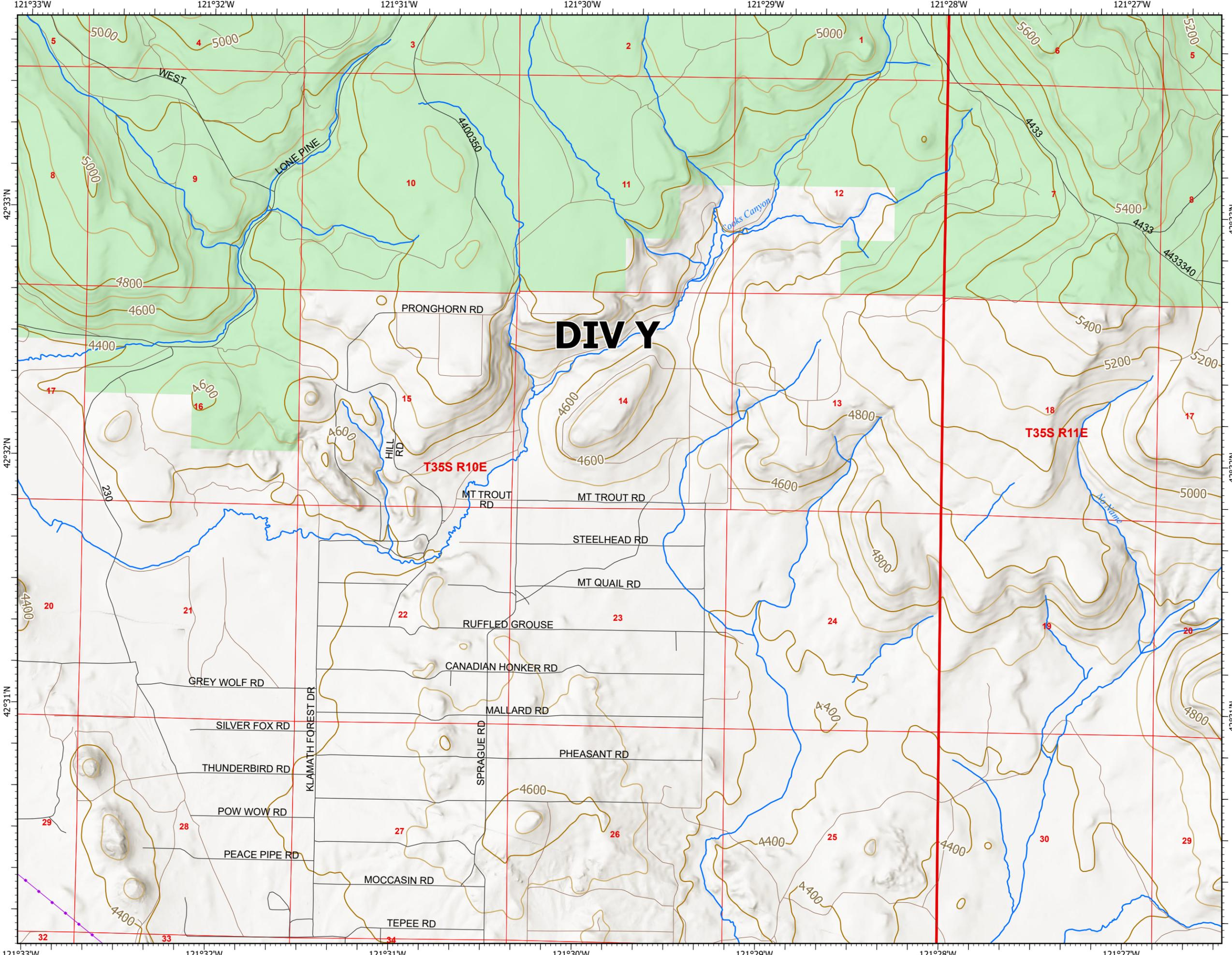
● Sprague River
 Bly





07/13/2021 1401
 Acres from IR and GPS
 North American 1983 Datum, LatLong Grid



- Label Point
- All weather Road
- Dirt Road
- PLSS Sections
- PLSS Townships
- United States Forest Service
- Fish Presence Streams
- Electric Transmission Lines



1	2	3	4	5	6	7
8	9	10	11	12	13	14
15	16	17	18	19	20	21
22	23	24	25	26	27	28
29	30	31	32	33	34	35
36	37	38	39	40	41	42
43	44	45	46	47	48	49
50	51	52	53	54	55	56



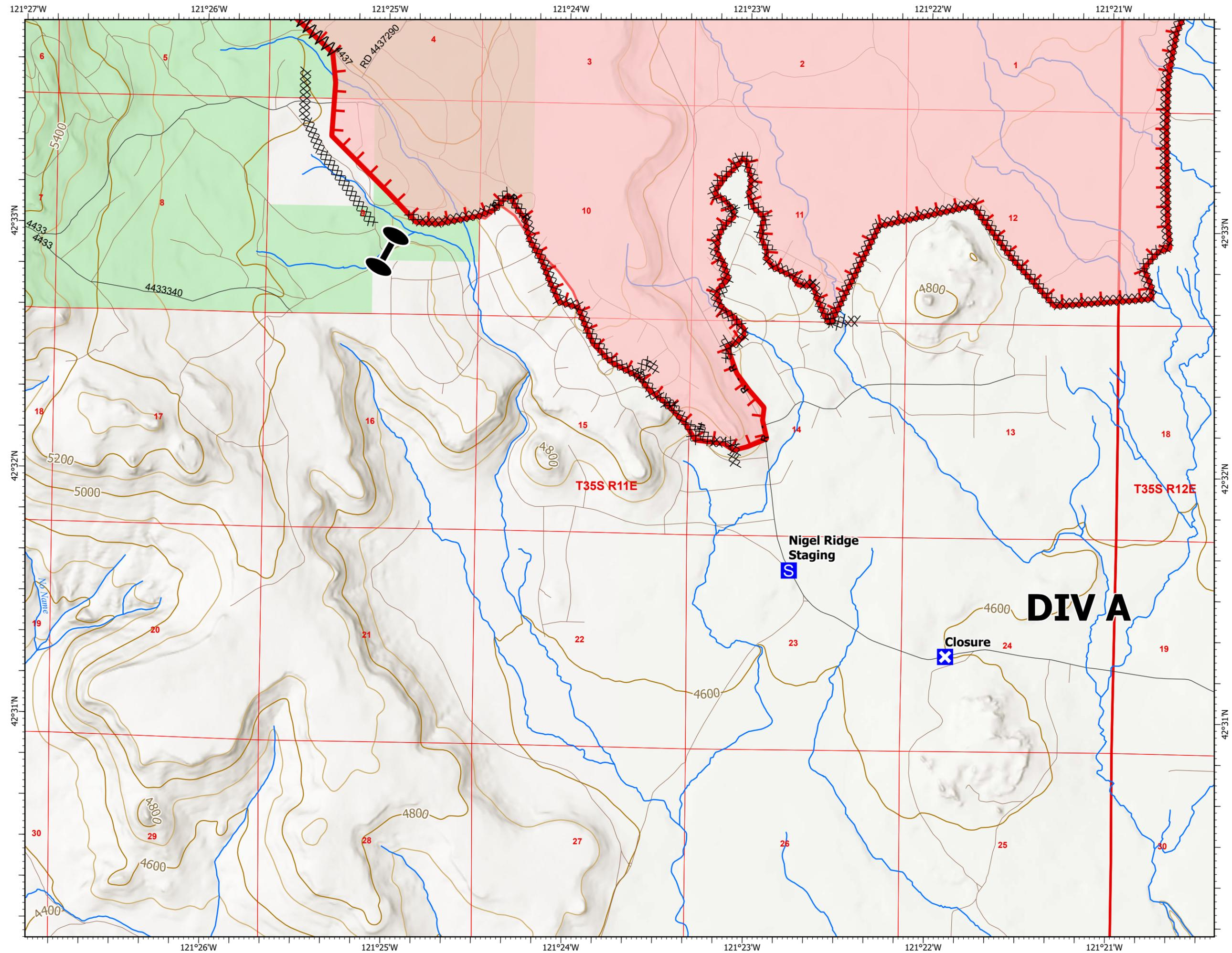
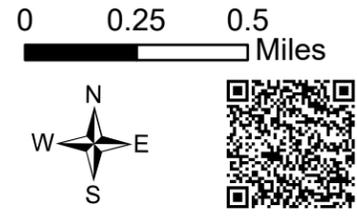
07/13/2021 1401
 Acres from IR and GPS
 North American 1983 Datum, LatLong Grid

IAP
Bootleg
OR-FWF-210321
07/13/2021 Night Shift
 201,923 acres at 07/13/2021 @ 2240

-  Zone Break
-  Closure
-  Staging Area
-  Wildfire Daily Fire Perimeter
-  Label Point
-  Completed Dozer Line
-  Completed Fuel Break
-  Completed Hand Line
-  Completed Road as Line
-  Fire Edge
-  All weather Road
-  Dirt Road
-  PLSS Sections
-  PLSS Townships
-  United States Forest Service
-  Fish Presence Streams

1	2	3	4	5	6	7
8	9	10	11	12	13	14
15	16	17	18	19	20	21
22	23	24	25	26	27	28
29	30	31	32	33	34	35
36	37	38	39	40	41	42
43	44	45	46	47	48	49
50	51	52	53	54	55	56

● Sprague River
 Bly



IAP

Bootleg

OR-FWF-210321

07/13/2021 Night Shift

201,923 acres at 07/13/2021 @ 2240

Page 38 of 56

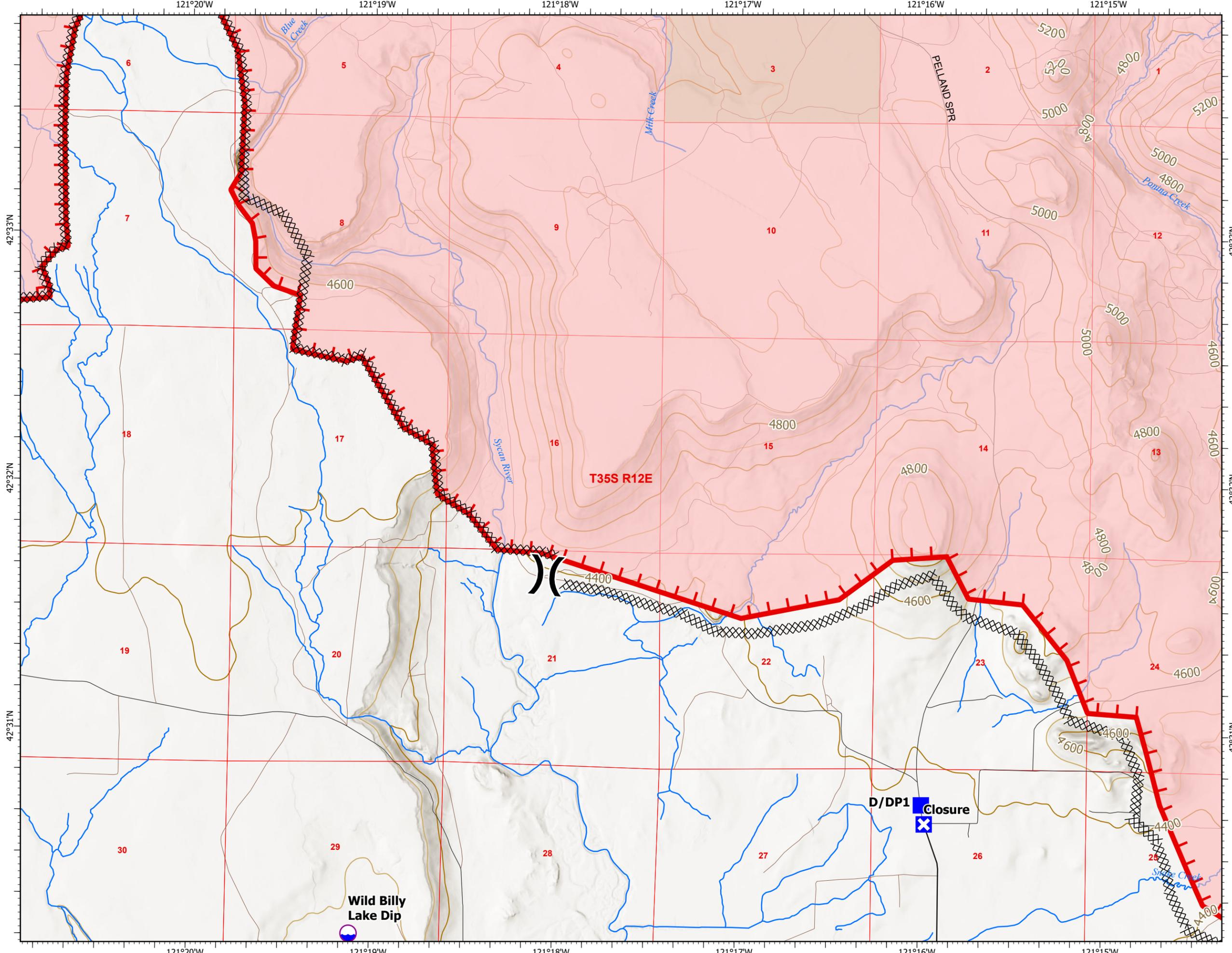
- Dip Site
- Division Break
- Drop Point
- Closure
- Wildfire Daily Fire Perimeter
- Completed Dozer Line
- Fire Edge
- Paved; Highway exit
- All weather Road
- Dirt Road
- PLSS Sections
- PLSS Townships
- United States Forest Service
- Fish Presence Streams

1	2	3	4	5	6	7
8	9	10	11	12	13	14
15	16	17	18	19	20	21
22	23	24	25	26	27	28
29	30	31	32	33	34	35
36	37	38	39	40	41	42
43	44	45	46	47	48	49
50	51	52	53	54	55	56

0 0.25 0.5 Miles



07/13/2021 1402
Acres from IR and GPS
North American 1983 Datum, LatLong Grid



Wild Billy
Lake Dip

D/DP1
Closure

IAP

Bootleg

OR-FWF-210321

07/13/2021 Night Shift

201,923 acres at 07/13/2021 @ 2240

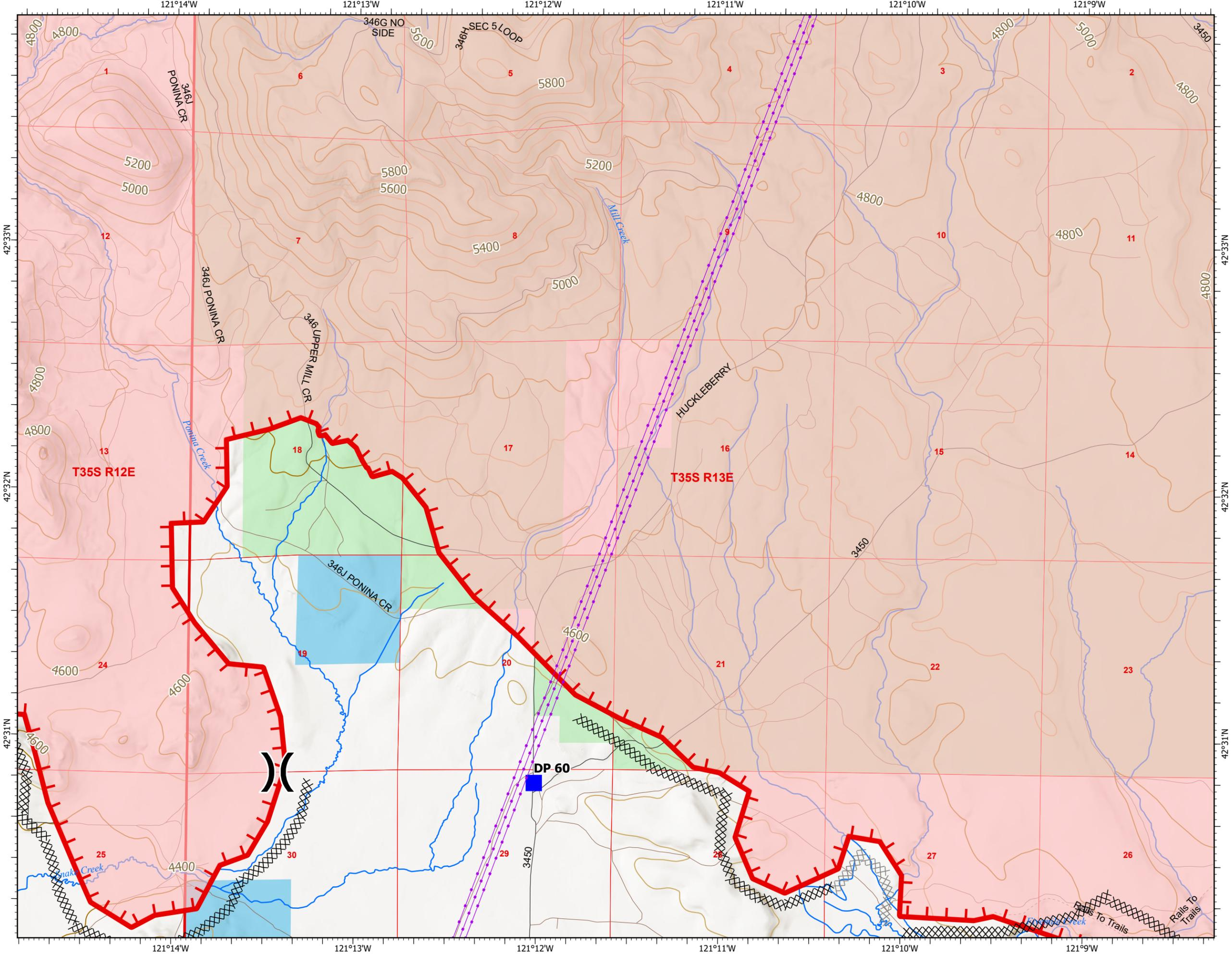
-  Division Break
-  Drop Point
-  Wildfire Daily Fire Perimeter
-  Completed Dozer Line
-  Planned Dozer Line
-  Fire Edge
-  All weather Road
-  Dirt Road
-  Hiking trail
-  PLSS Sections
-  PLSS Townships
-  Oregon Department of Forestry (ODF)
-  United States Forest Service
-  Fish Presence Streams
-  Electric Transmission Lines

1	2	3	4	5	6	7
8	9	10	11	12	13	14
15	16	17	18	19	20	21
22	23	24	25	26	27	28
29	30	31	32	33	34	35
36	37	38	39	40	41	42
43	44	45	46	47	48	49
50	51	52	53	54	55	56

● Sprague River
Bly

0 0.25 0.5 Miles





IAP
Bootleg
OR-FWF-210321
07/13/2021 Night Shift
 201,923 acres at 07/13/2021 @ 2240

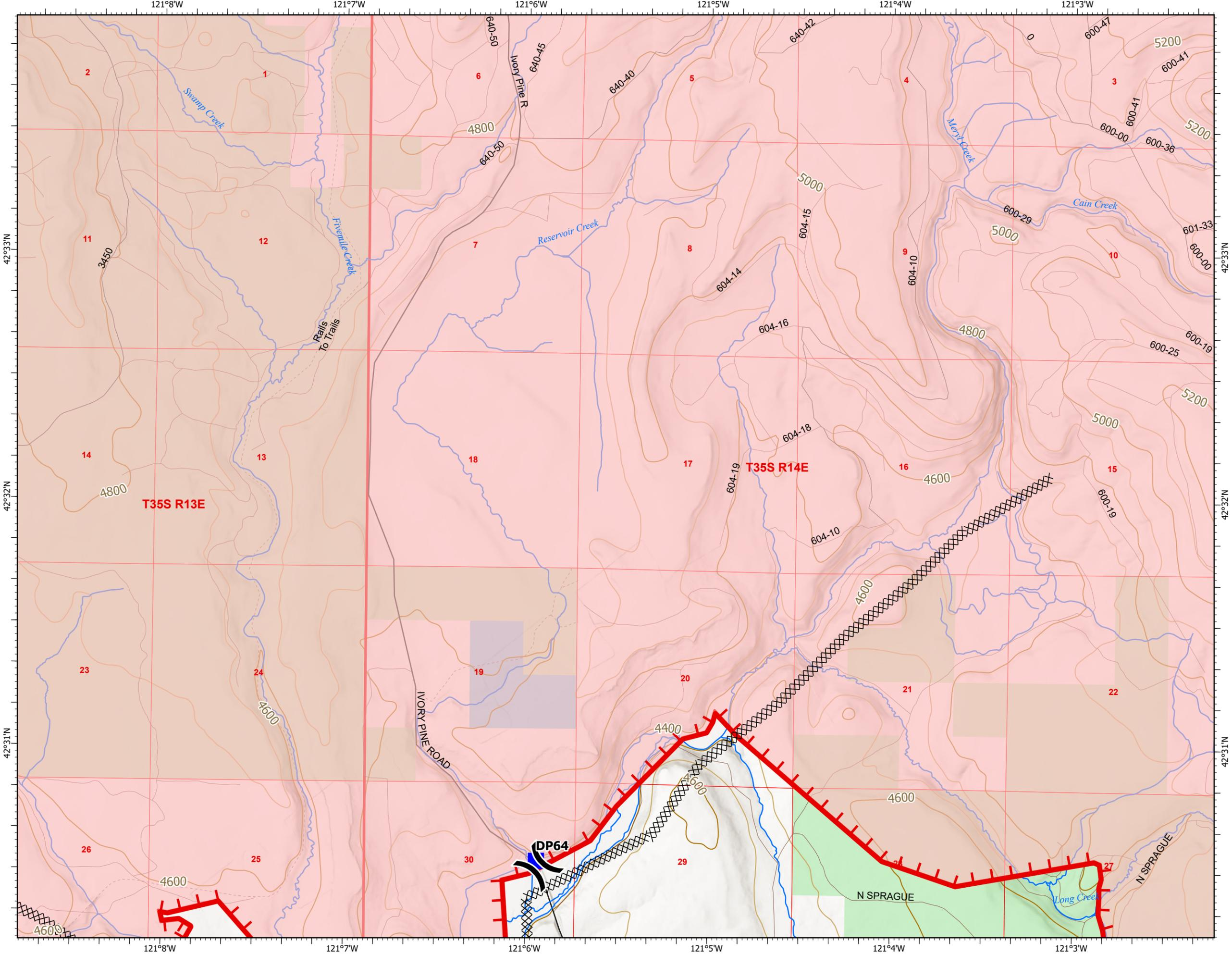
-  Division Break
-  Drop Point
-  Wildfire Daily Fire Perimeter
-  Completed Dozer Line
-  Fire Edge
-  Paved; Highway exit
-  All weather Road
-  Dirt Road
-  Hiking trail
-  PLSS Sections
-  PLSS Townships
-  Oregon Department of Forestry (ODF)
-  United States Forest Service
-  Fish Presence Streams

1	2	3	4	5	6	7
8	9	10	11	12	13	14
15	16	17	18	19	20	21
22	23	24	25	26	27	28
29	30	31	32	33	34	35
36	37	38	39	40	41	42
43	44	45	46	47	48	49
50	51	52	53	54	55	56

0 0.25 0.5 Miles



07/13/2021 1402
 Acres from IR and GPS
 North American 1983 Datum, LatLong Grid



IAP
Bootleg
OR-FWF-210321
07/13/2021 Night Shift
 201,923 acres at 07/13/2021 @ 2240

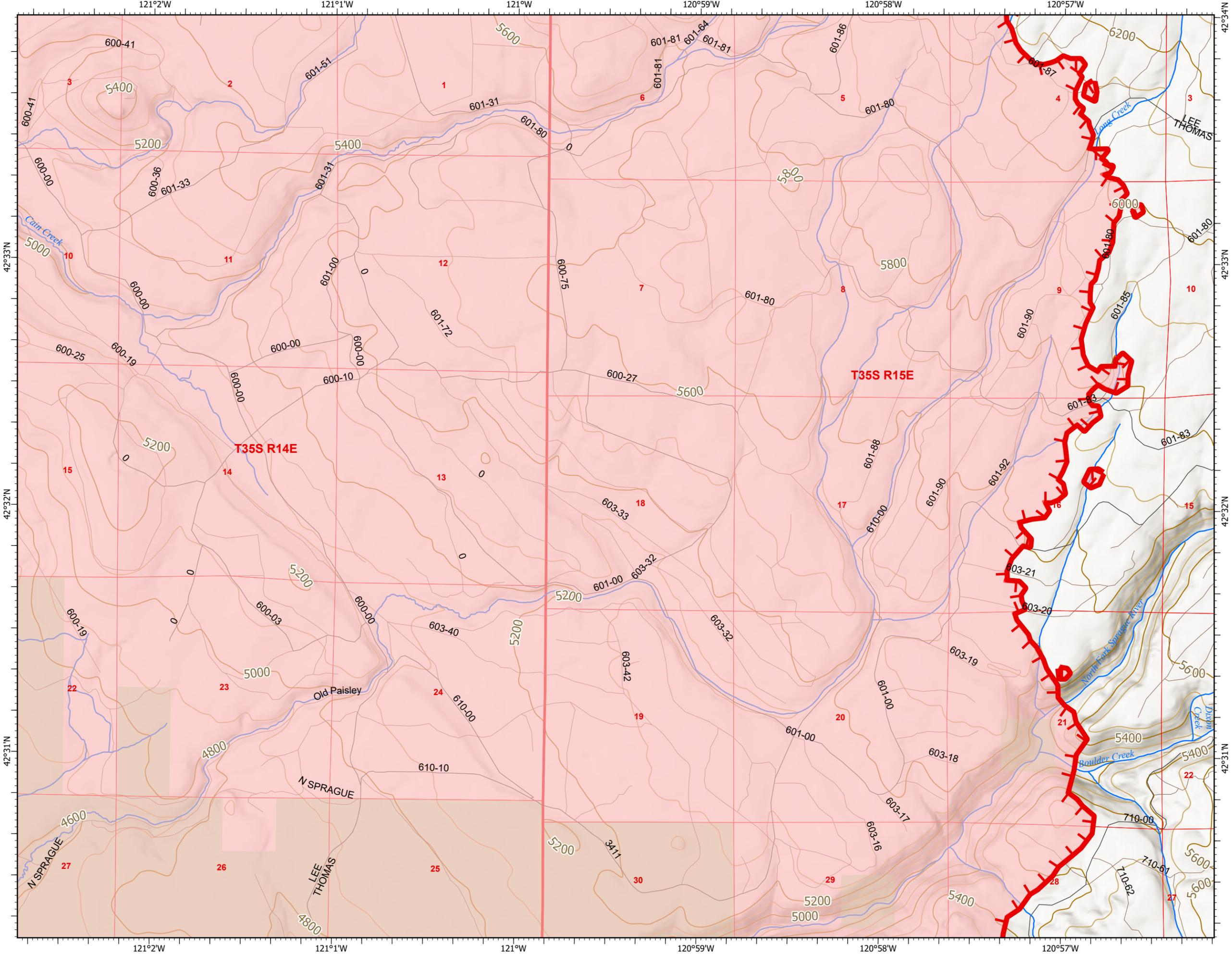
-  Wildfire Daily Fire Perimeter
-  Label Point
-  Fire Edge
-  All weather Road
-  Dirt Road
-  PLSS Sections
-  PLSS Townships
-  United States Forest Service
-  Fish Presence Streams

1	2	3	4	5	6	7
8	9	10	11	12	13	14
15	16	17	18	19	20	21
22	23	24	25	26	27	28
29	30	31	32	33	34	35
36	37	38	39	40	41	42
43	44	45	46	47	48	49
50	51	52	53	54	55	56

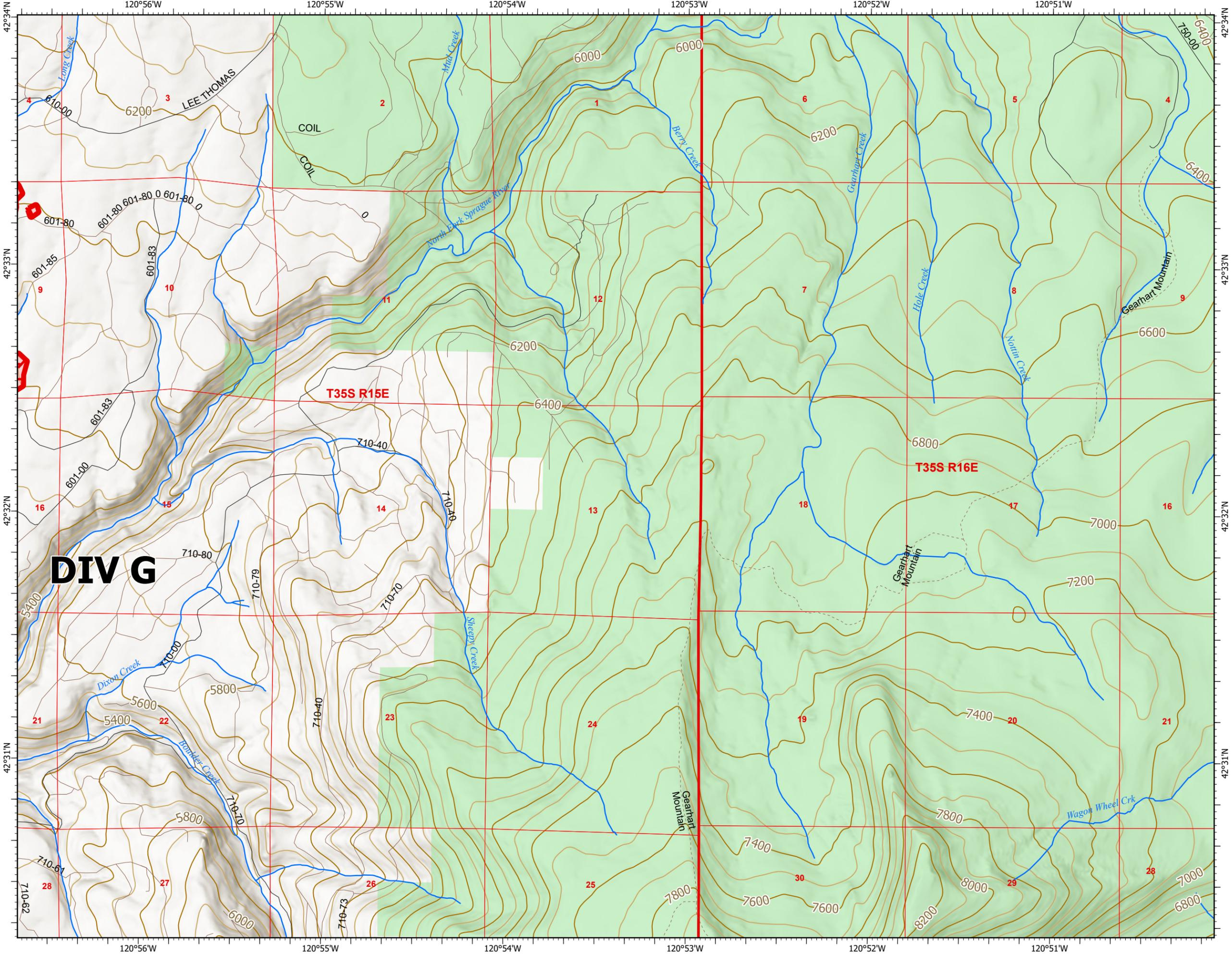
0 0.25 0.5 Miles



07/13/2021 1402
 Acres from IR and GPS
 North American 1983 Datum. LatLong Grid



-  Wildfire Daily Fire Perimeter
-  Label Point
-  Fire Edge
-  All weather Road
-  Dirt Road
-  Hiking trail
-  PLSS Sections
-  PLSS Townships
-  United States Forest Service
-  Fish Presence Streams



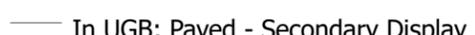
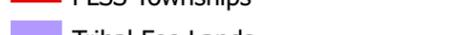
1	2	3	4	5	6	7
8	9	10	11	12	13	14
15	16	17	18	19	20	21
22	23	24	25	26	27	28
29	30	31	32	33	34	35
36	37	38	39	40	41	42
43	44	45	46	47	48	49
50	51	52	53	54	55	56

● Sprague River
 Bly

0 0.25 0.5 Miles



IAP
Bootleg
OR-FWF-210321
07/13/2021 Night Shift
 201,923 acres at 07/13/2021 @ 2240

-  Paved; Highway exit
-  All weather Road
-  Dirt Road
-  In UGB; Paved - Secondary Display
-  PLSS Sections
-  PLSS Townships
-  Tribal Fee Lands
-  Fish Presence Streams
-  Electric Transmission Lines

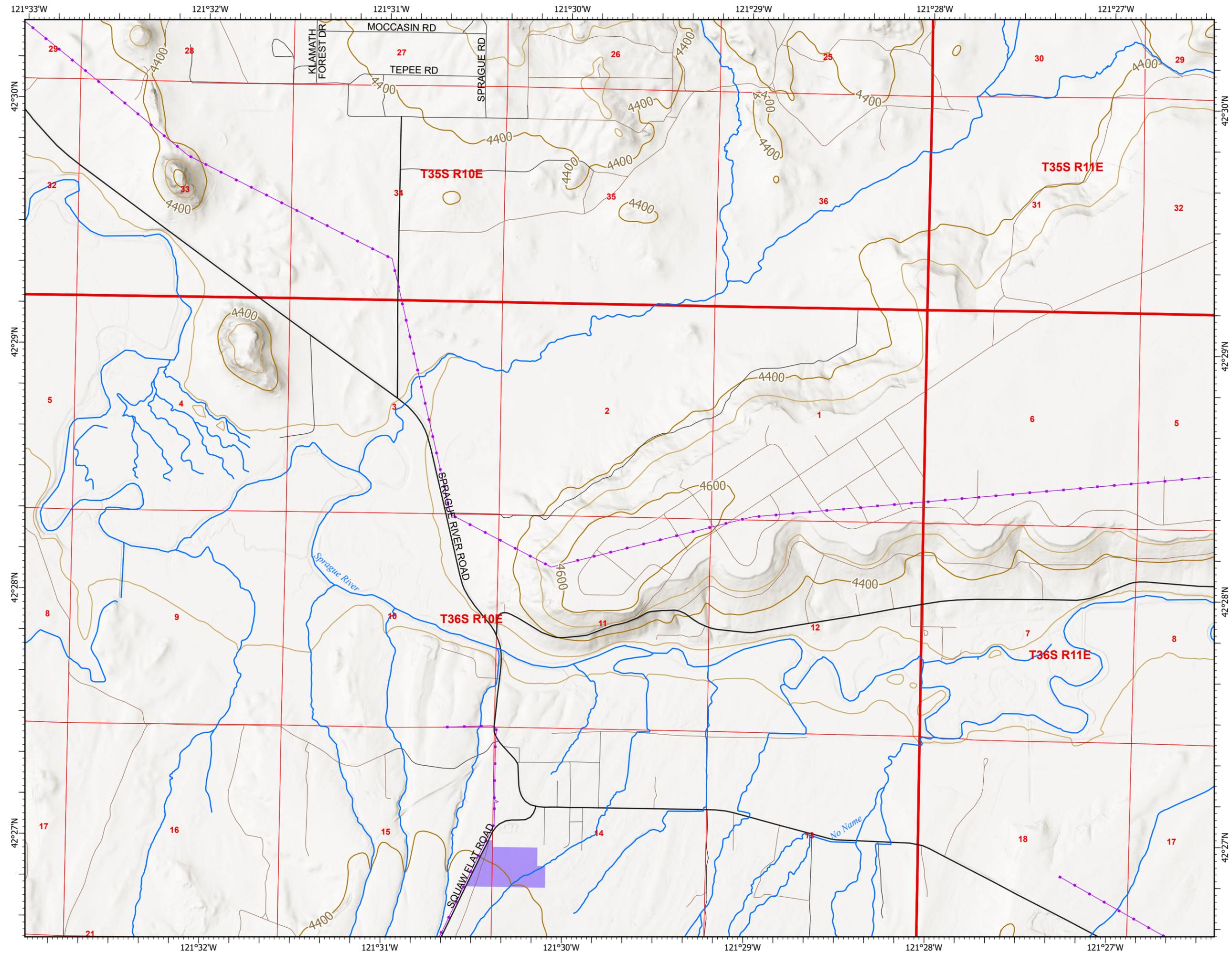
1	2	3	4	5	6	7
8	9	10	11	12	13	14
15	16	17	18	19	20	21
22	23	24	25	26	27	28
29	30	31	32	33	34	35
36	37	38	39	40	41	42
43	44	45	46	47	48	49
50	51	52	53	54	55	56

● Sprague River

0 0.25 0.5 Miles



07/13/2021 1402
 Acres from IR and GPS
 North American 1983 Datum, LatLong Grid



IAP
Bootleg
OR-FWF-210321
07/13/2021 Night Shift
 201,923 acres at 07/13/2021 @ 2240

Page 44 of 56

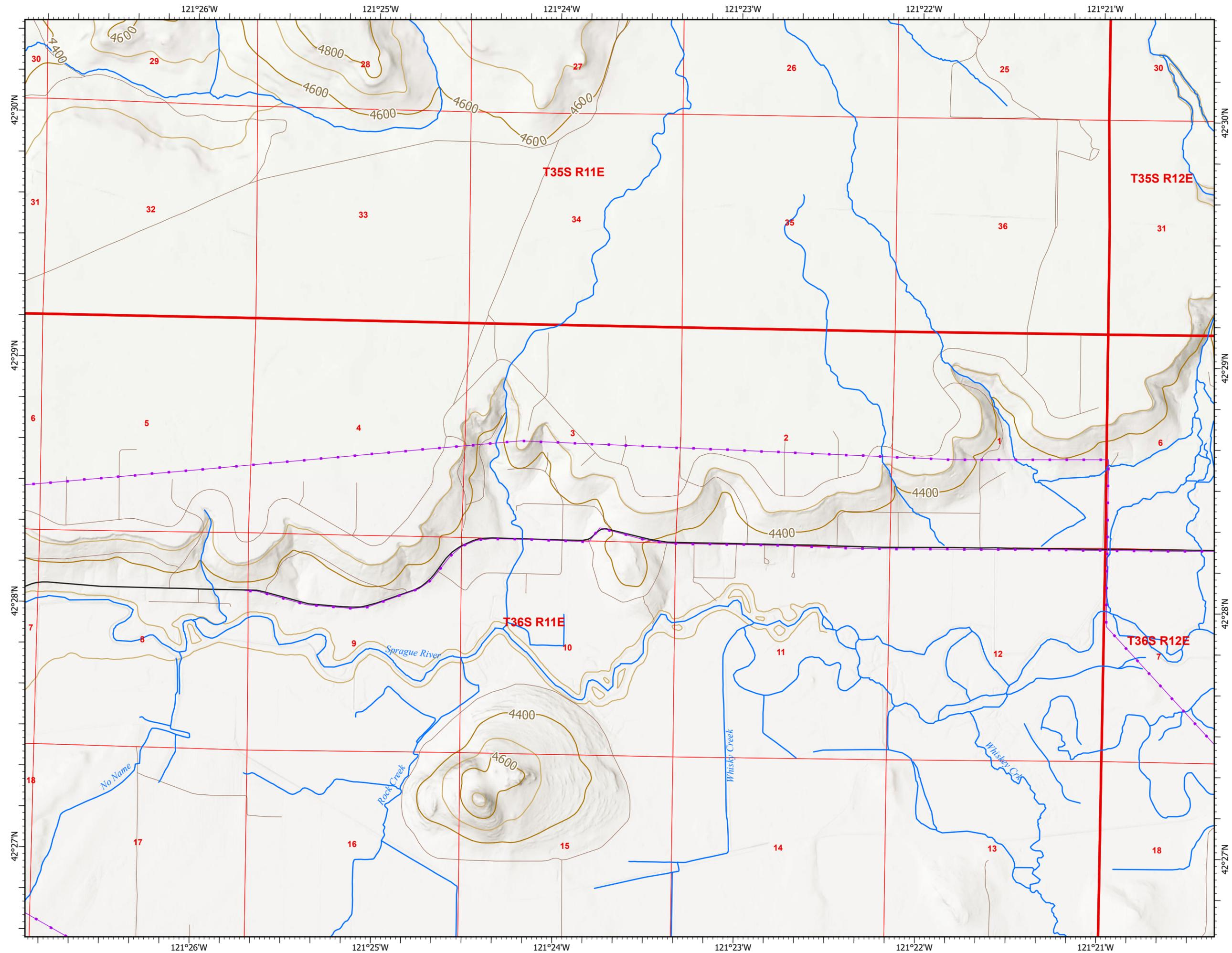
-  Paved; Highway exit
-  Dirt Road
-  PLSS Sections
-  PLSS Townships
-  Fish Presence Streams
-  Electric Transmission Lines

1	2	3	4	5	6	7
8	9	10	11	12	13	14
15	16	17	18	19	20	21
22	23	24	25	26	27	28
29	30	31	32	33	34	35
36	37	38	39	40	41	42
43	44	45	46	47	48	49
50	51	52	53	54	55	56

0 0.25 0.5 Miles



07/13/2021 1402
 Acres from IR and GPS
 North American 1983 Datum. LatLong Grid



IAP

Bootleg

OR-FWF-210321

07/13/2021 Night Shift

201,923 acres at 07/13/2021 @ 2240

Page 45 of 56

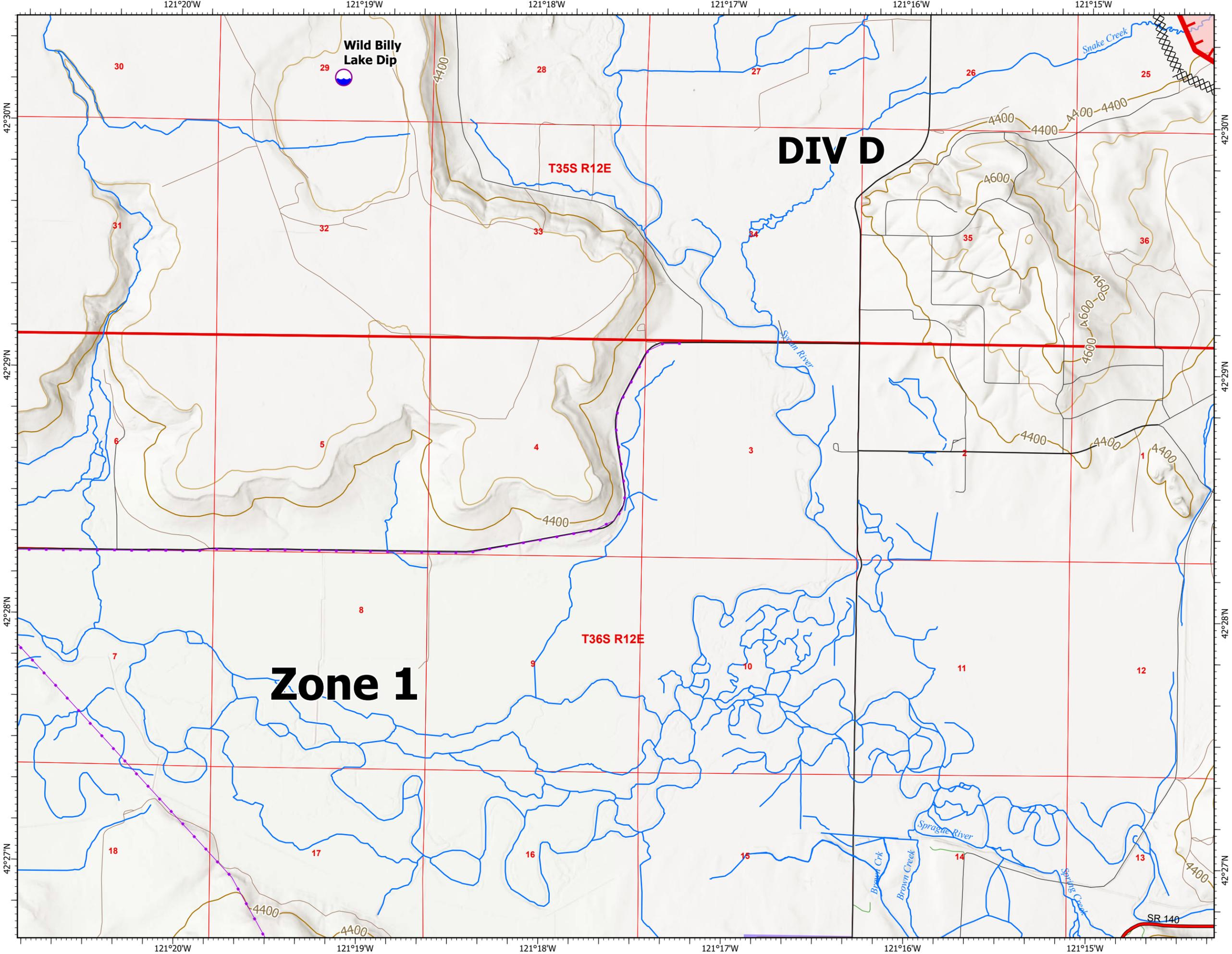
- Dip Site
- Wildfire Daily Fire Perimeter
- Label Point
- Completed Dozer Line
- Fire Edge
- Interstate; Highway
- Paved; Highway exit
- All weather Road
- Dirt Road
- Stub/driveway; Not a road
- PLSS Sections
- PLSS Townships
- Tribal Fee Lands
- Fish Presence Streams
- Electric Transmission Lines

1	2	3	4	5	6	7
8	9	10	11	12	13	14
15	16	17	18	19	20	21
22	23	24	25	26	27	28
29	30	31	32	33	34	35
36	37	38	39	40	41	42
43	44	45	46	47	48	49
50	51	52	53	54	55	56

0 0.25 0.5 Miles



07/13/2021 1402
Acres from IR and GPS
North American 1983 Datum. LatLong Grid



IAP
Bootleg
OR-FWF-210321
07/13/2021 Night Shift
 201,923 acres at 07/13/2021 @ 2240

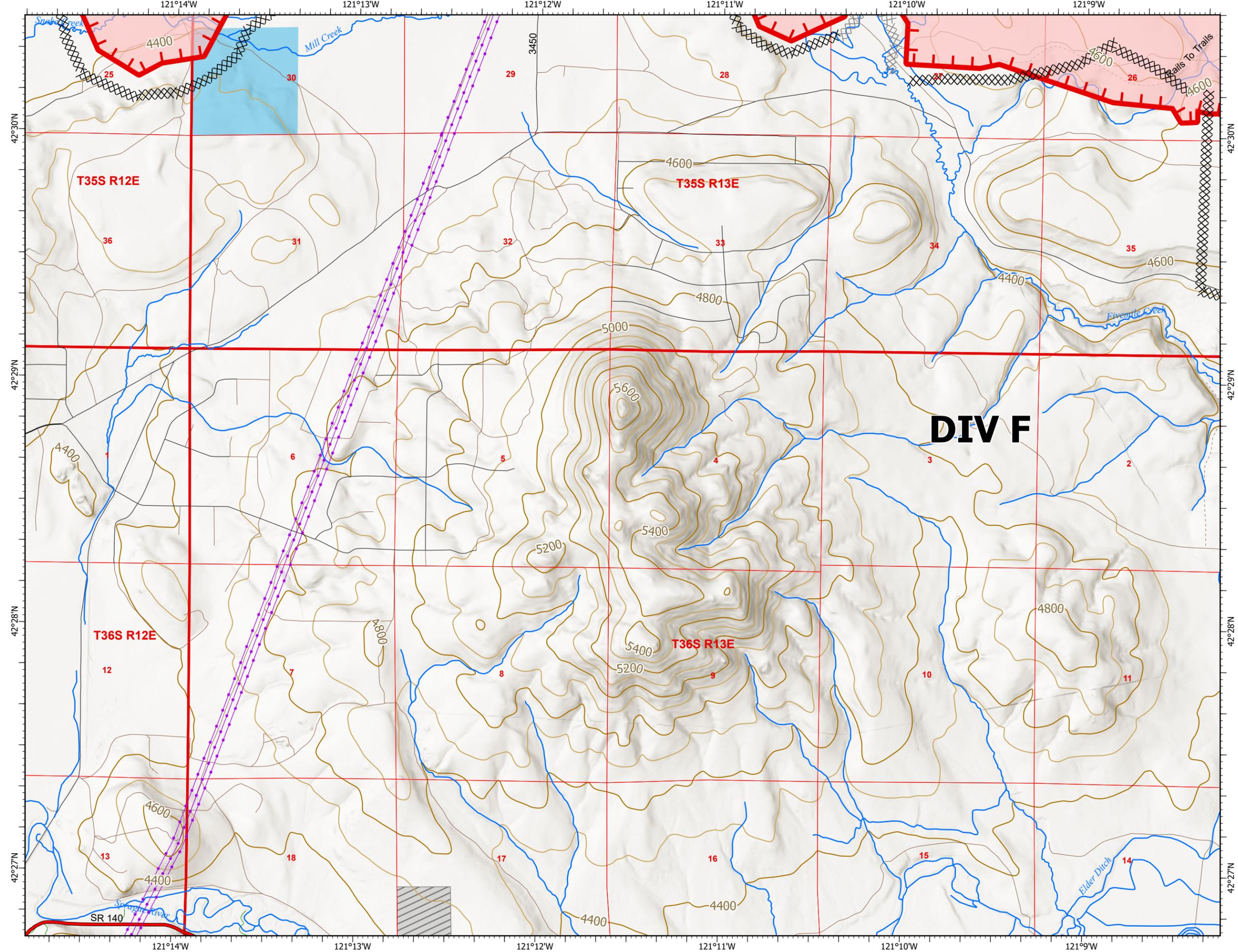
-  Wildfire Daily Fire Perimeter
-  Label Point
-  Completed Dozer Line
-  Planned Dozer Line
-  Fire Edge
-  Interstate; Highway
-  Paved; Highway exit
-  All weather Road
-  Dirt Road
-  Hiking trail
-  Stub/driveway; Not a road
-  PLSS Sections
-  PLSS Townships
-  Oregon Department of Forestry (ODF)
-  Oregon Other State Lands
-  Fish Presence Streams
-  Electric Transmission Lines

1	2	3	4	5	6	7
8	9	10	11	12	13	14
15	16	17	18	19	20	21
22	23	24	25	26	27	28
29	30	31	32	33	34	35
36	37	38	39	40	41	42
43	44	45	46	47	48	49
50	51	52	53	54	55	56

0 0.25 0.5 Miles



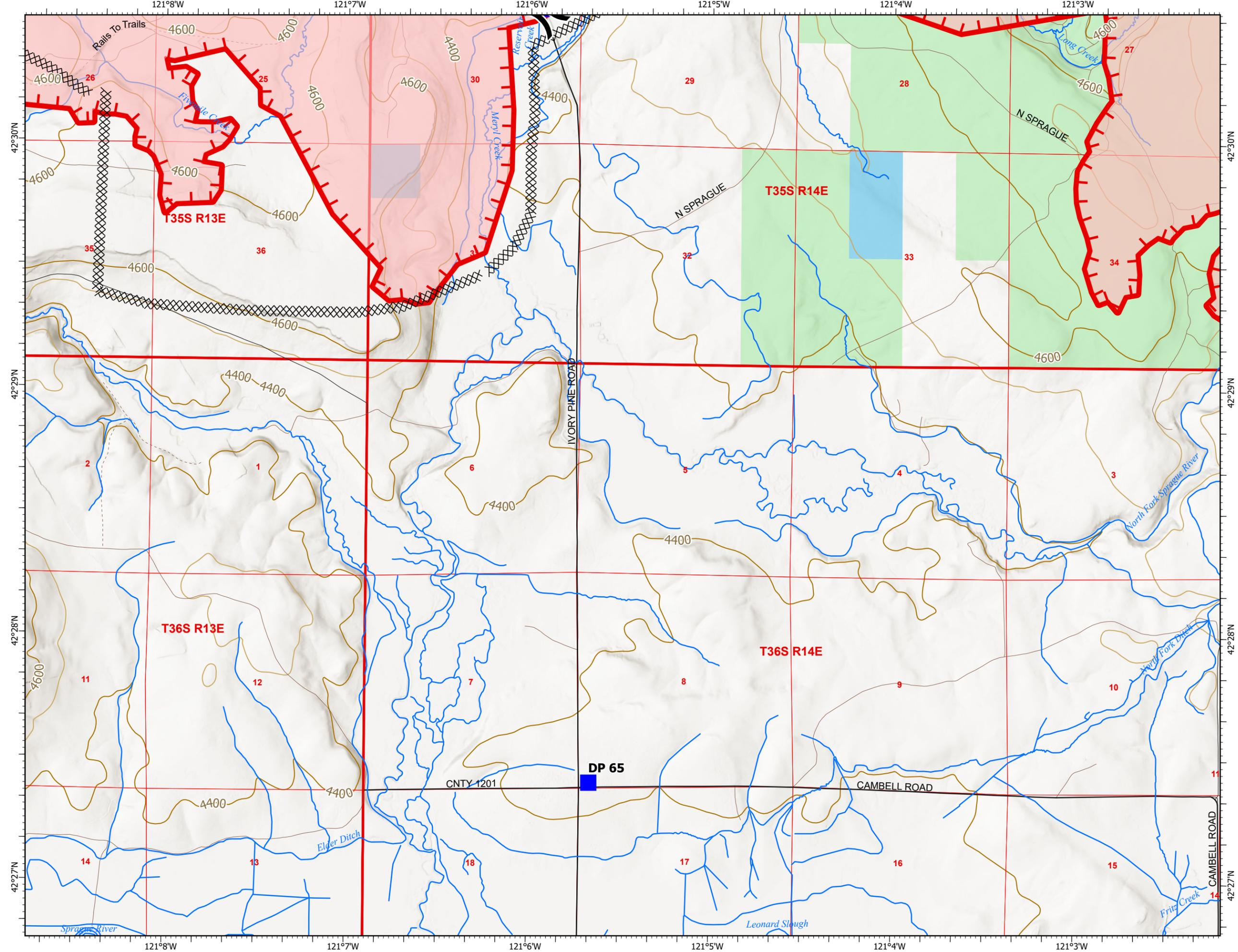
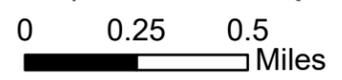
07/13/2021 1402
 Acres from IR and GPS
 North American 1983 Datum. LatLong Grid



-  Division Break
-  Drop Point
-  Wildfire Daily Fire Perimeter
-  Completed Dozer Line
-  Fire Edge
-  Paved; Highway exit
-  All weather Road
-  Dirt Road
-  Hiking trail
-  PLSS Sections
-  PLSS Townships
-  Oregon Department of Forestry (ODF)
-  United States Forest Service
-  Fish Presence Streams
-  Electric Transmission Lines

1	2	3	4	5	6	7
8	9	10	11	12	13	14
15	16	17	18	19	20	21
22	23	24	25	26	27	28
29	30	31	32	33	34	35
36	37	38	39	40	41	42
43	44	45	46	47	48	49
50	51	52	53	54	55	56

● Sprague River



IAP
Bootleg
OR-FWF-210321
07/13/2021 Night Shift
 201,923 acres at 07/13/2021 @ 2240

-  Wildfire Daily Fire Perimeter
-  Fire Edge
-  Paved; Highway exit
-  All weather Road
-  Dirt Road
-  Hiking trail
-  PLSS Sections
-  PLSS Townships
-  United States Forest Service
-  Fish Presence Streams
-  Electric Transmission Lines

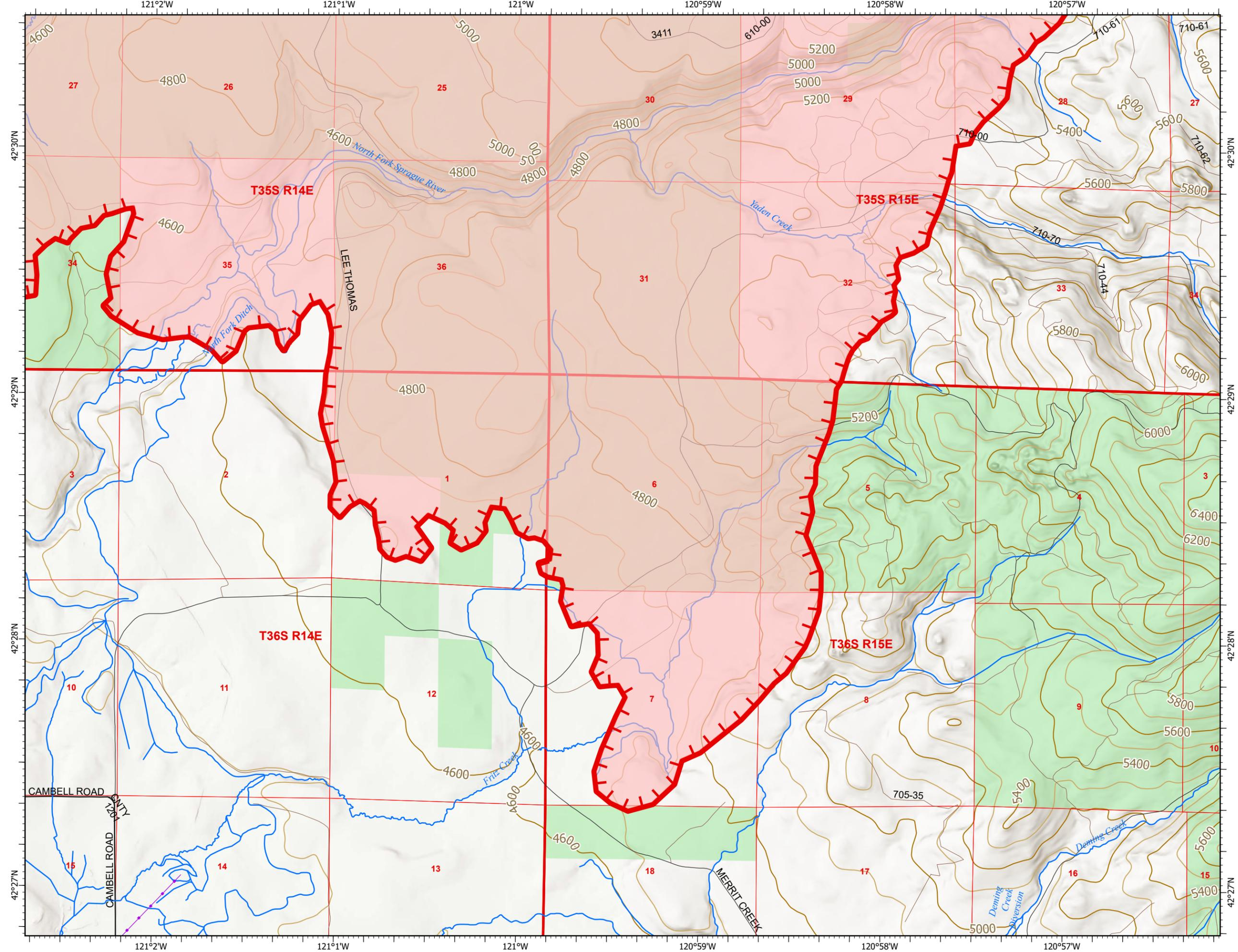
1	2	3	4	5	6	7
8	9	10	11	12	13	14
15	16	17	18	19	20	21
22	23	24	25	26	27	28
29	30	31	32	33	34	35
36	37	38	39	40	41	42
43	44	45	46	47	48	49
50	51	52	53	54	55	56

● Sprague River
 Bly

0 0.25 0.5 Miles



07/13/2021 1403
 Acres from IR and GPS
 North American 1983 Datum, LatLong Grid



IAP

Bootleg

OR-FWF-210321

07/13/2021 Night Shift

201,923 acres at 07/13/2021 @ 2240

Page 49 of 56

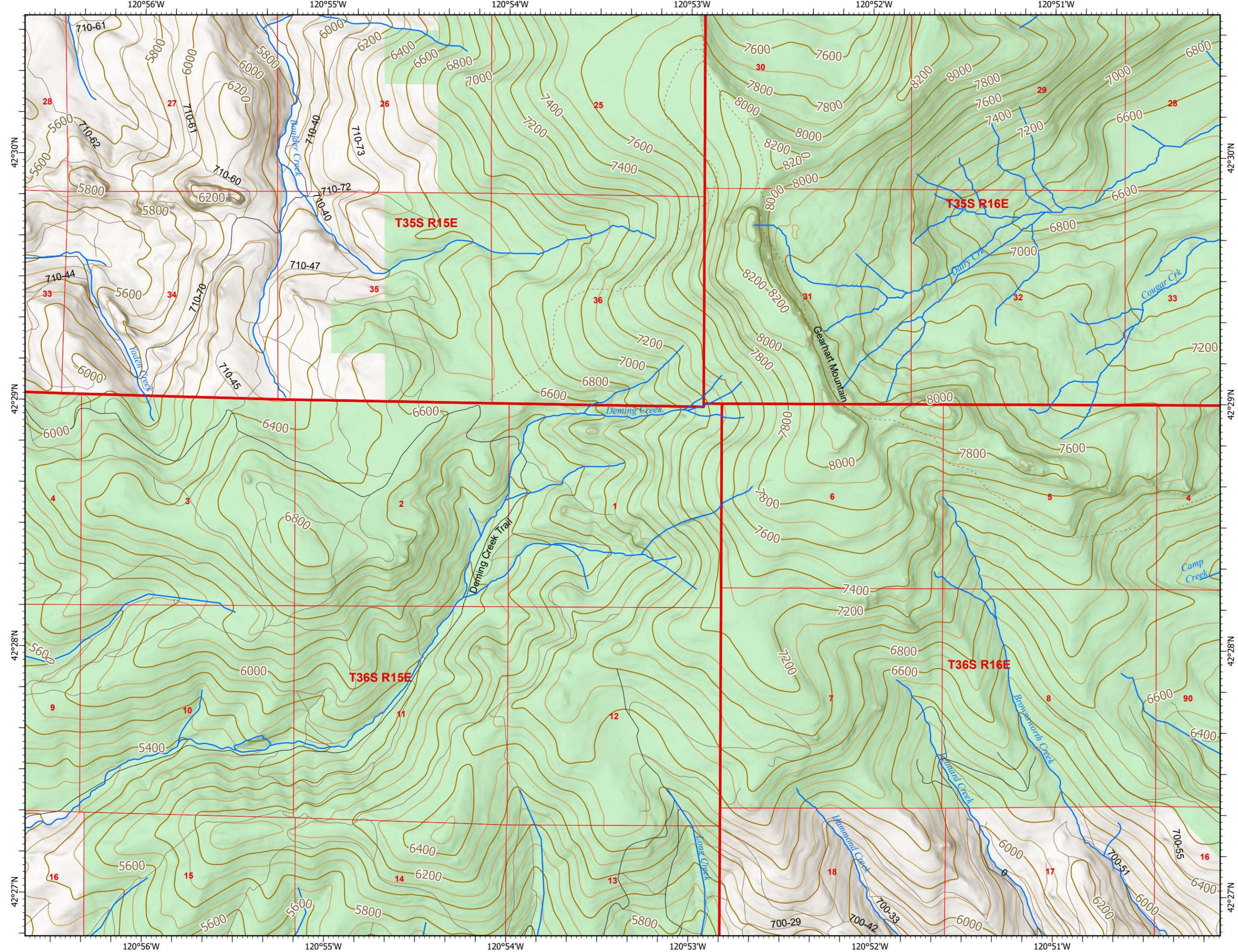
- All weather Road
- Dirt Road
- - - Hiking trail
- PLSS Sections
- PLSS Townships
- United States Forest Service
- Fish Presence Streams

1	2	3	4	5	6	7
8	9	10	11	12	13	14
15	16	17	18	19	20	21
22	23	24	25	26	27	28
29	30	31	32	33	34	35
36	37	38	39	40	41	42
43	44	45	46	47	48	49
50	51	52	53	54	55	56

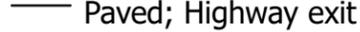
0 0.25 0.5 Miles



07/13/2021 1403
Acres from IR and GPS
North American 1983 Datum, LatLong Grid



IAP
Bootleg
OR-FWF-210321
07/13/2021 Night Shift
 201,923 acres at 07/13/2021 @ 2240

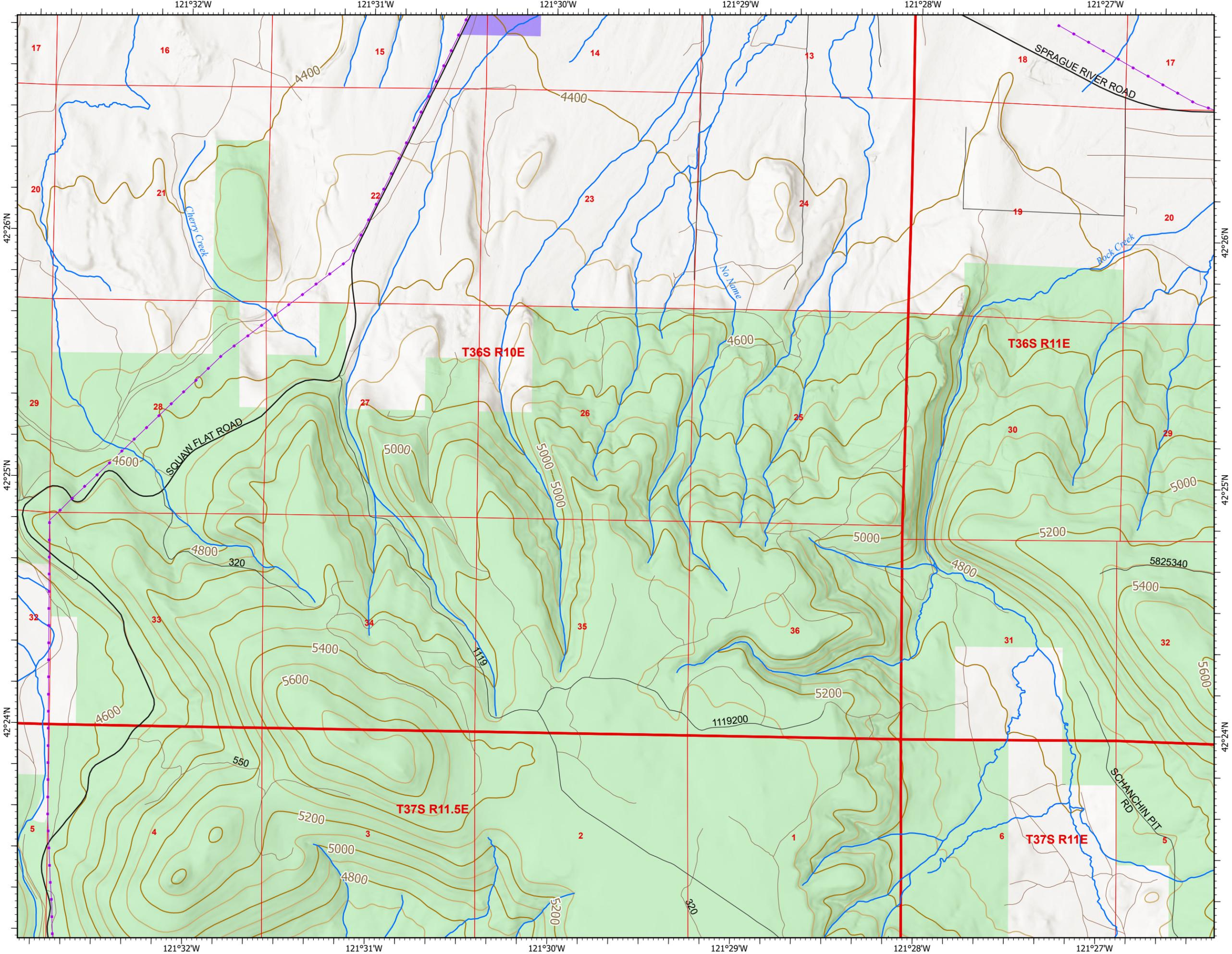
-  Paved; Highway exit
-  All weather Road
-  Dirt Road
-  PLSS Sections
-  PLSS Townships
-  Tribal Fee Lands
-  United States Forest Service
-  Fish Presence Streams
-  Electric Transmission Lines

1	2	3	4	5	6	7
8	9	10	11	12	13	14
15	16	17	18	19	20	21
22	23	24	25	26	27	28
29	30	31	32	33	34	35
36	37	38	39	40	41	42
43	44	45	46	47	48	49
50	51	52	53	54	55	56

0 0.25 0.5 Miles



07/13/2021 1403
 Acres from IR and GPS
 North American 1983 Datum, Lat/Long Grid



IAP
Bootleg
OR-FWF-210321
07/13/2021 Night Shift
 201,923 acres at 07/13/2021 @ 2240

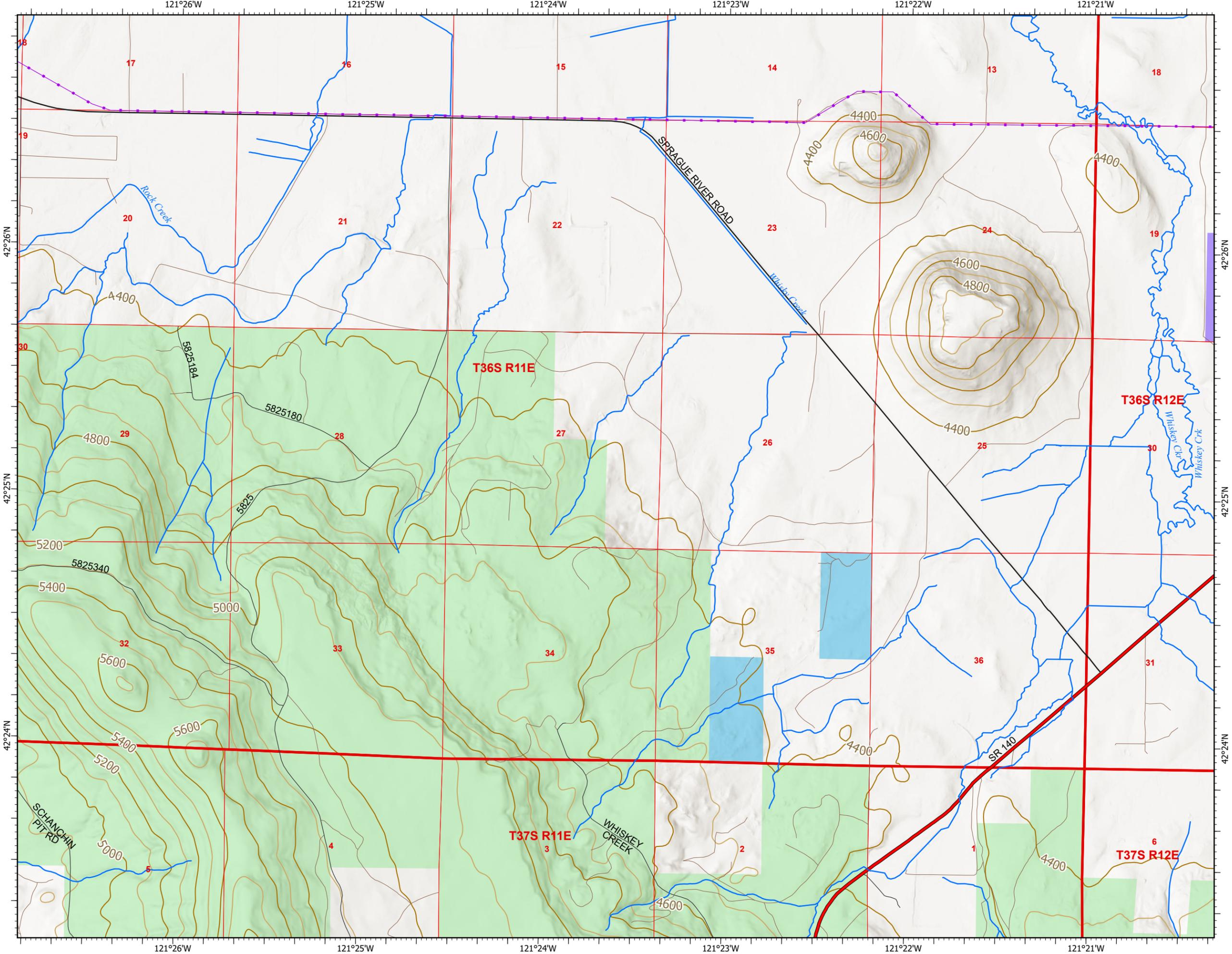
-  Interstate; Highway
-  Paved; Highway exit
-  All weather Road
-  Dirt Road
-  PLSS Sections
-  PLSS Townships
-  Oregon Department of Forestry (ODF)
-  Tribal Fee Lands
-  United States Forest Service
-  Fish Presence Streams
-  Electric Transmission Lines

1	2	3	4	5	6	7
8	9	10	11	12	13	14
15	16	17	18	19	20	21
22	23	24	25	26	27	28
29	30	31	32	33	34	35
36	37	38	39	40	41	42
43	44	45	46	47	48	49
50	51	52	53	54	55	56

0 0.25 0.5 Miles



07/13/2021 1403
 Acres from IR and GPS
 North American 1983 Datum. LatLong Grid



IAP

Bootleg

OR-FWF-210321

07/13/2021 Night Shift

201,923 acres at 07/13/2021 @ 2240

Page 52 of 56

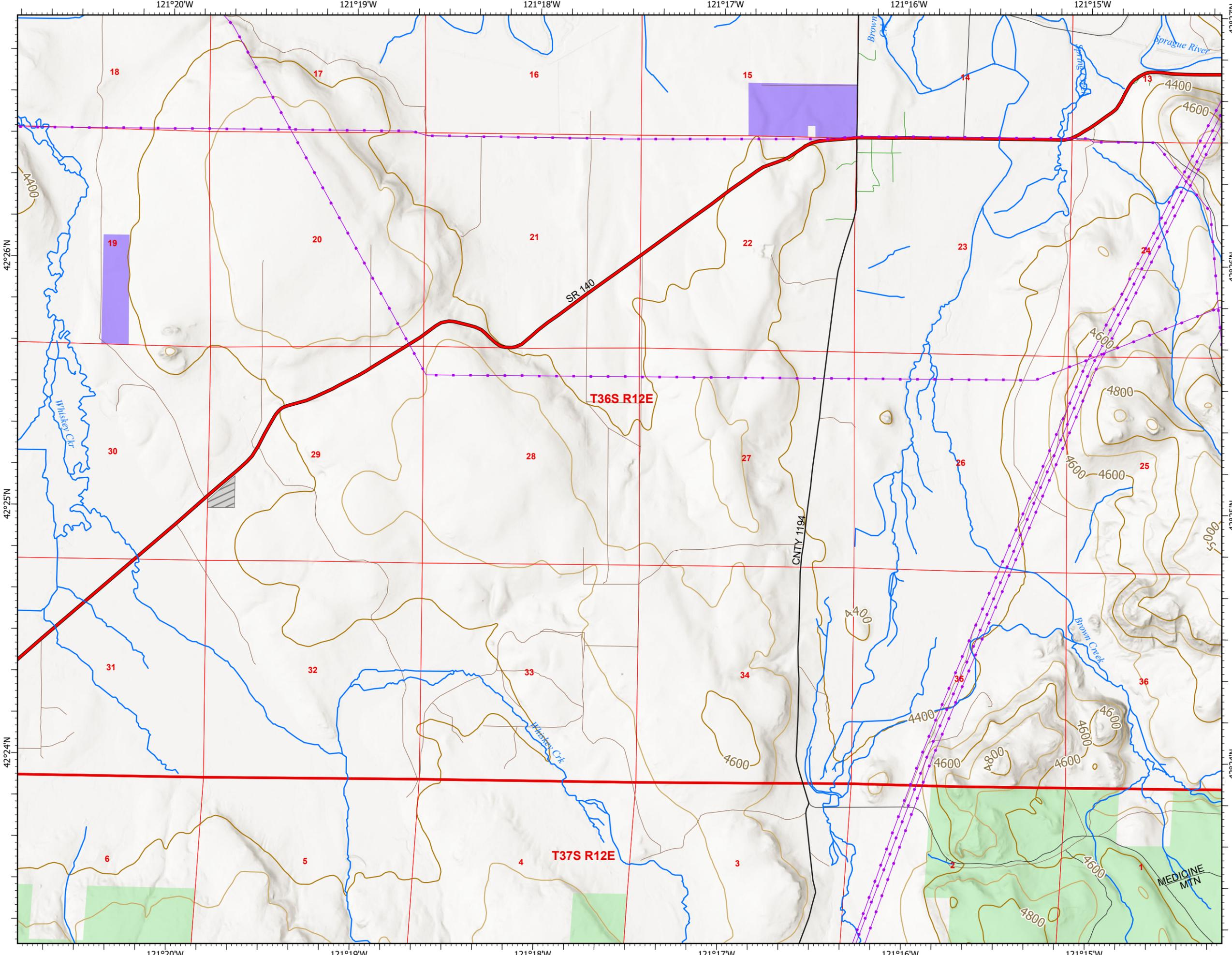
- Interstate; Highway
- Paved; Highway exit
- All weather Road
- Dirt Road
- Stub/driveway; Not a road
- PLSS Sections
- PLSS Townships
- Oregon Other State Lands
- Tribal Fee Lands
- United States Forest Service
- Fish Presence Streams
- Electric Transmission Lines

1	2	3	4	5	6	7
8	9	10	11	12	13	14
15	16	17	18	19	20	21
22	23	24	25	26	27	28
29	30	31	32	33	34	35
36	37	38	39	40	41	42
43	44	45	46	47	48	49
50	51	52	53	54	55	56

0 0.25 0.5 Miles



07/13/2021 1403
Acres from IR and GPS
North American 1983 Datum. LatLong Grid



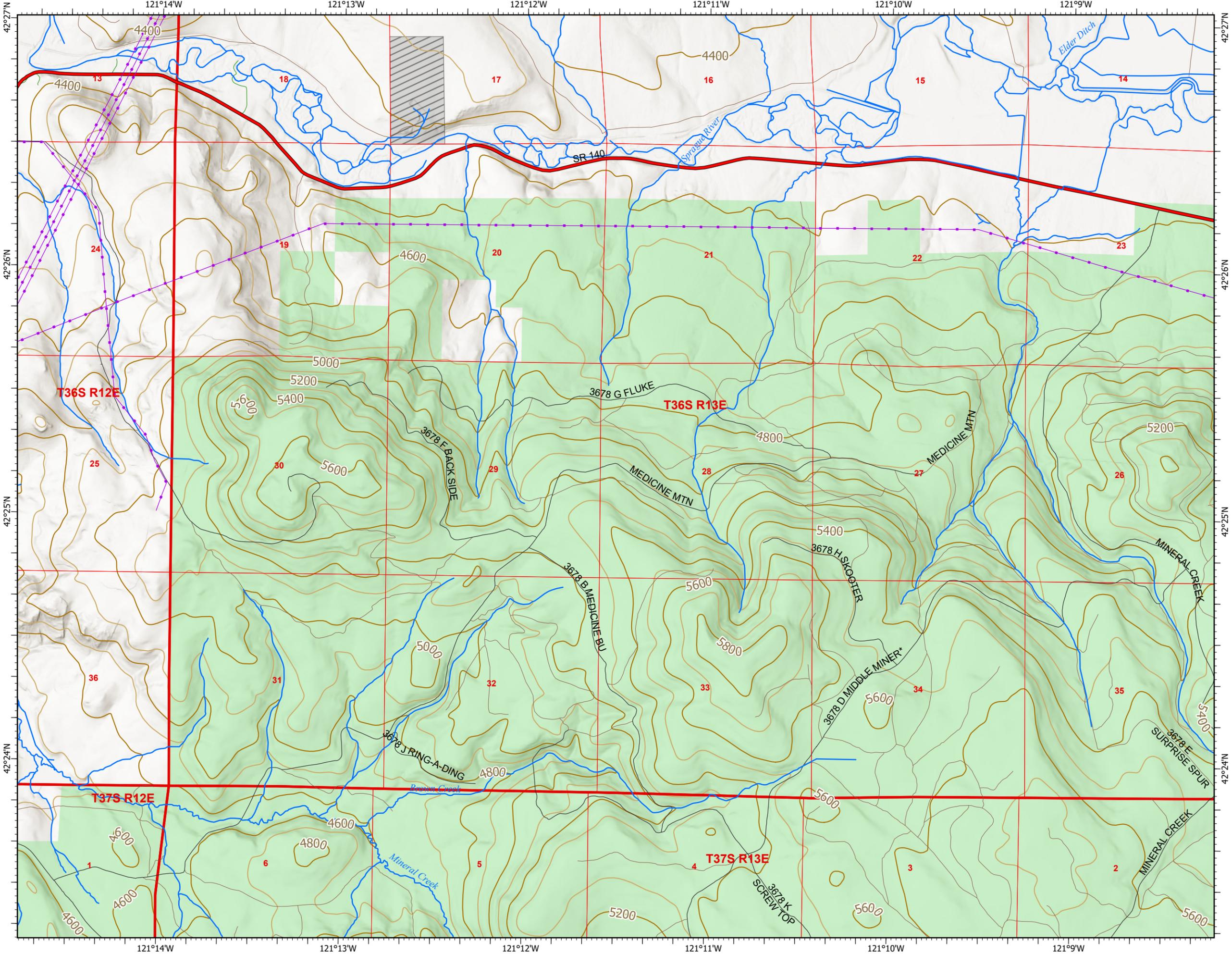
-  Interstate; Highway
-  All weather Road
-  Dirt Road
-  Stub/driveway; Not a road
-  PLSS Sections
-  PLSS Townships
-  Oregon Other State Lands
-  United States Forest Service
-  Fish Presence Streams
-  Electric Transmission Lines

1	2	3	4	5	6	7
8	9	10	11	12	13	14
15	16	17	18	19	20	21
22	23	24	25	26	27	28
29	30	31	32	33	34	35
36	37	38	39	40	41	42
43	44	45	46	47	48	49
50	51	52	53	54	55	56

0 0.25 0.5 Miles



07/13/2021 1403
 Acres from IR and GPS
 North American 1983 Datum, LatLong Grid



IAP
Bootleg
OR-FWF-210321
07/13/2021 Night Shift
 201,923 acres at 07/13/2021 @ 2240

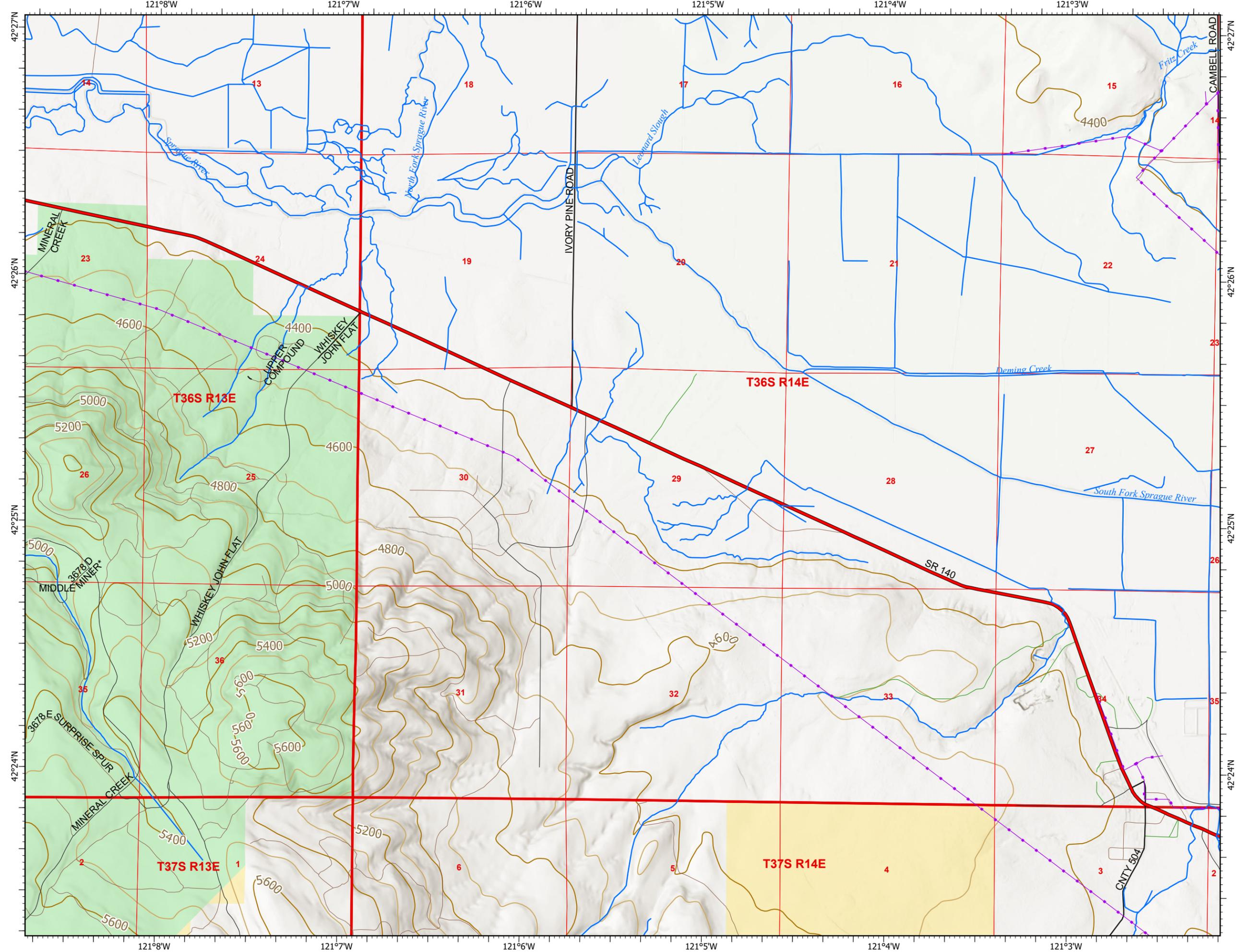
-  Interstate; Highway
-  Paved; Highway exit
-  All weather Road
-  Dirt Road
-  Stub/driveway; Not a road
-  PLSS Sections
-  PLSS Townships
-  United States Bureau of Land Management
-  United States Forest Service
-  Fish Presence Streams
-  Electric Transmission Lines

1	2	3	4	5	6	7
8	9	10	11	12	13	14
15	16	17	18	19	20	21
22	23	24	25	26	27	28
29	30	31	32	33	34	35
36	37	38	39	40	41	42
43	44	45	46	47	48	49
50	51	52	53	54	55	56

0 0.25 0.5 Miles



07/13/2021 1403
 Acres from IR and GPS
 North American 1983 Datum. LatLong Grid



IAP Bootleg

OR-FWF-210321

07/13/2021 Night Shift

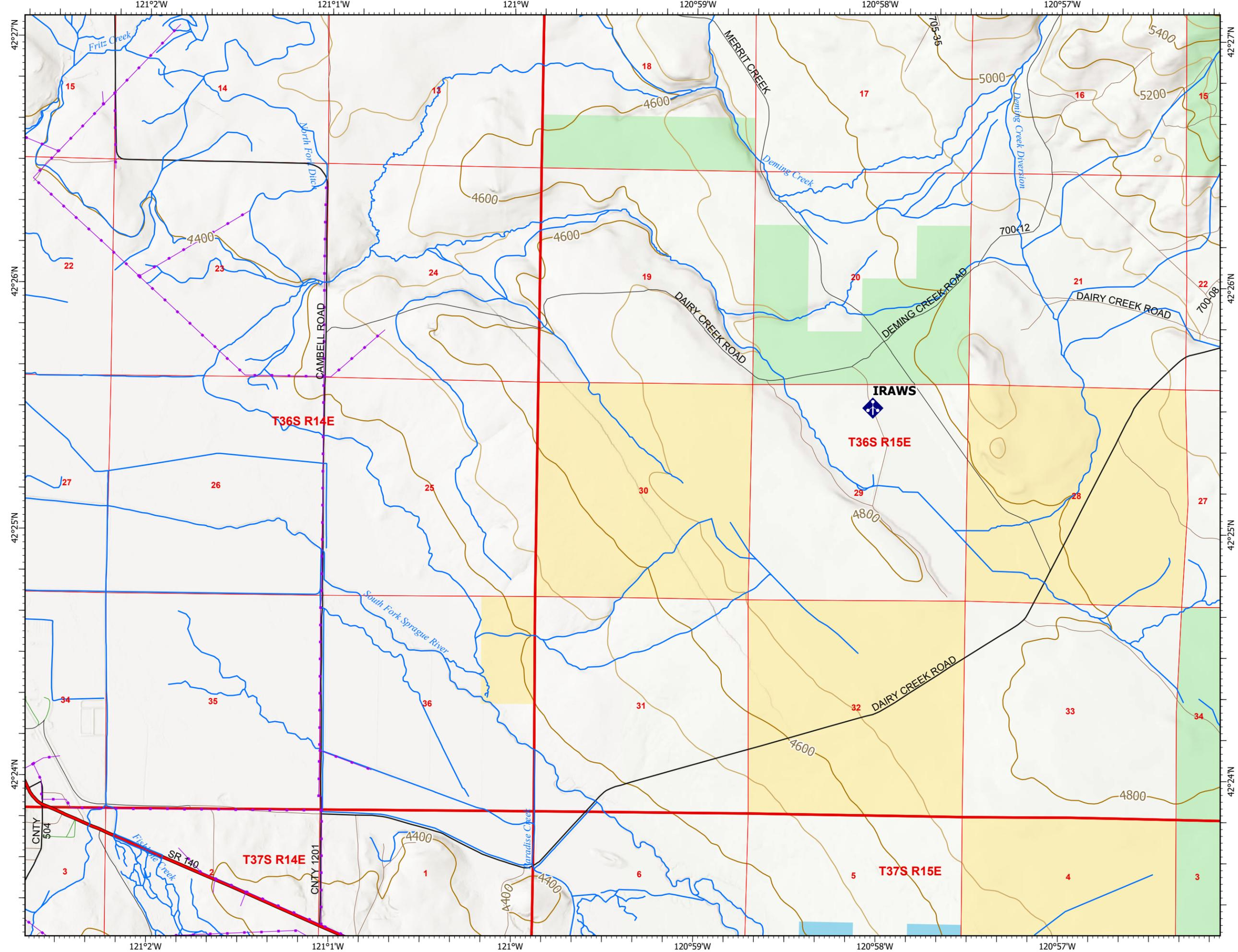
201,923 acres at 07/13/2021 @ 2240

-  Mobile Weather Unit
-  Interstate; Highway
-  Paved; Highway exit
-  All weather Road
-  Dirt Road
-  Stub/driveway; Not a road
-  PLSS Sections
-  PLSS Townships
-  Oregon Department of Forestry (ODF)
-  United States Bureau of Land Management
-  United States Forest Service
-  Fish Presence Streams
-  Electric Transmission Lines

1	2	3	4	5	6	7
8	9	10	11	12	13	14
15	16	17	18	19	20	21
22	23	24	25	26	27	28
29	30	31	32	33	34	35
36	37	38	39	40	41	42
43	44	45	46	47	48	49
50	51	52	53	54	55	56

● Sprague River

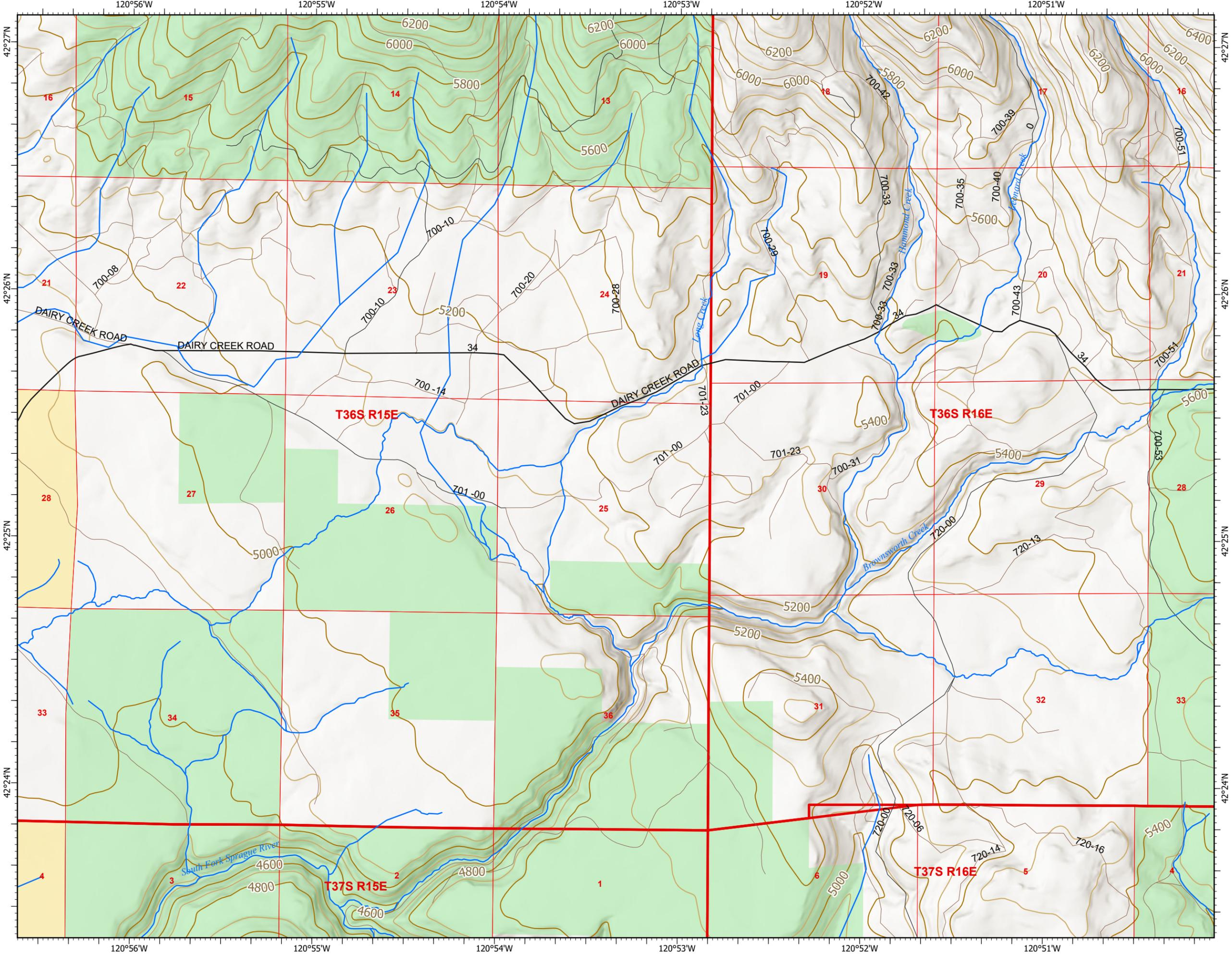
0 0.25 0.5 Miles



IAP
Bootleg
OR-FWF-210321
07/13/2021 Night Shift
 201,923 acres at 07/13/2021 @ 2240

Page 56 of 56

-  Paved; Highway exit
-  All weather Road
-  Dirt Road
-  PLSS Sections
-  PLSS Townships
-  United States Bureau of Land Management
-  United States Forest Service
-  Fish Presence Streams



1	2	3	4	5	6	7
8	9	10	11	12	13	14
15	16	17	18	19	20	21
22	23	24	25	26	27	28
29	30	31	32	33	34	35
36	37	38	39	40	41	42
43	44	45	46	47	48	49
50	51	52	53	54	55	56

● Sprague River

Bly

0 0.25 0.5 Miles

