Incident Action Plan

September 9th, 2021

Green Ridge Fire

OR-UMF-000659 P6N5AV (0614)/ 221-LSL (WA-DNR)

Send all TIME to 2021.greenridge.finance@firenet.gov

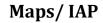


BREIFING/ MEETINGS VIRTUAL@:

Green Ridge Meeting Link

CALL: 929-336-2435 PIN: 658 745 610# *Robertson Repeater (Morning Brief)*







Check In Code

INCIDENT OBJECTIVES (ICS 202)

1. Incident Name:		2. Operational Perio	d:	<u>-, </u>	
GREEN RIDGE		Date/Time From		Date/Time To:	
GREEN RIDGE		09/10/2021 063	0 FRI	09/10/2021 2100	FRI
3. Objective(s):					
processes. Ensur Develop and Maintain and and stakeholders. Treat each of Coordinate w Assist with in	ne safety of firefighters and to e incident within an incident implement strategies and ta enhance relationships through ther with dignity and respect with the READs to ensure na itial attack (IA) as requested incident following established	(IWI) protocols are electics with the highest ugh timely communicated and act in a profess tural and historical voluments, when it will not imp	established. It probability of suction, actively engine ional manner on the lalues are identified ede meeting of income.	ccess to protect identified value in the Agency Administrate and in the community and protected.	alues at risk. trators, the public, ty.
4. Operational Period	d Command Emphasis:				
-	ns to achieve incident object	ives.			
General Situational A	 Awareness:				
thunderstorms in Chance of Wettin 20ft Winds W at 4 Ridgetop Winds W	g Rain 85%. LAL 2. Haines 4-8mph, Gusty and erratic will be not	Index 3, Max Temp (inds expected near t	61°-68°F. Min RH	57%-62%.	
6. Incident Action Pla	an (the items che	ecked below are included	in this Incident Action	Plan):	
X ICS 202 X ICS 203 X ICS 204 X ICS 205 ☐ ICS 205A X ICS 206	☐ ICS 207 X ICS 208 X ICS 220 ☐ Map/Chart X Weather Forecast/Tide	Ot X X X	ner Attachments: COVID MESSAGI	E & SCREENING TOOL FINANCE MESSAGE S & SCHEDULE	
	OTHER COST TO	11 PRINT		lo:	
7. Prepared by:		ition/Title: PSC3		Signature:	
8. Approved by Incid				Signature:	
ICS 202	IAI	P Page		Date/Time: 09/09/2021 170	J

ORGANIZATION ASSIGNMENT LIST (ICS 203)

1. Incident Name:			2. Operational	Period:						
GREEN RIDG	E		Date/Tim 09/10/20		FRI	(Date/Time T			
3 Incident Comm	ander	(s) and Command Staff:			7. Operations Section:		707 107202 1 2			
		MITCH KETRON 4			•	TERI	RY FI I FR	R 828.779.2081		
	10,00	JAMES PURSWEL						406.239.3824		
DE	PUTY	KEITH FIELDS 423			1 LANING OF O	+00.200.002+				
SAFETY OFF	ICER	SAMMY MCFARLA	ND 580.380	.9680	DIVISION/GROUP	K SAM PEARCY				
		HANK MCKINLEY			DIVIDION/ORCO	1		541.410.0203		
INFORMA	TION	CHRIS DERMAN 4	23.888.6738					DARREN KASPER		
OFF	ICER							541.233.3525 (T)		
4 Agency/Organi	zation	Representative(s):			DIVISION/GROUP	G		SAM PEARCY		
Agency/Organiza		Name						541.410.0203		
3		Ivaille						DARIN KEYSE 936.219.8051 (T)		
USFS /	AADM	AARON GAGNON			DIVISION/GROUP	M		CHRIS WITKUS		
		SUSAN PIPER						828.778.2076		
		TOM SCHOENFEL	DED					BRENTON HOLT		
VV <i>F</i>	LOININ	JASON HOERNER						870.715.0402 (T)		
BLUE MT F	IRE 1	CHAD SUNFORD			DIVISION/GROUP	Р		CHRIS WITKUS		
		NOEL HARDIN						828.778.2076 DERRICK ORRELL		
	1							479.886.5385 (T)		
		JEROMY PHINNE			DIVISION/GROUP	S		UNSTAFFED		
GARFIELD CO	FIRE DIST 1	JAMES CLEVELAN	ID			W		UNSTAFFED		
	WFS	DEVIN MCCOSH			DIVISION/GROUP	HEAV	Y EQPT	JAMES BARBERI		
WDFW	- LEO	PAUL MOSMAN						706.970.0838		
USFS LEAD	READ	WILL MARQUARD	Т		7b. Air Operations Bran		DV ELLED	2 000 770 0004		
POMEROY DIST	FMO	TARA MACLEIT			FIELD OPS 8. Finance/Administration			8 828.779.2081		
UMATILLA NF	FIRE	BRETT THOMAS		-				FIT 281 806 1845		
	FETY	PEARL COWAN			CHIEF TAMMY RUSSELL 281.8 DEPUTY KRISTEN MUNDAY 541					
MAN	AGER	1 2/11(2 0017/114			PROCUREMENT UNIT					
5. Planning Section										
		STUART COOMBS								
		SETH D HUDSON		3						
GIS SPECI	ALIST	TRAVIS CLAPP 36 GEOFFREY HOLD		3308						
STATUS/CHE	CK IN	KEDEL SULIMANI								
OTATOGRAFIE	OK IIV	REDEE OOLIWAIN	707.720.000	(1)						
6. Logistics Secti	on:									
•		JASON MCHAN 86	5.223.4415							
		BILL BOWMAN 906								
SUPPLY	UNIT	MIKE MORAN 732.	904.5966							
ORDE	RING	TRAVIS CHADWIC	K 423.994.2	195						
FACILITIES	UNIT	JERRY BROWN 60	6.471.3567	(T)						
GROUND SUP	SUPPORT RANDY PRIVETTE 423.430.3991 (T)		91 (T)							
MEDICAL	MEDICAL UNIT ELAINE FISHER 407.453.0760									
COVID LIA	AISON	JIMMY JOHNSON	541.601.425	3						
9. Prepared By:	Name	SETH D HUDSON		Position/Title:	RESL		Signature:			
	IAP Pa			Date/Time:	09/09/2021 1600					
					20,00,2021 1000					

FINAL Page 1 of 1

Spot Forecast for Green Ridge Wildfire...USFS/ SA-IMT3 Gray National Weather Service Pendleton OR 552 PM PDT Thu Sep 9 2021

Forecast is based on forecast start time of 0600 September 10.

DISCUSSION...A low pressure trough moving into the region will bring showers and some thunderstorms this evening. This cluster of activity is holding up well, and now has a better chance of bringing wetting rains to the area within the next several hours. In the overnight hours more scattered precipitation is possible as the trough continues to move in, with wetting rains likely Friday as a broad swath of showers and some thunderstorms move across Oregon into southern Washington. Overall rainfall amounts look to range between 0.4 to 0.6 inch, and lightning activity will be 2.

TODAY/ FRIDAY

Sky/weather........Cloudy (90-100 percent). Areas of smoke in the morning. Chance of rain showers, then showers with a slight chance of thunderstorms in the CWR......85 percent. LAL....2. Max temperature.....61-68. Min humidity......57-62 percent. Wind (20 ft)......West winds 4 to 8 mph. Gusty and erratic winds expected near thunderstorms in the afternoon. Ridgetop wind......West to northwest winds 5 to 10 mph. Mixing height......1200 ft AGL by late morning. Transport winds.....West around 5 to 10 mph.

FRIDAY NIGHT

Sky/weather..... Mostly cloudy (80-90 percent) then becoming partly cloudy (30-40 percent). Rain showers likely and slight chance of thunderstorms in the evening, then a slight chance of rain showers overnight.

CWR......70 percent.

LAL....2.

Min temperature.....45-49.

Max humidity......91-96 percent.

Wind (20 ft).....Southwest winds 5 to 10 mph. Gusty and erratic winds expected near thunderstorms in the evenina.

Ridgetop wind......West becoming southwest at 8 to 12 mph.

Mixing height......500 ft AGL in the evening and overnight.

Transport winds.....West around 10-15 mph.

Sky/weather.....Sunny (0-10 percent). CWR.....0 percent. LAL....1. Max temperature....60-68. Min humidity......40-47 percent. Wind (20 ft).....Southwest winds 4 to 8 mph. Ridgetop wind......Southwest winds 8 to 12 mph. Mixing height......5600 ft AGL early in the morning. Transport winds.....Southwest around 9 to 14 mph. Haines Index.....3 or very low potential for large plume

dominated fire growth.



mpacts Outlook Fire Weather &

Weather Forecast Office Pendleton, OR Thursday, September 9

Fire Wed		Wa665 Wa665 Subsection Wa660 Wa665 Subsection CR64 Pertraid Resident CR64 CR64	FILE	and dry lightning tonight. Scattered thund	lightning Friday 6 • LAL 2-4 • Heavy rain will limiting the the
	Mon, Sep 13				
	Sun, Sep 12				
	Sat, Sep 11				
	Fri, Sep 10	Isolated	Breezy	Scattered Storms Heavy Rain	Scattered Storms Heavy Rain
	Thu, Sep 9		Breezy	Chance Storms Breezy	Chance Storms
L	SUBREGIONS	Columbia Basin	East Slopes and Eastern Gorge	Central Oregon	Eastern Mountains

eather Sub-regions

7	2	9	4	
St.doe National Forest	Clearwase National Popesi BITTERRO	Magnero Forest MTIO	D403 (D475)	ib421 Est CSA
Alene Nation of Fore st. ID101	Lewiston Orchwas Ne IPPero Reservation		5	ID420 Boise DeLorme, HERE Es
Spokane Control of the Control of th		CRESS CONTROL OF CRESS	Norests Norests	EPA NPS, FAO, NOAA, USGS DeLame, HERE, Est (CS)
7	J Tools	ORGE STATES	M O U N 7 A Maleur National Rosest OR642	EPA, NPS, FA
wA673	Kenneyck	40 /	C C E M O	ORG36
A682 enatchee	WA676 akima ama wa675	1580	Ochoco Special OREGON	OFFESS CONFESS
Alpha Lala Miderra WASHII	WASSEL HARDS NAMED AND ADDRESS	THE STATE OF THE S	Spen 0s Reservation OR610 Bend Rechusion	OR611
Seattle WA654 Febra657	对外	7437	ORGOS (Mismette Organica Volume Service Organica Volume Service Organica Volume Service Organica Volume Organi	Fire Weather Watch
+ 1	WASSI WASSS WASSS WASSS WASSS	Salem OF Solem OF Portland	N 2 1 1 1 1 1 1 1 1 1 1 1 1 1 1 1 1 1 1	Fire Re-

S. Central Oregon OR610, OR611, Eastern Gorge WA639, WA681, OR639 OR640

East Slopes and

.. Columbia Basin

OR641, WA641,

WA675

- **Eastern Mountains** OR643, OR645, WA643, WA645, OR642, OR644

her Concerns:

with abundant lightning g this afternoon and

derstorms with abundant & Friday night.

vill accompany storms, threat of fire starts.

Extreme

Major

Moderate

Minor

Little to None

Impact Levels

Weather Forecast Office

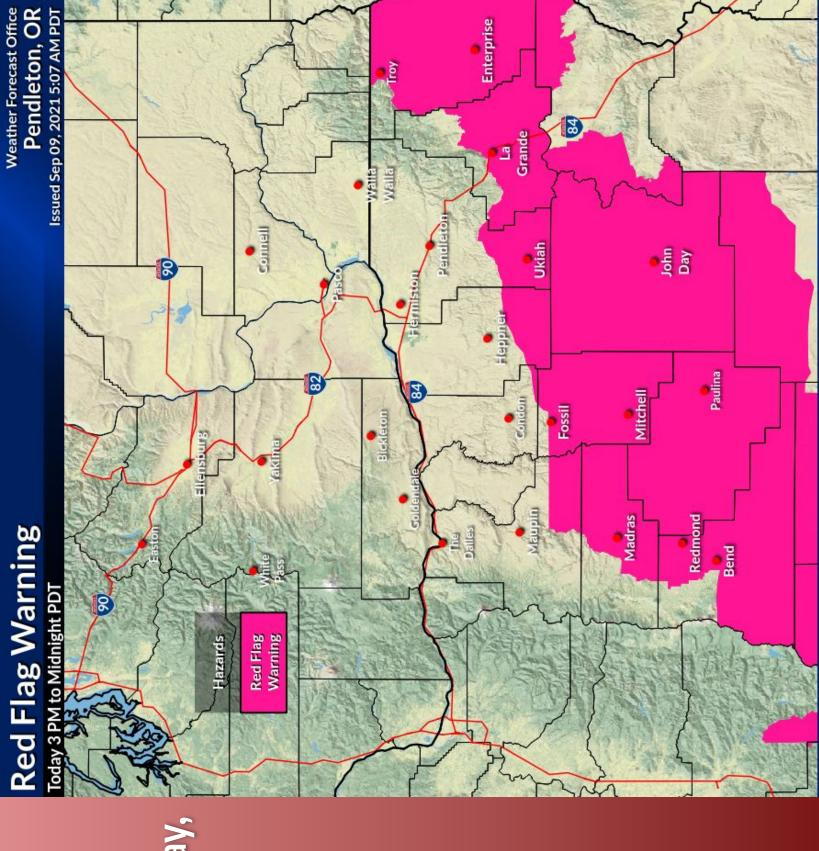
Pendleton, OR

Thursday, September 9

- Thunderstorms expected today and tonight with a risk of abundant lightning and a few dry lightning strikes.
- and through Friday, but with increasing odds of wetting rains. Thunderstorm chances persist overnight
- Oregon with localized flood potential, mainly for wildfire Heavy rainfall possible from central through northeast burn scars.
- A few strong to severe storms possible Friday with low confidence in severe storm occurrence.

Confidence

Thunderstorms This afternoon and tonight - High (80-90%) Severe thunderstorms Friday - Low (10-20%) Thunderstorms Friday - Very High (100%) Locally heavy rainfall - High (80-90%)













weather.gov/pdt

f 💟 🕨 NWSPendleton

			Controlled	l Unclassi	fied Info	mation/	/Basic				
1. Incident Name:						3.					
GREEN RIDGE						Branc	ch:		Division/Grou	р	
2. Operational Period:											
Date/Time From:			Date/Time To	e/Time To:					K		
	FRI	0	9/10/2021 210	1 2100 FRI							
4.				Operations	s Personn	el					
FIELD OPERATIO	NS TERRY I	ELLER 8	828.779.2081		DIVISIO	ON/GROU	JP SUPERV		R SAM PEARCY 541.410.0203		
PLANNING OPERATIO	NIC WATT	DALINI A	106 230 3834						DARREN KASPEI	R 541.233.3525 (T)	
PLANNING OFERATIO	WIAII	FALIN 4	100.239.3024								
5.			Reso	urces Assiç	gned this	Period					
Strike Team / Tasl							Number				
Resource Desig	•		LWD		Leader		Persons		o Off PT./Time	Pick Up PT./Time	
O-730.9 TFLD CHARLIE GRA	ΛY		09/16				1	DAYTO	DN/0630	DAYTON/2100	
O-730.25 TFLD MATT DELAN	NEY		09/16				1	DAYTO	DN/0630	DAYTON/2100	
E-127 ENG4 HI COUNTRY			09/20	BRIAN BL	JRNETTE		3	DAYTO	DN/0630	DAYTON/2100	
E-345 ENG3 SCHOLL FIRE &	FUELS MGN	ΊΤ	09/17	CARLOS	ALEMAN		2	DAYTO	DN/0630	DAYTON/2100	
E-285 ENG4 ICE CRESCENT	•		09/11	GARY FR	EITAG		3	DAYTO	DN/0630	DAYTON/2100	
O-723 WFM2 WARM SPRING	SS - WF MOD	ULE	09/13	JOEL THO	JOEL THOMPSON 10 N			MIDWA	AY/0630	MIDWAY/2100	
E-2 WTT2 CHRISTMAN TRU	CKING GR		09/17	CALVIN C	HRISTMA	۸N	1	DAYTO	DN/0630	DAYTON/2100	
E-299 WTS2 VEGETATION S	OLUTIONS		09/19	ADAM CC	DLE		2	DAYTO	DN/0630	DAYTON/2100	
E-93 DOZ2 ALPINE FOREST	GR (R&R 9/0	03&04)	09/18	RUSTY B	RIGGS		2	DAYTO	DN/0630	DAYTON/2100	
E-85 DOZ3 BRUCE YOUNG I	LOGGING GR		09/12	JOSH MIL	TENBER	GER	2	DAYTO	DN/0630	DAYTON/2100	
E-353 MAST2 STEVE HOFBA	AUER		09/21	STEVE HOFBAUER 2 D.			DAYTO	DN/0630	DAYTON/2100		
							†				
O-737 EMPF LIBBY SHROYE	R		09/17				1	DAYTO	DN/0630	DAYTON/2100	
O-604.5 SOFR RICH HARND	EN		09/12				1	DAYTO	DAYTON/0630 DAYTON/2100		
6. Control Operations/Work A	ssignments:						1				
Provide point protection	for structur	es with	nin the divis	sion.							
Keep fire North of FS Ro	oad 4608 ar	nd Eas	st of FS Roa	ad 46.		_					
Patrol and mop-up from 7. Special Instructions:	Div. G/K br	eak S	outh to God	lman Stag	ging and	East to	DP-260.				
8.			Division	n/Group Co	mmunicat	tion Sum	marv				
Function	Channel	Т	RX Frequency		RX Tone	Т	TX Frequer	ov NIAA	TX Tone/NA	Mode	
TACTICAL	4		166.72501	·	151.		166.725		151.4	A	
COMMAND	8		173.77501		131.		164.825		167.9	A	
COMMAND	11		173.77501		131.		164.825		156.7	A	
AIR TO GROUND	13		168.2750		000.	-	168.275		000.0	A	
AIR TO GROUND	14		168.52501		000.		168.525		000.0	A	
AIR GUARD						100.0 168.6250N 110.9			A		
9. Prepared By (Resource Un				ved By (Pla					Date	Time	
SETH D HUDSON, RESL	,			JART COOM	_		•		09/09/2021	1600	

	COLLEGE CHOCK						
1. Incident Name:			3.				
GREEN RIDGE			Branch:	Division/Group			
2. Operational Period:							
Date/Time From:	Date/Time To:			K			
09/10/2021 0630 FRI	09/10/2021 2100	FRI					
4.	Opera	ations Personn	el				
FIELD OPERATIONS TERR	Y ELLER 828.779.2081	DIVISIO	ON/GROUP SUPERVISOR	SAM PEARCY 541.410.0203			
				DARREN KASPER 541.233.3525 (T)			
PLANNING OPERATIONS WYA	T PALIN 406.239.3824						
7. Special Instructions:							

SOFRs will rove Division, checking in with Division Supervisor.

Please ensure 3/32" fish screens are used at all draft sites in Panjab Creek, Touchet, and Tucannon Rivers. Inventory all accountable items of water delivery within Division, and report information to Planning Ops.

Division/Group Communication Summary												
Function	Channel	RX Frequency N/W	RX Tone/NAC	TX Frequency N/W	TX Tone/NAC	Mode						
TACTICAL	4	166.7250N	151.4	166.7250N	151.4	А						
COMMAND	8	173.7750N	131.8	164.8250N	167.9	А						
COMMAND	11	173.7750N	131.8 164.8250N		156.7	A						
AIR TO GROUND	13	168.2750N	0.000	168.2750N	000.0	A						
AIR TO GROUND	14	168.5250N	0.000	168.5250N	000.0	A						
AIR GUARD	16	168.6250N	168.6250N	110.9	A							
9. Prepared By (Resource U	nit Leader)	Approved By	(Planning Section C	hief)	Pate	Time						

STUART COOMBS, PSC

1600

09/09/2021

SETH D HUDSON, RESL

1. Incident Name:	. incident Name.											
GREEN RIDGE						Bran	ch:		Division/Grou	р		
2. Operational Period:												
Date/Time From:		Τ	Date/Time To:						G			
	FRI	(09/10/2021 2100	0 F	RI							
4.				Operations								
FIELD OPERATION	ITERRY	'ELLER	828.779.2081		DIVISION	SION/GROUP SUPERVISOR SAM PEARCY 541.410.0203 DARIN KEYSE 936.219.8051 (T)						
PLANNING OPERATION												
5.												
Strike Team / Task Force / Number Number												
Resource Design			LWD		Leader		Persons	Dro	op Off PT./Time	Pi	ck Up PT./Time	
O-730.21 TFLD MATT HUND	09/16				1	DAYT	ON/0630	DAYT	ON/2100			
O-730.26 TFLD DUSTIN DILL	-		09/16				1	DAYT	ON/0630	DAYT	ON/2100	
E-331 ENG6 K&L FIRE LLC			09/17	BRYAN CF	RAWLEY		2	DAYT	ON/0630	DAYT	ON/2100	
E-332 ENG6 A-TEAM WILDF	IRE		09/10	RICK SCH	MITTLE		3	DAYT	ON/0630	DAYT	ON/2100	
E-333 ENG6 A-TEAM WILDF	IRE		09/10	SCHIN HA	AKENSO	N	3	DAYT	ON/0630	DAYT	ON/2100	
E-346 ENG5 WEST COAST \	WILDFIRE		09/17	NICK MILL	ER		2	DAYT	ON/0630	DAYT	ON/2100	
E-350 ENG6 EARTH INDUST	RIES LLC		09/16	KRISHAN I	KOCHAR		3	DAYT	ON/0630	DAYT	ON/2100	
E-356 (OLD E-85) ENG4 CHE	WACK WILI	DFIRE	09/24	TIM REINB	BOLD		3	DAYT	ON/0630	DAYT	ON/2100	
E-284 ENG6 EAGLE CAP CO	NTRACTIN	G	09/18	TAYLOR L	ANE		3	DAYT	ON/0630	DAYT	ON /2100	
E-170 WTS3 JTS CONSTRU	CTION GR		09/13	NEAL ELM	ER		1	DAYT	ON/0630	DAYT	ON/2100	
E-340 WTS2 ALL WET WATE	R TRUCKIN	IG	09/20	WILLIAM HOOVER 1			1	DAYT	ON/0630	DAYT	ON/2100	
O-738 EMTF MITCH UPTON			09/18				1	DAYTON/0630		DAYT	ON/2100	
O-739 EMTF TOM HIGH			09/18				1	DAYT	AYTON/0630 DAYTON/2100			
6. Control Operations/Work A	Assignments	S:	.				_	•				
Continue to improve who Patrol and mop up from					_			. M b	reak.			
7. Special Instructions:												
8.			Division/	/Group Com	nmunica	ion Sum	ımarv					
Function	Channe	el I	RX Frequency I	<u> </u>	RX Tone	-	TX Frequer	ncy N/V	V TX Tone/NAC	. T	Mode	
TACTICAL	3		168.6000N		151.	4	168.600		151.4	+	A	
COMMAND	7		173.7750N		131.	8	164.82	50N	151.4	十	Α	
COMMAND	8		173.7750N		131.	8	164.825	50N	167.9		A	
COMMAND	10		173.7750N		131.	8	164.825	50N	146.2	+	A	
AIR TO GROUND	13		168.2750N		000.	0	168.27	50N	000.0	\top	A	
AIR TO GROUND 14 168.5250N						0	168.525	50N	000.0	+	A	
AIR GUARD 16 168.6250N						0	168.62	168.6250N 110.9 A			A	
9. Prepared By (Resource Un	it Leader)		Approv	ed By (Plai	nning Se	ction Ch	nief)		Date		ime	
SETH D HUDSON, RESL			STU	ART COOM	BS, PSC				09/09/2021	160	0	

		Controlled Office	abbilica illioi	mation/Basis					
1. Incident Name:				3.					
GREEN RIDGE				Branch:	Division/Group				
2. Operational Period:									
Date/Time From:		Date/Time To:			G				
09/10/2021 0630 FRI		09/10/2021 2100 FRI							
4.		•	ntions Personn	el					
FIELD OPERATIONS	TERRY I	ELLER 828.779.2081	DIVISIO	ON/GROUP SUPERVISOR	SAM PEARCY 541.410.0203				
					DARIN KEYSE 936.219.8051 (T)				
PLANNING OPERATIONS	WYATT	PALIN 406.239.3824							
7 Special Instructions									

SOFRs will rove Division, checking in with Division Supervisor.

Please ensure 3/32" fish screens are used at all draft sites in Panjab Creek, Touchet and Tucannon Rivers.

Be aware of new TAC channel.

Inventory all accountable items of water delivery within Division, and report information to Planning Ops.

8.	B. Division/Group Communication Summary											
Function	Channel	RX Frequency N/W	RX Tone/NAC	TX Frequency N/W	TX Tone/NAC	Mode						
TACTICAL	3	168.6000N	151.4	168.6000N	151.4	А						
COMMAND	7	173.7750N	131.8	164.8250N	151.4	A						
COMMAND	8	173.7750N	131.8 164.8250N		167.9	А						
COMMAND	10	173.7750N	131.8	164.8250N	146.2	А						
AIR TO GROUND	13	168.2750N	0.000	168.2750N	0.000	A						
AIR TO GROUND	14	168.5250N	0.000	168.5250N	0.000	А						
AIR GUARD	16	168.6250N	0.000	168.6250N	110.9	А						
9. Prepared By (Resource U	Jnit Leader)	Approved By	y (Planning Section C	hief)	ate	Time						
SETH D HUDSON, RESL		STUART C	OOMBS, PSC	9/09/2021	1600							

Controlled Unclassified Information//Basic											
1. Incident Name:				3.							
GREEN RIDGE				Brand	ch:		Division/Group)			
2. Operational Period:											
Date/Time From:		Date/Time To:					M				
	FRI	09/10/2021 2100	FRI								
4.		Oper	ations Pers	onnel							
FIELD OPERATION	ONS TERRY ELLE	R 828.779.2081	DIV	/ISION/GROU	UP SUPER\		CHRIS WITKUS 82 BRENTON HOLT 8				
PLANNING OPERATION	ONS WYATT PALIF	N 406.239.3824									
5.	5. Resources Assigned this Period										
Strike Team / Tas	sk Force /				Number	Ι					
Resource Desi	gnator	LWD	Lead	der	Persons	Dro	p Off PT./Time	Pick Up PT./Time			
E-239 AMBU3 OLYMPIC AMB	3O 7	09/15			2	DP-17/	/0630	DP-17/2100			
O-730.6 SOFR AARON GREY	,	09/16			1	ROSE	SPIKE/0630	ROSE SPIKE/2100			
6. Control Operations/Work	Assignments:	1 1									
Pull unneeded hose lays within the division and backhaul to Rose Spike. Pull pumps within division and backhaul them to Rose Spike. Monitor fire behavior within division. Continue mop-up operations where needed within the division.											
7. Special Instructions:											
SOFRs will rove Divisio Please ensure 3/32" fish				b Creek, T	ouchet, a	nd Tu	cannon Rivers.				
Inventory all accountabl	e items of water	delivery within Di	vision, and	d report inf	ormation	to Pla	nning Ops.				
8.			-								
0.		Division/Gro	T	-	-		T	T			
Function	Channel	RX Frequency N/W	+	one/NAC	TX Frequer	-		Mode			
TACTICAL	1	168.0500N	1	151.4	168.050	00N	151.4	A			
COMMAND	6	173.7750N		131.8	164.82		127.3	A			
COMMAND	9	173.7750N	1	131.8	164.82	50N	123.0	A			
AIR TO GROUND	13	168.2750N	(0.00	168.27	50N	0.000	A			
AIR TO GROUND	14 168.5250N			0.00	168.52	50N	0.000	А			
AIR GUARD	(0.000	.0 168.6250N 110.9			A					
9. Prepared By (Resource Ur	nit Leader)	Approved E	By (Planning	Section Ch	ief)		Date	Time			
SETH D HUDSON, RESL		STUART	COOMBS, P	SC			09/09/2021	1600			

3.

GREEN RIDGE		Branch:			Division/Group						
2. Operational Period:											
Date/Time From:		Date	Time To:						Р		
	FRI	09/10/	2021 210	00 FF	RI						
4.				Operations F	Personn	el					
FIELD OPERATION	ONS TERRY	ELLER 828.7	79.2081		DIVISIO	N/GROU	JP SUPER\	'ISOR	CHRIS WITKUS 82 DERRICK ORRELI		
PLANNING OPERATION	ONS WYATT	PALIN 406.23	39.3824								
5.			Resou	ırces Assign	ed this	Period					
Strike Team / Tas Resource Des			LWD		Leader		Number Persons	Dro	op Off PT./Time	Pi	ick Up PT./Time
O-727 TFLD JAMES ORTA			09/15				1	ROSE	SPIKE/0630	ROS	E SPIKE/2100
HC2 UMATILLA VETERANS (LEND/LEASE)	09/10	SAM BOWE	ΞN		17	ROSE	SPIKE/0630	ROS	E SPIKE/2100
C-129 GREYBACK FORESTR	RY 9		09/17	KEVIN DUV	/ALL		20	ROSE	SPIKE/0630	ROS	E SPIKE/2100
E-335 ENG6 FLASHBACK F	IRE		09/23	MICHAEL R	RIVICH		2	ROSE	SPIKE/0630	ROS	E SPIKE/2100
E-349 ENG4 BLAZE RUNNE	RS INC		09/16	JERRY FUC	GATE		3	ROSE	SPIKE/0630	ROS	E SPIKE/2100
O-743 EMPF ASHLEY JOHNS	SON		09/20				1	ROSE	SPIKE/0630	ROS	E SPIKE/2100
O-730.23 SOFR STACY LOVE	ELL		09/16				1	ROSE	SPIKE/0630	ROS	E SPIKE/2100
6. Control Operations/Work	Assignments	<u> </u>						<u> </u>			
Monitor and patrol from Assist Supply with retrie Continue cold trailing ar Peak.	eving unuse	d water del	ivery ed	quipment.	east sed	ction of	40 Road	and a	long Rd 4030 to	war	ds Diamond
7. Special Instructions:											
SOFRs will rove Divisio Please ensure 3/32" fisl						reek, To	ouchet, a	nd Tu	cannon Rivers.		
Inventory all accountable	le items of v	water delive	ry withi	in Division,	and re	port info	ormation	to Pla	inning Ops.		
8.			Division	/Group Com	municat	ion Sum	mary				
Function	Channe	l RX F	requency	N/W	RX Tone	/NAC	TX Frequer	ncy N/V	V TX Tone/NAC	;	Mode
TACTICAL	2	1	68.2000N	1	151.4	4	168.200	00N	151.4	\perp	Α
COMMAND	7	1	73.7750N	1	131.8	3	164.825	50N	151.4		Α
COMMAND	10	1	73.7750N	1	131.8	3	164.825	50N	146.2		Α
AIR TO GROUND	13	1	68.2750N	1	000.0)	168.275	50N	000.0		Α
AIR TO GROUND	14	68.5250N	000.0)	168.52	50N	000.0		А		
AIR GUARD	16	1	68.6250N		000.0		168.62		110.9	\perp	Α
9. Prepared By (Resource Ui	nit Leader)		Appro	ved By (Plan	ining Se	ction Chi	ief)		Date	T	ïme

STUART COOMBS, PSC

1600

09/09/2021

SETH D HUDSON, RESL

1. Incident Name:

			Contro	olled Und	classifie	ed Info		/Basic		,		
1. Incident Name:							3.					
GREEN RIDGE							Branc	ch:		Division/Grou	p	
2. Operational Period:												
Date/Time From:		Т	Date/Tim	e To:						S		
09/10/2021 0630 F	FRI	0	9/10/202	1 2100	FF	RI						
4.		•		Ope	rations F	Personn	el			•		
FIELD OPERATION	NS TERR	Y ELLER 8	328.779.2	:081		DIVISION	ON/GROU	JP SUPERV	/ISOR	UNSTAFFED		
PLANNING OPERATIO	NS WYAT	T PAI IN 4	106.239.3	824								
5.	•		R	Resources	s Assign	ed this	Period			•		
Strike Team / Tasi			1	<u></u>				Number		on Off DT /Time		Diela Lie DT /Tiese
Resource Desig	gnator		LW	ט		Leader		Persons	Dr	op Off PT./Time	Р	Pick Up PT./Time
UNSTAFFED												
6. Control Operations/Work A	ssignmen	ts:										
7. Special Instructions:												
8. Division/Group Communication Summary												
Function	Chanr	nel F	RX Frequ	ency N/W	/ F	RX Tone	/NAC	TX Frequer	icy N/\	W TX Tone/NAC	;	Mode
TACTICAL	1		168.0	500N		151.	4	168.050	00N	151.4		Α
COMMAND	7		173.7	750N		131.	8	164.825	50N	151.4		Α
COMMAND	8		173.7	750N		131.	8	164.825	50N	167.9		Α
COMMAND	10		173.7	750N		131.	8	164.82	50N	146.2		Α
AIR TO GROUND	13		168.2	750N		000.	0	168.27	50N	0.000		Α
AIR TO GROUND	14		168.5	250N		000.	0	168.525	50N	000.0	\top	А
AIR GUARD	16		168.6	250N		000.	0	168.62	50N	110.9		А
9. Prepared By (Resource Un	it Leader)		Α	pproved	By (Plan	ning Se	ction Chi	ief)		Date	ΤĠ	Гіте
SETH D HUDSON, RESL				STUART	СООМЕ	SS, PSC				09/08/2021	21	12

		Coi	ntrolled	Unclassified			Basic			
1. Incident Name:						3.				
GREEN RIDGE						Brancl	h:		Division/Group)
2. Operational Period:										
Date/Time From:		Date/	Time To:						W	
09/10/2021 0630	FRI	09/10/2	2021 2100) FRI						
4.			(Operations Pe	rsonne	ı				
FIELD OPERATI	ONS TERRY EI	LER 828.7	79.2081	D	DIVISIO	N/GROU	P SUPERV	ISOR	UNSTAFFED	
PLANNING OPERATI	ONE WATER	ALINI 406 00	00 2024							
PLANNING OPERATION	UNS WYATT P.	ALIN 406.23	9.3624							
5.			Resou	rces Assigned	d this P	eriod				
Strike Team / Ta		Т					Number			
Resource Des	ignator		LWD	Le	eader		Persons	Dro	op Off PT./Time	Pick Up PT./Time
UNSTAFFED										
6. Control Operations/Work	Assignments:									
7. Special Instructions:										
8. Division/Group Communication Summary										
Function	Channel	RX Fr	equency l	N/W RX	(Tone/N	NAC T	ΓX Frequen	cy N/V	V TX Tone/NAC	Mode
TACTICAL	4	16	66.7250N		151.4		166.725	50N	151.4	A
COMMAND	7	17	73.7750N		131.8		164.825	50N	151.4	A
COMMAND	8	17	73.7750N		131.8		164.825	50N	167.9	A
COMMAND	10	17	73.7750N		131.8		164.825	50N	146.2	A
AIR TO GROUND	13	16	68.2750N		0.000		168.275	50N	000.0	A
AIR TO GROUND	14	16	68.5250N		0.000		168.525	50N	000.0	А
AIR GUARD	16	16	68.6250N		0.000		168.625	50N	110.9	А
9. Prepared By (Resource U	nit Leader)	•	Approv	red By (Planni	ing Sec	tion Chie	ef)		Date	Time
SETH D HUDSON, RESL				ART COOMBS,					09/08/2021	2112

_		Controlled	Unclassified	Infor	mation//E	Basic		,	
1. Incident Name:					3.				
GREEN RIDGE					Branch	:		Division/Grou	лb
2. Operational Period:									
Date/Time From:	D	ate/Time To:						HEAVY	EQPT
09/10/2021 0630 FRI	09/	/10/2021 210	0 FRI						
4.			Operations Per	rsonn	el				
FIELD OPERATIONS TERRY	ELLER 82	8.779.2081	D	IVISIO	N/GROUF	SUPERV	ISOR	JAMES BARBER	I 706.970.0838
PLANNING OPERATIONS WYATT	ΓPALIN 40	6.239.3824							
5.		Resou	urces Assigned	this	Period				
Strike Team / Task Force / Resource Designator		LWD	Le	ader		Number Persons	Dro	op Off PT./Time	Pick Up PT./Time
O-729 EQPM JOHN MANDERSCHEID		09/14				1	ROSE	SPIKE/0630	ROSE SPIKE/2100
O-730.30 HEQB LELAND BASS		09/16				1	ROSE	SPIKE/0630	ROSE SPIKE/2100
O-726 HEQB CALEB SETZER (T) (LEND	/LEASE)	09/12				1	ROSE	SPIKE/0630	ROSE SPIKE/2100
O-752 HEQB RYAN GRANT		09/20				1	ROSE	SPIKE/0630	ROSE SPIKE/2100
E-336 GRD RUDE LOGGING TYPE 1		09/20	SHAWN SKID	GEL		2	ROSE	SPIKE/0630	ROSE SPIKE/2100
E-342 EXCA DELANGE ENTERPRISES	TYPE 1	09/12	PETER DELA	NGE		2	ROSE	SPIKE/0630	ROSE SPIKE/2100
E-344 EXCA TODD HALEY		09/13	VINCE JEPPS	SEN		2	ROSE	SPIKE/0630	ROSE SPIKE/2100
E-352 WTS2 UPPER VALLEY EXCAVATI	NG	09/18	DOTTIE SALII	BY		1	ROSE	SPIKE/0630	ROSE SPIKE/2100
E-355 EXCA4 DIRT DIGGERS ENTERPR	ISES	09/22				2	ROSE	SPIKE/0630	ROSE SPIKE/2100
6. Control Operations/Work Assignments	s:								•
Grade 40 road as required checkin Work with division to repair suppre				d.					
7. Special Instructions:									
Support Divisions as needed. SOFRs will rove group operations.	, checkin	g in with G	roup Superv	isor.					
Inventory all accountable items of	water de	livery with	in area of ope	eratio	ons, and	report in	forma	ation to respect	tive DIVS.
Use TAC channel of Division wher	e resour	ce is worki	ng.						

8.		Division/Grou	p Communication Sur	mmary		
		Division/Grou	p Communication Sur	illiai y		
Function	Channel	RX Frequency N/W	RX Tone/NAC	TX Frequency N/W	TX Tone/NAC	Mode
TACTICAL	1	168.0500N	151.4	168.0500N	151.4	A
TACTICAL	2	168.2000N	151.4	168.2000N	151.4	A
TACTICAL	3	168.6000N	151.4	168.6000N	151.4	А
TACTICAL	4	166.7250N	151.4	166.7250N	151.4	А
COMMAND	7	173.7750N	131.8	164.8250N	151.4	A
COMMAND	9	173.7750N	131.8	164.8250N	123.0	А
COMMAND	10	173.7750N	131.8	164.8250N	146.2	А
AIR GUARD	16	168.6250N	0.000	168.6250N	110.9	А
9. Prepared By (Resource U	nit Leader)	Approved B	y (Planning Section C	hief)	Date	Time
SETH D HUDSON, RESL		STUART C	COOMBS, PSC	C	09/09/2021	1600

AIR OPERAT	AIR OPERATIONS SUMMARY 220		Prepared By: Kevin Kozak	Prep	Prepared: 09/07/2020	2020	Prepared Time: 1600	e: 1600
1. INCIDENT N	1. INCIDENT NAME: Green Ridge / Lick Creek		2. OPERATIONAL PERIOD 9/8/2021 to 9/10/2021		START TIME: 0730	END TIME: 2000	Sunrise: See below	See below
3. REMARKS (S	afety Notes, Hazar	rds, Air Operations Sp	3. REMARKS (Safety Notes, Hazards, Air Operations Special Equipment, etc.).		4. READY AI	4. READY ALERT AIRCRAFT:	4. TFR: NOTAM 1/4079	620
	AVIATION S	AVIATION SAFETY IS A TEAM EFFORT	AM EFFORT			IA: 9EV	25nm E Wal Walla Walla	25nm E Walla Walla WA near Walla Walla VOR/DME (ALW)
M HVY I AND	LIM OT SNOISSIN	LIGATE FOR HAZA	ANA! YZE MISSIONS TO MITIGATE FOR HAZARDS AND REDIICE RISKS	· ·	Medivac:	Medivac: 9EV @ KALW	5nm radius from 46°07'26"N,117°45'22"	rom 117°45'22"
• IF A MISSIO	N FEELS UNSA	FE, IDENTIFY SAF	IF A MISSION FEELS UNSAFE, IDENTIFY SAFE ALTERNATIVES!	<u> </u>	Life Fligh	Life Flight @ Walla Walla	Surface – 10,000MSL),000MSL
SMOKE INV ACTIVE MIL	SMOKE INVERSIONS MAY E ACTIVE MILITARY ROUTES	SMOKE INVERSIONS MAY BE PRESENT IN THE MORNING ACTIVE MILITARY ROUTES	SMOKE INVERSIONS MAY BE PRESENT IN THE MORNING HRS. ACTIVE MILITARY ROUTES		<i>Order throu</i> See Medic	Order through Communications See Medical Plan in the IAP	From 9 Sep To 22 Sep 2	From 9 Sep 2021 at 1400UTC To 22 Sep 2021 at 0300UTC
							DATE SUNRISE SUNSET 9/10/21 06:25 19:13 9/11/21 06:27 19:11 9/12/21 06:28 19:09	ISE SUNSET 25 19:13 27 19:11 28 19:09
6. PERSONNEL	NAME	PHONE #	7. FREQUENCIES A	MA	FM 8A	8A. FIXED-WING Ordering		
oso	Terry Eller	828-779-2081		132.4500	A	AIRTANKERS/LEAD PLANES: ATGS order through Dispatch	VES: ATGS order	through Dispatch
HMGB 9EV	Nathan Gilmore Erik Olsen (9/8)	605-941-1036 702-290-5299	A/A (Secondary) 134.	134.0250	## A Q H & F	8B. Aerial Supervision / Personnel / Location AIR ATTACK Platforms: Order through Operations, then La Grande HELICOPTER MISSIONS: Order through La Grande on forest repeater.	ersonnel / Locat Order through Order through La Grande on "La Gr	ion Grande ande Air"

9. HELICOPTERS

FAA N#	ΥT	TY MAKE/ MODEL	BASE	START AVAIL	AVAIL	REMARKS	FAA N#	ΤΥ	MAKE/ MODEL	BASE	START	AVAIL	REMARKS
359EV	3	AS 350 B3	RWS	0800	0830	EU, Initial							
						Attack,							
						Bucket,							
						Recon, Cargo							

2021.greenridge.finance@firenet.gov

168.6250 TX 110.9

AIRGUARD

541-963-7171

AC Desk

Blue Mountain Interagency Dispatch

155.3400 | Send All Aviation Costs to:

168.2750 Cottonwood: RX: 173.7750 T:131.8 TX: 164.8250 T:127.3

168.5250

A/G (Secondary)

VMED 28

A/G (Primary)

INCIDENT RADIO COMMUNICATIONS PLAN (ICS 205) Controlled Unclassified Information//Basic

1 Incident Name	ame.		0 C	2 Date/Time Prenared:		3 One	3 Onerational Period				_
	5			arc) I III c I c bai ca:		5					_
GREEN RIDGE	IDGE		Date:	te: 09/08/2021			Date/Time From:		Da	Date/Time To:	
	1		Time:			io	09/10/2021 0630	FRI	09/1	09/10/2021 2100 FRI	
4. Basic Radio Channel Use:	io Chan	inel Use:									
Zone Group	# G	Function	Channel Name/Trunked Radio System Talkgroup	o Assignment	RX Freq	RX Tone/NAC	TX Freq	TX Tone/NAC	Mode (A,D, or M)	Remarks	
BR1/BR2	-	TACTICAL	TAC 1	DIV M & DIV S	168.0500N	151.4	168.0500N	151.4	A		
BR1/BR2	2	TACTICAL	TAC 2	DIV P	168.2000N	151.4	168.2000N	151.4	٧		
BR1/BR2	က	TACTICAL	TAC 3	DIV G	168.6000N	151.4	168.6000N	151.4	Υ		
BR1/BR2	4	TACTICAL	TAC 4	DIV K & DIV W	166.7250N	151.4	166.7250N	151.4	Ф		
BR1/BR2	2	TACTICAL	UMF-TAC	IA TAC	168.2375N	131.8	168.2375N	131.8	Ф		
BR1/BR2	9	COMMAND	COTTNWD	ALL DIVS	173.7750N	131.8	164.8250N	127.3	4	18 MILES SE OF POMEROY	
BR1/BR2	7	COMMAND	DIAMOND PK	ALL DIVS	173.7750N	131.8	164.8250N	151.4	4	20 MILES S OF POMEROY	
BR1/BR2	80	COMMAND	OR BUTTE	ALL DIVS	173.7750N	131.8	164.8250N	167.9	4	15 MILES S OF POMEROY	
BR1/BR2	6	COMMAND	ROBERTSON	ALL DIVS	173.7750N	131.8	164.8250N	123.0	A	NW OF POMEROY	
BR1/BR2	10	COMMAND	SADDLE	ALL DIVS	173.7750N	131.8	164.8250N	146.2	٧	29 MILES SE OF POMEROY	
BR1/BR2	1	COMMAND	TALLOW FL	ALL DIVS	173.7750N	131.8	164.8250N	156.7	A	20 MILES S OF POMEROY	
BR1/BR2	12	AIR TO GROUND	A/G 9	IA A/G	166.9125N	0.000	166.9125N	0.000	Υ		
BR1/BR2	13	AIR TO GROUND	A/G PRI	ALL DIVS	168.2750N	0.000	168.2750N	0.000	A		
BR1/BR2	41	AIR TO GROUND	A/G SEC	ALL DIVS	168.5250N	0.000	168.5250N	0.000	۷		
BR1/BR2	15	AIR TO GROUND	VMED28	MEDEVAC	155.3400N	0.000	155.3400N	0.000	Υ	MEDEVAC	
BR1/BR2	16	AIR GUARD	AIR GUARD	AIR GUARD	168.6250N	0.000	168.6250N	110.9	4	USE FOR AIRCRAFT EMERGENCY CONTACT	
5. Special Instructions:	struction	ns:									
6. Prepared By) 32	(Communicati	(Communications Unit Leader)	Name: BILL BOWMAN, LSC	AN, LSC		Ö	Signature:			
ICS 205				IAP Page			Q	Date/Time: 09/0	09/08/2021 2112		

Controlled Unclassified Information//Basic FINAL

INCIDENT RADIO COMMUNICATIONS PLAN (ICS 205) Controlled Unclassified Information//Basic

	4	- i	:			
1. Incident Name:	Z. Da	Z. Date/I ime Prepared:	3. Operational Period:			
GREEN RIDGE	Date: Time:	»: 09/08/2021 »: 2112	Date/Time From: 09/10/2021 0630	FRI	Date/Time To: 09/10/2021 2100	FRI
GR090421 DPH: PRESS & HOI KNG: LOOK AT ZON DISPATCH CALL SI	GR090421 DPH: PRESS & HOLD # KEY TO CHECK VERSION KNG: LOOK AT ZONE LABEL DISPATCH CALL SIGN = "LA GRANDE" or "BLUE MOUNTAIN DISPATCH"	OUNTAIN DISPATCH"				
6. Prepared By	(Communications Unit Leader)	Name: BILL BOWMAN, LSC		Signature:		
ICS 205		IAP Page		Date/Time: 09/08/2021 2112	112	
		Controlled Unclassified Information//Basic	ion//Basic			Page 2 of 2

CORONAVIRUS SAFETY

LIMIT THE SPREAD OF GERMS AND PREVENT INFECTION

Recommends the following steps to help prevent the spread of germs during this situation:

- Practice social distancing by keeping about six feet from others if you must go out in public.
- Wash your hands often with soap and water for at least 20 seconds, especially after being in a public place, or after blowing your nose, coughing or sneezing. If soap and water are not readily available, use a hand sanitizer with at least 60% alcohol.
- Avoid touching your eyes, nose or mouth with unwashed hands.
- Avoid close contact with people who are sick.
- Cover your nose and mouth with a tissue when coughing or sneezing; throw used tissues in the trash. If a tissue isn't available, cough or sneeze into your elbow or sleeve, not your hands.
- Clean and disinfect frequently touched surfaces daily.
- If surfaces are dirty, clean them use detergent or soap and water prior to disinfection. Full information on how to disinfect found here.
- You should wear a facemask when you are around other people (e.g., sharing a room or vehicle).

According to the CDC, COVID-19 symptoms include fever, shortness of breath and a cough. Symptoms may appear 2-14 days after exposure. Contact Medical Unit Leader for medical advice if you think you have been exposed to COVID-19 and develop symptoms.

COVID SCREENING TOOL

Today or in the past 24 hours, have you had any of the following symptoms¹?

Symptom
Cough more than expected?
Shortness of breath or difficulty breathing?
Fever? Chills?
Muscle pain, outside your normal for firefighting?
Sore throat?
New loss of taste or smell?
Fatigue, outside your normal for firefighting?
Headache, outside your normal for firefighting?
Congestion or runny nose, outside your normal for firefighting?
Nausea or vomiting
Diarrhea
* Take temperature with no-touch thermometer, if available *

Instructions for Screening

Item	What to Do
If resource has a cough that is more than expected, shortness of breath or difficulty breathing, or any other symptoms listed.	DO NOT MOBILIZE
At Entries:	DO NOT ANNOUNCE
Consider adequate number of personnel needed for screening. Although medical personnel are ideal, screeners do not have to be medically trained.	Ask individual to step aside and follow the steps below.
If resource has cough, shortness of breath or difficulty breathing, or any other listed symptoms including fever (over 100.4) at entry.	

Steps to follow
Escort symptomatic individual to isolation area.
Isolation support personnel should begin documentation.
Have symptomatic individual contact Supervisor for further direction.
Notify public health officials.
Have individual transported as appropriate.
Protect and secure any collected Personal Identifiable Information (PII) or Personal Health Information (PHI).

¹ Symptoms of Coronavirus

https://www.cdc.gov/coronavirus/2019-ncov/symptoms-testing/symptoms.html

LOGISTICS Hours of Operation

ALL ORDERS approved with ICS-213 through Division Supervisor and sent to: **2021.greenridge.ordering@firenet.gov**

ANTICIPATE NEEDS AND ORDER EARLY!

ICP MEALS: Pomeroy District Office @ ICP

BREAKFAST: 0600-0800

DINNER: 1800-2030

LUNCHES: for Pickup at Reefer @ ICP

ROSE SPIKE MEALS

BREAKFAST: 0600

DINNER: 1930

LUNCHES: for Pickup at Reefer at Rose Spike

SHOWER @ Rose Spike

OPEN: 0530-1200

OPEN: 1400-2200

Finance

• Personnel and Equipment Time is recommended to be conducted virtually on this incident, however staff will be at ICP in Pomeroy.

.

- Finance Documentation must be emailed to **2021.greenridge.finance@firenet.gov**
- When emailing CTRs please include your name, resource order number, and the word TIME in the subject line of the email.

Example: Bear, Smokey O-123 TIME

• (for questions only, please do not text documentation to these numbers)

Tammy Russell: 281-806-1845

Kristen Munday 541-207-8450

- Please remember that ALL CTRs and Shift Tickets must be signed by your incident supervisors
- Paper copies may submitted and collected at SPIKE and ICP
- If you would like to send a photo of your CTR from the paper copy in your CTR book be sure to double check that it is readable before submitting. Sometimes we get them blurry, folded, upside down or in a weird angle and we can't read it. If given the option of attachment size don't select small as this makes it tiny and unreadable.
- If you have any trouble or issues using the E-CTRs please feel free to reach out to us. We can provide you with alternate formats.

QR code to CTR and Shift Tickets.





Tip: remember to select download (three little dots at the top if you have an iPhone) and if you use the free Adobe Acrobat Reader DC for PDF app the form will be fillable. ☺

App icon looks like this.

(if your IAP is in black and white look for red adobe app)



DEMOB Schedule

Saturday, 11 September 2021

(Last Work Day 10 Sep)

HC2, Umatilla NF Veterans Hand Crew

E-204, WTS2 Loose Irons Hauling

E-332, ENG6 A-Team Wildfire

E-333, ENG6 A-Team Wildfire Possible Extension

Sunday, 12 September 2021

(Last Work Day 11 Sep)

E-285, ENG4 Ice Crescent

Monday, 13 September 2021

(Last Work Day 12 Sep)

E-85, DOZ3 Bruce Young Logging

O-604.5, SOFR Rich Harnden

O-726, WFMOD2, Warm Springs Wildfire Module Type 2

DEMOB PROCESS

Instructions To Resources for the DEMOB Process.

We are limiting direct contact where possible including within the DEMOB process. Any person to person interaction shall be outside. **DEMOB STATION at ICP: Pomeroy District Office**

Division Supervisors will direct resources to ICP per attached DMOB schedule (SEE BELOW), with Module leaders ONLY coming up to personnel at stations on the ICP/camp map.

DEMOB steps for all resources (must be done in order):

IF FLIGHT IS NEEDED, CONTACT DEMOB THREE DAYS PRIOR!!

Please come to ICP: Pomeroy District Office at the scheduled time below.

- COME to DMOB/ FINANCE (see signs), knock or call and staff member will meet you outside; or call Planning Unit to get check out sheet. 979-213-3453/ 936-219-9814/ 404-425-0397
- 2. Call/ (or Come by) Finance: Tammy (281) 806-1845 or Kristen (541)-207-8450 to finalize time. CTR's and Equipment Tickets should be emailed prior to FINANCE at 2021.greenridge.finance@firenet.gov. If hard copies of time are needed please communicate that need to finance also.
- 3. TURN IN any RADIOS or Supplies, at Logistics (See Signs) if no staff there; Call: Randy @ 423-430-3991
 - *Contract resources will checkout with Logistics for final contract inspection which is located at ICP: Pomeroy (Ground Support Sign). Pull up front to ground support, if no staff there; Call: Randy @ 423-430-3991
- 4. **Come back to the Demob Unit** with your final departure and arrival time or call. Do not leave until approved by DEMOB to depart. 979-213-3453/936-219-9814/404-425-0397

Need Information about the Green Ridge Fire?

Please call 509-542-7964

Contact us via email: 2021.greenridge@firenet.gov

Check us out on Facebook!

https://www.facebook.com/greenridgefire2021

INCIDENT MEETING SCHEDULE

Green Ridge Fire BREIFING/ MEETINGS VIRTUAL@:

Green Ridge Meeting Link

CALL: 929-336-2435 PIN: 658 745 610#
Robertson Repeater (Morning Brief)

ICP: Pomeroy District Office

71 West Main, Pomeroy WA

	71 11 000 111	ani, i omeroj vi i	
WHEN	<u>WHAT</u>	<u>WHO</u>	WHERE
0645	C&G	C & G STAFF	ICP/ Pomeroy
	Meeting		District Office
0700	Morning	ALL WELCOME	VIRTUAL/
	Briefing		RADIO
			(Robertson)
0900	IC/ Agency Admin	IC/ AA's	ICP/ Virtual
1030	Strategy/ Tactics	IC/ PLOPS/ RESL	ICP
1545	C&G	C & G STAFF	ICP
	Meeting		
1600	Planning	C&G and AA's	
			ICP/Virtual
1700	IAP/ MAP	DIVS/ FOBS/ OPS	Provide TO
	INPUTS		PSC3



SAFETY MESSAGE

Thunderstorms cause significant hazards for wildland firefighters, including downbursts. Downbursts can cause extreme fire behavior and lightning. When thunderstorm development is likely, lookouts should be aware of the signs

Approaching thunderstorms may be noted by a sudden reverse in wind direction, a noticeable rise in wind speed, and a sharp drop in temperature. Rain, hail, and lightning occur only in the mature stage of a thunderstorm.

Situation Awareness: Sound waves move at different rates based on atmospheric conditions. Take the storm precautions below as soon as you hear thunder, not when the storm is upon you. Do not resume work in exposed areas until 30 minutes after storm activity has passed.

Take shelter in a vehicle or building if possible.

If outdoors, find a low spot away from tall trees, wire fences, utility lines and other elevated conductive objects. Make sure the place you pick is not subject to flooding.

If in the woods, move to an area with shorter trees.

If only isolated trees are nearby, keep your distance twice the tree height.

If in open country, crouch low, with feet together, minimizing contact with the ground. You can use a pack to sit on, but never lie on the ground.

If you feel your skin tingle or your hair stand on end, immediately crouch low to the ground. Make yourself the smallest possible target and minimize your contact with the ground.

Safety Officers: Sammy McFarland (580-380-9680) ICP

Hank Mckinley (205-393-0188) ICP

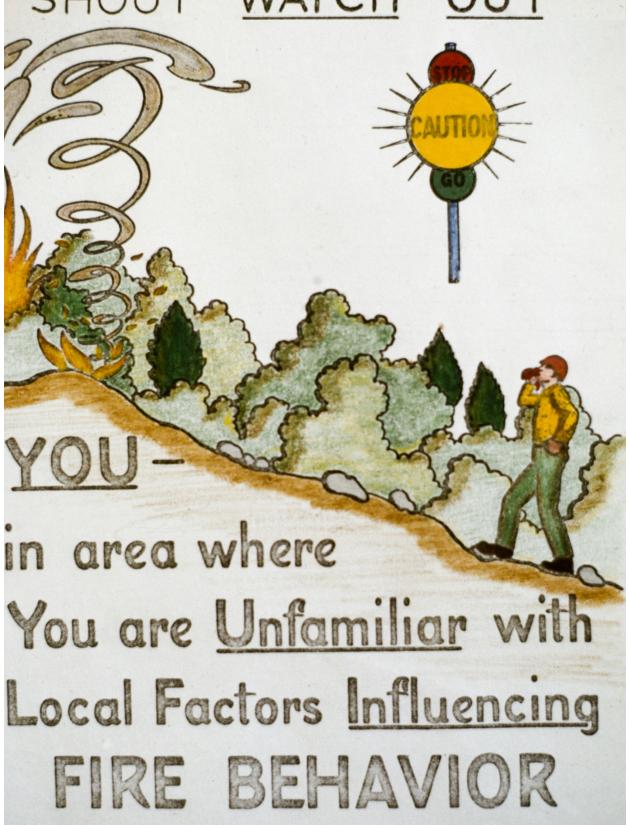
Aaron "Abe" Grey (918-470-4296) Rose Spike

Rich Harden (541-480-0743) Dayton

Stacy Lovell (T) (918-448-7055) Floating

Remember this is National Suicide Prevention Week

FIRE SITUATIONS THAT SHOUT "WATCH OUT"



MEDICAL PLAN (ICS 206 WF)

Incident/Project Name				Operational Period					
Gre	Date/Time 09-10-2021 06:30 to 2100								
			Ambul	ance Servic	es				
Name Complete Address			Idress	Phone& EMS Frequency			Advanced Life Support (ALS) Yes No		
Lewiston Fire Departmen		1245 Idaho Street,		Blue I	Mtn Disp.: 541-963-7	'171	Χ		
Columbia County Fire District Garfield County Fire District County Fire		111 Patit Road, D 949 Main St., Poi		911				X	
Garrield County Fire Distric	l#1	949 Main St., Pol	-	ulance Servi	911 i ces				
Name		Phone (ID is LeGrande	e via Radio)		Type of Airc	raft & C	apability		
Life Flight, Lewiston,	ID	Blue Mtn. Disp.: 541-963-7171		Rotor					
Life Flight, Walla Walla,	WA	Blue Mtn. Disp.: 541	1-963-7171		1	Rotor			
			F	lospitals					
Name		GPS Datum – WGS 84	1	Fime from ICP		Helij	nad	Level	
Complete Address		DD° MM.MMM' N – Lat DD° MM.MMM' W – Long		Ground	Phone	Yes	•	of Care Facility	
Legacy Emanuel Medical Center	Lat	45 32.666	2.5 hrs	5 hrs	(503) 494-7333	Х		Level I	
2801 N. Gantenbein Ave. Portland, OR 97227	Long	122 40.283						Burn Unit	
Sacred Heart Medical Center	Lat	47 38.933	30 m	2 hrs	(509) 474-3342	Х		Level 2	
101 W 8 th Avenue Spokane, WA 99204	Long	117 24.766							
St. Joseph Regional Medical Center	Lat	46 25.000	20 m	60 m	(208) 799-5799	Х			
415 6 th Street Lewiston, ID 83501	Long	117 1.433						Level 3	
St. Mary Medical Center	Lat	46 3.666	20 m	60 m	(509) 897-2500	Х		Level 3	
401 West Poplar Street Walla Walla, WA 99362	Long	118 20.666							
Dayton General Hospital	Lat	46 18.4302	15 m	45M	(500) 202 2521	Х		Level 4	
1012 S 3 rd Street Dayton, WA	Long	117 58.12			(509) 382-2531				
Garfield County Memorial Hospital 66 6 th St.			Х	10	(509) 843-1591 Ex. 127	Х		Level 5	
Pomeroy, WA									
Division Branch Gr	oup	Area Locat	ion Capabil	ity					
		EMS Responders		Elaine Fisher MEDL EMP 407-453-0760					
Rose Spike		Equipment Available		BLS					
ncident Ambulance		EMS Responders & Capability		Olympic Ambulance					
nedent Ambulance		Equipment Available on	scene	BLS Equipmer	nt				
		EMS Responders & Capa	hility	FMTF Mitch II	pton 406-599-0931				
DIV G		. , ,		EMTF Tom High 239-450-5434					
		Equipment Available on scene		BLS Equipment					
		Medical Emergency Channel TRANSPORT TIMES FROM		Command/ Robertson repeater					
		DIVISION TO CLOSEST HOSPITAL Air:		40 minutes transport time from Division to Level 2 Hospital					
		Ground:		100 minutes Transport Time from Division to Level 4 Hospital					
		Approved Heli Spot		H-25	H-26		H-32		
		Lat		46 09.108	46 10.009		12.372		
		Long		117 46.023	117 45.667	117	7 42.479	1	

MEDICAL PLAN (ICS 206 WF)

	EMS Responders & Capability	Libby Shrover F	MPF 419-56	30-5570			
	Equipment Available on scene	Libby Shroyer EMPF 419-560-5570					
	• •	ALS Equipment Command/ Robertson repeater					
	Medical Emergency Channel	Command/ Roi	perison repea	ter			
DIV K	TRANSPORT TIMES FROM DIVISION TO CLOSEST HOSPITAL						
	Air:	40 minutes tran	sport time fro	m Division to L	₋evel 2 Hospital		
	Ground:	100 minutes Transport Time from Division to Level 4 Hospital					
	Approved Heli Spot	H-1	H-8		H-54		
	Lat	46 ° 07.071	46 06		6 06.720		
	Long	117 ° 45.368	117 47		17 45.071		
	EMS Responders & Capability	Olympic Ambulance 7 EMTF Josh Bolton 360-670-3542 EMTF Matt Elliott 509-903-3018					
	Equipment Available on scene	BLS equipment					
	Medical Emergency Channel	Command/ Robertson repeater					
DIV M	TRANSPORT TIMES FROM DIVISION TO CLOSEST HOSPITAL						
	Air:	30 minutes Tran	nsport Time fr	om Division to	Level 2 Hospita	I	
	Ground:	30 minutes Transport Time from Division to Level 5 Hospital					
	Approved Heli Spot	H-48	H-33	H-36	H-38	H-71	
	Lat	46 16.428	46 13.167	46 13.240	46 12.600	46 12.163	
	Long	117 33.408	117 40.882	117 39.351	117 37.041	117 34.548	
	EMS Responders & Capability	Ashley Johnson	, EMPF 520-	260-9721			
	Equipment Available on scene ALS Equipment						
	Medical Emergency Channel	el Command/ Robertson repeater					
	Approximate Response Times from Base Camp to Division	100 Minutes					
DIV P	TRANSPORT TIMES FROM DIVISION TO CLOSEST HOSPITAL						
	Air:	30 minutes Tran	nsport Time fr	om Division to	Level 2 Hospita	I	
	Ground:	100 minutes Transport Time from Division to Level			Level 5 Hospit	al	
	Approved Heli Spot	H-10	H-13	H-14	H-16	H-19	
	Lat	46 07.929	46 06.978	46 00.862	46 08.245	46 09.213	
	Long	117 24.472	117 39.036	117 31.845	117 29.567	117 30.913	
	EMS Responders & Capability						
	Equipment Available on scene						
	Medical Emergency Channel Command/ Robertson repeater						
DIVC	TRANSPORT TIMES FROM DIVISION TO CLOSEST HOSPITAL						
DIV S	Air:	40 minutes transport time from Division to Level 2 Hospital					
	Ground:	100 minutes Transport Time from Division			•		
	Approved Heli Spot	H-3					
	Lat	46 ° 03.899					
	Long	117 ° 20.012					

Prepared by (Medical Unit Leader)	Date/Time	Approved by (Safety Officer)	Date/Time
Elaine A. Fisher MEDL	09-07-2021	Hank McKinley SOFR	09-08-2021

In case of an urgent medical emergency (Yellow or Red), establish an IC for the Incident Within an Incident (IWI) and follow your Medical Incident Report located on the back of the IAP. Contact Blue Mountain Dispatch through Robertson Repeater on Command.

DAILY: Establish your PACE (Primary, Alternative, Contingency, Emergency) model for medical emergency extraction.

MEDICAL PLAN (ICS 206 WF)

Controlled Unclassified Information//Basic

Medical Incident Report

FOR A NON-EMERGENCY INCIDENT, WORK THROUGH CHAIN OF COMMAND TO REPORT AND TRANSPORT INJURED PERSONNEL AS NECESSARY.

FOR A MEDICAL EMERGENCY: IDENTIFY ON SCENE INCIDENT COMMANDER BY NAME AND POSITION AND ANNOUNCE "MEDICAL EMERGENCY" TO INITIATE RESPONSE FROM IMT COMMUNICATIONS/DISPATCH.

Use the following items to communicate situation to communications/dispatch.

. CONTACT COMMUNICATIONS	/ DISPATCH	(Verify correct frequency	prior to starting report)
--------------------------	------------	---------------------------	---------------------------

Ex: "Communications, Div. Alpha. Stand-by for Emergency Traffic."

2. INCIDENT STATUS: Provide incident summary (including number of patients) and command structure.

Ex: "Communications, I have a Red priority patient, unconscious, struck by a falling tree. Requesting air ambulance to Forest Road 1 at (Lat./Long.) This will be the Trout Meadow Medical, IC is TFLD, lones, FMT Smith is providing medical care."

Meadow Medical, IC is TFLD Jone	s. EMT Smith	is providing medical care."	, 3	9	, , , , , , , , , , , , , , , , , , , ,			
Severity of Emergency / Tran Priority	sport	 □ RED / PRIORITY 1 Life or limb threatening injury or illness. Evacuation need is IMMEDIATE Ex: Unconscious, difficulty breathing, bleeding severely, 2° – 3° burns more than 4 palm sizes, heat stroke, disoriented. □ YELLOW / PRIORITY 2 Serious Injury or illness. Evacuation may be DELAYED if necessary.						
Nature of Injury or Illness & Mechanism of Injury	3				Brief Summary of Injury or Illness (Ex: Unconscious, Struck by Falling Tree)			
Transport Request					Air Ambulance / Short Haul/Hoist Ground Ambulance / Other			
Patient Location					Descriptive Location & Lat. / Long. (WGS84)			
Incident Name					Geographic Name + "Medical" (Ex: Trout Meadow Medical)			
On-Scene Incident Commar	nder				Name of on-scene IC of Incident within an Incident (Ex: TFLD Jones)			
Patient Care					Name of Care Provider (Ex: EMT Smith)			
3. INITIAL PATIENT ASSESS	MENT: Comp	plete this section for each patie	ent as applicable (start wi	th the most severe patien	()			
Patient Assessment: See IRP	G page 106							
Treatment:								
4. TRANSPORT PLAN: Evacuation Location (if different Helispot / Extraction Site Size)	, , ,		intersection, etc.) or	Lat. / Long.) Patien	t's ETA to Evacuation Location:			
5. ADDITIONAL RESOURCES			D IV/El-:-/-) 1	Onlinta Dana massus 144	les de dittere LIAZMAT. Fistois-tien			
Example: Paramedic/EMT, Crews 6. COMMUNICATIONS: Ident								
Function Channel Nar		Receive (RX)	Tone/NAC *	Transmit (TX)	Tone/NAC *			
COMMAND								
AIR-TO-GRND								
TACTICAL								
7. CONTINGENCY: Considera ahead.	tions: If prima	ary options fail, what action	ns can be implemente	d in conjunction with p	orimary evacuation method? Be thinking			
8. ADDITIONAL INFORMATIO	ON: Updates/C	Changes, etc.						
REMEMBER: Confirm ETA	's of resour	ces ordered. Act accor	rding to your level	of training. Be Aler	t. Keep Calm. Think Clearly. Act Decisively.			

		Incident Name	2. Date P	repared	3. Time Prepared
UNIT LOG		GREEN RIDGE			
4. Unit Name/Designators		Unit Leader (Name an	d Position)		6. Operational Period
7.		Personnel Ro	ster Assigned		
Name		ICS Positi	ster Assigned ion		Home Base
8.		Activi	ity Log		
Time			Major Events		
9. Prepared By:					