

Parking
 Lava Mountain
 WY-SHF-000267
 08/08/2016 0600
 Fire Perimeter based on IR
 as of 08/05/2016 2350
 14,643 Acres



Street Parking

-  No Parking 0800 - 1800
-  No Parking Allowed
-  Preferred Parking

 Overflow, Tenders, Type 3s



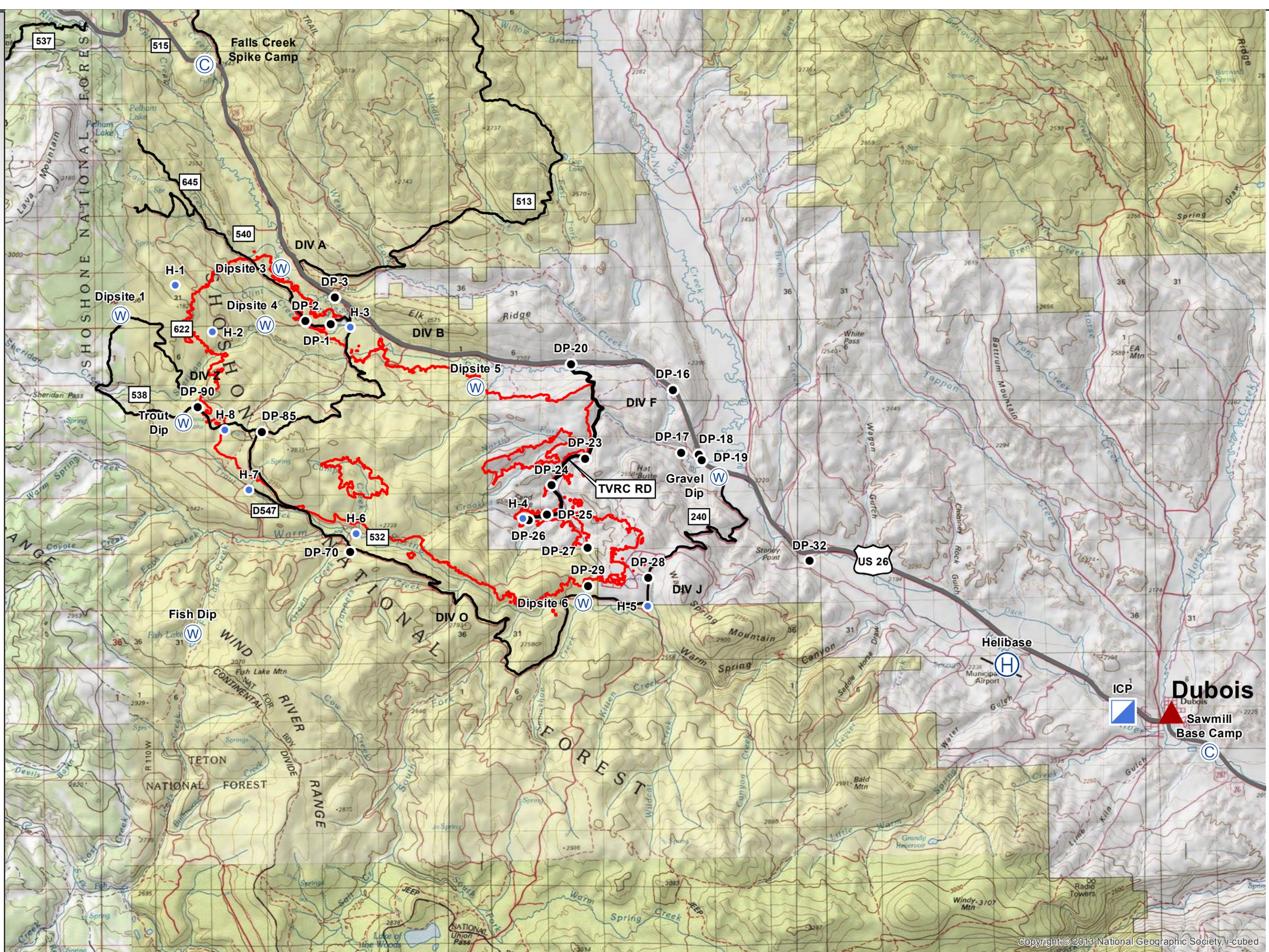
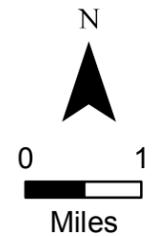
Transportation Lava Mountain WY-SHF-000267

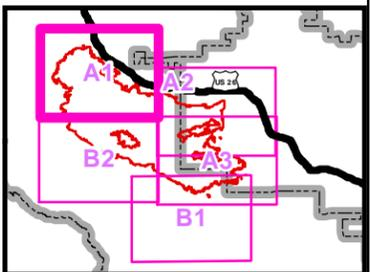
08/08/2016



Legend

- Camp
- Drop Point
- Helibase
- Helispot
- Incident Command Post
- Water Source
- Highway
- Road
- Heat Perimeter 8/05/2016

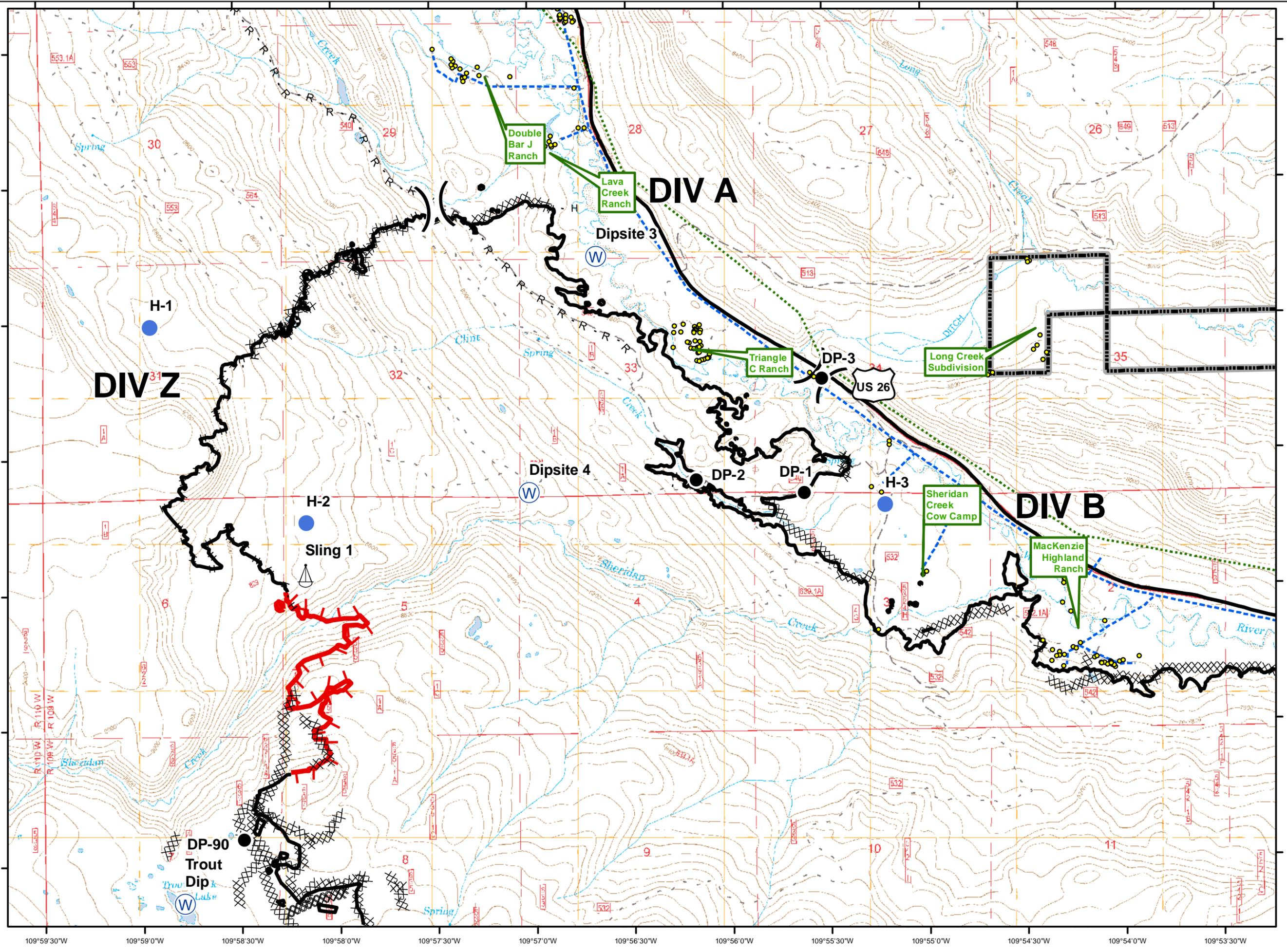


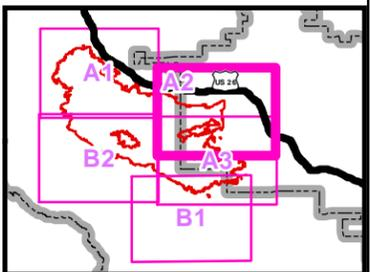


Legend

- Structure
- Drop Point
- Helispot
- Sling Site
- Water Source
- Division Break
- Uncontrolled Fire Edge
- Completed Line
- Road as Completed Line
- Completed Dozer Line
- Hand Line
- Other
- Overhead Powerline
- Telephone
- Highway
- Forest Boundary

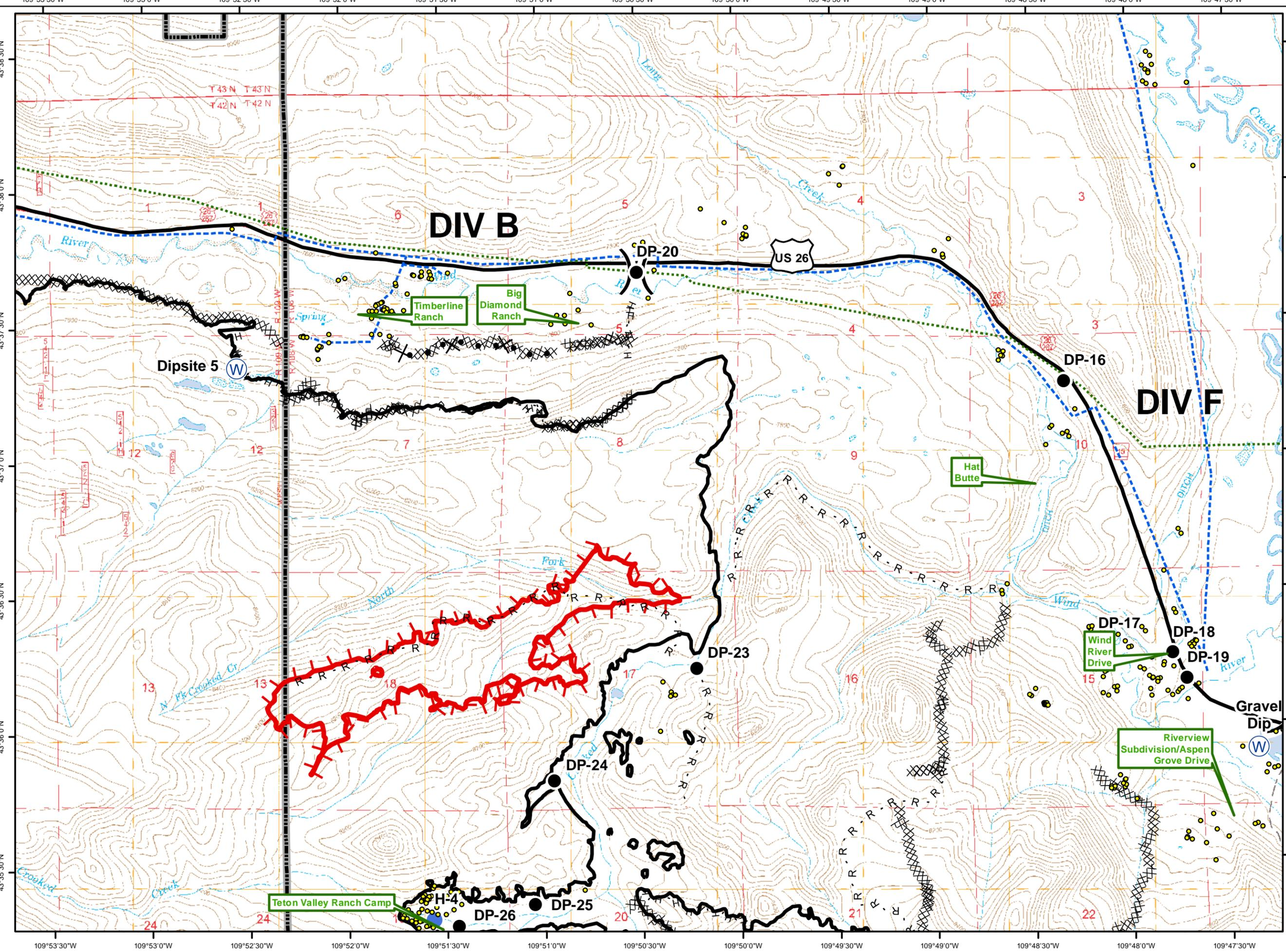
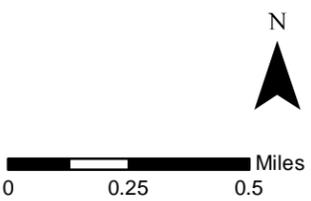
0 0.25 0.5 Miles





Legend

- Structure
- Drop Point
- Helispot
- W Water Source
-) (Division Break
- ┌ Uncontrolled Fire Edge
- Completed Line
- R - R Road as Completed Line
- Completed Dozer Line
- H - H Hand Line
- ⊗ Proposed Dozer Line
- Overhead Powerline
- Telephone
- Highway
- Forest Boundary



DIV B

DIV F

Dipsite 5 W

DP-20

US 26

DP-16

Hat Butte

DP-17

DP-18

Wind River Drive

DP-19

Gravel Dip W

Riverview Subdivision/Aspen Grove Drive

DP-23

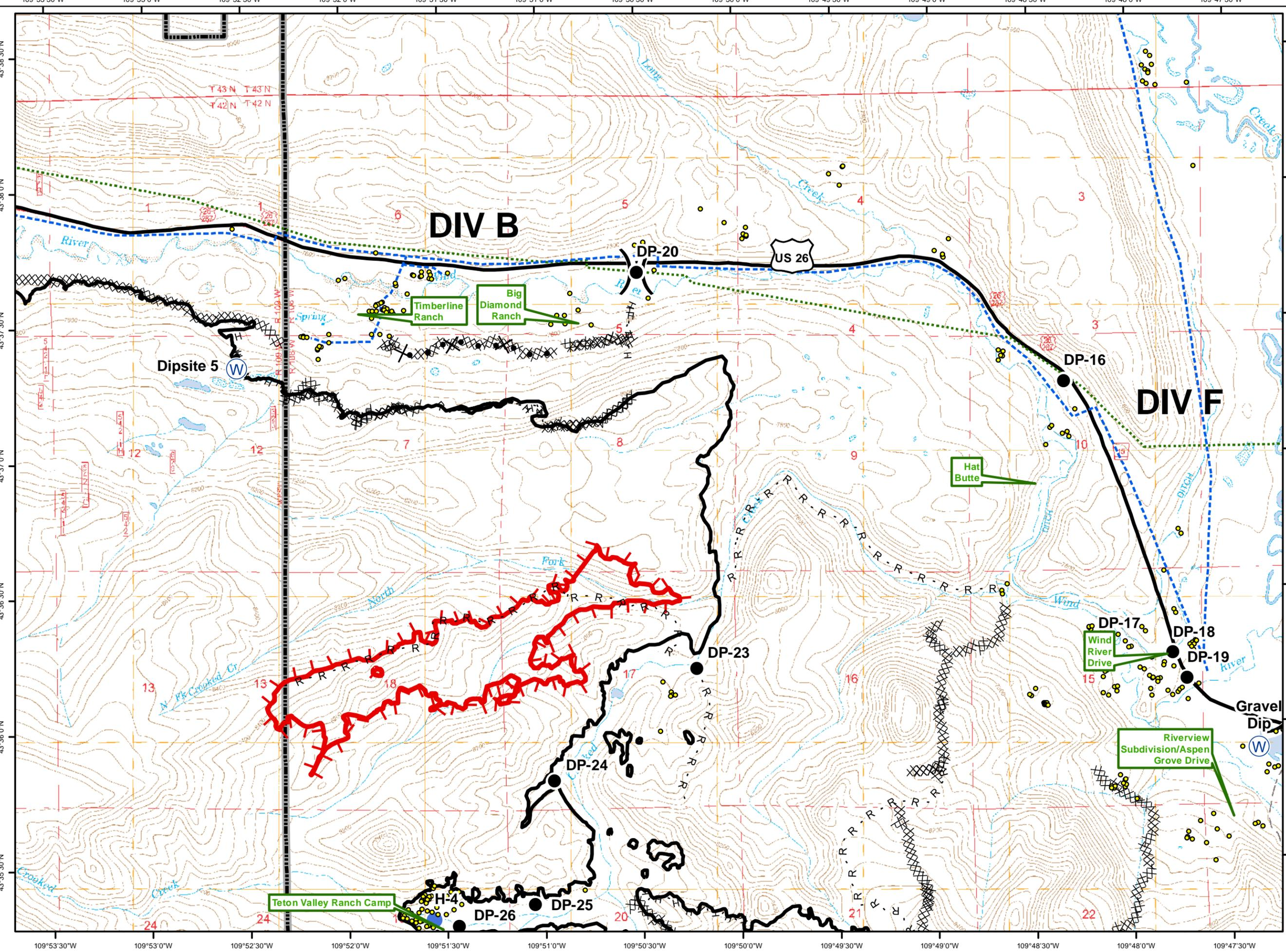
DP-24

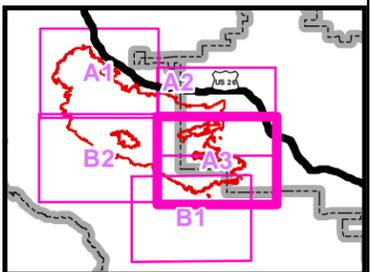
Teton Valley Ranch Camp

DP-26

DP-25

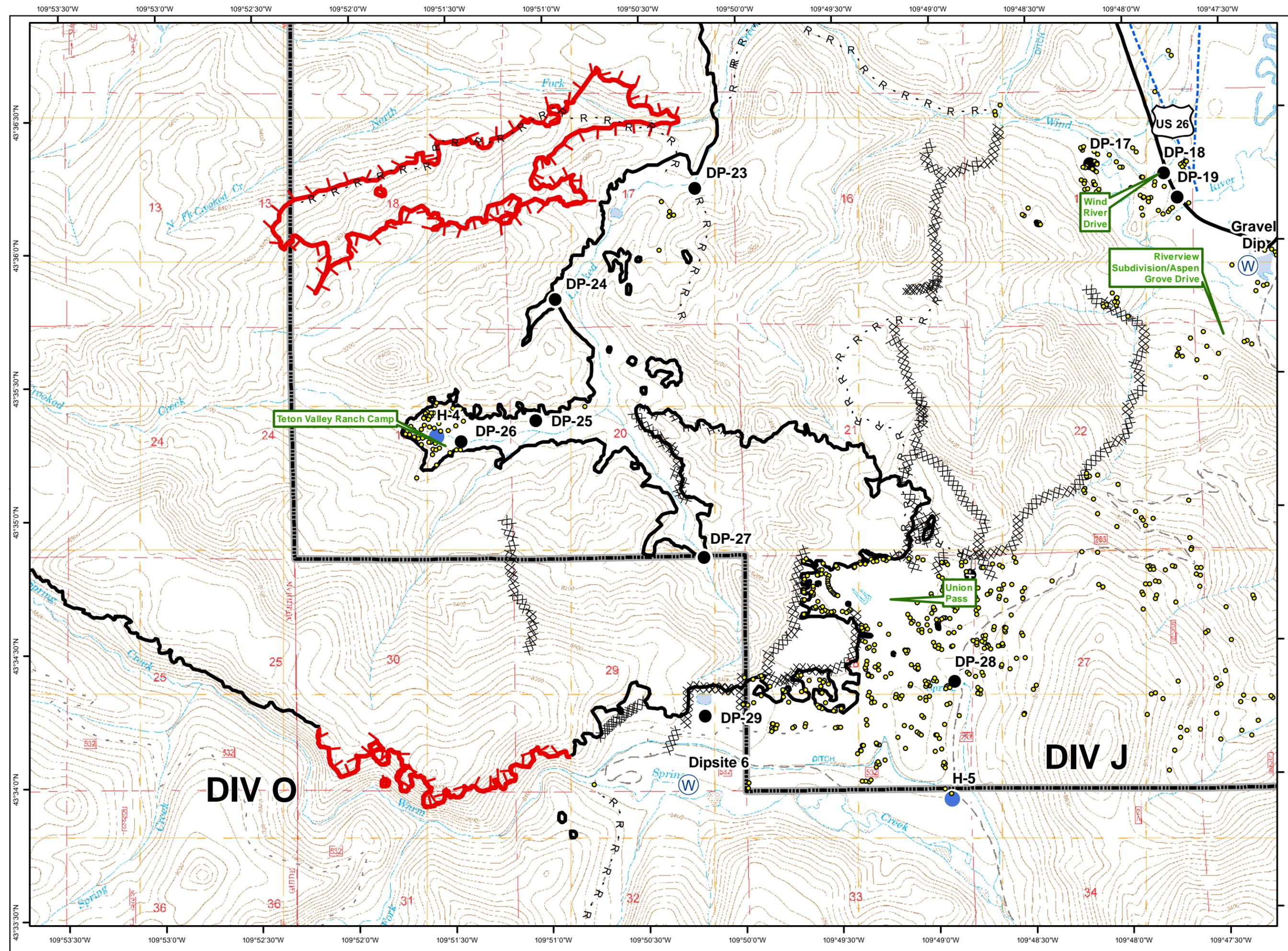
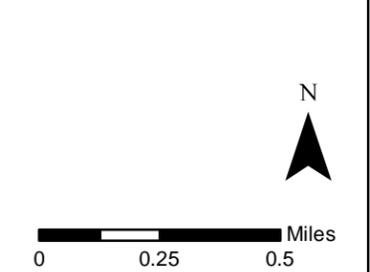
T43N T43N
T42N T42N





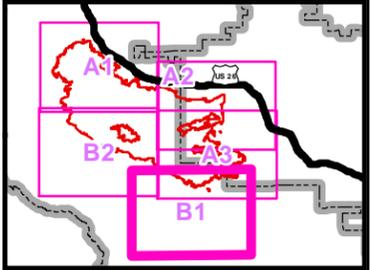
Legend

- Structure
- Drop Point
- Helispot
- Water Source
- Division Break
- Uncontrolled Fire Edge
- Completed Line
- R - R Road as Completed Line
- Completed Dozer Line
- H - H Hand Line
- Other
- Overhead Powerline
- Telephone
- Highway
- Forest Boundary



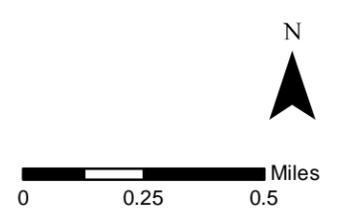
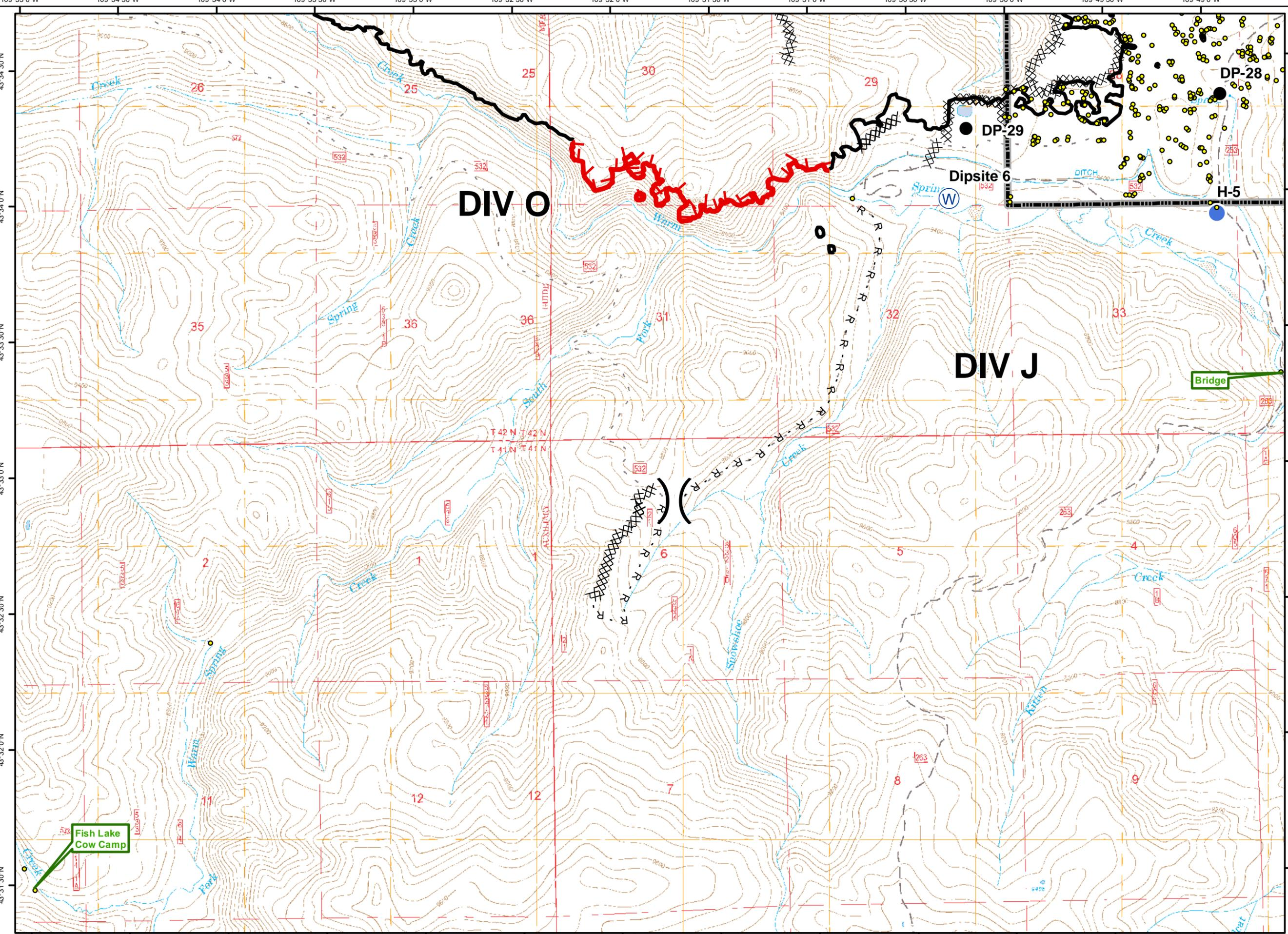
Lava Mountain WY-SHF-000267 B1

Page 4 of 5
08/08/2016



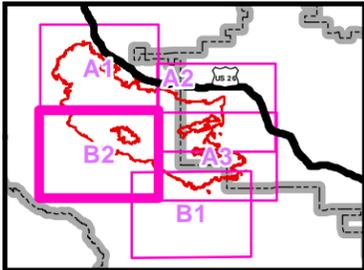
Legend

- Structure
- Drop Point
- Helispot
- ⊕ Water Source
-) (Division Break
- ┌ Uncontrolled Fire Edge
- Completed Line
- R - R Road as Completed Line
- XXXXX Completed Dozer Line
- Overhead Powerline
- ... Telephone
- ▭ Forest Boundary



Lava Mountain WY-SHF-000267 B2

Page 5 of 5
08/08/2016



Legend

- Structure
- Drop Point
- Helispot
- Ⓜ Water Source
-)) Division Break
- ┌─┐ Uncontrolled Fire Edge
- Completed Line
- R - R Road as Completed Line
- XXXXX Completed Dozer Line
- Overhead Powerline
- ... Telephone
- ▭ Forest Boundary

