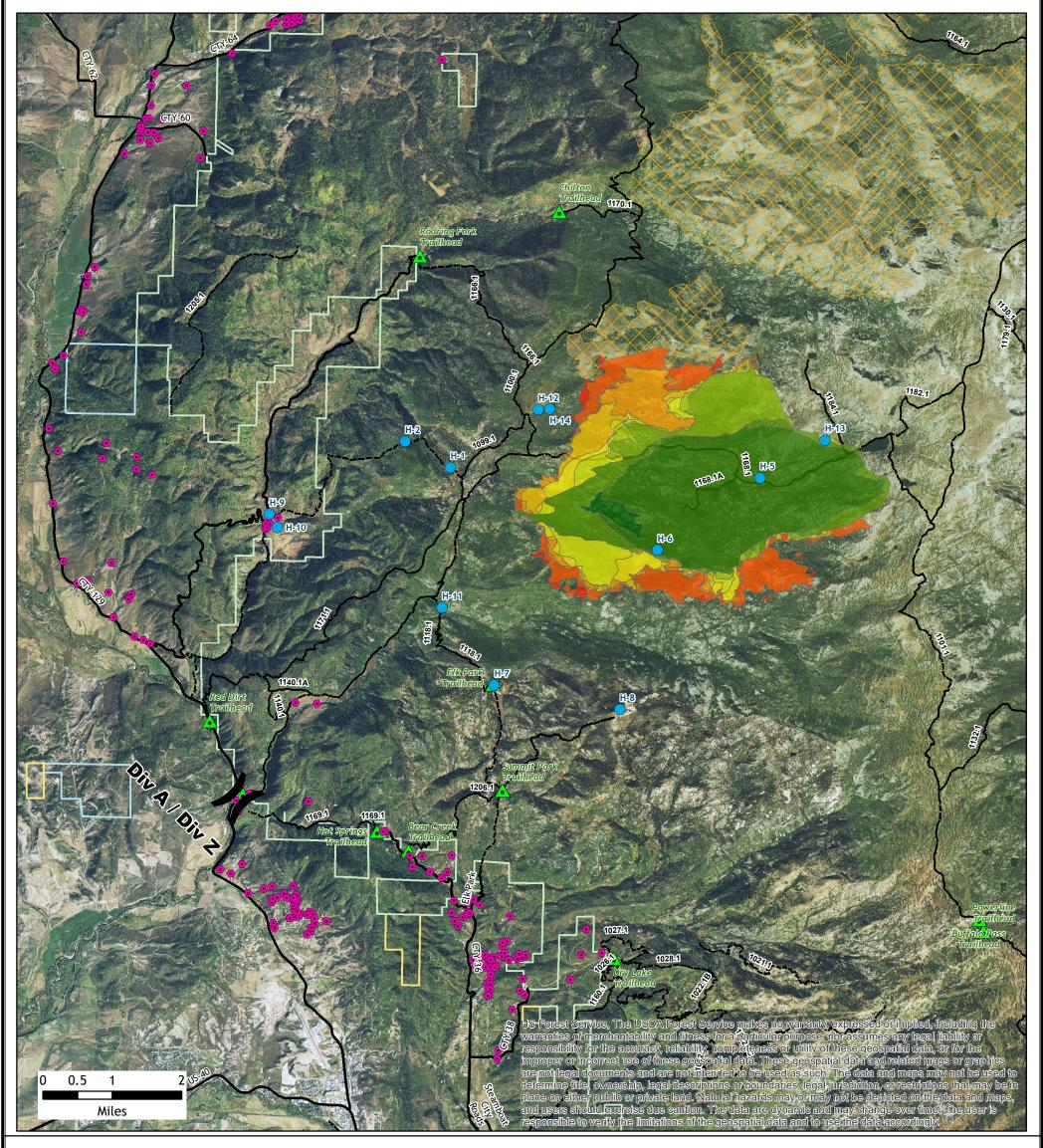

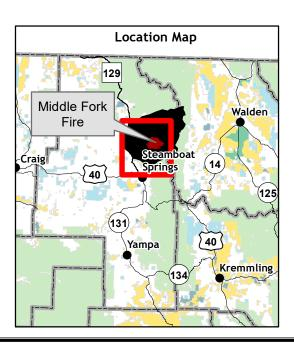
Middle Fork Fire WY-MRF-000353 Navigation Area



8,055.57 USFS Acres Burned To-Date 158.85 Size Increase 09/27 - 09/29







Scan this code with a mobile device to access Middle Fork Fire Maps







No warranty is made by the United States Government as to the accuracy, reliability, or completeness of these data for indivdual use or aggregation use with other data. All boundaries are an approximate representation.