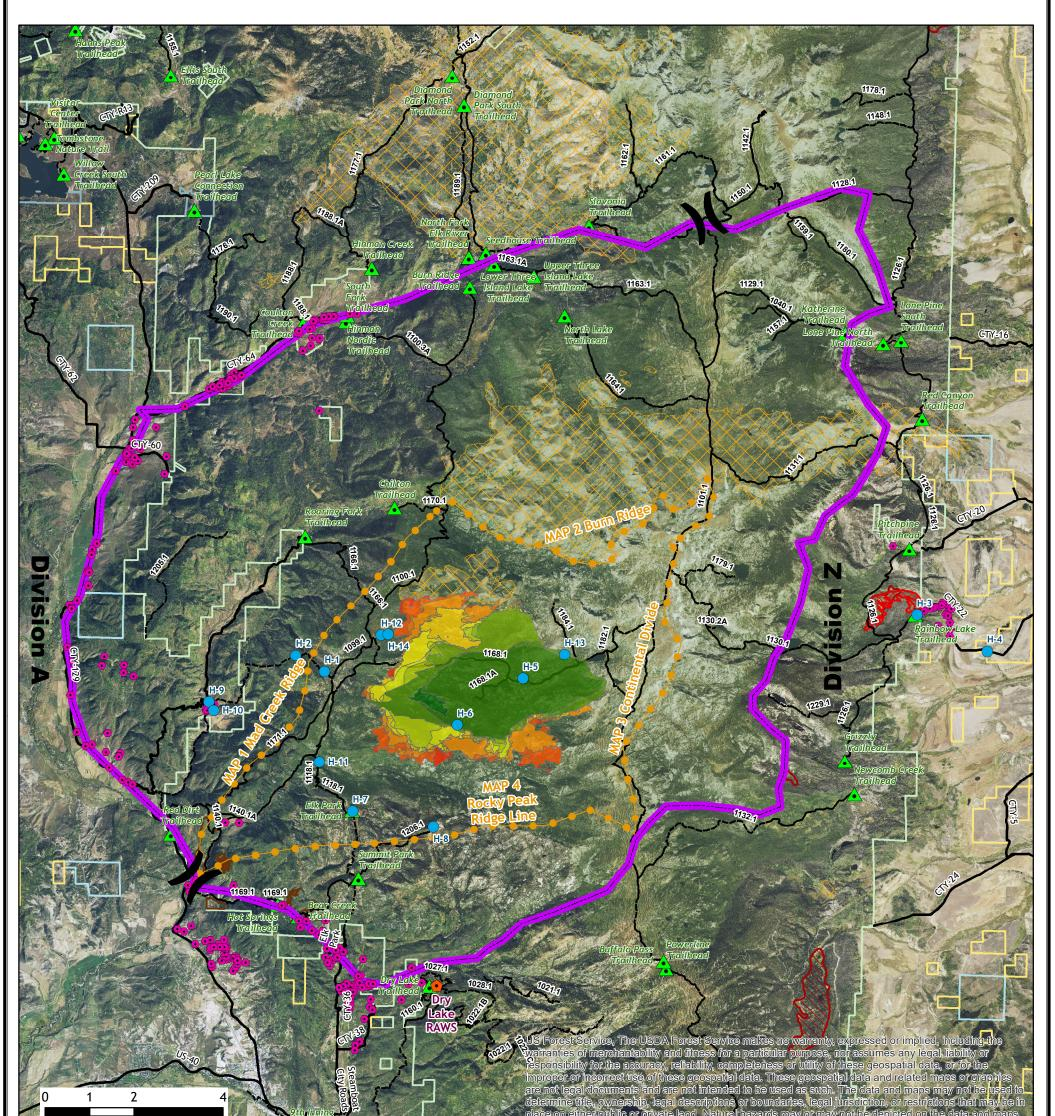

## **Middle Fork Fire** WY-MRF-000353 **Planning Area**



## 8,875 USFS Acres Burned To-Date 155 Acre Growth 10/02 - 10/04



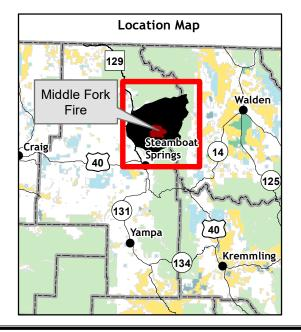
Miles

No. 3

- Structures Assessed
- 🔺 Trailheads
- ---- Management Action Point
- Roads
- --- Trails
- 🔀 Equipment Avoidance Area
- S Fire Retardant Avoidance Area
- 🔀 Fuels Reduction Area
- Fire Perimeter (All Years)
- USFS Wilderness Areas

## Surface Management Status

- 🔁 Bureau of Land Management Private
- 🗂 State
- 🗂 State, County, City; Areas
- US Forest Service





ution. The data are

of the geospatial data and to

Scan this code with a mobile device to access Middle Fork Fire Maps

10/4/2020

change of



No warranty is made by the United States Government as to the accuracy, reliability, or completeness of these data for indivdual use or aggregation use with other data. All boundaries are an approximate representation.