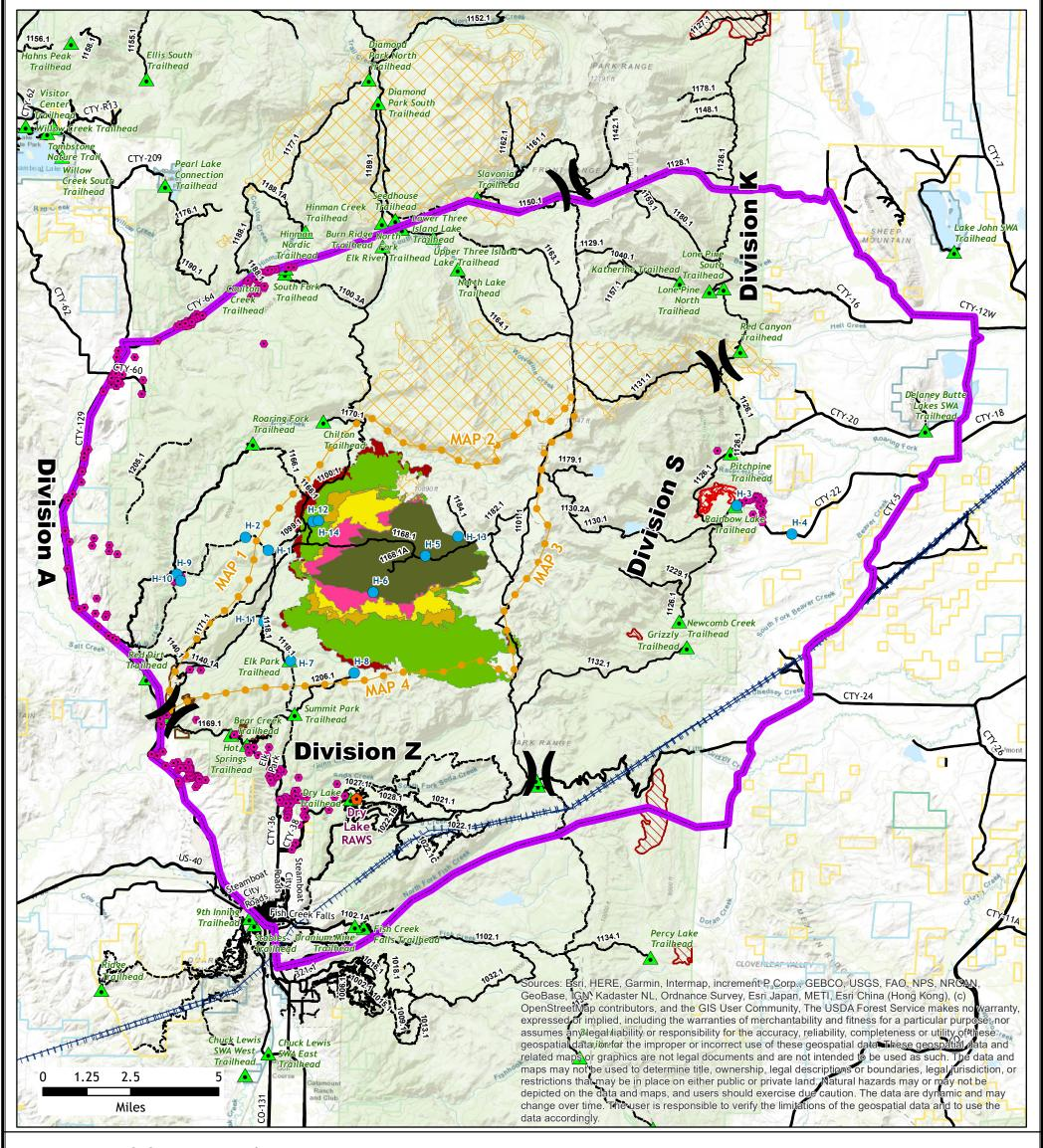
Middle Fork Fire WY-MRF-000353 Planning Area



17,191 USFS Acres Burned To-Date 1,071 Acre Growth 10/08/20 20:36 - 10/09/20 20:40

17,155 - Routt County Acres 36 - Jackson County Acres

S Equipment Avoidance Area

CS Fuels Reduction Area

Private

State

S Fire Retardant Avoidance Area

Fire Perimeter (All Years)

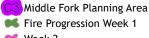
Bureau of Land Management

State, County, City; Areas

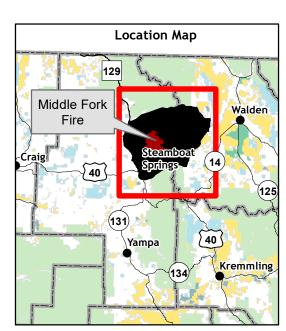
US Forest Service

US Fish and Wildlife Service

Surface Management Status



- Week 2
- C Week 3
- Week 4
- ₩eek 5
- Middle Fork Fire (10/09/20 20:40)
 Helispot
- RAWS Station
- Structures Assessed
- Trailheads
- Management Action Point
- Transmission Lines
- --- Roads





Scan this code with a mobile device to access Middle Fork Fire Maps





No warranty is made by the United States Government as to the accuracy, reliability, or completeness of these data for indivdual use or aggregation use with other data. All boundaries are an approximate representation.