County Line Wildfire Osceola National Forest

Incident Action Plan Wednesday April 18, 2012 Day Shift: 0700-1900 Night Shift 1800-0700



P-Code: P8GQ98 Fire Number: FL-FNF-012017

4. OPERATIONAL PERIOD (DATE/TIME) 04/18/12 All Shifts

5. GENERAL CONTROL OBJECTIVES FOR THE INCIDENT (INCLUDE ALTERNATIVES)

- 1. Provide for firefighter and public safety by following all established safety procedures & policies.
- 2. Keep the fire within Pinhook Swamp while managing in a cost effective manner considering the values at risk.
- 3. Minimize the impact to the timber industry.
- 4. Maintain a positive working relationship with all involved state, private and federal partners.
- 5. Respond to all reported initial attack fires within the Osceola NF and within the 10 mile initial attack response zone.

6. WEATHER FORECAST FOR OPERATIONAL PERIOD
See Attached Weather Forecast

7. GENERAL SAFETY MESSAGE

See Attached Safety Message

8. ATTACHMENTS (√ IF ATTACHED)			
ORGANIZATION LIST (ICS 203)		PLAN (ICS 206)	⊠ <u>Safety Message</u>
ASSIGNMENT LIST (ICS 204)	Air Operati 220)	ons Summary (ICS	Phone Contact List
COMMUNICATIONS PLAN (ICS 205)			🖂 Incident Map
9. PREPARED BY (PLANNING SECTION CHIE	Fs)	10. APPROVED BY	(INCIDENT COMMANDER)
Phil Weston/Marg Olson		/S/Mike Dueitt	

[
ORGANIZA	TION ASSIGNMENT LIST		ions Section
1. Incident Name	COUNTY LINE	Day-MARTY BENTLEY;PETE KUBIAK	JEFF SHARDT(t);GREG BROOKS(t)
2. Date Prepared	3. Time Prepared	Night	FENN WIMBERLY
04/17/12	0702	a. Branch	I - Division/Groups
4. Operational Period 04/18/12 Wedne	sday Day/Night Shift 0700 - 0700	Division A/D	RANDY PREWITT/CHAD COOK (t)
Position	Name	Division J/G	TIM WOODY/SHAWN NAGLE (t)
	nt Commander and Staff	Division P/M	JAMIE ATKINS/MARY OWEN (t)
5. Incider		Division V/S	M.SULLIVAN/B.GALBRAITH (t)
Deputy ICT2 (t)	STEVE PARRISH	Division W	
Safety Officer	L.HOLSOMBACK/B.LIDELL/B.KELLEY	(t) Division IA	MIKE BOT
		Division Contingency	D.DONAHUE/D.GRETTENBERG
Information Officer	BONNIE STRAWSER;JOHN BEARER		D.DOIWHOL/D.OKETTENDEKO
Liaison Officer			
6. Ag	ency Representative	Division Night	ALTON ANDERSON
Agency	Name		
USFS	CHAD HUDSON		
FLFSS	JOHN RAULERSON		
GOAL	JIM BARRETT	AGENCY REPS. (cont.)	
Okefenokee NWR	CURT McCASLAND	Community Liason	IVAN GREEN
The Forestry Company	DON CURTIS	READ	SCOTT RAY
7.	Planning Section	c. Branch	III - Division/Groups
Chief	MARG OLSON;PHIL WESTON	Branch Director	
Resources Unit	JO ANN SMITH;BOB GRAY	Deputy	
Resource Unit (t)	MELONIE SELLERS (t)	Division/Group	
Situation Unit	JEFF DEMATTIES;VINCE CARVER (t)		
Demobilization Unit	DAN BELANGER	Division/Group	
	-		
Fire Behavior Analyst	GARY JARVIS	Division/Group	
Incident Meterologist	RICK DAVIS	Division/Group	
Long Term Fire Analyst		d. Air Op	erations Branch
Training Specialist	JAMES MASON/GREG SEAMON (t)	Air Operations Branch Director	BRUCE WICKS
GIS Specialist	LORI PITTMAN/JACLYN SOLODOVNICK	(t) Helibase Manager	ROBIN VINOVICH
Computer Specialist	RUSTY BROWN	Air Attack Supervisor	GREG HAXBY/STEVE LITTLE(t)
Status Check-In	SARAH DAVIS/ROCIE BURLOCK (t)	Air Support Group Supervisor	MIKE ROCK
		Air Tactical Group Supervisor	
8. I	Logistics Section	Helicopter Coordinator ATGS	BOB LEHIGH
Chief	BOB HARREL/JERRY JUSILLA/ P.DYBING	(t) 10. Fina	ance Section
Supply Unit	CAMERON CRISP (t)	Chief	SANDRA MORRIS
Ordering Manager	TOM PIPER	Chief Trainee	BONITA JOHNSON (t)
Facilities Unit	DUANE CIHLAR	Time Unit	K.WINKLER(t) /S.MATTAX (t)
Ground Support Unit	TODD WALLER/ROGER WILHITE	Cost Unit	TOM STEELE;HOLLYCYPRIAN (t)
		Buying Team	WILLIAM FOSTER
Communications Unit			
Medical Unit	GENE PAUL MATSON	IBA (R8)	PATTI WIDDIFIELD
Security Unit	GREG BLANKS; CHRIS CASON	Prepared by (Resource Unit Le	eader)
Hotel Manager	KEN BRACY	Jo Ann Smith	
ICS 203	1	FINAL	Page of ICS 203 Forms



Fire Weather Forecast



FORECAST NO: 9

PREDICTION FOR: All Shifts

SHIFT DATE: Wednesday, April 18, 2012

TIME AND DATE FORECAST ISSUED: 2000 EDT April 17, 2012 NAME OF FIRE: County Line Wildfire

UNIT: Osceola National Forest ICP

SIGNED: Rick Davis Incident Meteorologist 240-778-5277 or 941-524-2957

WEATHER DISCUSSION:

A weak frontal boundary is expected to stall in the region today with light southwest to southerly flow continuing over the fire area. Increasing moisture and instability will combine to produce a chance of mainly afternoon showers and thunderstorms Wednesday into Thursday.

.Today...

 Sky/WeatherAreas of Dense Smoke and Fog in the Morning then mostly cloudy with a 30 % chance of showers and thunderstorms in the afternoon. Max Temperature78 to 80 Degrees. Min HumidityAround 50 Percent. Wind (20 FT)Southwest 3 to 5 MPH in the morning, becoming South 5 to 7 MPH with gusts to around 10 mph in the afternoon. LAL3. Mixing Height300 to 500 FT AGL in the Morning increasing to 3000 to 4000 FT AGL. Mixing Winds2 to 3 in the Morning increasing to 30 to 40. LVORI
.Tonight
 Sky/WeatherMostly Cloudy with a 20 % chance of showers and thunderstorms mainly in the evening. Areas of Dense Smoke and Fog in the Morning. Min Temperature58 to 60 Degrees. Max Humidity95 to 100 Percent. Wind (20 FT)South 4 to 6 MPH with gusts around 10 MPH until midnight then Southeast 2 to 3 MPH. LAL2. Mixing Height2000-3000 FT AGL decreasing to 200-300 FT AGL. Mixing WindsSoutheast 6 to 8 MPH becoming East 2 to 4 MPH. Dispersion Index2-3. LVORI
.Thursday
 Sky/WeatherAreas of Dense Smoke and Fog in the Morning then mostly cloudy with a 20% chance of showers and thunderstorms. Max Temperature82 to 84 Degrees. Min Humidity42 to 46 Percent. Wind (20 FT)East 3 to 5 MPH early in the morning becoming Southwest 4 to 6 MPH with gusts to around 10 mph by the afternoon. LAL2. Mixing Height200 to 500 FT AGL increasing to around 5000 FT AGL. Mixing WindsSoutheast around 10 MPH. Dispersion IndexAround 40.

	FIRE BEHA	VIOR FORECAST		
Fire: County Line	Unit: FL-FNF		Prediction for Shift	Day and Night
Forecast # 10 Issued: 04/17/2012 2000 hrs	-	arvis 202.379.6993 ary Jarvis	Shift Date: 04/	18/2012
Fuels are predominately Fuel Moo swamp. Large to moderate acreas perimeter surrounding the forest. spread can occur within the swam Long Range spotting is possible if	del (FM) 7 (Souther ge tracts of comme Fast moving wildfir p. As fire transitior fire becomes plun	rcial timberland are new with extremely high the stremely high the	mixed in throughou gh flame lengths an hing and crown fire	t the entire nd rapid rates of
 Relative humidity dropping be Winds above 10 mph Heavy fuel loadings SPECIFIC FIRE BEHAVIOR (Fetter Bush) and Gallberry doming 	low 45%	 Fine dead fuel Dispersion abc neter of the "Swamp" 	moisture 8% or les ove 70 consist of a variety	/ of species. Lyonia
buildup along a flaming front. Fir Strands of pine occur near the up possibility of torching and crown fi Pine stands with brush understory torching and crown runs. These fu	and extending into res as it moves into predominately ma	the interior of the sv o the upland fuels. Ike up the upland. Th	vamp. These strand	ds increase the
	All	Divisions:		
Fuel Type Winds at 5 - 7, G 10 mph @ 20'	Rates of Sprea	d Flame Length	Spotting Distance	Firebrand Ignition
Shrub Fuels	17 - 40 ch/hr.	10 -14 feet	.1 mile	43%
Southern Rough	9 – 26 ch/hr	4 - 7 feet	.1 mile	43%
Timber Litter-Reburn Small Pine Plantation w/grasses	2 - 6 ch/hr. 7 - 20 ch/hr	2 - 3 feet 3 - 5 feet	N/A .1 mile	43% 43%
One hour fine dead fuel moisture Expect to see reburn when pine Should a fire run(s) occur, expect increase Flame Lengths and ROS increasing likelihood of spots to m Expect to see more interior burning throughout the day.	es needles and ha winds in the area t above predictions ax predictions.	rdwood leaves star o potentially increas . Heavier firebrands	t to fall due to sco e above predicted I can also be lifted h	orching. evels. This would igher and further
Initial Attack - In areas where fue Most private land has not had any lands. Do size up before IA and co Air Operations: Inversion lifting by	fuel reduction trea	atments so expect he oths and ROS with c	avier fuel loading v urrent and expected	when IA on these
· · · · · · · · · · · · · · · ·				
Be cautious of cut over pond and dozers. Make sure dozer blade is dozers when constructing fireline.	bay sites. These si down low enough t	to catch stumps so th	ney don't become h	nung underneath

days.

Division /	Assignme	ent List		1. Branch				2. Div	ision/Group	A/D
3. Incident Name CO	UNTY LINE	:		4. Operational F		8/12	Wednesda	ay Day Sh	ift 0700 - 1800	
5.				Operation	ns Perso	nnel				
Operations Chief	MARTY BI	ENTLEY; PET	E KUBI	IAK	Division/	Group S	Supervisor	RANDY P	REWITT; CHA	D COOK (t)
Operations Chief (t)	GREG BR	OOKS (t); JEF	FF SCH	ARDT (t)	Air Attac	k Superv	visor	GREG HA	XBY4/19; STE	VE LITTLE (t)
Branch Director					Safety C	officer		LARRY H	OLSOMBACK;	BRAD LIDELL
6.				Resources As	signed t	his Peri	iod			
Strike Team/Task For	ce/ Resource	Designator		Leader		Num of Pers.	Trans. Y/N	Drop Off	PT./Time	Pick Up PT./Time
O-81;TFLD; 4/20			GORD	ON GROSSLIGHT		1	N			
E-5; ENG6;KY-DBF-611;	4/20		WILLA	RD WORLEY		3	N			
E-21;ENG6;NM-SNF; 4/2	4		RYAN	MONTOYA		3	N			
E-53;ENG6;CO-PBC;CAS	STLE ROCK; 4	/21	TAD A	NDERSON		3	N			
E-54;ENG6;NORTHWES	T FPD; 4/21		KRIST	ALYN OLME		3	N			
O-74;HEQB; 4/22			ANTH	ONY MANNING		1	N			
E-10;TPL2;SU62/63; 4/22	2		RYAN	MASON		1	N			
E-11;TPL2;SU64/65; 4/22	2		IVEY F	KENT		3	N			
O-160 STDZ; 4/22			JAME	S ROURKS		1	N			
DOZ2;TFC36;Private			SAVEI	LL SCHMIDT		1	N			
DOZ2;TFC37;Private			THAD	YOUNG		1	N			
WT FORESTRY CO	.;Private									
7. Control Operations						1	11		I	
Mop-up within 200 feet of Forestry Co.Water Tend			Look A	round.						
8. Special Instructions										
Utilize backers when back and fire danger is predicte	king up. Soft sp ad to be extren	bots in the sar ne. Don't be si	urprisec	d by the fire behavio	r and pla	n your ac	ctivities ba	ly. Stay alert	to changing contract and predict	onditions. Fuels are dry ed weather.
9.		-		sion/Group Comr	1					
	quency - RX 171.5500	Frequency 171.550		Tone 000.0		stem (ing		hannel	System	Channel
	154.2650	154.265				ling	_	10		
Logistics					· ·	5	_			
-	168.6750	168.675	50		ĸ	ling		14		
Prepared by (Resource				oved by (Planning S		-		Date Prep	ared	Time Prepared
Melonie Sellers (t)			Phil We						17/12	0700

	on Assignm	ent List	1. Branch					2. Division/Group			
3. Incident Name	COUNTY LINI		4. Operational	Period 04/18/ [.]	′12 V	Vednesda	ay Day Shi	ft 0700 - 1800			
5.			Operatio	ns Personn	nel						
Operations Chief	MARTY B	BENTLEY, PETE KUBI	AK	Division/Group Supervisor TIM WOODY, SHAWN NAGLE (T)							
Operations Chief (t)	GREG BF	ROOKS(t); JEFF SCHA	ARDT(t)	Air Attack S	Superv	visor	GREG HA	XBY/STEVE L	ITTLE (t)		
Branch Director			Safety Officer				KENT DAV	/ENPORT			
δ.			Resources A	ssigned this	s Peri	od					
Strike Team/Tas	k Force/ Resource	Designator	Leader	N		Trans. Y/N	Drop Off I	PT./Time	Pick L	lp PT./Time	
-17;TFLD; 4/28		TIM W	HARTON		1	N					
-19; ENG6;OK-CO	A; 4/20	JERRY	/ FLETCHER		3	N					
-48;ENG6;FT. APA	ACHE; 4/26	MARC	US BONITO SR.		3	N					
-56;ENG6;ATTAC	K ONE; 4/21	HANK	KIGHT		3	N					
-59;ENG6;CRANE	S; 4/21	MICHA	AEL THOMAS		3	N					
-40;TPL2 ; FL ST.M	MARK; 4/21	BILLY	JOE LORD		2	N					
0-80;HEQB; 4/23		RON F	ROCKIS		1	N					
-78.1;TPL2; FLS S	/T; 4/25		BAULDREE		1	N					
-78.2;TPL2/ FLS S					1	N					
-78.3;TPL2/ FLS S					1	N					
-78.4;TPL2/ FLS S					1	N					
	,,,,,,,,,,,,,,,,,,,,,,,,,,,,,,,,,,,,,,,										
-89;WAT1; 10/BAK		LOCAI	OPERATOR		1	N					
-90;WAT1; 40/BAK	KER CO. 4/24	LOCAI	OPERATOR		1	N					
. Control Operation	IS										
Provide structure pr Snag Safety/Look-u		II smokes within 200 fe	eet.								
. Special Instructior											
Utilize backers whe	en backing up. Soft	spots in the sand surf me. Don't be surprised									
Utilize backers whe nd fire danger is pr	en backing up. Soft	me. Don't be surprised	l by the fire behavio	or and plan y	our ac	tivities ba					
Utilize backers whe nd fire danger is pr 9.	en backing up. Soft edicted to be extre	me. Don't be surprised	l by the fire behavions in the fire behavions in the fire behavions in the fire behaviors in the fire behavior	pr and plan y	/our ac	mary	sed on curre	nt and predict	ed weathe	r.	
Utilize backers when and fire danger is pro- D. Function	en backing up. Soft	me. Don't be surprised	l by the fire behavio	or and plan y	/our ac s Sum em	mary			ed weathe		
Utilize backers whe nd fire danger is pr 9.	en backing up. Soft edicted to be extreme Frequency - RX	me. Don't be surprised Divi: Frequency - TX	l by the fire behavions the fire behavions in the fire behavions in the fire behavions in the fire behavions in the fire behaviors i	munications Syste	your ac s Sum em g	mary	sed on curre	nt and predict	ed weathe	r.	
Utilize backers when nd fire danger is pro- D. Function ommand actical Div/Group	en backing up. Soft edicted to be extrem Frequency - RX 171.5500	me. Don't be surprised Divi: Frequency - TX 172.3750	l by the fire behavions the fire behavions in the fire behavions in the fire behavions in the fire behavions in the fire behaviors i	munications	your ac s Sum em g	mary	sed on curre	nt and predict	ed weathe	r.	
Utilize backers when nd fire danger is pro- 9. Function command actical Div/Group ogistics	en backing up. Soft edicted to be extrem Frequency - RX 171.5500	me. Don't be surprised Divis Frequency - TX 172.3750 154.2950	l by the fire behavions the fire behavions in the fire behavions in the fire behavions in the fire behavions in the fire behaviors i	munications Syste King	your ac s Sum em g	tivities ba	sed on curre	nt and predict	ed weathe	r.	
Utilize backers when and fire danger is pro- D. Function ommand actical Div/Group ogistics ir to Ground	Frequency - RX 171.5500 154.2950	me. Don't be surprised Divis Frequency - TX 172.3750 154.2950 168.6750	l by the fire behavions the fire behavions in the fire behavions in the fire behavions in the fire behavions in the fire behaviors i	munications Syste Kinç Kinç	your ac s Sum em g g g	tivities ba	sed on curre hannel 4 12	nt and predict	ed weathe	r. Channel	

Divisio	on Ass	sianme	ent List		1. Branch				2. Div	vision/Group		
3. Incident Name		Signine		4. Operational Period								
	COUN	TY LINE			·	04/18		Wednesda	ay Day Sl	hift 0700 - 180	0	
5.					Operation							
Operations Chief			INTLEY; PETE KU			Division/0	•	•		JAMIE ATKINS; MARY OWEN (t)		
Operations Chief(t)	(GREG BRO	DOKS (t); JEFF S	CHAF	RDT (t)	Air Attack		visor		AXBY; STEVE	LITTLE	= (t)
Branch Director						Safety Of	ficer		GLEN ST	APLETON		
6.	·				Resources As	signed th	nis Peri	iod				
Strike Team/Task	k Force/ I	Resource [Designator		Leader		Num of Pers.	Trans. Y/N	Drop Off	PT./Time	Pi	ick Up PT./Time
O-55.50 TFLD; 4/18			TRI	ENT (GIRARD		1	N				
O-95;TFLD(t); 4/24			LAF	RRY ł	KILE		1	N				
E-4;ENG6;NC-NCF;	4/20		RIC	CHAR	D POWELL		3	N				
E-16;ENG6; NC-NCF	F; 4/21		BR	YAN	THOMAS		3	N				
E-17;ENG6;NC-NCF	; 4/21		AD	AM H	ENRY		3	N				
O-48;HEQB ;4/22			JOF		NTON		1	N				
E-12;TPL2;FL-FSS;	4/22				SHIVER		1					
E-13;TPL2;FL-FSS;					SHULER		1					
E-13,1PL2,PL-P33,4	4/22				SHULER			IN				
7. Control Operations	S											
Mop-up within 200 f	feet of lin	e. Snag Sá	afety/Lookup-Lool	k Aroı	und.							
8. Special Instruction Utilize backers when and fire danger is pre	backing	up. Soft sp be extrem	ots in the sand su e. Don't be surpris	urface ised b	roads can cause y the fire behavio	e your vehi r and plan	cle to sl your ad	hift abrupt ctivities ba	ly. Stay aler ased on curr	t to changing ent and predic	conditio ted wea	ns. Fuels are dry ather.
9.					on/Group Comr	nunicatio	ns Sun					
Function		ncy - RX	Frequency - TX	<	Tone		tem		Channel	Syster	n	Channel
Command		.5500	172.3750		146.2		ng		4			
Tactical Div/Group	154.	.2950	154.2950			Ki	ng		12			
Logistics												
Air to Ground	168	.6750	168.6750				ng		14			
Prepared by (Resc	ource Uni	it Leader)	Ар	prove	ed by (Planning S	Section Ch	nief)		Date Pre	pared	Time	Prepared

ICS 204

Melonie Sellers (t)

Phil Weston

0701

04/17/12

3. Incident Name COUNT 5. Deprations Chief	MARTY BENTLEY; PET GREG BROOKS (t); JEF Resource Designator	E KUBIAK F SCHARDT (t) Resources A Leader BILL CROLLY SHANE MCGOWAN	04/18/12 ons Personnel Division/Grou Air Attack Sup Safety Officer Assigned this F	el oup Su uperv er Peric	isor		ALBRAITH 4/22
5. Dperations Chief M Dperations Chief(t) G Branch Director 6. Strike Team/Task Force/ Re D-18;TFLD; 4/21 D-75;STEN; 4/24 E-14;ENG6;GA-CHF-061; 4/21 E-15;ENG6;GA-CHF-641; 4/21	MARTY BENTLEY; PET GREG BROOKS (t); JEF Resource Designator	E KUBIAK F SCHARDT (t) Resources A Leader BILL CROLLY SHANE MCGOWAN	ons Personnel Division/Grou Air Attack Sup Safety Officer Assigned this F	el oup Su uperv er Peric	upervisor isor	MARK SULLIVAN; B. G/ GREG HAXBY; STEVE	ALBRAITH 4/22
Dperations Chief M Dperations Chief(t) G Branch Director 6. Strike Team/Task Force/ Report 6. D-18;TFLD; 4/21 6. D-75;STEN; 4/24 6. E-14;ENG6;GA-CHF-061; 4/21 6.	GREG BROOKS (t); JEF Resource Designator	E KUBIAK F SCHARDT (t) Resources A Leader BILL CROLLY SHANE MCGOWAN	Division/Grou Air Attack Sup Safety Officer Assigned this F	up Su uperv er Peric	isor	GREG HAXBY; STEVE	
Dperations Chief(t) G Branch Director 6. Strike Team/Task Force/ Re D-18;TFLD; 4/21 D-75;STEN; 4/24 E-14;ENG6;GA-CHF-061; 4/21	GREG BROOKS (t); JEF Resource Designator	F SCHARDT (t) Resources A Leader BILL CROLLY SHANE MCGOWAN	Air Attack Sup Safety Officer Assigned this F	upervi er Peric	isor	GREG HAXBY; STEVE	
Branch Director 6. Strike Team/Task Force/ Report 0-18;TFLD; 4/21 0-75;STEN; 4/24 5-14;ENG6;GA-CHF-061; 4/21 5-15;ENG6;GA-CHF-641; 4/21	Resource Designator	Resources / Leader BILL CROLLY SHANE MCGOWAN	Safety Officer Assigned this F	er Perio			LITTLE (t)
6. Strike Team/Task Force/ Ro D-18;TFLD; 4/21 D-75;STEN; 4/24 E-14;ENG6;GA-CHF-061; 4/21 E-15;ENG6;GA-CHF-641; 4/21	1	Leader BILL CROLLY SHANE MCGOWAN	Assigned this F	Perio	bd		
Strike Team/Task Force/ Ro D-18;TFLD; 4/21 D-75;STEN; 4/24 E-14;ENG6;GA-CHF-061; 4/21	1	Leader BILL CROLLY SHANE MCGOWAN	Num		bd		
D-18;TFLD; 4/21 D-75;STEN; 4/24 E-14;ENG6;GA-CHF-061; 4/21 E-15;ENG6;GA-CHF-641; 4/21	1	BILL CROLLY SHANE MCGOWAN		m of			
D-75;STEN; 4/24 -14;ENG6;GA-CHF-061; 4/21 -15;ENG6;GA-CHF-641; 4/21		SHANE MCGOWAN			Trans. Y/N	Drop Off PT./Time	Pick Up PT./Time
-14;ENG6;GA-CHF-061; 4/21 -15;ENG6;GA-CHF-641; 4/21				1	N		
-15;ENG6;GA-CHF-641; 4/21				1	N		
	1	CURTIS SHELL		2	N		
-18;ENG6;NM-CAF; 4/23		SCOTT ROPER		2	N		
		JOSE TRUJILLO		3	N		
-49;ENG6;AZ-COF; 4/26		JAMES BURTON		3	N		
E-57;ENG6;ATTACK ONE; 4/22		CARLOS GUTIRREZ		3	N		
E-67;ENG6;CHOCTAW; 4/22		RAYMOND LUDLOW		3	N		
0-49; HEQB; 4/21		TODD WOOTEN		1	N		
0-178;HEQB (t);4/26		JIMMY KAMINSKI		1	N		
-7;TPL3;SC-SRF ; 4/18		MOZELL BROOKER		2	N		
-41;TPL2;GA-OKR; 4/23		ADAM McCULLOUGH		2	N		
-157;SKIDGINE; 5/1		CHRIS LEROUGE		2	N		
-87;WAT3;ORANGE SPRING	GS; 4/25	RICHARD POWELL		1	N		
. Control Operations							
Continue to Mop-Up within 20 Snag Safety - Look Up and Lo Minimize driving through soft,	ook Around.	n V.					
. Special Instructions							
Itilize backers when backing u	up. Soft spots in the san	nd surface roads can caus	se vour vehicle t	to sh	ift abruntl	v. Stay alert to changing c	onditions. Fuels are dr

9. Division/Group Communications Summary										
Function	Frequency - RX	Frequency - TX	Tone	System	Channel	System	Channel			
Command	171.5500	172.3750	146.2	King	4					
Tactical Div/Group	154.2800	154.2800		King	11					
Logistics										
Air to Ground	168.6750 168.67			King	14					
Prepared by (Resource Unit Leader) Melonie Sellers (t)			proved by (Planning S Weston	Section Chief)	Date Prepa 04/1	ared Tir 17/12	ne Prepared 0701			

	Division Assignment List				1. Branch					2. Division/Group			
3. Incident Name	COUNTY L	INE		4. Operational	Period 04/18/ [/]	12 V	y Day Shift 0700 - 1800						
5.				Operatio	ns Personn	el							
Operations Chief	MAR	TY BENTLE	Y; PETE KUB		Division/Gr		upervisor	DAVID MC	FEE				
Operations Chief(t)	GREG	BROOKS	(t); JEFF SCH	IARDT (t)	Air Attack S	Superv	visor	GREG HA	GREG HAXBY; STEVE LITTLE (t)				
Branch Director					Safety Offic	cer		TOM KRU					
δ.				Resources A			od						
	Coroo/ Dooo		eter	Leader	-		Trans.	Drop Off I	DT /Time	Diak	Up PT./Time		
Strike Team/Task		urce Design			F	Pers.	Y/N		-1./Time	PICK	op PT./Time		
-3;ENG6;NC-NCF;				AN DEWHURST		2	N						
-22;ENG6,AL-ALF;				GILLILAND		3	N						
-50;ENG6;NM-SDC				ESEARLES		3	N						
-51;ENG6;PLATTE			DAN F	ROSS		3	N						
-52;ENG6;PLATTE	CANYON #4;	4/21	CODY	COX		3	N						
-44;DOZ2;AR-OUR	R; 4/26		JUSTI	JS BEGGS		2	N						
Control Operation	S				I					1			
Mop up within 200 f Snag Safety - Look	feet of line. Mo Up/Look Arou	onitor condit nd.	ion of Road 27	74 for access.									
. Special Instructior	IS												
tilize backers when nd fire danger is pre	backing up. S edicted to be e	oft spots in t xtreme. Dor	the sand surfa 't be surprised	ce roads can cause d by the fire behavio	e your vehicle or and plan y	e to sh our ac	nift abrupt ctivities ba	ly. Stay alert sed on curre	to changing (nt and predic	conditions ted weath	. Fuels are dry ner.		
9.			Divi	sion/Group Com	munications	s Sum	nmary						
Function	Frequency -	RX Freq	uency - TX	Tone	Syste			hannel	Syster	m	Channel		
ommand	171.5500	1	72.3750	146.2	King)		4					
actical Div/Group	154.2950	1	54.2950		King	9		12					
ogistics													
ir to Ground	168.6750	1	68.6750		King	3		14					
Prepared by (Reso	ource Unit Lea	der)	Appro	oved by (Planning	Section Chie	ef)		Date Prepa	ared	Time F	repared		
Ielonie Sellers (t)				Weston					17/12		1041		

Division As	signment List		1. Branch				2. Division/Group	1.0
3. Incident Name			4. Operational F) e ni e el				IA
	ITY LINE		4. Operational F		8/12 V	Vednesda	ay Day Shift 0700 - 180	0
5.			Operation	ns Perso	nnel			
Operations Chief	MARTY BENTLEY; PET	E KUBIA	AK	Division/	Group S	upervisor	MIKE BOT	
Operations Chief(t)	ons Chief(t) GREG BROOKS (t); JEFF SCH/			Air Attac	k Superv	visor	GREG HAXBY; STEVE	ELITTLE (t)
Branch Director				Safety O	fficer		GLEN STAPLETON	
6.	1		Resources As	signed t	his Peri	od		
Strike Team/Task Force/	Resource Designator		Leader		Num of Pers.	Trans. Y/N	Drop Off PT./Time	Pick Up PT./Time
O-26;ICT4		BYRON	N HART		1	N		
O-28 ICT4		SHAWI	N KINGHORN		1	N		
C-2;ASHEVILLE IHC; 4/21		MIKE HONEYCUTT			20	N		
E-23; ENG6;NM-CIF-623; 4/2	24	DUWAYNE ERIACHO			3	N		
E-55; ENG6;TRAILRIDGE; 4	/23	McDAVID; HATFIELD			3	N		
ENG6; FL-FNF #461;		HOWARD HARVEY			2	N		
ENG6; FL-FNF #462;		LONNIE STALCUP			2	N		
O-76;HEQB; 4/22		ASHLE	Y BAXLEY		1	N		
E-8;TPL2;FL-FSS; 4/22		ROBEF	RT BURNS		1	N		
E-9;TPL2;FL-FSS; 4/22		JEREM	IY PARK		1	N		
E-126;TPL2;OSC 03;		REGGI	E NELSON		1			
E-127;TPL3;OSC 02; 4/20			I LAGO; O-170		1	N		
7. Constral On constitute								

7. Control Operations

Be prepared to disengage from assigned Divisions and move to Initial Attack. Strike Team Haymon staged at Eddy Tower site. IA resources at Eddy Tower check the 119 Fire. IA resources at district office check the Railroad Fire. Snag Safety/Look-up-Look Around.

ICT4/(2) TRACTOR PLOW UNITS TO BE STAGED AT DISTRICT OFFICE.

8. Special Instructions

Utilize backers when backing up. Soft spots in the sand surface roads can cause your vehicle to shift abruptly. Stay alert to changing conditions. Fuels are dry and fire danger is predicted to be extreme. Don't be suprised by the fire behavior and plan your activities based on current and predicted weather. Paramedic Paul McDavid and EMT Art Hatfield with E-55.

* ICT will assign Tactical Channel/Frequency upon Initial Attack assignment.

9. Division/Group Communications Summary									
Function	Frequency - RX	Frequency - TX	Tone	System	Channel	System	Channel		
Command	171.5500	172.3750	146.2	King	4				
Tactical Div/Group					*SEE SPL. INSTR				
Logistics									
Air to Ground	168.6750	168.6750		King	14				
Prepared by (Resource Unit Leader) Melonie Sellers (t)			oved by (Planning S eston	Section Chief)	Date Prepa 04/1	ared Tim 7/12	e Prepared 0700		

Divisio	n Ass	ignmer		1. Branch					2. Division/Group CONTINGENCY			
3. Incident Name		-			4. Operational							
	COUNT	TY LINE				04/18		Vednesda	ay Day Shi	ft 0700 - 180	0	
5. Operations Chief	N.		ITLEY (t); PE			ns Person		upenvicer			DETTE	NBERG (t)
Operations Chief Operations Chief (t)					SCHARDT (t)					DALE DONOHUE; D.GRETTENBERG (t) GREG HAXBY; STEVEN D LITTLE (t)		
Branch Director		DREG DRU	Ur\3 (I); JEF			Safety Of		1501	GREG HA	ADI, SIEVE		
6.					Resources A	-	is Peri Num of					
Strike Team/Task			•		Leader		Pers.	Y/N	Drop Off	PT./Time	Pic	k Up PT./Time
E-39.1;ENGB;CNF #7	722; 4/23			GREG	SALANSKY		2	N				
E-25;EXCAVATOR;J	OHN DEE	ERE			ONSTRUCTION		1	N				
E-26;EXCAVATOR;					ONSTRUCTION		1	N				
E-102;BATWING MO					ONSTRUCTION		1	N				
E-104;EXCAVATOR/	MULCHE	R;			ONSTRUCTION		1	N				
E-119;GRADER #1					ONSTRUCTION		1	N				
E-118;GRADER #2				ROT C	ONSTRUCTION		1	N				
7. Control Operations												
Brush out and grac Snag Safety/ Look	de roads f	or all Divisi k Around	ons.									
 Special Instructions Utilize backers whe Fuels are dry and fi weather. 	n backing	g up. Soft sp r is predicte	oots in the sa d to be extre	nd surf me. Do	ace roads can cau n't be surprised by	use your vel / the fire be	nicle to havior a	shift abru and plan y	otly. Stay ale our activities	rt to changing based on cu	g conditi rrent an	ons. d predicted
9.				Divis	sion/Group Com	municatior	ns Sum	nmary				
Function	Frequen		Frequency -	· TX	Tone	Syst	tem		hannel	Syster	n	Channel
Command	171.5		172.375		146.2	Kii	•		4			
Tactical Div/Group	154.2	2650	154.2650)		Kii	ng		10			
Logistics												
Air to Ground	168.6		168.675			Kii	-		14		_ <u>_</u>	
Prepared by (Resoned Melonie Sellers (t)	urce Unit	Leader)	F	Appro Phil We	ved by (Planning ston	Section Ch	iet)		Date Prepa 04/	ared 17/12	Time	Prepared 0701
ICS 204					Fii	nal				Page	e of	ICS 204 Forms

Divisi	on Assignme	ent List	1. Branch				2. Divi	sion/Group	IGH ⁻	Г
3. Incident Name			4. Operational F	Period 04/18/1	12 V	/ednesda	v Night Sh	ift 1800 - 070		<u> </u>
5.			Operatio	ns Personr	nel		<u> </u>			
Operations Chief	FENN WIN	IBERLY O-55.11	oporado	Division/Gr		upervisor	ALTON AN	IDERSON O	16; 4/21	
Operations Chief(t)				Air Attack S	ack Supervisor					
Branch Director				Safety Offic	afety Officer (ON CALL) LIDELL 812-583-5543; HOLSUMBACK 706					CK 706-934-7581
δ.			Resources As	signed this	s Peri	od				
	k Force/ Resource	Designator	Leader	N		Trans.	Drop Off I	PT./Time	Pic	k Up PT./Time
-1;ENG6;TN-CNF-	641: 4/25	DAVID	DAVID IVES			Y/N N	•			·
-2 ;ENG6;TN-CNF			MATOY		2	N				
-20;ENG6;KY-LBF			L CASTO		3	N				
		OUDT								
0-77;HEQB; 4/22	1/00	CURT			1	N				
-8;TPL2;FL-FSS; 4					1	N				
-9;TPL2;FL-FSS; 4			EW ROSS		1	N				
-10;TPL2;FL-FSS;			MASON		1	N				
-11;TPL2;FL-FSS;			THAN ROBERTS		1	N				
-12;TPL2;FL-FSS;			Y SHIVER;		1	N				
-13;TPL2;FL-FSS;	4/22	BRANI	DON BENNETT		1	N				
. Control Operation Base all actions or Snag Safety/Look	n briefing and progre	ess made by day shift.	Patrol and monito	r all control I	lines.					
Fuels are dry and weather. Night ope	en backing up. Soft fire danger is predic	spots in the sand surf ted to be extreme. Do imitations to visibility ws.	n't be surprised by	the fire beh	avior a	and plan	our activities	based on cu	g condition rrent and	ons. d predicted
		N WILL BE CLO :4536 (AFTER 1		CONTAG	CT O	SCEOL	A N.F. DI	SPATCH		
9.		Divis	sion/Group Comr	nunication	s Sum	mary				
Function	Frequency - RX	Frequency - TX	Tone	Syste	em		Channel	Syster	n	Channel
ommand	171.5500	172.3750	146.2	Kin	-		4			
actical Div/Group	154.2650	154.2650		Kin	g		10			
ir to Ground	168.6750	168.6750		Kin	a		14			
	ource Unit Leader)	Appro	ved by (Planning S		•		Date Prepa	 ared	Time	Prepared
elonie Sellers (t)		Phil We						17/12		0659

1. INCIDENT N		_	2. OPS PERIOD DAT	E:	START TIN		SUNRISE:	SUNSET:
	County L	ine	04/18/12		0700	1900	0700	2000
MONITOR AIR SITUATIONAL	TO GROUND FREQ	WHEN AIRCRAFT H PRIORITY ALC	ns Special Equipment FT ARE IN YOUR DIVIS DNG WITH BUCKET W 5)	SION.	Air M	DEVAC AIRCRAFT: lethods – call sign ma One #800-223-4878	30°31.14	Center of fire is X 82°27.39 L 7 mi. radius 555
6. PERSONNEL	NAME	PHONE #	7. FREQUENCIES	AM	FM	8. FIXED-WING Avail/ T-48 and B-28 at LCQ T-44 and L-65 at CHA	- Day off Friday	0900-1900 hrs.
AOBD	Bruce Wicks	530-906-2224	AIR/ AIR Primary	122.2750 A-6		Air Attack Platforms: N1314S Cessna 337 A 2459 Steve Little – ATGS-T	-13 Greg Haxby	– ATGS 208-709-
ASGS	Mike Rock	606-599-2377	AIR/ AIR Second	123.4000 A-14				
			National Flight Following (Narrow Band)		168.650N Tone 110.9 TX & RX	Lake City Helibase (LC	CQ) 30° 11.23	6' X 82° 34.460'
HEB2	Robin Vinovich	606-875-5748	Air/Gnd Primary Air/Gnd Secondary		168.675N 168.1250 Tone 156.7			
HEB2(T)	Wes Bentley	706-499-5076	COMMAND	See comm. plan				
HLCO	Bob Leighty	970-250-0353				1		
Dispatch	Osceola Dispatch	386-752-2899 ext.4523	DECK		163.100			
Tanker Base	Lake City Tanker Base	386-758-9078						
Helibase	Lake City HB	386-755-7271	AIR GUARD		168.625N Tone 110.9	1		

9. HELICOPTERS (Use Additional Sheets as Necessary)

FAA N#	T Y	MAKE/ MODEL	BASE	AVAIL	HMGB	REMARKS	FAA N#	T Y	MAKE/ MODEL	BASE	AVAIL	HMGB	REMARKS
N203HA	3	Bell 407	LCQ	0830	M. Hardy	A-3							
N14HX	3	Bell 407	LCQ	0830	J. Burk	A-4							
N2FH	1	S-70C	LCQ	0830	T. Berk	A-1							

10. TASK/ MISSION/ ASSIGNMENT (Type/ function includes: Air Tactical, Retardant, Recon, Personnel Transport, Bucket Operations, SAR, etc.								
TYPE/FUNCTION	NAME OF PERSONNEL OR CARGO (If applicable) or instructions for tactical aircraft	MISSION START	FLY FROM	FLY TO				
		START						
Air Attack	Maintain coverage as directed by Operations	As Requested	LCQ	Fire				

TYPE/FUNCTION	NAME OF PERSONNEL OR CARGO (If applicable)	MISSION	FLY FROM	FLY TO
	or instructions for tactical aircraft	START		
Bucket Support	Bucket support as requested by Operations	As	LCQ	Fire
		Requested		
PAX/Cargo	Helicopter best suited to request.	As requested	LCQ	Fire
MEDIVAC	Request through ICP Communications & MEDL on Command	As requested	LCQ	As directed
	Repeater. Give location: lat/long if known. Refer to Medical plan/IAP			
Recon/ Mapping	Request thru operations as needed.	1100 hrs. & ?	LCQ	Fire
Operations	Ops. Recon	As requested	LCQ	Fire
Initial Attack Assistance	Support I.A. as requested by Operations	As requested	LCQ	As directed
NOTES:	DESIGNATED MEDEVAC - N203HA (secondary) will be utilized if			
	Trauma One is not available			
	Okee Type 3 N1065C may be available at Pogo H.B.			
	DESIGNATED I.A. – N14HX			
HELIBASE	Crash/Rescue Kits –			
SUPPORT EQUIPMENT	Helibase trailer – Forest Resource			

HEALTH AND SAFETY MESSAGE

SAFETY starts with YOU

We are <u>ALL</u> accountable for <u>SAFE</u> behavior

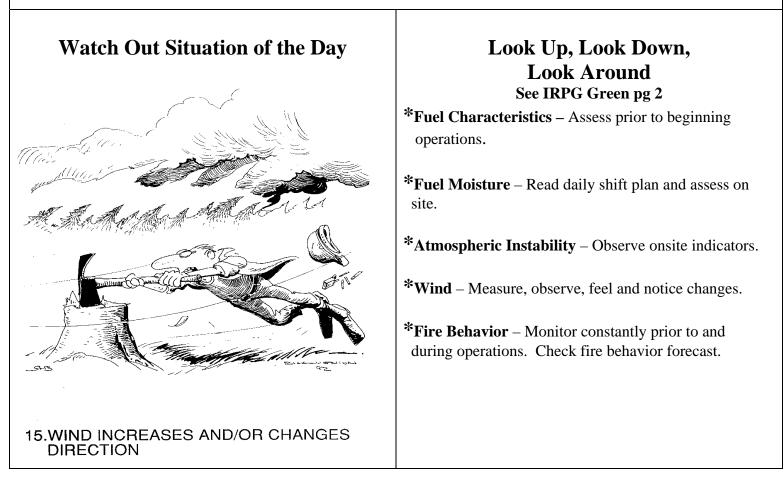
INCIDENT: County Line	DATE: April 18, 2012	TIME: Day / Night
Major Hazards and Risks: Air Operation; T-Sto	orms; Dehydration	

DRIVING – Drive defensively with lights on at all times. Wear your seatbelt. Anticipate oncoming traffic. Watch for wildlife and difficult roads. Do not use cell phone.

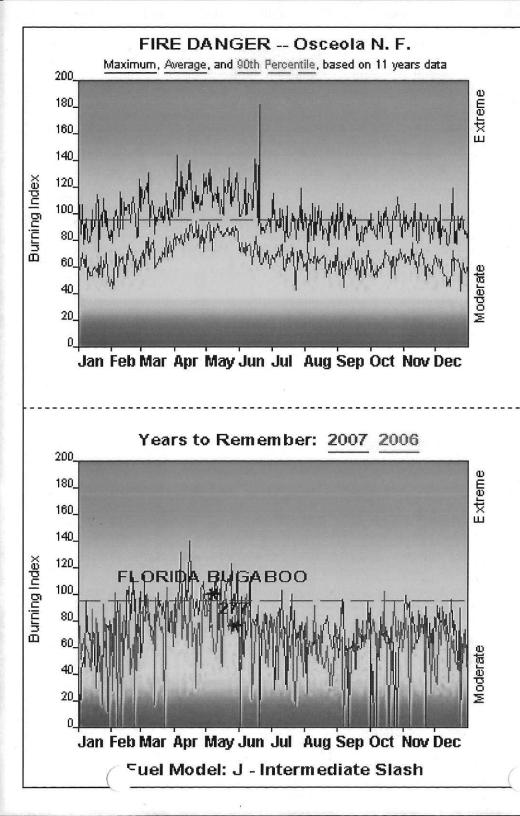
AIR OPERATIONS – Maintain positive **communications** with adjacent ground units and aircraft in your area. Use signal mirrors to signal pilot to your location. Ground crews must maintain a safe distance during water drops.

T-STORMS- A building or your vehicle is the safest place to protect you from lightning strikes. Avoid single large trees. See page 75 of the Incident Response Pocket Guide.

DEHYDRATION- It will be hot or hotter, so be aware of heat illness – heat stroke kills quickly and requires prompt medical attention. Drink lots of water on and off shift to keep hydrated.



Incident Safety Officers: Larry Holsomback, Brad Lidell, Tom Krueger, Kent Davenport, Glen Stapleton Buddy Kelley (T).



Fire Danger Area:

- Osceola National Forest
- Jacksonville, FL
- Olustee, Eddy Tower
 * Meets NWCG Wx Station Standards

Fire Danger Interpretation:



EXTREME -- Use extreme caution (Caution) -- Watch for change

addony -- watch for change

Moderate -- Lower Potential, but always be aware

Maximum -- Highest Burning Index by day for 1998 - 2008

Average -- shows peak fire season over 11 years (4010 observations) 90th Percentile -- Only 10% of the 4010 days from 1998 - 2008 had an Burning Index above 95

Local Thresholds - Watch out: Combinations of any of these factors can greatly increase fire behavior: 20' Wind Speed over 15 mph, RH less than 30%, Temperature over 90, Keetch-Byram Drought Index over 450

Remember what Fire Danger tells you:

 Burning Index gives day-to-day fluctuations calculated from 2 pm temperature, humidity, wind, daily temperature & rh ranges, and precip duration.
 Wind is part of BI calculation.
 Watch local conditions and variations across the landscape -- Fuel, Weather, Topography.

Visten to weather forecasts -- especially WIND.

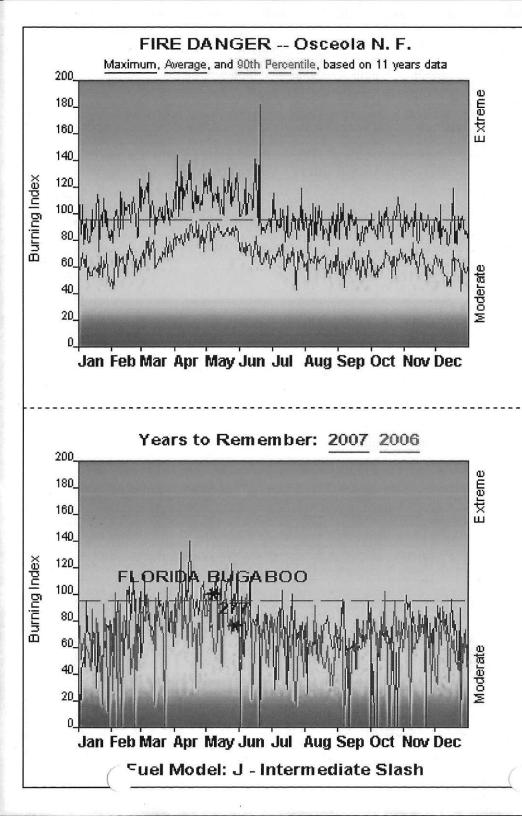
Past Experience:

Significantly high fuel loading Forest-wide. Green fuels in Florida burn more intensely due to chemical content. Swamp fuels produce significant short- and long-range spotting. Lightning strike mor frequent in Florida than in other southern state. Terrain: mucky soils require 4-wheel drive. Above average wind speeds, even slight increases, when combined with previously mentioned local factors can rapidlycontribute to fire growth. Potential extreme fire behavior or large fire growth likely with any of the following conditions: BI above 70, Dispersion index above 55, Mixing height above 6500°.

Responsible Agency: US Forest Service - NFs in Florida FF+4.0.2 07/01/2009-12:25 (CADocuments and Settings\wburns\Desktop\Osceola09)

Design by NWCG Fire Dang

/orking Team



Fire Danger Area:

- Osceola National Forest
- Jacksonville, FL
- Olustee, Eddy Tower
 * Meets NWCG Wx Station Standards

Fire Danger Interpretation:



EXTREME -- Use extreme caution

(Caution) -- Watch for change

Moderate -- Lower Potential, but always be aware

Maximum -- Highest Burning Index by day for 1998 - 2008

Average -- shows peak fire season over 11 years (4010 observations) 90th Percentile -- Only 10% of the 4010 days from 1998 - 2008 had an Burning Index above 95

Local Thresholds - Watch out: Combinations of any of these factors can greatly increase fire behavior: 20' Wind Speed over 15 mph, RH less than 30%, Temperature over 90, Keetch-Byram Drought Index over 450

Remember what Fire Danger tells you:

 W Burning Index gives day-to-day fluctuations calculated from 2 pm temperature, humidity, wind, daily temperature & rh ranges, and precip duration.
 W Wind is part of BI calculation.
 W watch local conditions and variations across

the landscape -- Fuel, Weather, Topography.

🕊 Listen to weather forecasts -- especially WIND.

Past Experience:

Significantly high fuel loading Forest-wide. Green fuels in Florida burn more intensely due to chemical content. Swamp fuels produce significant short- and long-range spotting. Lightning strike mor frequent in Florida than in other southern state. Terrain: mucky soils require 4-wheel drive. Above average wind speeds, even slight increases, when combined with previously mentioned local factors can rapidlycontribute to fire growth. Potential extreme fire behavior or large fire growth likely with any of the following conditions: B1 above 70, Dispersion index above 55, Mixing height above 6500'.

Responsible Agency: US Forest Service - NFs in Florida FF+4.0.2 07/01/2009-12:25 (CADocuments and Settings\wburns\Desktop\Osceola09)

Design by NWCG Fire Dang

/orking Team

Incident	t Radio (Communications Pl	an 1. Inciden	t Name INTY LINE	2. Operational Period 04/18/12 Wedneso	day Day/Night Shift 0700 - 0700
3.			Basic Radio	Channel Utiliza	ation	
Radio Type	Channe			iency/Tone	Assignment	Remarks
King	1	Admin	RX 171.5500 000.0	TX 171.550	O Admin	
King	2	Olustee	RX 171.550	TX 172.375	0 Olustee	
			167.9			
King	3	R8 Fire	RX 169.9000	TX 169.900	0 R8 Fire	
King	4	Eddy	RX 171.5500	TX 172.375	D Eddy	
			146.2			
king	5	DOF 62	RX 159.3300 94.8	TX 151.347	5 DOF 62	
				TV 454 070		
King	6	DOF 190	RX 151.2725	TX 151.272	5 DOF 190	
King	7	DOF 191	RX 151.2875	TX 151.287	5 DOF 191	
King	8	East Tower A	RX 168.4750	TX 173.812	5 East Tower A	C6
King	9	Baker Fire	RX 154.4000	TX 154.400	D Baker Fire	
			156.7			
King	10	Red	RX 154.2650	TX 154.265	D Red	
King	11	White	RX 154.2800	TX 154.280	0 White	
King	12	Blue	RX 154.2950	TX 154.295	D Blue	
King	13	East Tower B	RX 173.0375	TX 167.325	D East Tower B	C-12
King	14	AIR 2 GRD	RX 168.6750	TX 168.675	AIR 2 GRD	
King	15	AIR 2 GRD TWO	RX 168.1250	TX 168.125	AIR 2 GRDTWO)
			156.7			
King	16	Air Guard	RX 168.6250	TX 168.625	O Air Guard	
			110.9			
4. Prepared by	y (Commu	inications Unit)			·	5. Date Prepared 6. Time Prepared
Larry Garre	tt 404-3	54-5279				04/17/12 0654
ICS 205				Final		Page 1 of 2 ICS 205 Form

Incident	Radio (Communications Pla	an 1. Inciden	t Name JNTY LINE	2. Operational Period 04/18/12 Wednes	day Day/Night Shift 0700 - 0700
3.			Basic Radio	Channel Utiliza	ation	
Radio Type	Channel	Function	Frequ	uency/Tone	Assignmen	t Remarks
King	1	West Oke IA	RX 167.1250	TX 163.150) West Oke	
			Tone Rx156.7	Tx156.7		
King	2	South Oke IA	RX 164.7750	TX 163.150) South Oke	
			Tone 123			
King	3	Olustee IA	RX 171.5500	TX 172.375) Olustee	
			Tone Tx167.9			
King	4	Eddy IA	RX 171.5500	TX 172.375	D Eddy	
			Tone 146.2			
King	5	GA Mobile to	RX 159.3900	TX 159.390) GA Mobile to M	obile
5		Mobile IA				
King	6	GA Compact IA	RX 159.2850	TX 159.285	GA Compact	
g						
King	7	FFS 62 IA	RX 159.3300	TX 151.347	5 FFS 62	
i ting	'		Tone Tx 094.8			
Vine	0			TX 151.272		
King	8	FFS 190 IA	RX 151.2725	1X 151.272	5 FFS 190	
King	9	FFS 191 IA	RX 151.2875	TX 151.287	5 FFS 191 IA	
King	10	FFS192 IA	RX 159.2475	TX 159.247	5 FFS 192	
-						
King	11	Red IA	RX 154.2650	TX 154.265) Red IA	
C C						
King	12	White IA	RX 154.2800	TX 154.280) White	
Ū						
King	13	Blue IA	RX 154.2950	TX 154.2950) Blue	
King	14	R8 Fire IA	RX 169.9000	TX 169.900	D R8 Fire	
E						
King	15	Air to Grnd Two IA	RX 168.1250	TX 168.1250) Air to Grnd Two	
			Tone Tx 156.7		—	
King	16	Air Guard IA	RX 168.6250	TX 168.6250) Air Guard	
J			Tone Tx 110.9			
4. Prepared by	V (Commu	nications Unit)				5. Date Prepared 6. Time Prepared
Larry Garret						04/17/12 0653
ICS 205				Final		Page 2 of 2 ICS 205 For

ICS-206	1. Incident Name		2. Date Prepared 3. Time P		3. Time Prepared			onal Period	
MEDICAL PLAN	County Li		4-17-1		1900		April 18, 2012 0700-0700		
		5. Incident Med	ical Aid Sta	ation				Daran	andico
Medical Aid Statio	Medical Aid Stations Location				Paramedics Yes No				
Medical Unit 434-66	-	ICP Public Safety			nter			X	110
Medical Unit in the field		Sat Phone 1-480-768-2500 then enter 881651434723						x	
Gary Clarke 606-462-0234		Drop Point 25 - Day Shift					X		
			.,						
Tom Christian 727-389-2481 Intial Attack					X				
Poision Control	800-222-1222						~		
		6. Transp	ortation						
		A. Ambulan		S					
N			ddroos					Paran	
Name Columbia County EMS (Name			Address Phone 911				Yes X	No
Baker County EMS	511)				911			× X	
•							<u> </u>	^	
Trauma One			<u></u>		800-22	3-487	8		
		B. Incident	Ambulance	S				Paran	nedics
Name Location				Yes	No				
None on incident									
		7. Hos				1			
			Trave	l Time		Hel	ipad		urn nter
Name		Address	Air	Grnd	Phone	Yes	No	Yes	No
Shands at Lake Shore	Lat N30		5	45	386-754-8001 X				Х
Lake City Medical Center	Long W Lat N30		min 5	min. 45	386-719-9393	X			Х
-	Long W	82 37.0	min	min					
Shands at Jacksonville	Lat N30 Long W	20.97 /81 39.92	30 min	1 hrs	800-233-4878	X			Х
Shands Gainsville	Lat N29	38.33	20	1	352-265-0200			X	
	Long W	82 20.55 8. Medical Emerg	min ency Proc	hrs					
Please identify the E	MT and P					aenc	ies v	will be)
reported to the Divisi									
radio or cell phone.									
and transport needs.									
radio traffic and will			-					IEDL \	WIII
respond to communi transportation needs								nlv	
Medical Transport wi									al
unit (727) 243-4144				,					
					(Safety Officer)				
Gene Paul Matson (434-6	b 5-U44 4)		Brad Lide	ell					

Finance Notes

We are in demob so please note the lists and start the process as soon as your name and date is confirmed.

We need to see the following resources:

- E-8
- E-8.2
- E-9
- E-9.2
- E-10
- E-10.2
- E-12.2
- E-13
- E-13.2

If you have questions or concerns, please come by the ICP or contact us at 386-754-4573.

Sandra Smith Morris

Finance Section Chief



Trainees remember to bring your Task Book and your Individual Performance Evaluation to the Training Specialist during your Demobing process.

We will still be available before and after the 0700 and 1800 Operational Period Briefings.

James Mason Training Specialist Greg Seamon Training Specialist trainee April 18, 2012

INCIDENT PHONE LIST

COMMAND		DISPATCH/Coordination Centers				
Mike Dueitt - ICT2	850-228-0320	Osceola NF Dispatch	386-752-2577 X4536			
Steve Parrish - ICT2 (t)	850-524-1244	FICC	850-523-4419			
		SACC	678-320-3000			
SAFETY		OPERATIONS				
Larry Holsomback - SOF2	706-934-7581	Pete Kubiak	404-661-4819			
Buddy Kelley - SOF2 (t)	850-570-8991	Greg Brooks - OSC2 (t)	828-421-5025			
Kent Davenport - SOF2	334-324-9253	Pete Myer - OSC2	386-867-2394			
Brad Lidell - SOF2	812-583-5543	Jeff Schardt - OSC2 (t)	706-280-5480			
Don Neal - SOF2	601-209-4764	Marty Bentley - OSC2	423-584-1682			
Tom Kreuger - SOF2	812-719-4953					
Glen Stapleton - SOF2	540-529-3647					
Safety Desk	386-754-4572	AIR OPERATIONS	-			
		Bruce Wicks - AOBD	530-906-2224			
INFORMATION		Mike Rock - ASGS	606-599-2377			
Fire Info Desk	386-754-4561	Greg Haxby - ATGS	208-709-2459			
Bonnie Strawser - PIO2	252-216-8667	Robin Vinovich - HEB2	606-875-5748			
John Bearer - PIO2	717-802-4963	Wes Bentley - HEB2 (t)	706-499-5076			
Petra Setlich - PIO2 (t)	423-432-2840					
Haven Cook - PIO2 (t)	850-274-0960					
PLANNING		FINANCE				
Marg Olson - PSC2	573-647-5844	Sandra Smith Morris - FSC2	404-909-0734			
Phil Weston - PSC2	850-443-4279	Bonita Johnson - FSC2 (t)	859-556-1572			
Jo Ann Smith - RESL	318-229-2609	Kim Winkler - TIME (t)	386-754-4573			
Melonie Sellers - RESL (t)	601-850-8997	David Glass - COST	575-626-5749			
Sarah Davis - SCKN	540-969-6383	Holly Cyprian - COST (t)	928-287-8886			
SCKN/DMOB FAX	386-754-4538	Finance Desk	386-754-4573			
Dan Belanger - DMOB	828-231-1529	Finance FAX	386-754-4557			
Demob Desk	386-754-4586		000 104 4001			
Jeff DeMatteis - SITL	601-415-9080	LOGISTICS				
Lori Pittman - GISS	615-867-4407	Bob Harrel - LSC2	404-354-5285			
Jaclyn Solodovnick - GISS (t)	352-870-0415	Jerry Jusilla - LSC2	404-354-6521			
Gary Jarvis - FBAN	202-379-6993	Peter Dybing - LSC2 (t)	340-626-6365			
Rick Davis - IMET	240-778-5277	Tom Piper - ORDM	404-354-5316			
	2-10-110-3211	Chris Combs - RCDM	727-992-0046			
Rusty Brown - CTSP	478-973-6231	Gene Paul Matson - MEDL	434-665-0444			
James Mason - TNSP	479-228-2165	Duane Cihlar - FACL	218-370-1662			
Greg Seamon - TNSP (t)	850-556-8613	Ken Bracy - Hotel Manager	404-354-5349			
oreg Seamon - MOF (I)	000-00010	Todd Waller - GSUL	501-337-6308			
LOGISTICS Security		Roger Wilhite - GSUL	918-696-9392			
Greg Blanks - SECM	912-210-3976	Chris Alford - GSUL (t)				
Jim Watson - FS LEO			571-334-8549			
	850-320-5209	Cameron Crisp -SPUL (t)	340-642-2035			
Jeff Jaaschneg - FS LEO	352-350-3699	Larry Garrett- COML	404-354-5279			
Chris Cason - FS LEO	386-623-5060	Communications Desk	386-754-4560			
Jesse Schiferd - FS LEO	605-391-4858					
Steve Berger - FWS LEO	305-304-9627					

UNIT LOG		1. Incident Name 2. Date Prepared		pared 3.	3. Time Prepared		
4. Unit Name/Designators 5		Unit Leader (Name and F	6.	6. Operational Period			
7.	Personnel Roster Assigned						
Name		Personnel Roster Assigned ICS Position			Home Base		
8.		Activity	Log				
Time	Major Events						
9. Prepared By:							