ORANGE BLOSSOM FIRE

FL-BCP-014017



Wednesday April 30, 2014

Day Shift 0730-1800hrs

PPH3NX(1502)

PPFSH3NX014001



INCIDENT OBJECTIVES	1. Incident Name		2. Date Prepared	3. Time Prepared
4. Operational Period	Orange Blo	<u>.</u>	04/29/2014	1300
5. General Control Objectives For The		0, 2014		
1. Provide for firefighter and publi				
2. Keep fire west of the Cowbell S	•			
•		C		
3. Protect BCP resources and priv		fire area.		
4. Keep fire North of the Interstate	75 corridor.			
5. Keep fire south of the Big Cypro	ess Reservation/ BI	CY Preserver shar	ed boundary.	
6. Keep the Fire east of Nobles Gr	ade.			
7. Utilize Minimum Impact Suppre	ssion Tactics withir	n Wilderness Area	Boundaries.	
6. Weather Forecast For Period				
See attached weather forecast				
7. General Safety Message				
See attached Safety message				
 ATTACHEMENTS (X IF ATTACHEI [X] Organization List - ICS 203 		cal Plan - ICS 206	[X] Air Operation	ons Summarv
[X] Division Assignment Lists - ICS	204 [X] Incide		[X] Safety Mes	
[X] Communications Plan - ICS 205	5 [X] Traffid	c Plan	[]	
9. Prepared By (Planning Section Chie	∍f)	10. Approved By	(Incident Command	der)

/s/Tom Lowry NFES 1326

/s/Mike Wilkins

ORGANIZATI	ON ASSIGNMENT LIST	9. Operations Section						
1. Incident Name		Chief	Bil	Bill Woodyard				
Orange Blossom F	ire	Planning	1,	Wofford/ D	wight Snow (T)			
FL-BCP-014017				-				
2. Date 4/29/2014	3. Time 1300hrs	OPBD I	J.(Collett				
4. Operational Period 4/3	30/2014 0730-18000hrs	Divs	В		M. Heard/ S. Nagle (T)			
5. Incident Commander a	and Staff	OPBD 2	L.	Luckett				
Incident Commander	Mike Wilkins	Divs	Α		B. Hart			
Deputy	Mark Morales	Divs	Z		M. Womack			
Safety Officer	Brian Beisel/ Pat Sheridan	IA Branch	Wa	allace	•			
Information Officer	CJ Norvell		IA		T. Van Ormer			
Liason Officer	Keith Jenkins							
6 a. Agency Representat	tives							
NPS-BCP	JD Lee&Effert							
NPS-BCP FMO	Jordan McKnight							
BCP READ	J. Kellam (239-253-0819)							
Fakahatchee SP								
FL Highway Patrol	Lt. Devore							
7. Planning Section								
Chief	Tom Lowry	d. Air Ope	erations	s Branch				
Resources Unit	Sue Wilder/ Dan Belanger	Air Operations Branch Directo		Terry H	larris			
Status Check-in	Henry Hickerson	Air Support Gr Supervisor	oup	Mike M	owery			
Situation Unit	Steve Smith	Air Tactical Gre Supervisor	oup	K. Wals	sh/ D. Mitchell			
IMET	Steve Ippolitti	10. Finance S	ection					
Fire Behavior Analyst	Glen Fortenberry	Chief		Diane 1	Taylor			
Demobilization Unit	Henry Hickerson	Time Unit		-	Blackman			
GIS	Scott Hamlet/ Mindy Wright	Cost		Tom St				
CTSP	Debra Croston/ Linda Mallet	Procurement			Brown/ Sherry Helmick			
8. Logistics Section		Compensation		Donna				
Chief	Bill Lisowski				<u> </u>			
Deputy Logistics	Willie Boston							
Medical Unit	Shanna Ellis							
Ordering Manager	Sandy Rhodes/ Natalie Broce							
Ground Support Unit	Randy Chapin/ Tim Southard			1				
Facilities	Terry Holsclaw							
Security Manager	Teddy Mullins							
Communications Unit	Claude Gilleland							
Base Camp Manager	Barry Jones (T)							
Supply Unit	Bill Kitchings			ı				
		Dropored by D	EQL. 0	Mildor				
Equip MGR	Mike Johnson (T)	Prepared by R	ESL: S	vviider				



INCIDENT Weather Forecast



FORECAST NO: 3 NAME OF FIRE: Orange Blossom

PREDICTION FOR: Day SHIFT UNIT: USF-BCP

SHIFT DATE: 4/30/2014 SIGNED: Steven Ippoliti Incident Meteorologist

TIME AND DATE FORECAST ISSUED: 1500 4/29/2014

<u>WEATHER DISCUSSION:</u> A Bermuda high will remain firmly entrenched over the western Atlantic. This continues to keep Southeast winds over the burn area. It will also keep warm temperatures in place, as well as funnel more moisture into the area. This will lead to showers and thunderstorms each afternoon into the weekend. Also, there will be a small possibility of fog each night, although it will likely be localized in nature. A sea Breeze from both coasts will develop and converge in the vicinity of the burn area.

WEATHER FORECAST:

WEATHER: Sunny in the morning, then partly cloudy by midday. 45% chance of Showers and a 30% chance of a thunderstorm in the afternoon. Initiation will begin around 2-3pm and continue into the early evening.

TEMPERATURES: Low around 69, High 94

HUMIDITY: Minimum 45-50%

20 FT WINDS: SE-SSE 8-12 mph, gusts to around 15-20 mph.

Dispersion: Good, around 55.

	8am	10am	12pm	2pm	3pm	4pm	6pm		
Temperature	72	84	88	91	94	94	92		
Chance of									
Rain	0%	5%	10%	25%	40%	45%	40%		
Thunderstorm	0%	0%	5%	10%	25%	30%	25%		
Winds (mph)	SE 5	SE 8	SE 10	SSE 10	SW 8	SW 8	SW 8		
Timing of the above weather elements is estimated									

OUTLOOK FOR THURSDAY: 45% chance of showers and thunderstorms. High 93. Wind SSE 8-12 mph, gusts around 15 mph in the middle of the day. A weak Sea Breeze from the Gulf will try to turn winds to the southwest in the late-afternoon. Minimum Relative Humidity: 50-55%. Dispersion: 55.

EXTENDED FORECAST: A cold front will move into North Florida and stall before it reaches South Florida. Winds will turn back to the SE by Friday morning. Also, the chances of showers and thunderstorms will continue to be 30-40% through at least Thursday.

Observations:

Honeymoon: High: 92 Low: 68 Min RH: 38% Max RH: 100% Avg Wind: SSE 7 mph Peak gust: 19

From 4/28/14 (Thank you for the obs!):

Division Z: High: 93 Min RH: 54% Avg Wind: SE 6 Peak Gust: 25 mph

Division A: High: 97 Min RH: 38% Avg Wind: SE 6

FIRE BEHAVIOR FORECAST
TYPE OF FIRE: Wildland
OPERATIONAL PERIOD: 04/30 Day Operational Period
FIME ISSUED: 1900
SIGNED: Glen Fortenberry Glen Fortenberry, FBAN
0

FUEL ASSUMPTIONS: Fire Behavior Prediction System Fuel models used are 3, 4, and 8. The major fuel types found on the fire are grass, shrub (palm/palmetto) and timber litter. Live woody fuel moistures for are near 150, and live herbaceous is 100 or less. Cabbage Palms are good receptors for embers and also excellent initiators of spot fires.

WEATHER SUMMARY

Slight increase in moisture with temps in the mid 90's with a 45% chance of a shower and 25-30% chance of a possible thunderstorm. RH-low of 45-50% and winds SE-SSE 8-12 with gust to 15-20.

General Fire Behavior Forecast: The peak burn period will begin around 1200 and will continue through sunset. Fuel moistures are low and ignition of 10 and 100 hour fuels will take place and can create mop up and control problems. Spotting up to 1/3 mile is possible during the peak burn period primarily from brush fuels. Probability of ignition near 50%.

Specific:

PREDICTIONS FOR MOST ACTIVE TIME OF PEAK BURNING PERIOD

Probability of Ignition: Approximately 50%.

Fine Fuel Moisture: 8%, Probability of Ignition is approximately 50%.

Flame Length (Fl): Grass > 10' Brush > 15' and Timber Litter < 2'

Rate of Spread (ROS): Grass (FM3) 40 to 70 chains/hour, brush (FM4) > 30 chains/hour, Timber Litter (FM8) < 5 chains/hr.

Flame Length (Fl): Grass >10' Brush >15' and Timber Litter <2'

Division A: Utilization of water will be needed for good mop-up of any residual heat that near the fireline.

Division B: Residual heat from Sunday's burn out operations can still initiate spot fires. The rest of the division will remain quiet. Utilize water for mop-up when possible. Any spot across the line can grow to 50+ acres in FM3 and FM4 fuels in an hour.

Division Z: Sleepers from Sunday's burn out operations can still show up today. Utilize water for mop-up when possible. Any spot across the line can grow to 50+ acres in FM3 and FM4 fuels in an hour.

Initial Attack: Fire size within an hour can grow to 50+ acres in an hour in FM3 and FM4 fuels.

AIR OPERATIONS: Fog and smoke should dissipate by 0900.

FIRE BEHAVIOR SAFETY:

Watch your step during mop up operations for burning stumpholes. Stepping into one of these can create the possibility of severe burns.

HEALTH AND SAFETY MESSAGE

If you SEE something...SAY something

INCIDENT: Orange Blossom Fire **DATE:** 04/30/2014 **TIME:** All Shifts

Major Hazards and Risks:

➤ COMPLACENCY

> WEATHER

> COMMUNICATIONS

Multiple shifts without significant fire activity can lead to complacency. There is still the potential for active fire behavior. Maintain situational awareness at all times.

Focus. It is late in the fire. Take your assignment seriously. Regardless of your experience, do not take conditions for granted. Practice situational awareness. Watch out for each other. Insure that in LCES is in place. Don't let complacency win. Turn in a professional job.

Weather is changing. Be aware of thunderstorm activity. Know how to respond when thunderstorms occur. Review your IRPG. Page 21.



6. INSTRUCTIONS AND ASSIGNMENTS NOT CLEAR

Communication Responsibilities

All firefighters have five communication responsibilities:

- Brief other as needed
- Debrief your actions
- Communicate hazards to others
- Acknowledge messages
- Ask if you don't know

PREPARED BY: Pat Sheridan, SOF1

DIVISION ASSIGNMENT LIST				1. Branch			2. Division/Group			р	
DIV	/ISION A	SSIGNMEN	II LISI			Br	anch	I	DIV	'S B	
3. Incident Name	:				4. Op	erational Pe	riod				
O	RANGE	BLOSSOM	FIRE			Date: 04/3	80/201	4	Time: 0730)-1800 D	AY SHIFT
				5. Opera	ations	Personne	el .				
Operations Chi	ef	B. Woodyard	ł		Divis	ion Superv	risor	M. Hear	rd/ Nagle (T)		
Planning Opera Chief	ations	L. Wofford/ I	D. Snow ((t)	Air Attack Superviso			r K. Walsh/ M. Mitchell			
Branch Directo	r	J. Collett			Safety Officer			B. Beis	el/P.Sheridar	า	
6.		Resources As	signed th	is Period							
Strike Team/Task Fc	k Force/ Resource Designator (last shift) Leader			Leader		Num Of Pers.	Trans. Y/N	Drop	Off PT./Time	Pick	Up PT./Time
TFLD			Tur	nbo (O16)		1					
TFLD (t)				nce (O20)		1					
BUGGY B-2			Sha	ppen (023)/ aw (024)/ liams (070)		3					
ENG6 662			Rya (O3	an(O21)/ Co 88)	ollier	2					
ENG6 607				nkler (E.5.2 nsel (E5.1)							
EMTB			Bar	ber (O30)		1					
SOF		Holsomback (O8)	1					
7. Control Operation										•	
Patrol and mor	p up. Burn	out as neede	d. Use M	IIST.							
Special Instruction	ns										
•											
9.		Division/Group		1	1						
Function		quency	System	Channe		Function			quency	System	Channel
Command		/170.1000		Oasis R		Tactica			/166.7500		PAN TAC1
Command	172.4250	/171.6250		Carns R	ptr	Air to G	rd 1	67.6250	/167.6250		BCY A/G
Prepared by S	Wilder RESL		Approve	ed TLowry	PSC1	<u> </u>		ate 04/2	9/2014	Time 15	00
							•	_			

DIVISION ASSIGNMENT LIST					1. Brai		a 10 a la	=	2. Division/Group DIVS A			
							anch	111	עוע	3 A		
3. Incident Name		BLOSSOM	EIDE			erational Pe						
	KANGE	DLU33UIVI	FIRE			Date: 04/3		4	Time: 0730	-1800 D	AY SHIFT	
		T		5. Oper		Personne		1				
Operations Chi	ef	B. Woodyard				ion Superv		B. Hart				
Planning Opera Chief	ations	L. Wofford/ I	D. Sno	ow (t)	Air A	ttack Supe	rvisor	K. Wals	sh/ M. Mitchel	I		
Branch Directo	r	L. Luckett			Safe	ty Officer		B. Beis	el/P.Sheridan	l		
6.	6. Resources Assigned this Period											
Strike Team/Task Fo	rike Team/Task Force/ Resource Designator (last shift) Leader					Num Of Pers.	Trans. Y/N	Drop	Off PT./Time	Pick	. Up PT./Time	
TFLD	FLD Richards (O1s			9)	1							
TFLD				Thatcher (O29	9)	1						
TFLD (t)				Steelman (O4	1)	1						
Buggy B-6				Heinz (O18)/ L Quieu (E5.3)	_e	2						
				Stevko (O27)/ Bowden (O36)		2						
EMTB Weisner (C				Weisner (O65))	1						
SOF Holsomb				Holsomback (O8)	1						
7. Control Operation Patrol and mop		eter of fire fro	m DP	21 to DP5. Us	e MIS	ST.		1		1		
Special Instruction	ns											
o. opoda mondono												
9.		Division/Group	o Con	nmunication S	Summ	arv						
Function	1	quency	Syste					Fred	quency	System	Channel	
Command		/170.1000		Oasis R	ptr	Tactica			/168.2500		BICY TAC2	
Command	172.4250	/171.6250		Carns R	ptr	Air to G	rd 1	67.6250	/167.6250		BCY A/G	
Prepared by S	ı Wilder RFSI		Appr	oved TLowry	PSC1		Г	Date 04/2	9/2014	Time 13	130	
Licparca by 3	VIIIGOI INESE	=	, ,PP	STOG ILOWIY	. 501			Jato 07/2	,,2011			

			1. Brar	nch			2. Division/Grou	p		
DIVISION	ASSIGNMENT LIS	ST		Br	anch	II	DIVS			
3. Incident Name	-		4. Op	erational Pe	riod			-		
ORANG	E BLOSSOM FIRE		Date: 04/30/2014 Time: 0730-1800 DAY SHIFT							
		5. Oper	rations Personnel							
Operations Chief	B. Woodyard		Divis	ion Superv						
Planning Operations Chief				Air Attack Supervisor K. Walsh/ M. Mitchell						
Branch Director L. Luckett				y Officer		B. Beis	el/P.Sheridan			
6.	Resources Assigne	d this Period								
Strike Team/Task Force/ Resou	urce Designator (last shift)	Leader		Num Of Pers.	Trans. Y/N	Drop	Off PT./Time	Pick Up PT./Time		
TFLD	Henry (057.51	1)	1							
TFLD (t)		Shook (O17)		1						
Kabota		Schat (O22)/ McClellan (O3	5)	2						
Buggy 3		Stebner (O37)		1						
EMTP		Fisher(O48)		1						
SOF		Holsomback (0	O8)	1						
								-		
7. Control Operations	sion from DD1 to DD	2 alana Nahla	o Gra	ida Casti	nuo to	obcorvo	and man up a	note at DP2 and		
Patrol and mop up divis		S along NODIE	s Gla	iue. Conti	nue lo	onserve	and mop up s	טוז מו שרב מוום		

Sawmill site. Use MIST.

8. Special Instructions

9. Division/Group Communication Summary

Function	Frequency	System	Channel	Function	Frequency	System	Channel
Command	172.4250/170.1000		Oasis Rptr	Tactical	168.600/168.6000		BICY TAC1
Command	172.4250/171.6250		Carns Rptr	Air to Grd	167.6250/167.6250		BCY A/G
Prepared by S	Wilder RESL	Approve	d TLowry PSC	C1	Date 04/29/2014	Time 13	330

DIVISION ASSIGNMENT LIST					1. Bra	nch			2. Division/Group				
DIV	/ISION A	722IGINIMEINI	LISI						IA B	ranch			
3. Incident Name					4. Op	erational Pe	riod						
0	RANGE	BLOSSOM F	IRE			Date: 04/3	80/201	4	Time: 0730	-1800 D	AY SHIFT		
				5. Opera	ations	Personne	el .						
Operations Chi	ef	B. Woodyard/			Divis	ion Superv	risor	T. Van	Ormer				
Planning Opera Chief	ations	L. Wofford/ D.	Snow (t)	Air Attack Superviso				or K. Walsh/ M. Mitchell				
Branch Director	r	J. Wallace			Safety Officer			B. Beis	el/P.Sheridan				
6.		Resources Assig	gned thi	s Period									
Strike Team/Task Fo	orce/ Resourc	e Designator (last sh	nift)	Leader		Num Of Pers.	Trans. Y/N	Drop	Off PT./Time	Pick	Up PT./Time		
ENG6 4562 Me	rritt Island N	NWR	Kocl	h (E6.1)		2							
ENG6 462 Osce	eola NF		King	jhorn (E14	.1)	2							
Seminole Buggy	1		Apo (E15	stolopoulo 5.1)	S	4							
										1			
										+			
7. Control Operation	ıs												
Apply MIST wh	nere appro	priate on IA.											
8. Special Instruction	ns												
9.	[Division/Group (Commu	nication S	tion Summary								
Function		quency	System	Channe		Function	1	Fred	quency	System	Channel		
Command		/170.1000		Oasis R	ptr	Tactica	al '	168.6000	/168.6000		BICY TAC1		
Command	172.4250	/171.6250		Carns R	ptr	Air to G	rd '	167.6250	/167.6250		BCY A/G		
Prepared by S	Wilder RESL		pprove	d TLowry	PSC1		[Date 04/2	9/2014	Time 13	30		

		IT RADIO	Incident Name Orange Blosso	om			Date/Time Prepared 4/29/14			Operational Period Date/Time Day Shift 4/30/2014				
	COMMUNIC	ATIONS PLAN	_											
Ch #	Function	Channel Name/Trunked Radio System Talkgroup	Assignment	RX Freq	N or W	RX Tone/NAC	TX Freq	N or W	Tx Tone/NAC	Mode A, D or M	Rema	rks		
1	RPTR	OasisRPTR		172.4250	N	1035	170.1000	N	1035	D	BICY Dispatch	TG1		
2	RPTR	CarnsRPT		172.4250	N	1035	171.6250	N	1035	D	BICY Dispatch	TG1		
3	Local	BICYLCL		166.7750	N	0659	166.7750	N	0659	D		TG1		
4	Tac	BCY TAC1		168.6000	N	0659	168.6000	N	0659	D	Div Z IA	TG1		
5	Tac	BCY TAC2		168.2500	N	0659	168.2500	N	0659	D	Div A	TG1		
6	A/G	BCY A/G		167.6250	N	0659	167.6250	N	0659	D		TG1		
7	RPTR	DPANRPT		164.6250	N	1188	163.1500	N	1188	D		TG1		
8	Тас	PAN TAC1		166.7500	N	0659	166.7500	N	0659	D	Div B	TG1		
9	Tac	PAN TAC2		166.8250	N	0659	166.8250	N	0659	D		TG1		
10	A/G	FWS A/G		167.9500	N	CSQ	167.9500	N		А				
11	Tac	EVERTAC1		166.7250	N	0659	166.7250	N	0659	D		TG1		
12	A/G	EVER A/G		169.1500	N	0659	169.1500	N	0659	D		TG1		
13	Tac	WHITEV21		154.2800	N	CSQ	154.2800	N		А				
14	Тас	BLUEV23		154.2950	N	CSQ	154.2950	N		Α				
15	RPTR	LE RPT		170.3875	N	0659	164.5500	N	0659	D	Inop			
16	FF	FLT FOLLO		169.7250	N	1514					RX Only			
Prepared by (Communications Unit)				Incident Location	on Big Cyp	ress Natio	nal Wildlife	Preserve	<u>.</u>					
Sc	Scott Harness/Claude Gilleland COML					County		State FI	Latitude	N	Longitude			

The convention calls for frequency lists to show four digits after the decimal place, followed by either an "N" or a "W", depending on whether the frequency is narrow or wide band. Mode refers to either "A" or "D" indicating analog or digital (e.g. Project 25) or "M" indicating mixed mode. All channels are shown as if programmed in a control station, mobile or portable radio. Repeater and base stations must be programmed with the Rx and Tx reversed.

ICS 205

MEDICAL PLAN			t Name	2. Date Pre	pared	3. Tim Prepa		4. Oper	ationa	al Pe	riod
206 ICS	Oı	rang	e Blossom	04/29/2	014		1400	04/30	/2014	ļ	
			5. Incident M	edical Aid Sta	ition						
				L	ocation					irame es	edics No
Medical Unit Leader - Shan	na Ellis		ICP Medical Uni	it (Room 219)	318-229	9-6515				<u> </u>	X
Matt Weisner EMTB			DIVS A Roving								X
Jared BarberEMTB DIVS B Roving											X
Luke Fisher EMTP DIVS Z Roving 423-790-9822									X		
				nsportation lance Service	<u> </u>						
Name				ddress			Phor	ne	Р	aram	edics
)	es_	No
Ochopee Fire/Rescue Collier County EMS				239-695-4			X				
	Dilier County EMS Naples, FL 209-379-199 B. Air Ambulances										
Collier County Medflight									X		
Miami-Dade Fire/Rescue (Hois Capable)	t	Mia	mi, FL			Ever	glades Dispatc	h		X	
			7. H	lospitals						D	urn
Name			Address	Т	ravel Tir	ne		Hel	ipad		enter
				Air		Grnd	Phone	Υ	N	Υ	N
Physician's Regional (Pine Ridge)	:	26 12.	lge Road, Naples 341 67 X 81 44.05	19 30 m	in 1	20 min	239-348-440 (main)	0 X			Х
Physician's Regional (Collier Blvd)			Blvd. Naples 34114 97.0800 X 81 44 08.760	00 30 m	in 1	20 min	239-354-600 (main)	0 x			х
Naples Community Hospital (NCH Downtown)	350 7 th	North,	Naples 34102 2 X 81 48.01	30 m	in 1	20 min	239-513-7709 (main) 239-436-5151 (ER)	Y			x
Jackson Memorial	1611 N\	N 12 th	Avenue, Miami 33136	6 30 m	in 1	20 min	305-585-1111 (main) 305-585-6910 (ER)	Y		х	
EPN Urgent Care	6400 Da	avis B	lvd, Naples 34104	N/A	. 6	0 min	239-775-230	0	Х		Х
			8. Medical Eme				1		II.	1	1
In the event of a medical emergency the On-Scene Point of Contact (POC) will provide the following information to Communications: 1. Declare the nature of the emergency. a. Medical injury/ illness? If injury/ illness is it life threatening? (Medical Transport vs. Medical Emergency) 2. If Life Threatening, request that the designated frequency be cleared for emergency traffic 3. Identify the On-Scene POC by Last name (i.e. Smith) 4. Identify nature of incident, number injured, patient assessment(s) and location (geographic and GPS coordinates) 5. Identify On-Scene medical personnel by name (i.e. Jones) 6. Request any additional resources and/ or equipment needed 7. Document all information received and transmitted on the radio or phone 8. Identify any changes in the On-Scene POC or medical personnel as they occur											
			Medical Eme	ergency Proced	lures						

Specific Instructions:

Once any injury/ illness has occurred:

- On-scene POC will notify any assigned DIVS Medical Personnel and DIVS Safety Officer.
- Communications will notify MEDL and Incident Safety Officer to assist with coordination of further medical care and mode of transportation.
- Ambulance and/or air resources will be coordinated through Communications, MEDL, and SOF1.

In ICP- Contact Medical Unit with patient complaint/condition and location.

Notify Medical Unit of any injury/ illnesses being transported to Medical Unit prior to transport.

Helicopter Landing Zones:

Oasis	25 51.45 X 81 02.06	Calusa Ranch Airstrip	26 03.17 X 81 04.03
Ochopee	25 53.99 X 81 19.25	Sanctuary Air strip	26 03.14 X 80 56.13
Carnestown	25 54.61 X 81 21.81	Environmental Ed Center	25 44.47 X 80 56.52
Pad 1/End		Deep Lake Station	26 02.56 X 81 20.59
of 11 Mile Rd	25 58.94 X 80 55.46	Poppenhagers Airstrip	25 59.109 X 81 02.42
NDO O I O	00 00 07 1/ 04 00 00		

NPS Cal Stones Camp 26 02.27 X 81 03.83

. Prepared by (Medical Unit Leader)	10. Reviewed by (Safety Officer)
Shanna F. Ellis MEDL	Brian Beisel SOF1

AIR OPERATIONS SUMMARY

OPERATIONAL PERIOD DATE: 04-30-2014

07:30- 20:00

AIR OPERATIONS @ ICP 936-366-4239

239-695-1228

Phone #

305-522-2532

423-608-

239-431-

1046 208-313-

7959

2519 870-365-6520 Aircraft

13G

6BL

135BH

1. INCIDENT NAME: Orange Blossom 2. PREPARED BY: Terry Harris 3. Sunrise: 06:51 PREPARED DATE/TIME: 04/29/2014 19:00 Sunset: 19:58 5. TFR: #4-8707 4. REMARKS (Safety Notes, Hazards, Air Operations Special Equipment,, etc.): Medevec Aircraft: See Medical Plan. Circular Do not over fly structures with external load missions. Altitude: 3,000 MSL All aircraft should use strobes and running lights in smoky conditions. 7 nm from 26° 13' 03"N x Hazards: Snags, non-incident aircraft, and winds. 81° 03' 14" W Watch for military aircraft operating in the area. NOTE:

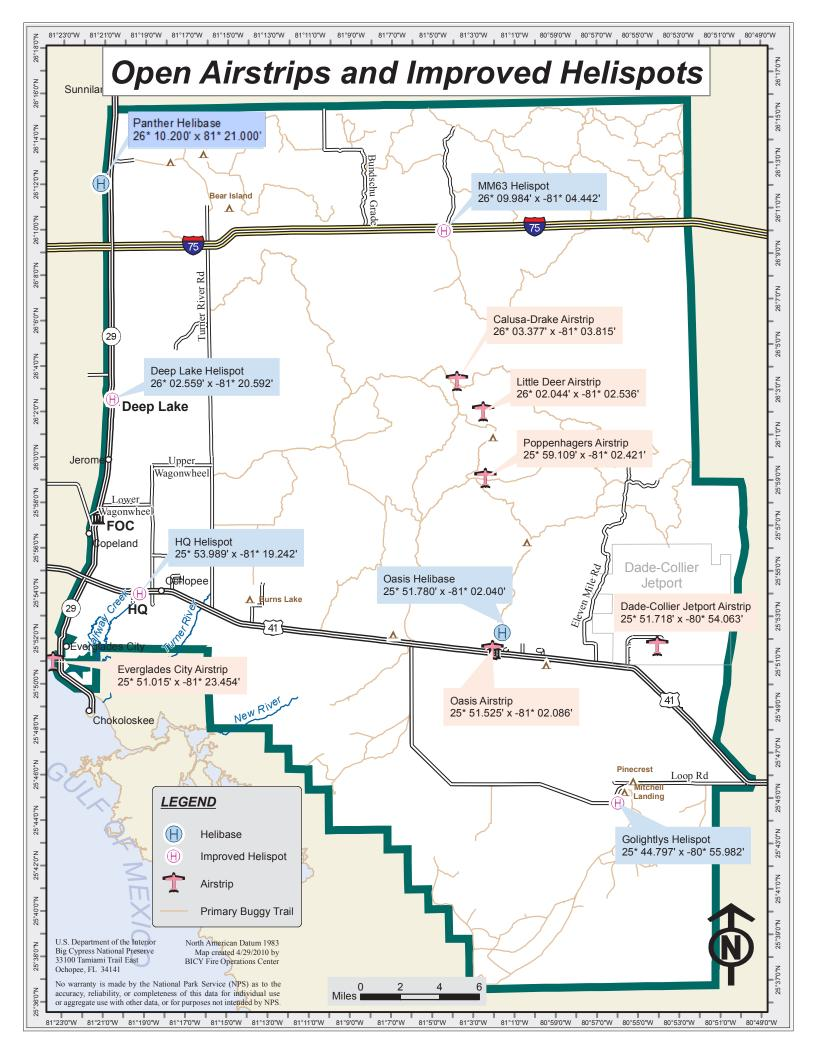
6. PERSONNEL	Phone	7. FREQUENCIES	AM	FM		8. FIXED-			
						WING			
AOBD: Terry Harris	936-366-4239	Air/Air Primary	123.400				Big Cypress	Fire Dispatch	1
ASGS: Mike Mowery	870-615-0287	Air/Air Secondary	123.050				Transponder	Code 1255.	
ASGS-T: Mike O'Leary	239-336-9789	Air/Ground Primary Air/Ground Secondary		167.625 167.950					
							Personnel	Name	
ATGS: Don Mitchell ATGS: Kevin Walsh	863-801-0500 239-248-0700	FL Dept. of Forestry	122.925				HEB2-T	Genao	
							HECM	Graham	
Immobales Aiment					-		HMGB	Corrigan	
Immokalee Airport HEB2: John Mason	478-951-7319	BICY Net Repeater		172.425 (rx)			HMGB-T	Fondriest	
				170.100 (tx) Tone 103.5			HECM	Bronson	
				1000 1000			HMGB	Olsen	
Panther Helibase HEB2: Tom "TK" Kennedy	912-308-6036	Air/Guard		168.6250 RX/TX			HMGB	Barrett	

9. HELICOPTERS (Use Additional Sheets As Necessary)

FAA N# or Designator	TY	MAKE/MODEL	BASE	START	REMARKS	FAA N# or Designator	TY	MAKE/MODEL	BASE	START	REMARKS
135BH	1	UH60-Firehawk	Immokalee	0800	Water						
6BL	2	S58T	Immokalee	0800	Water						
13G	3	Bell 206 L3	Panther	0800	HLCO						
614	3	Bell 206 B3	Seminole	0800	ATGS platform						

10. TASK/MISSION/ASSIGNMENT (Use ICS-220a if additional space needed; Type/Function includes: Air Tactical, Retardant, Recon, Personnel Transport, Water Dropping, etc.)

TYPE/FUNCTION	NAME OF PERSONNEL OR CARGO (if applicable) OR INSTRUCTIONS FOR TACTICAL AIRCRAFT	MISSION START	FLY FROM	FLY TO
Reconnaissance		08:00		
Water Drops		08:00		







ORANGE BLOSSOM INCIDENT TRAFFIC PLAN 1 OF 1 ICP

FL-BCP-014017

ICP ROOM NUMBERS BY FUNCTION AREAS

ROOM/PHONE NUMBER

114 (239)-695-1091

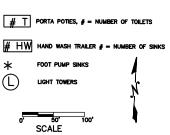
224 202 (239)-695-1168 219

214 (239)-695-1152 124

FUNCTION AREA

PUNCTION AREA
SAFETY/OPERATIONS/C&G
PLANS/CHECK/DEMOB/RESOURCE/SITUATION
LOGISTICS/ORDERING/FACILITIES
MEDICAL/SECURITY/COMP CLAIMS
INCIDENT COMMANDER

FINANCE/TIME/PROCUREMENT





Stay Connected with Social Media!!!
Share your photos and hard work with us!
We may post them to these social media sites.
Share these sites with friends and family!

- 1. Facebook: http://www.facebook.com/pages/Big-Cypress-National-Preserve/103419633064689
- 2. Twitter: http://twitter.com/bigcypressNPS
- 3. Flickr: http://www.flickr.com/bigcypressnps/
- 4. YouTube: http://www.youtube.com/bigcypressNPRES
- 5. Google+: google.com/+BigCypressNationalPreserveOchopee
- 6. Website: www.nps.gov/bicy/planyourvisit/orange-blossom-wildfire

Or

www.inciweb.nwcg.gov



Orange Blossom Fire			
Phone List			4/30/2
Incident Command		Operations	
Mike Wilkins	828-421-5026	Chief Woodyard	706-859-1497
Mark Morales	479-264-7991	Planning Snow	352-516-4969
Safety		Branch I Collett	540-292-1038
Brian Beisel	270-348-1066	Divs B Heard	334-488-5966
Pat Sheridan	540-968-6193	Branch II Luckett	770-718-7064
Information		Divs A Hart	850-264-9567
CJ Norvell	918-314-6635	Divs Z Womack	434-547-2670
Chris Derman-NPS	571-334-2440	IA Branch Wallace	208-830-1853
Liaison Officer			
Keith Jenkins		Air Operations	
Agency Representative		AOBD	936-366-4239
Big Cypress NP		ASGS	870-615-0287
			863-983-6765/
BC READ		ATGS	239-248-0700
Fakahatchee SP			
Florida Panther NWR		Finance	
FL Highway Patrol		Chief (RM 124)	404-354-6005
NPS FMO J McKnight	406-544-7568	Time (RM 124)	404-354-6005
Planning		Cost (RM 124)	404-354-6005
Chief Lowry (RM 116)	918-429-4258	Procurement (RM 124)	404-354-6005
Resources (RM 224)	985-264-2288	Compensation (RM 219)	803-295-3033
Status Check-in Hickerson (RM			
124)			
Situation Smith (FOC)	405-206-1854		
IMET Ippoliti (RM 116)	954-826-9405		
Fire Behavior Fortenberry (RM			
116)	501-762-3751		
Demob (RM 124)			
GIS Hamlet (FOC)	918-448-3111		
CTSP (RM 224)	570-352-2664	7	
LTAN/WFDSS (FOC)	850-591-7122		
Logistics			
Chief Liskowsky	270-816-7417		
Medical (RM 219)	318-229-6515		
	239-695-1148/		
Ordering (Rm 202)	239-695-1168		
Ground Support	601-405-5711		
Facilities	435-201-4443		
C	- 40 000 04	7	

540-239-2175

678-316-4615

828-231-3575 239-695-1148

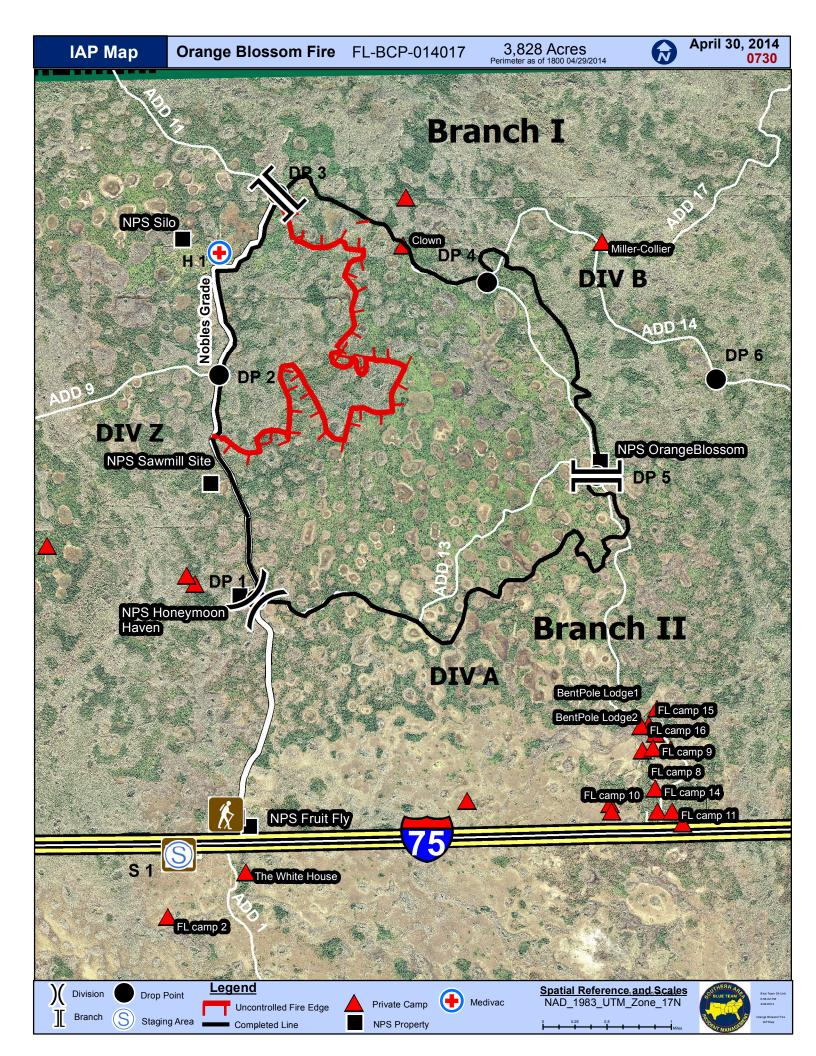
Security

Supply

Communications (pavillion)

Base Camp Manager (RM 202)

4/30/2014



UNIT LOG		1. Incident Name 2. Date F		Prepared	3. Time Prepared		
4. Unit Name/Designators		5. Unit Leader (Name and Position)		6. Operational Period			
7.		Personnel Roster Assigned					
Nar	ne	ICS Position		me Base			
8.		Activity Log					
Time		Major Eve	ents				
9. Prepared by (Name and	d Position)						