Honey Prairie Complex GA-OKR-000001 Incident Action Plan

Operational Period
Monday
November 14, 2011
0700-1900

Incident Commander Shawn Pearson

Accounting Codes
FWS - 9141-F25M-2J NPS - 5023 F25M E11
BLM - F25M USFS - PRF25M_1502
Initial Attack - F4PM







Letter from Honey Prairie Incident Commander:

To: All Honey Prairie Incident Personnel

As a Type 3 Incident Commander, I am committed to a policy of "zero tolerance" of inappropriate behavior during incident operations. Any form of harassment, discriminatory practices, or disrespectful behavior will not be tolerated.

Guidelines on in-appropriate behavior both "on Duty" and "off Duty" while assigned are addressed within each agencies policies. Our Team expects all incident personnel to follow established government policies for behavior along with all Illegal drug and alcohol directives.

Our Incident Management Team endorses and supports an attitude of mutual respect for all personnel and the public we serve.

We expect a strong work ethic and an attitude of Safety at all times!

Sincerely,

/s/ Shawn Pearson

Incident Commander
Type 3 Incident Management Team

	1. INCIDENT N	AME	2. DATE PREPARED	3. TIME PREPARED							
INCIDENT OBJECTIVES	Honey l	Prairie	11/13/11	1700							
	Comp	olex									
4. OPERATIONAL PERIOD (DATE/TIME)											
	Novem	ber 14, 20	011								
	070	00 - 1900									
5. GENERAL CONTROL OBJECTIVES FO	OR THE INCIDEN	IT (INCLUDE	ALTERNATIVES)								
1. Provide for safety of incident per	sonnel and pul	olic in all in	cident operations.								
2. Maintain a positive working relat partners. Inform, involve and con	=""	=	· · · · · · · · · · · · · · · · · · ·								
3. Contain all fires that are within the Okefenokee National Wildlife Refuge, inside the Refuge and/or inside the swamp edge break if possible.											
4. In cooperation with local land owners and communities, use full suppression strategies and tactics to minimize damage to private timberlands and structural improvements and to prevent fires outside the Refuge from entering the Refuge.											
5. Assist in management and suppr approved by Agency Administrat			•	outs) in the vicinity as							
6. Protect all cultural and archeolog	ical sites and s	tructures v	vithin the refuge.								
7. Manage the fires cost-effectively	consistent wit	h the value	s at risk.								
8. Coordinate suppression actions v	vith assigned R	efuge Reso	urce Advisors								
6. WEATHER FORECAST FOR OPERATION	IONAL PERIOD										
See attached forecast for are	a specific we	eather info	ormation.								
7. GENERAL SAFETY MESSAGE											
Drive defensively and use spotte		_									
Ensure LCES is in place and know											
Drink plenty of water and take	-										
Ensure proper use of PPE during	g all operations) .									
8. Attachments (☑ if attached)	-		_								
	Incident Map		☑ Safety Message								
Assignment List (100 204)] Traffic Plan		☐ Demobilization F	rocedures							
☑ Communications Plan (ICS 205)			☑ Unit Log								
` '	☑ Phone List	 									
9. PREPARED BY (Planning Section Chief) David Litley			/ED BY (INCIDENT COMMAN Pearson	IDER)							
David Olicy	David Utley Shawn Pearson										

ICS 202 Page of ICS 202 Forms

ORGAN	NIZATION ASSIGNMENT LIST	9.	0	perations	Section
1. Incident Name		Chief			
	irie Complex				
GA-OKR-000 2. Date 11/13/201		a Bran	<u> </u> ch/Divisio	ne/Group	
				iis/Group	•
4. Operational Per		West Br	ancn		
5. Incident Comm	ander and Staff				
Incident Commande					
Safety Officer	Derrick Heckman 11/24	Division	Y/Z/10a	Brent Mo	Carty 11/21
Information Officer	Art Webster				
6a. Agency Admin	istrators				
FWS	Curt McCasland				
FWS	Mindy Gautreaux				
	,				
6b. Agency Repres	sentatives		·		
050		b. Brar	ch/Divisio	ns/Group	S
GFC FLFFS	Frank Sorrells				T
FWS AREP	James Karels Mike Housh				
FWS-Refuge PAO	Art Webster				
GEMA AREP	Alan Robinson / Diane Adams				
USFS AREP	Ivan Greene				
Charlton Co EMA	Bruce Young				
7. Planning Section		a AID (DEDATIO	NC DD AN	CH. Harace Brainia
Chief	David Utley 11/22				CH - Honey Prairie
Resource Advisors	Ron Phernetton, Reggie Forcine	Pogo H	elibase Mg	ſ	Robert Dodgen 11/16
Resources Unit	+				
Situation Unit					
FBAN		d AIR (DPFR ATIO	NS BRAN	I CH - Pogo
Demob Unit		<u> </u>	<u> </u>	110 210 111	
Documentation					
CTSP					
SCKN					
8. Logistics Section	on	10. Fina	nce Section	on	
Chief	Steven Blackwell 11/25	Chief		Aı	my Treadwell 11/25
Supply Unit	Amy Weaver 11/18	Time Ur	nit		
Ground Support	•	Cost			
COMT	Anthony Erringer 11/23	PTRC		Pe	enny Brown 11/25
EQPM	, , , , , , , , , , , , , , , , , , ,	EQTR			
RCDM		IBA			
BCMG					
SECM	Ryan Petersen 11/16	Purchas	ing Agent	Ja	ammie Lindsay 11/23
COMT					
EMTB					
ORDM					
		Prepared David Ut	l by: ley (PSC)		

	Ololi Acciol	MENT LIST	1. Branch West 2. Division Y/Z/10a										
3. Incident Name			4. Operational Period										
Honey Prairie Com	plex		Date: 11/14/2011 Time: 0700-1900										
5.		Operatio	ions Personnel										
Operations			Division Supervisor Brent McCarty 11/21 229-938-87										
	rrick Heckman 5) 283-3539												
6.		Resourc	es Assigned this Peri	od									
Strike Team/Task Ford Designate		Leader / Name / Designator	Last Shift Date	Num. Per.	Drop Off PT./Time	Crew Names							
			11/00	ļ.,	100.000								
TFLD (t)		James Mashburn (O-1442)	11/26	1	ICP 0800								
TPL3 Pierce 62 (E-1479	9)	Christopher Carter (E-1479.2)	11/26	1	ICP 0800								
TPL2 Appling 60 (E-148	30)	Andy Smith (E-1480.2)	11/26	1	ICP 0800								
TPL3 Charlton 61 (E-14	181)	Barry Rowell (E-1481.2)	11/26	1 ICP 080									
TFLD		Mark Sparrow (O-1426)	11/14	1	ICP 0800	706-968-1895							
TFLD		Tony Harkins (O-1449)	11/28	1	ICP0800								
GA ENG6 Union 86 (E-	1464)	Leland Bass (O-1450)	11/27	2	ICP 0800	Don Gibbs (O-1451)							
GA ENG6 Monroe 86 (E	,	Willie Vance (O-1427)	11/14	2	ICP 0800	Jefferson Sizemore (O-1428)							
GA ENG6 (E-2) GAOKF	R # 41	Tony Keene (O-1443)	11/26	2	ICP 0800	William Short (O-1437)							
HEQB		Cory Bryant		1	ICP 0800	912-276-0078							
TPL GAOKR 56 (E-22)		Unstaffed		+ '		7.2 210 0010							
FWS Motorgrader (E-13	356)	Unstaffed											
GA ENG6 (E-3) GAOKF		Unstaffed											
TPL4 GAOKR 53 (E-23		Unstaffed											
TPL GA OKR 54 (E-21)	<u> </u>	Unstaffed											

7. Control Operations

- Respond to Initial Attack as requested
- Mop up minimum 50 ft in along SEB and 200-feet in on upland areas, also monitor fire's edge for any control issues.
- Initial attack IC will communicate sizeup information to the Honey Prairie communication.
- Improve swamp break boundaries for fire breaks, work with resource advisor.

8. Special Instructions

- Staging will be at Tatum Pond
- Avoid Confrontations with hunters.
- Ensure LCES are in place before operations begin. Stay hydrated.
- Drive defensively and with lights on at all times and use extra caution on wet or dry roads.
- Boggy terrain: Be careful and aware when working around this type of area.
- Avoid areas with potential tree fall

9.	·	1	Division/Group Com	munication Summa	ary		
Function	Frequency	System	Channel	Function	Frequency	System	Channel
Command W Okee Repeater	RX 167.125/156.7 TX 163.150/156.7	KING NIFC	1	Logistics		KING NIFC	
Tactical Div/Group	RX 168.775 TX 168.775	KING NIFC	9	Air to Ground	RX 166.9375 TX 166.9375	KING NIFC	6
Prepared by (PSC David Utley)	Approved by Shawn Pea	• , ,		Date November 13,	, 2011	Time 1700

ICS 204 NFES 1328

SAFETY MESSAGEFirefighter Safety is our #1 Priority

INCIDENT: Honey Prairie Fire

DATE:11/14/11 TIME: 0700-1900

STAY FOCUSED....STAY ALERT!

LCES must be in place at **ALL** times. Watch out for re-burn, snags, and spot fires, compromised **ESCAPE ROUTES** and the need to identify new **SAFETY ZONES**. Everyone around the swamp should be equipped with proper PPE, check with supply if more is needed.

Maintain the 3 second plus following distance, keep your lights on when driving and remember that <u>white vehicles</u> <u>are camouflaged by smoke!</u> **Safety is our #1 Priority!**

Any personnel that are not able to attend the morning operational briefing should be briefed immediately after to insure all communications are clear. <u>Task Force Leaders should receive extra IAP's</u> to use during the tailgate briefings. If you are not clear on something, **ASK**!

Identify EMTs, First Responders, Lookouts, Communications, Safety Zones and Escape Routes **DAILY**. **SHARE THE INFORMATION**.

WATCH OUT FOR THE DAY......



TELL JOHNSON THAT THE SAFETY OFFICER WOULD LIKE TO SPEAK WITH HIM...THE SOONER THE BETTER

CLUE! SLOW DOWN



Derrick Heckman, SOF2 (T)

ALL ESCAPE ROUTES MARKED IN "PINK" FLAGGING

13.10	IDENI	- ^	OT!	0 11	S. A.					010	1. Incident Name	2. C	Date	4 /4 4	(004	,		3. Time
INC	IDEN	I A	CH	ON	PLAI	N SA					Honey Prairie Fire		1	1/14	/201	1		Day Shift Other Risk Analysis
		_				Lo	okouts	Com	munic	ations	Escape routes Safety zones LCES Mitigations	Ø)	ГБ	Ισ	Tc	I c	I c	
Divisions	Indirect Fireline		Power lines / Snags	Road Conditions	Frontal Assault	Snags	Extreme Conditions	Railroad	Logging Operations	Wildlife, Insects	- Company of the comp	Smoke	Traffic/Drivinę	Communications	Hunting seasor	Fatigue/Hydration	School Buses / Childre	Other Risk Mitigations
	1,					1, 2,					1.Establish & maintain LCES. Report LCES checks twice daily to DIVS on line & staging.	24	12 17	1, 3,	29	16 18		16. Take adequate rest breaks and encourage to drink water NOW through briefings.
	2,				1,	3,					2. Look UP,DOWN and AROUND	_	19	10 14		21		17. Defensive driving will be addressed in all briefings.
	3, 4,				2, 3,	4, 5,			2, 3,		Post experienced Lookouts. Make sure LCES is in place and make known.		20 22,	19				18. All personnel must meet the 2:1 work/rest ratio. Line supervisors and Safety will monitor closely.
All Divisions	5, 7, 8, 10,	1		12, 20, 26	4, 5, 7, 8, 14	7, 8, 10, 14, 17	7, 10	1	5, 6, 20, 21, 24,	2, 23, 28	4. Use Aerial Resources as Lookout if available.	=	26, 27	24 25				19. Notify Operation and Safety of Railroad track issues to ensure safety of firefighters.
,								•			5. Flag escape routes on right side of escape route facing outward. Create new escape routes as you progress and identify Safety Zones on the ground and maps.							20. Ensure Traffic Planning is safe and enforced. Heed Defensive Driving techniques noted in Safety Messages.
											6. Identify, mark & mitigate.							21. Relocate staging area when driving conditions warrant.
											7. FBAN/Meteorologist to monitor weather updates and advisories.							22. Use spotter when backing vehicle(s).
											Ensure Fireline is Anchored to black or manmade/natural barrier.							23. For insects, use protective spray with deet on skin (Not on Nomex), permethrin can be used on nomex clothing
											Keep Firefighters informed of any changes in predicted weather, consider at least a two day weather pattern when planning Strategic Firing operations.							24. Establish smoke/fog signs on roadways. Coordinate with Department of Transportation.
											11. Refer to IRPG, pg. 12 on Power Line Hazards.							25.Follow establish communication plan, flight follow through dispatch
											12. Observe all traffic signals and speed limits. Drive with lights on.							26. Watch-out for school buses and for children along the edge of roadway and crossing the road.
											14. Ensure GOOD tailgate briefings with resources unable to attend Operational Briefing (Include Ops, Logs, Fin & Plans info.).							
											15. Scout ahead of tractor operations to avoid							27. Treat all intersections as 4-way stops
											making contact with power poles and guide wires when tying into roads. Power companies are working in some DIVS, avoid all down lines as they may become charged.							28. Bears, Gators, and some snakes are dangerous. Do not approach or feed wildlife at any time.29. Wear Hunter safety vest at all times when in the fire area. Be respectfull and aware of hunters in your area.
Prep	ared b	oy (Nan	ne a	nd P	ositio	on)		ICS	215	A Derrick Heckman SOF2(t)				<u> </u>		<u> </u>	

WEATHER FORECAST

11-14-11

MAX TEMPERATURE. MIN HUMIDITY WIND (20 FT)	EAF THEARC46LIC LAT	RLY IN TO E MORNIN DUND 81. PERCENT GHT WINI	THE MORNING. T. DS BECONING AND	IING IING SOU	THEN PAT JTH 5 TO	CCHY FOG LATE IN
MIXING HEIGHT			_		ING TO 2	2000-3500 FT AGL
	==:		CERNOON.			
MIXING WINDS) 9 MPH.	•		
DISPERSION INDEX	36.	•				
mann (DOM)	C 7.14	0 7 7 7	10 77	NICONI	0 DM	4 DM
TIME (EST)						
SKY (%)			29	22	18	18
WEATHER COV						
WEATHER TYPE				NONE		NONE
TEMP				78	81	79
RH	100	100	63	48	45	48
20 FT WIND	S 0	S 1	S 5	S 7	S 8	s 7
20 FT WIND GUST.				10	10	10
MIX HGT (FT)	800	1300	2200	3100	3100	2400
TRANSPORT WIND	S 8	S 9	S 9	S 9	S 9	S 8

LAL.....1 1 1 1 1 1

Page 1 Of 2

FIRE BEHAVIOR FORCAST

Fire name: Honey Prairie	Forecast # 1 Long Term	Prediction for: Oct, Nov, Dec 2011
Forecast Issued: October 2011	Signed: Troy Floyd FBAN	Shift Date; ALL

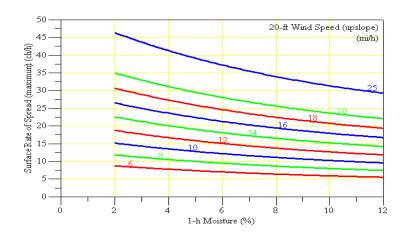
<u>Weather Summary:</u> This fire behavior forecast is designed to be used with the daily fire weather forecast produced by the National Weather Service or field observations you take near the fire line.

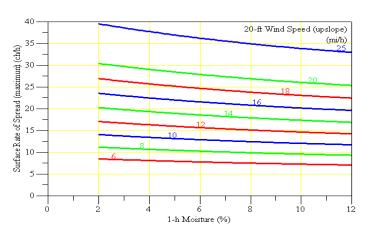
<u>General Fire Behavior:</u> The Seasonal fire situation within and around the Okefenokee swamp has been driven by historic drought. Muck fuels within much of the swamp interior will continue to burn until substantial rainfall has occurred. Prolonged dry periods, periods with low RHs and High Winds will be the most probable situations for increased fire behavior. Major concerns are flare-ups that are near the containment lines threatening to spot or slop over onto the uplands. Pine Fuels and Southern Rough along the uplands are conducive to rapid rates of spread, torching, crowning and spotting.

Instructions for use- Start with second page to obtain your 1 hour Fuel moisture. Then use Charts below for outputs.

Fuel Model (7) Southern Rough (Table Below)

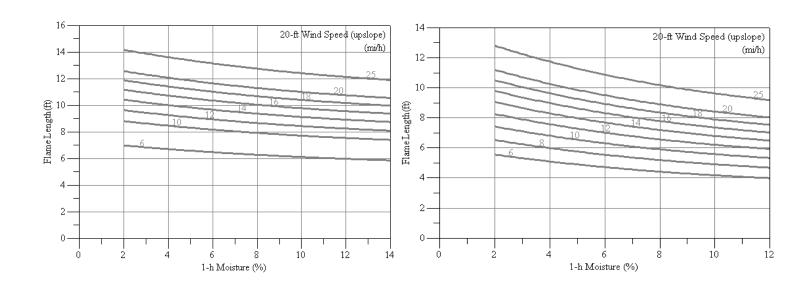
Shrub Fuels (sh8) Palmetto and Galberry (Table Below)





Flame Lengths FM (7) Table Below

Flame Lengths (sh8) Table Below



To calculate Rates of Spread and Flame Lengths

Use the graphs above starting on the bottom with your 1 hr Fuel moisture, Trace upwards to the wind line then turn left to get your Rates of spread and Flame Lengths.***Use next page to calculate your 1 hour fuel Moisture.

ReferenceFuel Moisture Day Time 0800 - 1959

1	ட																				
	ᆫ	_		_	_	_	_	_	Rel	ative	Hui	midi	ty (%	6)		_	_	_	_	_	_
Dry Bulb Temp. (F)	0 -	5 - 9	10 - 14	15 - 19	20 - 24	25 - 29	30 34	35 - 39	40 - 44	45 - 49	50 - 54	55 - 59	60 - 64	65 - 69	70 - 74	2012	80 - 84	85 - 89	90 - 94	95 - 99	100
10 - 29	7	2	2	3	4	5	5	6	7	8	8	8	9	9	10	11	12	12	13	13	14
30 - 49	1	2	2	3	4	5	5	6	7	7	7	8	9	9	10	10	11	12	13	13	13
50 - 69	1	2	2	3	4	5	5	6	6	7	7	8	8	9	9	10	11	12	12	12	13
70 - 89	1	1	2	2	3	4	5	5	6	7	7	8	8	8	9	10	10	11	12	12	13
90 - 109	1	1	2	2	3	4	5	5	6	7	7	8	8	8	9	10	10	11	12	12	13
109 +	1	1	2	2	3	4	4	5	6	7	7	8	8	8	9	10	10	11	12	12	12

Dead Fuel Moisture Content Corrections

Nov. Dec. Jan.

2E		EXPOSE	D				
4 L	•		Exposed - L	ess than 50%	shading of s	surface fuels	
		0800 to	1000 to	1200 to	1400 to	1600 to	1800 to
ASPCT S	lope	L	L	L.	L	L	L
S 0-	- 30%	5	4	3	2	4	5
3					N. Carlotte		
20		SHADE	D	20			
4		Shade	d - Greater t	han or equal	to 50% shadi	ng of surface	e fuels
S	All	5	5	5	5	5	5

Instructions to calculate 1 hour FDFM

Step (1) Use top table to get reference fuel moisture: Use predicted or taken weather OBS of temperature (Dry Bulb) and Relative Humidity. Follow the chart from left (Dry Bulb) and (RH) top of chart. In the numbers field where both meet you will get your Reference Fuel Moisture.

- (2) Use the above table (2E) for exposed fuels or (2S) for shaded fuels or cloudy days. At the top of the table select time of day then to the left of the Table select 0-30% slope and locate your Fuel Moisture content correction number.
- (3) Add your reference Fuel Moisture to the Dead Fuel moisture content correction. This will give you your 1hr FDFM.

AIR OPERATIONS SUMMARY

Prepared By: Robert Dodgen

Prepared Date: 11.13.2011

Prepared Time: 1500

1. INCIDENT NAME:	2. OPS PERIOD DATE:	START TIME:	END TIME:	SUN	RISE:	SUNSET:
Honey Prairie	November 14, 2011	0800	1730	065	i3	1731
3. REMARKS (Safety Notes, Hazards, Air	Operations Special Equipment, etc A	ALL FLIGHT REQU	ESTS GO DIRECTL	Υ	5. TFR #:	Canceled 7/27/11
TO HELIBASE					SEE and A	AVOID!!!
NOTE: Latitude/Longitude format is "Deg	rees-Minutes-Decimal Minutes" (exa	mple: N30 41.42 W	/082 33.97)			-

PERSONNEL	NAME		PHONE #	FREQUENCIES	AM	FM	
HEB2	Robert Dodgen	Desk	912-496-7063	AIR/ AIR	122.375		AIRTANKERS / LEAD PLANES - None Available
Pogo HB			912-496-7066				
		Cell	970-799-1176				
							OTHER:
							<u>Waycross Airport : 912-287-4479</u>
							Waycross Airport Fax: 912-287-4458
							ICP Helispot is Pogo
				Georgia AIR/GRND		159.285 W	Okefenokee Dispatch: 912-496-7366 X230
				(Smokey - Dozers)			Waycross Airport: N 31 16.16 10 W82 33.38
				AIR/GROUND		166.9375	Waycross Airport. N 31 16.16 10 W62 33.36
				PRIMARY			DEDCANZA HELICOOT N 24 07 22 W002 45 22 * don't
							BERGANZA HELISPOT N 31 07.22 W082 15.22 * don't
							use unless cleared with AOBD.
							POGO HELISPOT: N30 44.03 W082 07.41
				AIR GUARD		168.625 T110.9	Phone# 912-496-7063 Phone#(2) 912-496-7066

FAA N#	TY	MAKE/ MODEL	BASE	AVAIL	MANAGER	FAA N#	TY	MAKE/ MODEL	BASE	AVAIL	MANAGE	R
351CH	3	AS350-B3	Pogo HB	0830	Jackie Heesacker 505-228-6596							
10. TASK					 on includes: Air Tactical, Retarda ERSONNEL OR CARGO (If applica			onnel Transport, SION START		Operation		c.
		•			nstructions for tactical aircraft							
Recon/Bu	cket C	Ops	351CH				As	Requested	P	ogo		
Medevac			351CH				As	Requested	P	ogo		

INCIDENT RADIO COMMUNICATIONS PLAN ICS-205				Incident Name Honey Prairie			GROUP 22	Date/Time Prepared 11/13/2011-16:00		Operational Period Date/Time 11/14/2011 0700-1900	
Ch #	Function	Channel Name	Assignment	RX Freq	NW	RX Tone/NAC	TX Freq	N W	TX Tone/NAC	Mode A,D or M	Remarks
1	Command	West Okee Repeater	Sec West Branch CMD	167.1250	N	156.7	163.1500	N	156.7	Α	Stephen Foster State Park
2	Command	South Okee Repeater	Sec East/West Branch CMD	164.7750	N	123.0	163.1500	N	123.0	Α	Eddy Florida
3	Command	East Okee Repeater	PRIMARY East Branch CMD	164.6250	N	103.5	163.1500	N	103.5	Α	Refuge Headquarters
5	Command	North Okee Repeater	PRIMARYNorth Branch CMD	164.5750	N	206.5	163.1500	N	206.5	А	Waycross
6	Air-Ground	Air to Ground	PRIMARY	166.9375	N	csq	166.9375	N	CSQ	Α	
7	Tactical	МОВ-МОВ	GFC Contingency	159.3900	w	CSQ	159.3900	w	156.7	Α	
8	Tactical	V-Fire 21W WHITE	West group Secondary	154.2800	W	CSQ	154.2800	w	156.7	Α	
9	Tactical	USFS 9	East/West Groups	168.7750	N	CSQ	168.7750	N	CSQ	Α	
10	Tactical	S.E. Compact		159.2850	W	CSQ	159.2850	W	CSQ	Α	
11	Tactical	USFS 11	East Group Secondary	168.2000	N	CSQ	168.2000	N	CSQ	Α	
12	Tactical	Refuge Tac 1	East Group	168.3500	N	CSQ	168.3500	N	CSQ	Α	
13	Tactical	FL 190		151.2725	N	CSQ	151.2725	N	CSQ	Α	
15	Air-Ground	Air to Ground	SECONDARY	166.9000	N	CSQ	166.9000	N	CSQ	Α	
16	EMERGENCY	AIR Guard	Air OPS.	168.6250	N	CSQ	168.6250	N	110.9	Α	
Prepared by (Communications Unit) Anthony Erringer COMT 404-772-5384							Cloning	Cloning at ICP communications and			
							briefings	,			

The convention calls for frequency lists to show four digits after the decimal place, followed by either an "N" or a "W", depending on whether the frequency is narrow or wide band. Mode refers to either "A" or "D" indicating analog or digital (e.g. Project 25) or "M" indicating mixed mode. All channels are shown as if programmed in a control station, base stations, mobile or portable radio.

MEDICAL PLAN Incident Name Honey Prairie Com		Complex	Date Pr. 11/13/	•					ional Period 72011			
5. Incident Medical Aid Station												
Medical Aid Stations								Paramedics Yes No				
Honey Prairie EMT		****Ware County EMT 256-497-								No		
			Wate County Livit 230-437-6366									
		Ambulance Services							Parame	adic		
Name		Address				Phone Yo			es No			
Clinch County EMS (W	-	Homerville,		1 to activate)		912-487-5315	Yes Yes					
Ware County EMS (No Charlton County EMS (Folkston, G	ross, Georgia (911 to activate) on, GA (911 to activate)			912-287-4335 912-496-7321			5			
			·	Air Ambulance Service								
Trauma 1		Lake City , F	L			1-800-223-4878	Yes					
Trauma 1		Jacksonville	, FL			1-800-223-4878		Yes				
AirMed		Augusta, GA	A			1-888-792-9245	Yes					
Lifeflight		Jacksonville				1-877-870-7779			s			
Air Evac			Waycross, GA			1-800-247-3822			S			
US Coast Guard (Heli-Re	scue)	Savannah G	A	7 Hasnitals	<u> </u>	1-912-652-4646		Ye	s			
				7. Hospitals			Heli	nad	Burn	Center		
Name	!	410	Address Darling AVE.	LAT-LON N 31' 13.509	Phone		Yes	No	Yes	No		
Satilla Regional	.1		'aycross, GA Valdosta HWY	W 82' 20.853 N 31' 01.977		(912) -283-3030				No		
Clinch Memorial Hospita (WEST SIDE)		Ho	merville, GA	W 82 45.851	(912) -487-5211 ext 4502		Yes			No		
Charlton Memorial Hosp (EAST SIDE)	oital	F	03 3 rd Street olkston, GA	N 30′ 50.713 W 82′ 00.302	(912) -496-2531		Yes			No		
Savannah Memorial Hos	spital	Sa	0 Waters AVE avannah, GA West 8 th Street	N 32' 01.538 W 81' 05.298 N 30' 20.97	(912) -350-8999		Yes			No		
Shands Hospital (Level I)		Jac	cksonville, FL thwest Archer Road	W 81' 39.92 N 29' 38.33		(800) -223-4878			Yes			
Shands Burn Center			ainesville, FL	W 82' 20.55		(352) -265-0200 Yes			Yes			
8. Medical Emergency Procedures Identify any EMTs and Paramedics in your crews. All medical emergencies will be INJURY REPORTING PROCESS:												
				al emergencies will be nd and notify Line Medi	cs.	INJURY REPORTING PROCESS:						
	On scene personnel will:							Nature of Injury:				
2. Call 911 if poss	 Provide medical care & stabilize patient. Call 911 if possible or call phone #'s above for EMS and provide the information 						Location of Patient:					
3. Notify Commun	requested. 3. Notify Communications via radio over Command Channel 4. Communications will clear radio traffic for medical emergency.							Transportation Requested by: Air Ground				
5. Communication6. DIVS will notif		Pick Up Point:										
MAJOR EMERGENC		Lat: Long:										
events. NOTE: D	o not give ratients	Patient Unit ID:										
NAME	LAT-LO				T allent official.							
Pocket Helispot N 30' 47. W 82' 22					Is an EMT w/Patient: Yes No							
Fargo Helispot	N 30' 40 W 82' 33	, "										
POGO Helibase	N 30' 44 W 82' 07	(East side) Adjacent to Okee Refuge Shop			Age: Sex: Male Female							
	Weight (If Air Evac is needed):											
Helispot 6	N 30′ 53					Weight (If Air Evac. is needed):						
Helispot 7	W 82' 33 N 30' 50	.280	Tatum Road Pond			-						
*Alternate site can be established following guidelines for safety found with IRPG and local EMS												
resources.												
Prepared by: Derrick	Prepared by: Derrick Heckman SOF2(T)							10. Reviewed by: Derrick Heckman , SOF2(T)				

HONEY PRAIRIE			PHONE LIST	11/14/11		
	Incident	Communication	(Hours:	0700-1900)	912-286-1660	
AGENCY	OFFICIALS		OPERATIONS			
Curt McCasland	602-359-0013	USFWS AA				
Mindy Gautreaux	912-282-7500	USFWS Deputy AA				
Frank Sorrells	912-381-7503	GFC AA	DIVISIONS			
James Karels	850-228-7763	FL DOF AA	Brent McCarty	229-938-8718	Division Y/Z/10a	
Diane Adams	912-266-5421	GEMA				
Mike Housh	404-772-5380	USFWS AREP	AIR OPERATIONS			
	912-281-1575		Robert Dodgen	970-799-1176	HEB2	
Bruce Young	912-390-0147	Charlton EMA		912-496-7066	POGO AIRPORT	
COMMAND - IC				912-496-7063	POGO AIRPORT	
Shawn Pearson	208-659-9591	Incident Commander				
RESOURCE	ADVISORS		LANDOWNERS			
Ron Phernetton	912-276-2349	Resource Advisor	Jim Barrett	229-356-1993	Langdale/GOAL Chairman	
Rocky Chesser	912-276-3232	Resource Advisor	Wesley Langdale	229-220-2602	Langdale	
Reggie Forcine	912-614-4041	Resource Advisor	Hal Rowe	229-412-3133	Langdale	
INFORMATION			Langdale Office	229-242-7450	Langdale Office	
Art Webster	912-286-3110	Fire Information	Mike Conlon	386-365-3882	Rayonier Unit Supervisor	
SAFETY OFFICERS			Ray Carter	386-288-6626	Rayonier	
Derrick Heckman	205-283-3539	Safety Officer (t)	Ed Carter	386-288-6626	Rayonier	
			Doug Nuss	912-390-1037	Rayonier	
DISPATCH	912-496-3332	FAX	Randall McCrady	912-283-4077	Rayonier	
Okeefenokee Dsp	912-496-7366	Okeefenokee	Colin Myerson	229-506-1565	Superior Pine Products Co	
Suwannee Dispatch	386-758-5700	Fla wildfires, other	Robbie Lee	229-356-0526	Superior Pine Products Co	
Honey Prairie Dspth	404-772-5384	Honey Prairie ICP	Superior Pine Office	912-637-5261	Superior Pine Products Co	
Waycross Dispatch	912-287-4915	Ga wildfires, other	Al Alexander	850-843-0104	The Forestry Co	
GA DNR	1-800-241-4113	Hunting Issues	Savell Schmidt	850-843-1181	The Forestry Co	
LOGISTICS	912-287-6540	fax 912-287-6565	John Bogue	850-843-1192	The Forestry Co	
					-	
Stephen Blackwell	256-497-8490	LSC2	Joe Hopkins	912-276-0911	Toledo Timber	
Ryan Petersen	301-471-5173	Security	Chris Gowan	912-276-0965	Toledo Timber	
Anthony Erringer	404-772-5384	COMT	Martin Bell	912-283-0583	Swamp Park	
Amy Weaver	404-772-5553	SUPPLY/ORDERING	Crystal Peeples	352-316-0632	FIA	
			Steve Davis	912-614-1828	Davis Community	
			Trevor Fortner	912-599-9271	Little Suwannee	
			Tim Jarrell	912-223-7120	Hancock Forest Mgmt.	
PLANNING	912-287-6568	FAX 912-287-6565	RAILROADS			
David Utley	404-772-5389	Plans Chief	Norfolk Southern	800-453-2530		
			Sid Moody	904-318-7983	Norfolk Southern Railroad	
			Chad Edwards	404-582-4909	Norfolk Southern Railroad	
FINANCE	912-287-6544	FAX 912-287-6564	Eric Sams	904-576-9907		
Amy Treadwell	770-658-6641	Finance Chief	Emergency Dispatch	404-529-1597	Norfolk Southern Railroad	
Penny Brown		PTRC	CSX Randy Dixon	912-270-0699		
Jammie Lindsay	801-891-2702	Purchasing Agent	CSX Dispatch	800-232-0144		
2333	912-287-6557	Buying Team Fax				
All Contractors	912-287-6568	All Contractors				
FEDERAL	Federal		COUNTY			
Okefenokee Fire Shop	912-496-4181			912-496-7229	Charlton County EMA	
Okefenokee NWR HQ	912-496-7366		John F. Meyer -	912-496-2549	Charlton County Commissione	
Okefenokee NWR	912-637-5322		Dobie Conner	912-496-7321	Charlton County Sheriff	
Okefenokee Visitor	912-496-7836		Jesse Booth	912-520-0061	Clinch County EMA	
STATE	State		Jonathan Daniel	912-281-5158	Ware County EMA	
GFC Fargo Office	912-637-5270		Jessie Jordan	912-816-6063	Ware County Fire Dept	
GFC Satilla District	912-287-4915		Joe Morris	912-281-6020	Ware County Sheriff	
Jason Gillis	912-314-9233	GFC Satilla Mgr.	Robbie Sutton	912-599-9027	Tri County 911	
		1 2 3	Georgia State Patrol	912-287-6500	-	
					· ·	

Fire Information IAP messages

- 1. Public and firefighter safety remains the top priority for this incident.
- 2. Fire managers for the refuge have coordinated suppression efforts with the Georgia Forestry Commission and the Greater Okefenokee Association of Landowners (GOAL) representing federal and state agencies, industry and private landowners. Through this Unified Command, the partners support the chosen strategy as the appropriate management response to protect adjacent valuable commercial timber, isolated homes scattered on private land, and critical wildlife habitat for threatened and endangered species.
- 3. Fire is a natural component of the Okefenokee ecosystem; since the refuges creation in 1937, there have been hundreds of wildfires that have burned thousands of acres here. The plants and animals on the refuge are well adapted to survive periodic wildfires.
- 4. Past experience has shown that conventional fire suppression tactics do not work well inside the swamp. Humans have never been successful in controlling fires within the swamp; only "mother nature" has done this. Attempting suppression within the swamp is ineffective, costly, wastes firefighting resources and needlessly endangers firefighter safety.
- 5. Fire on the refuge is usually fought by reinforcing firelines along the Swamps Edge Break, including areas of private land, to keep the fire contained within the swamp.
- 6. Okefenokee National Wildlife Refuge typically employs a contain and control strategy to manage fire; containing it within the swamp and actively suppressing it outside of the swamp in the upland forest.

Commonly asked question:

1. Why won't this fire go out? What will it take? Surface burning of available fuels is only part of the current problem. Peat beds (partially decayed vegetation normally floating in a vertical column of water) is what supports these surface fuels. Unfortunately, the current dry conditions have allowed a portion of the peat beds to dry out and the surface burn has transferred into the peat beds and is now burning subsurface. There are now two sources of heat and available fuel that must be extinguished. The current spotty, localized rain storms can have some effect on the surface burns but do not do much to control subsurface burns. It will take a big rain storm blanketing the entire swamp (remember the swamp is huge –over 650 square miles in size) dropping a minimum of 6-8 inches of rain. As the water levels in the swamp slowly rise, as a result of the rain, the peat beds will become water saturated again eliminating one source of the fire. As the surface of the swamp becomes covered by water, burning surface fuels will be extinguished as well. Burning fuels that extend above these water levels (dead and drying trees/shrubs) may continue to burn until they fall over or burn up. Fire that exists in upland habitat on islands within the swamp may also continue to burn but it will be confined to that immediate area by the swamp waters surrounding the island. This is not something that will likely occur overnight. It may take days, weeks, or even months. The refuge has experienced fire events that were not declared officially out for well over a year after the main firefighting effort had ceased.

Hunter Encounters and Confrontations

Hunting season is now open. Crews are likely to encounter hunters either hunting or scouting in the area of the Swamp Edge Break. Hunting is often done with the aid of dogs and the hunters will be chasing the pack in vehicles on narrow dusty roads to intercept game. Use Caution traveling as hunters may not be paying attention and traveling at excessive speeds.

Avoid contact as much as possible. The least amount of impact we have on their hunting area the better off we will be. Expect many questions about the fire operations and how long the fire will continue to burn. It's a good idea to review the Fire Information section of the plan for a good explanation of what to expect in the coming months. The majority of the hunters will be friendly but should you have a confrontation with someone:

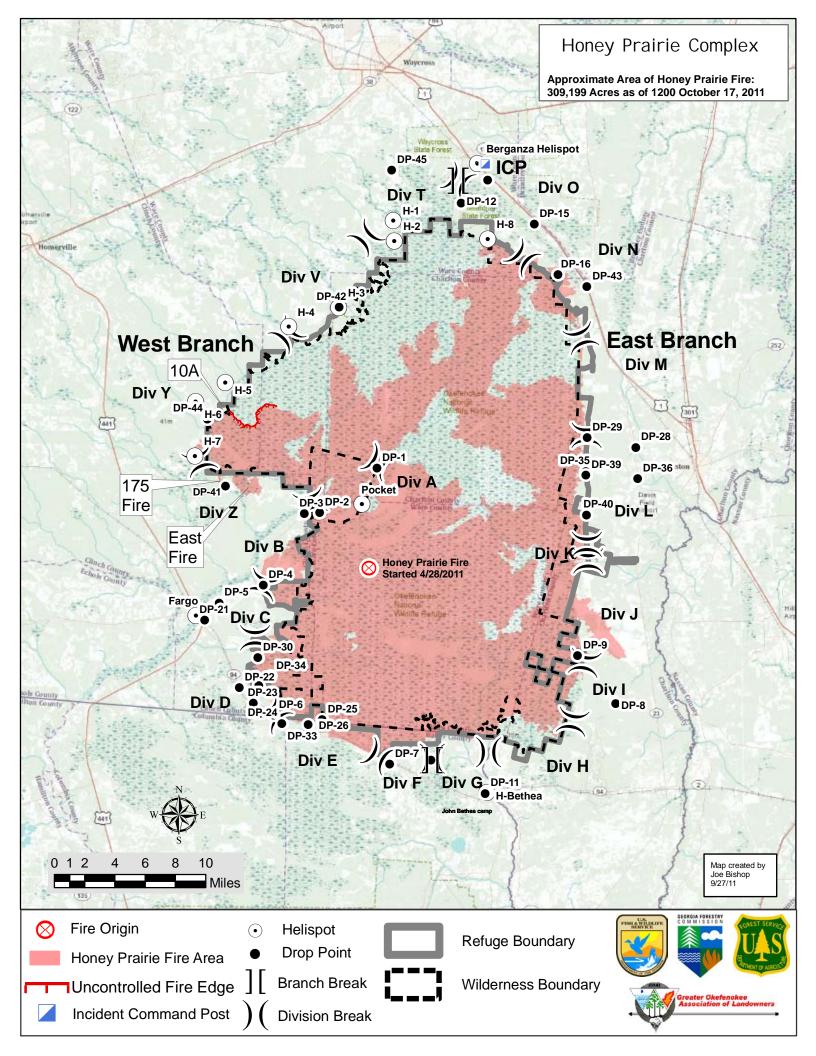
- Politely excuse yourself and leave the area immediately;
- 2. Notify your supervisor;
- 3. Notify the Security Manager by radio or phone:

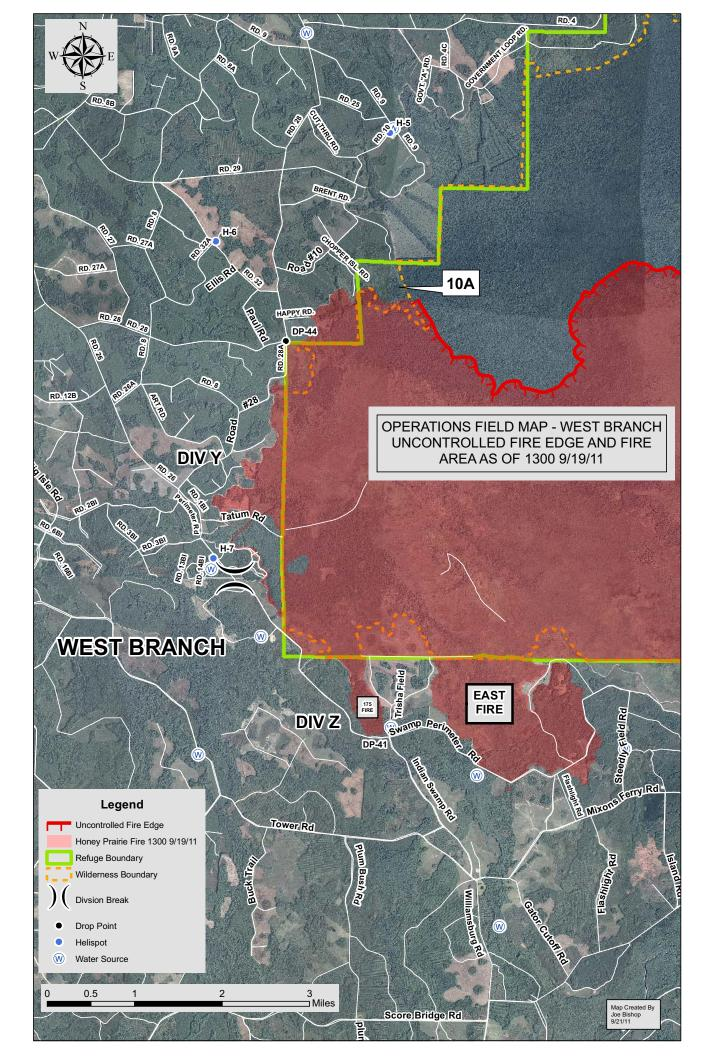
SECM – Ryan Petersen 301-471-5173

Or

GA DNR Gary Simmons 912-282-2406 Cell

4. If necessary, call the Georgia DNR at 1-800-241-4113 with a description of the person, vehicle and Tag number, and the nature of the confrontation. Georgia DNR will send an officer to handle the situation.





UNIT		Incident Name Honey Prairie Complex	2. Date Prepared	3. Time Prepared		
4. Unit Name/Designators		5. Unit Leader (Name and Position)		6. Operational Period		
7.		Personnel Roste	r Assianed			
Nan	ne	ICS Position		Home Base		
8.	Г	Activity Log				
Time			Major Events			
9. Prepared by (Name an	d Position)					