Simmons Road Fire

NC-NCS-11-009-049
Bladen and Cumberland Counties



Heat index 100°F
Incident Action Plan *Tuesday*July 26, 2011



Day/Night Operational Periods

	NCIDENT OBJECTIVES	Incident Name Simmons Road Fire	2. Date prepared: 7/25/2011	3. Time Prepared 1730			
	. Operational Period Day (0730- 193) 7/26/2011 Tuesday	·					
5 1.	 General Control Objectives For The Ensure the safety of firefighers, er 		neral public is our numbe	r one priority.			
	We do this through: - Strict adherence to the 10 Star - Mitigating all 18 Watch Out Sit - Implementing LCES (Lookouts - Maintaining Situational Aware - Conducting Hazard / Risk Asso - Conduct "tailgate" briefing on	cuations. s, Communications, Escape Ro ness. essments throughout the day.	,				
2.	 East of Hwy 53; North of L Turnbull Road 	tained to the following bounda Live Oak Methodist Church Roa		ond; South of			
3.	Continue to improve direct fireline Bushy Lake Natural Area by opera			Minimize impact to			
4.	Mop Up hot spots around fire perion and flare-up and take appropriate		UL on Infrared Heat Map.	Watch for reburning			
5.	Provide structure protection in col Avery Rd and Squatting Bear Road breached.						
ô.	Provide a constant flow of accurat media outlets.	te and timely information to lo	cal Fire Dept., Emergency	Mgmt. citizens and			
7.	Continue rehabilitation &/or repair command to SITL. Focus is on mit property.						
3.	Follow NC Forest Service financial guidelines contained in the Incident Business Manual, to ensure cost effective incident management. Ensure complete documentation for FMAG (Fire Management Assistance Grant).						
9.	Evaluate resource and staffing nee	eds daily to provide for a smoo	oth and coordinated incid	lent transition.			
6	. Weather Forecast For Period See the attached Weather / Fire Bo	ehavior Forcast					

7. General Safety Message

See the attached Safety Message

8. ATTACHEMENTS (X IF ATTACHED) [X] Organization List - ICS 203 [X] Division Assignment Lists - ICS 204's [X] Communications Plan - ICS 205	[X] [X]	Medical Plan - ICS 206 Incident Map Air Ops Summary ICS 220	[X] [X]	Safety message Unit Log - 214 Phone List	
9. Prepared By (Planning Section Chief)		10. Approved By	(Incide	ent Commander)	

Greg Hicks ICS 202 **Dan Brandon**

NFES 1326

ORGANIZA	TION ASSIGN	NMENT LIST	9. Ope	erations Sec	tion		
1. Incident N	lame						
٥.	_		Lead/Planning Ops	Mike Hard	ison (8/1)		
Simmo	ons Ro	ad Fire	Field Ops		David Walker (8/1)		
2. Date		3. Time	a.	Branch I			
7/25/2011		1800 hrs					
4. Operational P		11 0730-1930 hrs	Branch Direct	tor			_
5. Comma	and and Gen	eral Staff	Division/Grou	р	A,B,D,E	,F	David Poole(t) (8/2)
Incident Commander	Dan Brand	don (8/1)	Division/Grou	р	J		Dennis Wahlers (8/2)
Info Officer	Roger Mille	er (8/2)	Division/Grou	р	P,S,T		Glenn Coley (8/6)
Safety Officer	Mike Kretz	schmar (8/4)	Division/Grou	р	N,O		Don Little (8/1)
Safety Officer	Tom White	` '	Division/Grou	р			
Liaison Officer	Mike Huffn	(,	Division/Grou	р			
6. Age	ncy Adminis	trators	Division/Grou	p			
NCFS	Gregory P	ate	Division/Grou	р			
NC WRC	Ken Shuga	rt	Division/Grou	р			
6. Age	ncy Represe	entatives	Division/Grou	р			
Bladen Co. EM	Bradley k	(inlaw / John Hall	Division/Grou	р			
Cumberland Co. EM	1 Tim Mitchel	l / Gene Booth	Division/Grou	р			
NC State Parks	Sha	ne Freeman	e.	Other Gro	ups		
7. P	lanning Sect		Structure Protection Gro	oup			
Chief	Greg Hicks	,	Water Handling Group				
Situation Unit	Mark Bost	(8/1)	Staging				
Demob Unit	Kelli Palme	er (8/1)	f. Air	Operations	Branch		
Resources Unit	Gail Bledso	oe (8/3)	Air Ops Branch Director	,		Hug	gh Carson (8/7)
Field Observer	John McBi	ryde (t) (8/1)	Air Tactical Group Supe	rvisor		Kevi	in Walsh (8/4)
Fire Behavior	Scott Ludlu	ım(8/4)	CL-215 Manager			Keitl	h Reidel (8/4)
Documentation	Dakota Pa	ris (t) (8/4)	Helibase Manager - Wa			Al D	riesbach (8/4)
8. Lo	ogistics Sect		Helibase Managers - Tu	ırnball		Chris	Southerland (7/31)
Chief	Neil Barro	()					
Supply Unit	Kevin Pittm	` ,					
Facilities/Food	Robert Cre	` ,		nance Secti	on		
Ground Support	Jesse Har	1 ()	Chief				Roach (8/1)
Comm Leader		nhamer (8/1)	Procurement Unit				asity Carnett (7/26)
Equipment Mngr	,	eycutt (8/1)	Procurement Unit				ol Jett (8/5)
Medical Unit		inwegen (t) (8/8)	Procurement Unit				ise Faustini (8/1)
Ordering	Susan Fay	• •	Time Unit				nifer Kinghorn (8/5)
Radio Operator Mechanic	Eric Welke	()	Cost Unit PTRC				h Plummer (8/1)
Mechanic	Roy Reyes		Equipment Time Record	lor.			lana Navrama (9/2)
	Gavin Bell	,	Computer Specialist	1CI			lene Newsome (8/2)
Mechanic Mechanic	_	Rosecrans (7/28)		roo linit i	ador)	ion	n James (7/31)
IVICUIALIIU	Chris Ward	ן (ט/ט)	Prepared by (Resou	rce Unit Lea	ider)		
			Gail Bledsoe				

HEALTH AND SAFETY MESSAGE

SAFETY starts with **YOU**

We are **ALL** accountable for **SAFE** behaviors

INCIDENT: Simmons Rd./Juniper Rd. Fire DATE: 7/26/11 TIME: 0730-1930

Major Hazards and Risks:

<u>DRIVING</u> –. Drive defensively. Use passenger as a lookout, navigator, and backing guide. Obey speed limits. Use headlights and seatbelts. 5 MPH or less in very dusty/muddy road conditions. Limit driving on interior roads to essential fireline personnel. Clean your windows.

<u>FIRE BEHAVIOR</u> – Maintain situational awareness, follow 10 Standard Orders, recognize / mitigate the 18 Watch Out Situations, and apply LCES. Know the fire weather forecast. Monitor conditions.

WORK/REST- Observe 2:1ratio. Work with supervisor to mitigate excess hours by the next shift.

<u>AIR OPERATIONS</u>- Stay away from bucket and retardant drop areas, <u>use air to ground frequency when communicating with aircraft</u>. Drops will knock over snags

<u>SNAGS-</u>Stay out of area, essential fireline personnel only, look at root system before working/parking in area. HYDRATION/HEAT STRESS- Drink often, drink plenty before you get thirsty. 4:1 water to poweraid.


HYGENE- Monitor/mitigate perishable food items. Continue to wash hands/use hand sanitizer.

<u>ENVIRONMENTAL HAZARDS</u> – Watch for and stay away from rattlesnakes, copperheads, water moccasins and wildlife. Use insect repellent. Pack all uneaten food items out with garbage.

Accidents: Refer to the Emergency Medical Procedures in the IAP.

Conduct Tailgate Safety Briefings / Use LCEs page 6 & Briefing Checklist Inside Back Cover of I.R.P.G.





Incident Safety Officers: Mike Kretzschmar, Tom White, Jeff Marshburn

INCIDENT WITHIN THE INCIDENT

Radio procedures for Communications unit at ICP

- 1. Clear the command channel for emergency traffic and follow the Medical plan.
- 2. Obtain an Incident size-up and needs using Communications Protocol.
- 3. Notify and request the in-camp OSC, SOF, MEDL and IC to respond to the Communications Unit. IC will Notify PSC, LSC, and FSC comps claim if declaring "Incident with-in an Incident".
- 4. Incident will operate on Channel 11, if field personnel need to contact Simmons communications they will use VIPER radio channel Charlie 1. Juniper Road will operate on VIPER radio channel Charlie 1 if Simmons ICP is going to be involved with the incident.
- 5. Notify Air Ops if air transportation is being requested.

INCIDENT COMMANDER	SAFETY OFFICER	OPERATIONS SECTION	LOGISTICS SECTION
			MEDL
Ensure the protocol is	Initiates the investigation	Provide oversight to	Coordinates EMS response as
being followed.	of the emergency and	ensure:	appropriate.
	makes the	1) An accurate size-up was	
Notifies Agency	recommendation for an	obtained.	Have a predestinated scribe to
Administrator or Rep.	accident investigation	2) Scene safety.	take notes for communications
contacts Sherriff or	team, CISD, Hazmat etc. to	3) Priorities are	
Medical Examiner, in the	the IC	appropriate	Coordinate security of scene
event of a fatality. The		4) Appropriate resources	w/SOFR/OPS.
IC or his/her rep. will	Ensure that the accident	are requested.	
also contact other	site is secure.		Arrange to have a
appropriate agency		Provide direction and	representative respond to the
represenitives.	Begins preliminary	support to Branch Director	medical facility.
	investigation with a	or DIVS as requested or	
Request a Critical	minimum of the names of	necessary.	Arrange additional logistical
Incident Stress	parties involved and initial		support for affected
Debriefing (CISD)	statements of witnesses.		personnel. i.e. housing,
through the Agency			transportation etc.
Administrator.	Delegates to and directs		
	SOFR(s)		

Fire Behavior Forecast - Simmons Road Fire

Forecast Issued: 1730hrs Monday 7/25/2011 Operational Period: Tuesday 7/26/2011 Forecast Number 32 Scott Ludlum FBAN

.DISCUSSION...

BERMUDA HIGH PRESSURE WILL MAINTAIN A SOUTHWEST FLOW OVER THE EASTERN CAROLINAS THROUGH THIS WEEK. A COLD FRONT WILL DROP SOUTH AND STALL NEAR THE VIRGINIA/NORTH CAROLINA BORDER TODAY AND DISSIPATE ON WEDNESDAY. SHOWERS AND THUNDERSTORMS WILL BE POSSIBLE EACH AFTERNOON...BUT THE GREATEST COVERAGE OF STORMS SHOULD EXIST THIS AFTERNOON.

Today will be partly sunny with a 65-75% chance of scattered showers and thunderstorms. LAL 3 Max Temp 91 degrees, Min RH 58%, **HEAT INDEX 100**

Southwest winds 6 to 8 mph with gust to 15 mph. Expect gusty and erratic winds near thunderstorms.

Time	0800	1000	1200	1400	1600
Temp	79	84	89	90	90
RH	91	75	62	58	59
Wind	SW6G15	SW6G15	W6G15	W6G10	SW5G10

Tonight skies will be mostly cloudy with a 40-60% chance of showers and thunderstorms. LAL 3 Min Temp 76 degrees, RH 93%, winds southwest at 5-6 mph

Time	1800	2000	2200	2400	0200
Temp	88	84	82	80	79
RH	64	73	79	84	86
Wind	SW5G10	SW4G5	SW4G5	SW4G5	SW4G5

Local Thresholds – Watch Out (Fire Danger Pocket Card) Wind Speed > 7mph RH < 38% Temp > 77

Previous Fire Behavior

Ground fire activity has significantly decreased as a result of the recent rains.

Predicted Fire Behavior

Very little activity should be seen today.

Fuel Model	ROS Chains/Hr	Flame Length	Spot Distance Feet	POI
sh9 - Carolina Bay	20	12	500	32%
tl8 - Sand Ridge	2	2	500	32%

Turnbull Creek (319302) Predicted NFDRS Indices for Today for Fuel Model O

1 hour fuel moisture	10 hour fuel moisture	100 hour fuel moisture	1000 fuel moisture	ВІ	IC	ERC	KBDI
10%	11%	16%	17%	37	7	36	594
No Change	No Change	No Change	No Change				
(24 Hr trend)	(24 Hr trend)	(24 Hr trend)	(24 Hr trend)	(24 Hr trend)	(24 Hr trend)	(24 Hr tend)	(24 Hr trend)

Controllability- Direct attack with heavy equipment in the bays and sand ridges can be accomplished. Aircraft should always be utilized in the containment effort.

DIVISION A	DIVISION ASSIGNMENT LIST			-049	2. Division/G	A,B,D,E,F		,F
3. Incident Name			4. Operational Period					
SIMMONS ROAD	FIRE		Date:	7/26/11	Time	0730-	1930	
5. Operations Personnel								
Operations Chief Field	David V	Valker	Division Sup	David Poo	le (8/2)			
Operation chief Planning	Mike Ho	ardison	Air Attack Sup.	Kevin Wal	Kevin Walsh (8/4)			
6.	Resource	s Assigned this Peri	iod					
Strike Team/Task Force/ Designator	Resource	Personnel		Resource Number	Last Work Day	Number Persons	Drop Off PT./Time	Cell Phone #
ENG6 1-65 PK4227		M. Byrd / K. Robinson		E-277	8/6	2		
Fulltrack 7x2 E-30		P. Marsh		O-105	7/30	1		
		D. Taylor		O-99	7/26	1		
		Bobby Lister Russell Branniga	Bobby Lister Russell Brannigan		7/27 7/27	2		

7. Control Operations

- Patrol and monitor fire perimeter.
- Mop-up any hotspots inside firelines 100 feet in.

8. Special Instructions

- Scan Air to Ground as necessary.
- Have LCES in place for all operations.

9.	9. Division/Group Communication Summary								
Function	Frequency	System	Channel	Function	Frequency	System	Channel		
Command and Communication	Rx 151.175 tone 136.5 Tx 159.315 tone 131.8	King NIFC	INC 11	In District	Rx 151.280 tone 131.8 Tx 159.360 tone 131.8	King NIFC	D8 DELCO		
Tactical Div/Group DIV A,B,D,E,F	Tx Rx 151.460 Tone 136.5	King NIFC	INC 2	Air to Ground	Tx Rx 171.575 Tone 131.8	King NIFC	INC 8		
Prepared by (Resource Unit Leader) Gail Bledsoe		Approved by (Planning Section Chief) Greg Hicks		7/25/11		Time 1930			

ICS 204 NFES 1328

DIVISION A	SSIGNME	NT LIST	Incident nu	mber S-11-009	-049		2. Division/	Group V J		
3. Incident Name			4. Operation	onal Period		L				
SIMMONS ROAD	FIRE		Date	:	7	/26/11	Time	e: 0730	-1930	
5.	Operati	ons Personnel								
Operations Chief Field	David	Walker	/alker Division Sup Dennis Wahlers (8/2)							
Operation chief Planning	Mike H	lardison	ardison			Kevin V	Valsh (8/	[′] 4)		
6.	Resourc	es Assigned this Peri	iod	1		I.				
Strike Team/Task Force/ Resource Designator		Pers	sonnel		Resou	urce Number	Last Work Day	Number Persons	Drop Off PT./Time	Cell Phone #
TPL2 7x71		T. Revels			ı	E-262	8/6	1		
ENG6 7-30 I	E-262.4	S. Sutton			E	-262.2	8/6	1		
WAT 7E1 1200-gal	E-238	M. Hoggard			E	-238.1	8/1	1		
		J. Patterson			(O-142	8/6	1		
WAT 7E2 2000-gal	E-156	C. Castelloe			Е	-238.2	8/1	1		

7. Control Operations

- Patrol and monitor fire perimeter.
- Mop-up any hotspots inside firelines 100 feet in.

8. Special Instructions

- Scan Air to Ground as necessary.
- Have LCES in place for all operations.

9.	9. Division/Group Communication Summary								
Function	Frequency	System	Channel	Function	Frequency	System		Channel	
Command and	Rx 151.175	King		In District	Rx 151.280	King			
Communication	tone 136.5	NIFC		In District	tone 131.8	NIFC		D8 DELCO	
	Tx 159.315		INC 11		Tx 159.360				
	tone 131.8				tone 131.8				
Tactical	Tx Rx	King		Air to Ground	Tx Rx	King			
Div/Group	151.265	NIFC	INC 4	All 10 Ground	171.575	NIFC		INC 8	
J	Tone 136.5				Tone 131.8				
Prepared by (Res	ource Unit	Approved	Approved by (Planning Section Chief)				Time		
Leader) Gail Bledsoe		Greg Hicks	Greg Hicks			7/25/11		1930	

ICS 204 NFES 1328

DIVISION ASSIGNMENT LIST

Incident number

NC-NCS-11-009-049

2. Division/Group

Time: 0730-1930

Div N,O

3. Incident Name

SIMMONS ROAD FIRE

4. Operational Period 7/26/11 Date:

5. O	perations Personnel		
Operations Chief Field	David Walker	Division Sup	Don Little (8/1)
Operation chief Planning	Mike Hardison	Air Attack Sup	Kevin Walsh (8/4)

				•	•	
6. Res	ources Assigned this Period	· · · ·				
Strike Team/Task Force/ Resource Designator	Personnel	Resource Number	Last Work Day	Number Persons	Drop Off PT./Time	Cell Phone a
ES6 R2 #15 Maynor		E-270	8/6	11		
STEN 3-50	Scott Maynor					
ENG6 5-41 PJ 5950						
ENG6 5-61 PM-7980						
ENG6 3-22 PJ-5320						
ENG6 10-76 PK-1294						
ENG6 6-31 PK-4212						
D3 Rehab Plow	Unmanned	E-282				
Backhoe E-235	Unmanned					
WAT1 1E1 1200-gal	M. Suttles / J. Levi	E-239	8/1	2		

7. Control Operations

- Patrol and monitor fire perimeter.
- Mop-up any hotspots inside firelines 100 feet in.

8. Special Instructions

- Scan Air to Ground as necessary.
- Have LCES in place for all operations.

9.	Divisio	n/Group (Communication	Summary				
Function	Frequency	System	Channel	Function	Frequency	System		Channel
Command and	Rx 151.175 tone 136.5	King NIFC		In District	Rx 151.280 tone 131.8	King NIFC		D8
Communication	Tx 159.315 tone 131.8		INC 11		Tx 159.360 tone 131.8			DELCO
Tactical Div/Group N ,O	Tx Rx 151.31 Tone 136.5	King NIFC	INC 3	Air to Ground	Tx Rx 171.575 Tone 131.8	King NIFC		INC 8
Prepared by (Resource Unit Leader) Gail Bledsoe		Approved by Greg Hic	(Planning Section C	hief)	Date 7/25/		Time	30

ICS 204 NFES 1328

DIVISION ASSIGNMENT LIST

Incident number NC-NCS-11-009-049 2. Division/Group Div P,S,T

Time: 0730-1930

3. Incident Name

4. Operational Period

SIMMONS ROAD FIRE

Date:	7/26/1	
Daic.	7,20, .	

5.	Operatio	ns Personnel							
Operations Chief Field David Walker Operation chief Planning Mike Hardison		Division Sup)	Glen C	oley (8	3/6)			
		rdison	Air Attack S	up.	Kevin \	Walsh (8/4)		
6.	Resource	s Assigned this Period							
Strike Team/Task Force/ Designator	Resource	Personnel			esource Iumber	Last Work Day	Number Persons	Drop Off PT./Time	Cell Phone
FLEX Trac ST	E-135	Brandon Webb		C	D-120	8/2	1		
Flex Trac 13x2		Kit Gibbs		C	D-132	8/7	1		
Flex Trac 13x21		Jason O'Neal		C	D-133	8/7	1		
Crewman 13-35		Michael Spencer		E-	135.3.3	8/7	1		
ENG6 12-46 PK4231		R. Gore / R. Shepard		E	E-278	8/7	2		
WAT1 10E1 600-gal		S. Gibson / J. Holt		E	E-241	8/1	2		
WAT2 8E1 2000-gal	E-56	Staging							

7. Control Operations

- Patrol and monitor fire perimeter.
- Mop-up any hotspots inside firelines 100 feet in.

8. Special Instructions

- Scan Air to Ground as necessary.
- Have LCES in place for all operations.

0	Division //	C =	aaia a.lia a. Caa	100 010 /				
9.	Division/	Group Comm	nunication Sum	mary				
Function	Frequency	System	Channel	Function	Frequency	System		Channel
Command and	Rx 151.175 tone 136.5	King NIFC		In District	Rx 151.280 tone 131.8	King NIFC		DO DELCO
Communication	Tx 159.315 tone 131.8		INC 11		Tx 159.360 tone 131.8			D8 DELCO
Tactical Div/Group	Tx Rx 151.400	King NIFC	INC 1	Air to Ground	Tx Rx	King NIFC		INC 8
P,S,T	Tone 136.5				171.575 Tone 131.8			
Prepared by (Resou	Prepared by (Resource Unit Leader)		Approved by (Planning Section Chief)			•	Time	
Gail Bledsoe		Greg Hic	:ks		7/2	5/11	19	30

ICS 204 NFES 1328

			ľ				i	
INCIDENT RAD	INCIDENT RADIO COMMITNICATIONS PLAN	NA IONS PLAN		T. Incident Name	<u>o</u>		z. Date IIme Prepared	s. Operational Period Date/Time
				SIMMON'S ROAD FIRE	AD FIRE		7/25/2011	7/26/2011
				2	10DE: W=	WIDE, N	MODE: W=WIDE, N=NARROW	
System/cache	# HO	Function	4	Frequency	Tone	Mode	Assignment	Remarks
NCFS	INC 1	TAC	RX:	151.4000	136.5	*	DIVS P, S, T	
			_	151.4000	136.5			
NCFS	INC 2	ТАС		151.4600	136.5	≯	DIVS. A,B,D,E, & F	
NCFS	INC 3	TAC		151.3100	136.5	^	0.N VIO	
				151.3100	136.5	:	26	
NCES	A DNI	TAC		151.2650	136.5	≷	I	
9				151.2650	136.5	•		
NCFS	INC 6	TAC	RX:	151.1600	151.4	Α		
	1			151.1600	151.4			
NCES	INC	AIR TO GROUND		171.5750	131.8	Z	SVIG HY	Simmons Air to Ground
				171.5750	131.8	<u>-</u>	AEE 0103:	
NCFS	INC 11	COMMAND	:: X	151.1750	136.5	>	OPERATIONS&COMMUNICATIONS	
			7	129.515U	0.161			
USFS	INC 13	AIR TO GROUND	Ξ Ξ Ξ	164.1500 164.1500	none	z	ALL DIVS.	Juniper Air to ground
5. Prepared by (Communicated) Sam Bodenhamer / COMI	 Prepared by (Communications Unit) Sam Bodenhamer / COMI. 		Viper	Viper radios should only operate on Charlie 1, 2, & 3	only opera	ate on Ch	arlie 1, 2, & 3	

Note: This is not a standard NWCG ICS205 Form

	1		1		- 1			1			
MEDICAL PLAN	1. Incid	ent Name Road Fire	2. Date Pr 7/25/11	epared			ime Prepared 800	4.		itional P 11 - DA\	eriod //NIGHT
		5	. Incident Me	dical Aid S	Statio	1					
Medical Aid Stations			Location							Parame Yes	dics No
Fire Line			Division "J"	Ga	rry Gai	rett					Х
Fire Line			Division "J"	Rol	bert Pr	esley (E	MT)				Х
Fire Line			Division "P,S	,T" P.	Tibbs (EMT)					х
Fire Line			Division "N,0	D" S. I	Mitche	II (EMT)	and K. Brown (EM	IT)			х
Bladen County EMS			Staged at Wh	nite Oak V	/FD (N	ot assign	ned to Incident)			X	
			6. Trans	portation	ı						
Name		Address					Phone			Parame Yes	dics No
Bladen County EMS		1 Industrial Driv	ve Elizabethtov	vn, NC 28	337		911			X	
Cumberland County EMS		610 Gillespie St	reet Fayettevil	le, NC 283	301		911			X	
			B. Incident	Ambulan	ces						
Name		Location								Parame Yes	dics No
Bladen County EMS		White Oak VFD	(Not assigned	l to incide	ent)					x	
Cumberland County EMS		Stedman VFD	(Not assigned	l to incide	ent)					x	
Cumberland County EMS		QRV (Quick Res	ponse Vehicle	- Not assi	igned 1	o incide	ent)			x	
7. Hospitals											
Name	Address			Travel 1 Air (Fime Ground	i F	Phone	Helipa Yes	d No	Burr Yes	Center No
Bladen County Health Care		outh Poplar Street ethtown, NC 2833		8 min	15 m	in 9	910-862-5100	х			Х
Cape Fear Valley Hospital	1638 Owen Drive Fayetteville, NC 28304			10 min	30 m	in 9	910-615-4000	х			Х
UNC Chapel Hill Burn Center & Level 1 Trau	101 Manning Drive rauma Chapel Hill, NC			1.0 hr	1.45	hr 9	19-966-3693	Х		Х	
New Hanover Memorial 2243 S. 17 St. Wilmington		on, NC	45 min	1.5 h	rs 9	910-343-7000	Х			Х	
		8.	Medical Emer	gency Pro	cedur	es					
See Attached.											
Prepared by: Tom White So	DF2			10. Rev Tom W		-					

Emergency Medical Procedures

DO NOT use patients name or call sign during emergency. (Only Nature Of Injury, Number Of Injured, & Minor Or Critical)

*****FOR LIFE THREATENING MEDICAL EMERGENCIES*****

Step 1. Will announce "All units Hold Traffic for Medical Emergency" and notify Division Sup. Of Location (road intersection, GPS Coordinates) / Nature Of Injury Or illness / Number Of Injured Or ill / Patients Location / Contact Person / REFER TO IRPG PG. 42 (Airway, Breathing, Circulation) patient assessment Emergancy communications will operate on Channel 11, if field personnel need to contact Simmons communications they will use Viper radio Channel Charlie 1

Step 2. Division Supervisor – Will Relay The Following Information to Ops Section Chief or <u>call 911</u> <u>direct on Viper Radio channel Charlie 1</u>

Location (road intersection, GPS Coordinates) / Nature Of Injury Or illness / Number Of Injured Or illness / Contact Person /REFER TO IRPG PG. 42 for patient assessment (Airway, Breathing, Circulation)

- Step 3. Ops Section Chief/DIV SUP **Will Contact 911 Direct** or by **Viper Radio channel Charlie 1** and relay the information.
- Step 4. Ops Section Chief/DIV SUP Will advise Medical First Responders to Respond to the emergency on **Viper Radio channel Charlie 1**
- Step 5. Ops Section Chief/DIV SUP Will advise Communications to advise, Line SOF, SOF, IC of medical emergency.
- Step 6. Communications Will Then Contact Line Safety Officer, Safety Officer, and IC to advise them of The Medical Emergency
- Step 7. Line Safety Officer Will Take Command Of Medical Emergency Operations and Radio Along With the Ops Chief, Air Ops, And Safety Officer.
- Step 8. Line Safety Officer Will advise AOBD if and air ambulance will be reponding.
- Step 9. Division Supervisor & Patient Unit Leader Should Record Incident On 214 ASAP.

*****FOR NON-LIFE THREATENING EMERGENCIES*****

- **Step 1.** Patient Will Advise Unit Leader **Step 2.** Patient Will Receive Care **Step 3.** Unit Leader/Patient Will Advise Division Supervisor
- **Step 4.** Div. Sup/Unit Leader Will Document Incident On 214 **Step 5.** Div. Sup. /Patient's Unit Leader Will Advise The Medical Unit Leader and Safety Officer At The End Of Each Shift Of ANY Illness or Injury And Of ANY Medical Care Given. Fill out tick logs daily & turn in as needed.

****NIGHT SHIFT****

Division Sup. Contact EOC Direct by 911 **Viper Radio channel Charlie 1** and provide the following Info: Nature Of Injury Or illness / Number Of Injured Or ill / Patients Location

 Record on 214 ASAP and contact by phone SOF2 Tom White910-334-2588, SOF2 Mike Kretzschmar 828-413-2588/Logistics Chief Neil Barrow 252-560-6478

AIR OPER	ATIC	AIR OPERATIONS SUMMARY		PARED E	3Y: Hugl	PREPARED BY: Hugh Carson, AOBD			PREPA	PREPARED DATE/TIME: 7/25/2011 1800	ME: 7/25/20	11 1800
1. INCIDENT NAME Simmons Rd / J	T NA	I. INCIDENT NAME Simmons Rd / Juniper Rd		PERATIO	NAL PE	2. OPERATIONAL PERIOD DATE: 7/26/2011	011		SUNRISE: 0620 OPS.PERIOD S	SUNRISE: <i>0620</i> OPS.PERIOD START: 0600	0,	SUNSET: 2022 OPS.PERIOD END: 2100
3. REMARKS Establish p SQUAWK 1 HAZARDS: aircraft See Airspace de ORDERING TACTICAL SIMMONS i	(Safety oositi	3. REMARKS (Safety Notes, Hazards, Air Operations Special Equipment, etc.) Establish positive communications with assigned ground contacts SQUAWK 1255; ensure warning lights are on. HAZARDS: Thunderstorms!! Power Lines; non-participating military o aircraft See Block 5 for low level, high-hazard DOD A/C within SUA or o Airspace de-confliction performed, and continues to be performed daily. ORDERING: ATGS, IR, and Recon: To AOBD on C-2 or Cell 970-778 TACTICAL HELICS direct on Viper C-2 or A/G to Turnbull Helibase SIMMONS and Wallace Airport/Helibase for JUNIPER. Helibases n follow-up FYI call to AOBD on cell 970-778-7078 or Viper C-2.	operations ations \(\text{ations} \) ag light \(\text{Power L} \) H, high-\(\text{ed}, \text{and} \) acon: \(T \) Viper \(C \) rrt/Helik \(\text{rell } \) \(\text{cell } \) 97	with assign with assign sare on. Lines; non nazard DC continues o AOBD continues o AOBD continues o AOBD continues or A/G vase for J vo-778-70	ned ground groun	3. REMARKS (Safety Notes, Hazards, Air Operations Special Equipment, etc.) Establish positive communications with assigned ground contacts SQUAWK 1255; ensure warning lights are on. HAZARDS: Thunderstorms!! Power Lines; non-participating military or civilian aircraft See Block 5 for low level, high-hazard DOD A/C within SUA or on MTRs. Airspace de-confliction performed, and continues to be performed daily. ORDERING: ATGS, IR, and Recon: To AOBD on C-2 or Cell 970-778-7078. TACTICAL HELICS direct on Viper C-2 or A/G to Turnbull Helibase for SIMMONS and Wallace Airport/Helibase for JUNIPER. Helibases make follow-up FYI call to AOBD on cell 970-778-7078 or Viper C-2.		4. MEDEVAC A/C: Air Link @ New Medical Center – 282-5465 FAX: 9 Serves Pender C UNC Carolina Ai Fear Valley Hosp 800-247-6264 F/R 966-5466 Serves	4. MEDEVAC A/C: Air Link @ New Hanover Regional Medical Center –Wilmington 800- 282-5465 FAX: 910-815-5005 Serves Pender County UNC Carolina Air Care @ Cape Fear Valley Hospital – Fayetteville 800-247-6264 FAX CAROL @ 919- 966-5466 Serves Bladen County	- al - 61	5. TFR: Juniper Road (FDC 1/2447) 30 5 NAUTICAL MILE RADIUS OF 343111N/0774101W OR THE W //ILM VORTAC 50 DEGREE RA NAUTICAL MILES AT AND BEL MSL VR-84 transects west ed SSE→NNW direction NEW REDUCED TFR: Simm 1/7072) 3000' MSL. Polygonal in pilot map) VR-83 transects cen SW→NE direction	5. TFR: Juniper Road (FDC 1/2447) 3000' MSL (A-26): 5 NAUTICAL MILE RADIUS OF 343111N/0774101W OR THE WILMINGTON //LM/ VORTAC 50 DEGREE RADIAL AT 13.8 NAUTICAL MILES AT AND BELOW 3000 FEET MSL VR-84 transects west edge of fire SSE→NNW direction NEW REDUCED TFR: Simmons Road (FDC 1/7072) 3000' MSL. Polygonal in shape (see pilot map) VR-83 transects center of fire in SW→NE direction
						AVIATION LOCATIONS	N LOCA	TIONS				
• Live Oak Helis	k Heli	ispot Near Simm	nons Rd	l Briefing/S	Staging (5	Live Oak Helispot Near Simmons Rd Briefing/Staging (Simmons Rd Fire) 34 50.003'N	50.003'N	W W	Wildlife Depot Helispot (Juniper Rd Fire) N34 33.11' x W77 48.66'	ot (Juniper Rd F	ire) N34 33.1 7 94'	1' x W77 48.66'
Turnbull Mill Pon Elizabeth	I Heli d Dip htow	Mill Pond Dip Site (Simmons Rd Fire) 34 41.20'N x 078 34.19'W Mill Pond Dip Site ((Simmons Rd Fire) 34°51.778'N x 078°43.740'W Elizabethtown Airport (Brown Field) EYF 34 36.11'N x 078 34.76'W Kinston Airport (Stallings Field) ISO 35 19.89'N x 077 36.53'W	Rd Fire) Rd Fire refleigh) 34 41.20'N x 078 34.19'W) 34°51.778'N x 078°43.7 EYF 34 36.11'N x 078 34.7 35 19.89'N x 077 36.53'W	N × 078 34 78'N × 078 11'N × 078 × 077 36.	1.19'W 8°43.740'W 8 34.76'W 53'W		K K K K K K K K K K K K K K K K K K K	Wallace Airport (Henderson Field) ACZ N34 43.07' x W78 00.00' Wedge Helispot (Juniper Rd Fire) N34 28.007' x W77 39.757'	derson Field) AC	Z N34 43.07 4 28.007' × W	′×W78 00.00′ 77 39.757′
6. PERSONNEL	بر			Phone	7. FR	7. FREQUENCIES	MA		FM	8. FIXED WING Page Bases	⁴ Available/ Typ	8. FIXED WING # Available/ Type/ Make-Model/FAA N# / Bases
AOBD: Hugh Carson (0-116)	ו Cars	son (0-116)	970-77	970-778-7078	DECK	X		163.100		Air Tactical N1:	353L C-337 (Air Tactical N1353L C-337 (A-111) Elizabethtown
ATGS: Kevin Walsh (O-138) HEB2: Chris Sotherlund (A	Walk Soth	ATGS: Kevin Walsh (0-138) HEB2: Chris Sotherlund (A108.6)		239-248-0700 509-668-1592**	AIR/	AIR/AIR Primary (A-114) AIR/AIR Secondary/IA	122.750 122.925	; ; ;	0 ./T.:. 474 675 N T 494 0	Airport (EYF) w/ Kevin and Collin Mendenhall Motel: 910-862-8116	/ Kevin Walsh denhall Pilot (2-8116	Airport (EYF) w/ Kevin Walsh (ATGS - 239-248-0700) and Collin Mendenhall Pilot (Cell: 217-246-1096 / Motel: 910-862-8116
CL215 Mgr: Keith Kiedel Kinston Operations (R1 OPS) Pender Zone Dispatch	Keith ∍ratio ∍ Disp	Kiedel ns (R1 OPS) aatch	218-8, 252-52 910-25	218-820-1430 252-520-2402 X227 910-259-4034		JUNIPER AIR/GROUND		Tx/Rx: 1	TX/RX: 164.150 N No tone		lane based @	NCFS Recon Plane based @ Kinston ISO (each morning ATGS to check on which plane(s) are on
			** Inter covera - if no contact	** Intermittent coverage @ Turnbull – if no answer, contact on Viper C-2	bull Black New C-2 Cher	MILITARY AIRSPACE Blackburn Range Control New River Arrival Cherry Pt	119.500 124.850 132.475	Larry Trump, S Mgr: 919-722-, Wkends/After I 722-1973 (CP)	Larry Trump, S-J AFB A/S Mgr: 919-722-2672 Wkends/After Hours: 919- 722-1973 (CP)	-duty) T-266 CL-215 @ Kinston A-105 2 SEATs with LEAD for IA @ Kii	@ Kinston A-1 EAD for IA @	auty) T-266 CL-215 @ Kinston A-105 2 SEATs with LEAD for IA @ Kinston 1000-1800
9. HELICOPTE	ERS (L	9. HELICOPTERS (Use Additional Sheets As Necessary)	ets As Ne	cessary)	_							
FAA N#	≱	Make/Model He	Helibase	On Duty	Avail	MANAGER	FAA N#	λ 1 #N	Y Make/Model	Helibase On Duty	ıty Avail	Manager
161KA A-108	_	K-MAX Tu	Turnbull	0800	0830	Billy Turner (A-108.8)	699RH (A-115)	1 5)	K-MAX	Wallace 0800 Airport	0830	Al Driesbach (0-137) 805-479-1837
97PM A-103	က	Bell 206-L4 Tu	Turnbull	0730	0800	Bill Carothers (O-111) 828-273-4327						

Simmons Road Demob Procedures

- ➤ Demob list will be posted on the Information board at the Live Oak Staging Area and the Simmons Road ICP with Demob (Travel) Dates. This is your actual demob date and not your last work day that is listed in the IAP.
- Check-out will start with vehicle inspections at the Live Oak Staging Area. Ground Support will complete vehicle post inspections. Pink and Yellow copies of the vehicle inspection form will be given to the resource demobing. The only exception to this will be post inspections for heavy equipment which will be completed at Bladen Lakes State Forest.
- Resources will then come to the Simmons Road ICP to complete the demob process. Resources should first go the Demob Unit Leader to get there Demobilization Checkout form (ISC-221). The Demob Unit Leader will sign off for ground support once the Pink and Yellow copies of the vehicle inspections are presented.
- Resources will then proceed through the designated units for signatures and return to the Demob Unit Leader once all signatures are received.
- Demob at the ICP will start in the mornings at 0830 hours.

Trigger Points for the Simmons Road Fire Evacuation Plan

ACTION:

If any of the following Trigger Points are reached, contact OSC Walker who will activate the Simmons Road Evacuation Plan

1. Turnbull Road, Squatting Bear Road, and Avery Road - Cumberland County.

Should the fire escape containment lines and become established moving to the north from Divisions N, O, P.

2. Turnbull Road, AB Smith Road, and/or NC Highway 53 - Cumberland County.

Should the fire escape and become established from B11 moving to the north on Divisions P and S.

3. Tom Burns Road and/or NC Highway 53 – Cumberland County

Should the fire escape containment lines and become established moving to the north from Divisions B and J.

4. Simmons Road, Gilbert Edge, Live Oak Church Road, Neighbor Road, and/or Frank Smith Road- Bladen County.

Should the fire escape and become established and moving to the south near Simmons Road and Frank Smith Roads on Divisions A, G, and F.

Incident Personnel

At NC Baptist Men our vision is "sharing God's love with hurting people through word and deed". There are 14 different ministries of NC Baptist Men, of which Disaster Relief Services is one. The purpose of NC Baptist Men's Disaster Relief Ministry is to relieve human suffering caused by disasters by providing among other things: hot meals, debris removal, child care and family assistance.

We work with various disaster organizations in order to achieve this goal: American Red Cross, The Salvation Army, NC Emergency Management, and a variety of groups.

This year they have been working hard here in North Carolina and Massachusetts with several tornadoes this spring, floods in Vermont just to name a few.

The N.C. Baptist Men organization is here serving you by making sure you have clean fresh cloths and a word of encouragement. They are providing this service free of charge to you and the State of North Carolina. Be sure to go by and say thanks to them and offer them a word of encouragement.

When you return home, if you feel like helping them with what they do for us and others, here's how:

DONATIONS CAN BE MADE TO:

NC BAPTIST MEN

P.O. BOX 1107

CARY, N.C. 27512

OR ONLINE AT **baptistsonmission.org**

SIMMONS ROAD FIRE CONTACT LIST*** July 26, 2011

Name	Position	Phone
COMMAND	T OBJETOR	<u> </u>
Brandon, Dan	ICT2	704-616-2252
Huffman, Mike	LOF2	919-218-9060
Miller, Roger	IOF2	828-499-1911
White, Tom	SOF2	910-334-0029
Kretzschmar, Mike	SOF2	828-413-2588
,	17 -	
AGENCY ADMINI	STRATORS	
Pate, Greg	NCDFR	252-560-5018
AGENCY REPRES	ENTATIVES	
Kinlaw, Bradley	Bladen Co. EM	910-874-2500
Hall, John	Bladen Co. EM	910-876-3100
Mitchell, Tim	Cumberland Co. EM	910-818-6469
Freeman, Shane	NC State Parks	910-876-1389
German, Garett	Brushy Creek Nat. Area	910-874-0059
Stein, Doug	Progress Energy	910-742-5230
Smith, Spencer	Progress Energy	910-512-5664
Manwaring, Robert	San Dimas Tech Ctr	626-224-0123
	Smoke Exposure Study	
PLANS		
Hicks, Greg	PSC2	919-545-4501
Bledsoe, Gail	RESL	919-613-0762
Bost, Mark	SITL	919-545-4499
Paris, Dakota	DOCL	336-978-1765
Ludlum, Scott	FBAN	252-903-8007
McBryde, John	FOBS	919-698-2457
Palmer, Kelli	DMOB	828-292-2950
FINANCE		
Roach, Don	FSC2	919-218-4554
Faustini, Louise	PA	910-874-5348
Carnett, Chasity	PA	910-874-4984
Plummer, Beth	COST	704-616-0747
Newsome, Darlene	EQTR	252-286-6062
Kinghorn, Jennifer	TIME	919-601-3861
James, Tom	CTSP	919-218-9432

Simmons Rd Fire ICP Address:

Bladen Lakes Primary School 9554 Johnsontown Rd, Elizabethtown NC 28337

Name	Position	Phone
OPERATIONS		
Hardison, Mike	OSC2 (Lead/Planning)	910-770-0810
Walker, David	OSC2(Field)	828-231-4095
Little, Don	DIVS (N,O)	704-438-1074
Wahlers, Dennis	DIVS (J)	828-244-9339
Poole, David	DIVS(A,B,D,E,F)	704-647-1020
Coley, Glen	DIVS (P,S,T)	336-312-4035
AIR OPERATIONS		
Carson, Hugh	AOBD	970-778-7078
Walsh, Kevin	ATGS	239-248-0700
Reidell, Keith	CL-215 THSP	218-244-9882
Driesbach, Al	HEB2-Wallace	805-479-1837
Sutherland, Chris	HEB2-Turnball	509-668-1592
Carothers, Bill	HMGB	828-273-4327
LOGISTICS		
Barrow, Neil	LSC2	252-560-6478
Pittman, Kevin	SPUL	919-218-7732
Fay, Susan	ORDM	919-548-5837
Bodenhamer, Sam	COML	828-230-9008
Welker, Eric	RADO	336-239-6834
Creech, Robert	FACL / FDUL	910-640-7859
Vaninwegen, Richard	MEDL	423-754-6457
Harper, Jesse	GSUL	252-526-1473
Bell, Gavin	MECH	704-813-9127
Roy Reyes	MECH	252-229-1682
Jonathan Rosecrans	MECH	919-218-6346
Chris Ward	MECH	910-770-2986
Honeycutt, Ricky	EQPM	828-450-2665

ICP Phones

Information/Safety	910-588-4971
Operations	910-588-4714
Communications	910-588-4699
ICP Fax	910-588-4211
Supply	910-588-4485
Medical	910-588-4483
Plans	910-588-4034
Finance	910-588-4796
Conf/Planning Room	910-588-4751

*** NOTE : Cell phone coverage over the Fire Perimeter is very poor to non-existent.



0.25 0.5

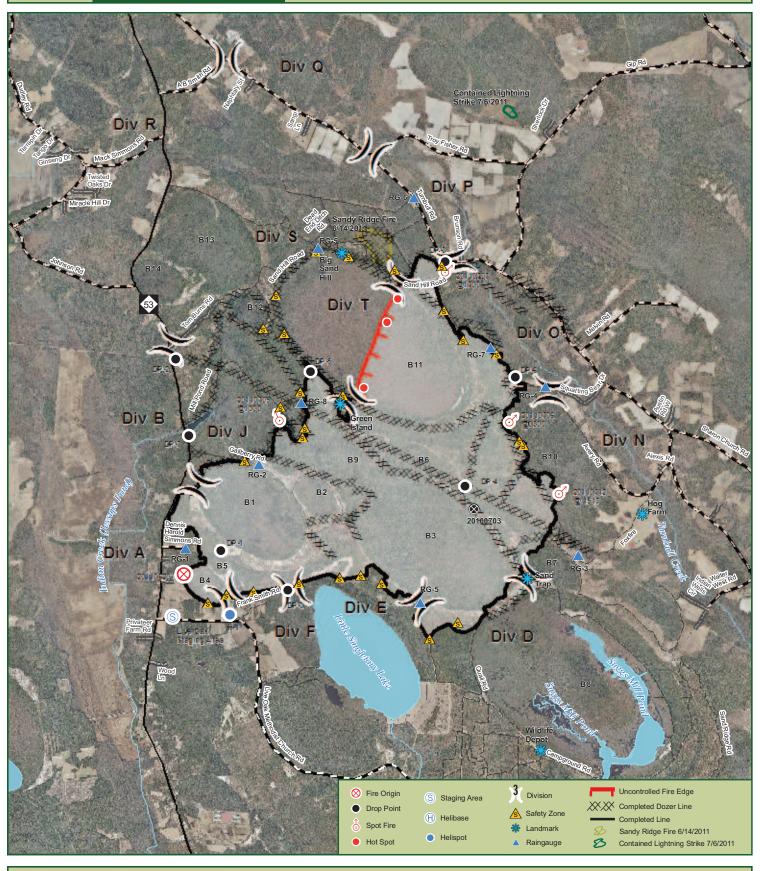
1.5

IAP Map

Simmons Road Fire NC-NCS-11-009-049 Approximate Acres: 5,632

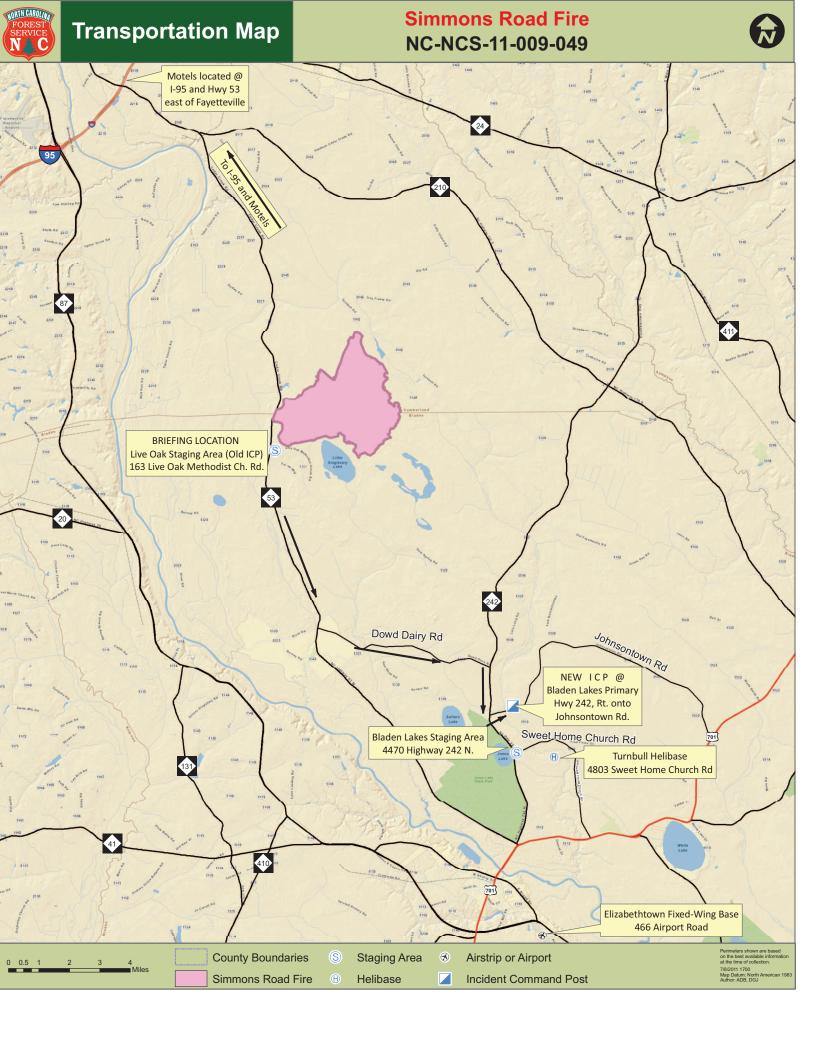


July 26, 2011 0700



3 ■ Miles

2.5



UNIT LOG		1. Incident Name	2. Date Prepared	3. Time Prepared	
4. Unit Name/Designators		5. Unit Leader (Name and Position)		6. Operational Period	
7. Personnel Roster Assigned					
Name		ICS Position		Home Base	
8.		Activity Log			
Time		, 3	Major Events		
9. Prepared by (Name and Position)					

UNIT LOG (ICS 214)

(continuation):				
Date/Time	Notable Activities			
9. Prepared by (Name and Position)				