

Drop PointDP-35



S




Helispot





#### Mobile Weather Unit







# Staging Area

(H) Helibase



#### +++++x+x Completed Dozer Line

#### Completed Line



----- Hand Line





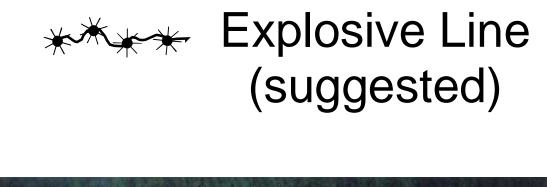






Escape Route (suggested)







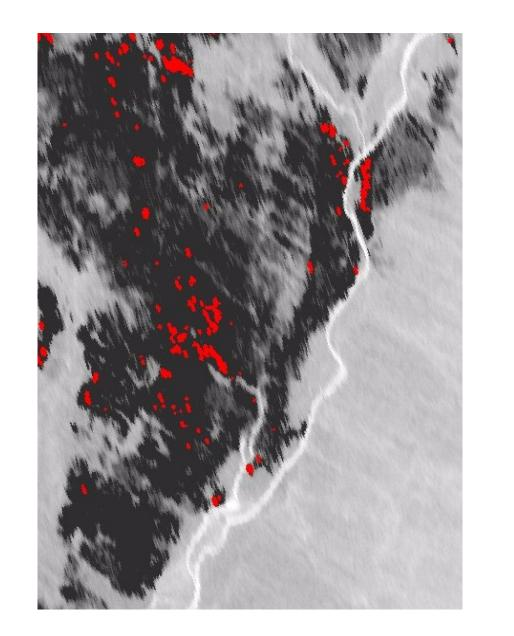




### B Incident Base



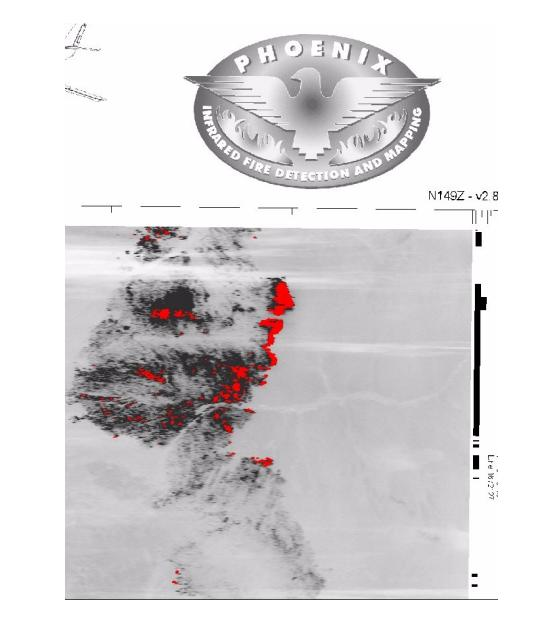
© Camp



Hot Spot



Spot Fire



#### Uncontrolled Fire Edge



## Water Source



------ Heat Line (IRIN)





ICS Symbols Illustrations









October 22, 2004

All images are believed to be in the Public Domain. Any errors are unitentional.