Harvey Team 3-Jefferson County Operations

1149 Pearl Street, Beaumont, TX 77701



Incident Action Plan

Monday September 4, 2017

Day Shift: 0700 - 2100

Night Shift: 1800 – 0800









INCI	DEMI ODJEC	711VES (ICS 202)		2 of 18
1. Incident Name:	2. Operational Peri	od: 0700-2100			
HARVEY TEAM 3-JEFFERSON COUNTY	Date/Time Fro	m:	Date	/Time To:	
OPERATIONS	09/04/2017 07	00 MON	09/04/	/2017 2100	MON
3. Objective(s):					
Provide for safety of public, team and all responders while	conducting Hurrican	e Harvey response efforts	S.		
Provide support and assistance to Jefferson County for lo Hurricane Harvey operational area.	gistical needs of life s	sustainability (food, water	& facilities) for th	ie PODs and sh	elters within the
3. Provide timely and accurate information / situation reports	to Texas A&M Fores	st Service on a daily basis			
4. Operational Period Command Emphasis:					
Continue to assist Jefferson County with logistical needs foll	owing Hurricane Han	vey.			
General Situational Awareness:					
Stay Clear of flood waters if possible.					
Maintain personal hygiene. Maintain situation awareness.					
Maintain oldadon analonoso.					
5. Site Safety Plan Required? Yes No X					
Approved Site Safety Plan(s) Located at:					
6. Incident Action Plan (the items checked below are in		nt Action Plan):			
ICS 202 X ICS 207		ther Attachments:			
	_	_	NTV EACT QU	CCT	
	X	_	VIII FACT SH	<u>== 1</u>	
	X	<u> </u>			
ICS 205 X Map/Chart	L	┧			
	urrents				
X ICS 206					
7. Prepared by: DRAKE CARROLL Position	n/Title: RESL (T)		Signature:		
8. Approved by Incident Commander: Name:	JONATHAN CALO		Signature:		
ICS 202 IAP P		•)9/03/2017 1430	

1. Incident Name:		2. Operationa	l Period: 0	7700-2100		
HARVEY TEAM	3-JEFFERSON	Date/Tim 09/04/20		MON	Date/Time To: 09/04/2017 2100	MON
3. Incident Command	ler(s) and Command St	aff:				
IC/L	JONATHAN CAL JUDGE JEFF BF					
DEPU ⁻	MIKE BOZZO					
SAFETY OFFICE	CARY ERICKSO		EKS (T)			
INFORMATIC OFFICE	BRAD BRAMLET					
LIAISON OFFICE	R MIKE SHEALY (,				
4. Agency/Organizati	on Representative(s):					
Agency/Organization	Name					
JEFFERSON C SHERIFF OFFIC		STEPHENS				
JEFFERSON COUNT	oc or table of the	N				
TEXAS NATIONA	RD OF WITH WILL WE					
TEXAS A&M FORES		LAEFER 				
5. Planning Section:						
CHIE	F SCOTT PHILLIPS MIKE KIRKPATRCK					
RESOURCES UN	DRAKE CARROLL (T)					
SITUATION UN	SITUATION UNIT JAMES DOUGLAS (T)					
6. Logistics Section:						
CHIE	EF LLOYD MITCHE DEB CLARKE	LL				
COMMUNICATION UN	MIKE THOMAS	(T)				
7. Operations Section	ո։					
OPS SECTION CHIE	PETE STUCKEY	(T)				
DIVISION/GROU	JP DISTRIBUTION GROUP	MICHAEL MC	GILL (T)			
DIVISION/GROU	GROUP (LOT 1)	JEFF RIGGIN	(T)			
DIVISION/GROU		ERIC WEST (1 SHAWN FELD	· ·			
8. Finance/Administr						
CHIE	F CATHY NORDEI					
9. Prepared By: Na	ne: DRAKE CARROLL		Position/Title	: RESL (T)	Signature:	
ICS 203 IAF	Page		Date/Time:	09/03/2017 1327		

4 Incident Name			1 3					4 01 10	
1. Incident Name:				3.		<u> </u>			
HARVEY TEAM 3-JEF	FERSON COU	INTY OPERAT	TIONS	Br	anch:		Division/Group:		
2. Operational Period:				DISTRIE	BUTION				
Date/Time From:	ate/Time From: Date/Time To:						GROUP		
09/04/2017 0700	MON	09/04/2017 21	00 MC	NC					
4.			Operations P	ersonnel					
OPERATIONS C	HIEF PETE STUC	CKEY (T)		DIVISION/GR	OUP SUPER	/ISOR N	IICHAEL MCGIL	L (T)	
						-+			
5.		Reso	ources Assigne	ed this Period					
Strike Team / Tas	sk Force /	Т			Number	Ι			
Resource Des	ignator	LWD	L	_eader	Persons	Drop	Off PT./Time	Pick Up PT./Time	
REDCROSS			DAVID BRU	CE	1	EOC/		EOC/	
COUNTY PODS			SEE BELOW	V	5	EOC/		EOC/	
NIGHT OPS			MICHAEL W	EEKS	1	EOC/18	300	EOC/0800	
6. Control Operations/Work	Assignments:		1		l	<u> </u>		L	
*Communications = Cell Phor • Trip Hazards – Uneven pave • See Safety Message State PODs: *State operate • Cheek - Kenneth Minkins Pct 4 Service Center 7467 Boyt Road Beaumont, TX 77713 • Hamshire - Justin Chesson Fire Station 12393 2nd Street Hamshire, TX 77622 • China - Pastor Ben Taylor First Baptist Church 607 N Broadway China, TX 77613 • LeBelle / Fanette - Jeremy 18746 FM 365 Beaumont TX, 77705 County PODs: - Bevil Oaks - Chris Gonzale	ement, sidewalks, of PODs should or (AC)	rder directly thro TIVE: 1000 - 2200 ACTIVE: 0900 - 17 office: [409452]	700) 700) 醉斯 (ACTIVE: (0900 - 1700)					
8.		Divisio	n/Group Comr	munication S	ummary				
3. Function	Channel	Divisio RX Frequence	Ī	munication S	ummary TX Frequer	ncy N/W	TX Tone/NA	C Mode	
Function	Channel		Ī		T .	ncy N/W	TX Tone/NA	C Mode	
Function	Channel		Ī		T .	ncy N/W	TX Tone/NA	C Mode	
	Channel		Ī		T .	ncy N/W	TX Tone/NA	C Mode	
Function COMMAND FACTICAL LOGISTICS	Channel		Ī		T .	ncy N/W	TX Tone/NA	C Mode	
Function COMMAND TACTICAL		RX Frequenc	Ī	RX Tone/NAC	TX Frequei		TX Tone/NA	C Mode	

					•			•	0 01 10
1. Incident Name:					3.				
HARVEY TEAM 3-JEFFER	RSON COUNTY	OPERAT	IONS		Branci	h:		Division/Group	:
2. Operational Period: 0700-2100								STAGIN	G AREA
Date/Time From: Date/Time To:						GROUP	_		
	09/04/2017 0700 MON 09/04/2017 2100 MON								(
4.			Operations Pe						
OPERATIONS CHIEF	PETE STUCKEY	(T)	[]	DIVISIO	ON/GROU	P SUPERV	/ISOR	JEFF RIGGIN (T)	
5.		Reso	urces Assigne	d this l	Period		<u>'</u>		
Strike Team / Task For Resource Designa		LWD	L	eader		Number Persons	Dro	p Off PT./Time	Pick Up PT./Time
TEXAS NATIONAL GUARD			SSG SERGIO	O CALL	ES	7	LOT 1	I	LOT 1/
6. Control Operations/Work Ass	ignments:								
 Receive shipments of commodities. Track & Report inventory and burn rates of commodities. Coordinate pick-up of commodities for use at VFDs / shelters / and other areas of need. Coordinate the loading / unloading of supplies in staging area. Control access to Lot 1. 									
7. Special Instructions:									
Communications = Cell Phone									
 Trip Hazards – Uneven pavement, sidewalks, and curbing See Safety Message 									
8.		Division	/Group Comm	nunicat	ion Sumn	nary			
Function	Channel F	RX Frequency		X Tone	Т	ΓX Frequer	ncy N/V	V TX Tone/NAC	Mode
COMMAND		- 4-30.09		. 56	-	4001	-, •		
TACTICAL									
LOGISTICS									
AIR TO GROUND									
9. Prepared By (Resource Unit L	eader)	Appro	ved By (Plann	ing Se	ction Chie	ef)		Date	Time
DRAKE CARROLL SCOTT PHILLIPS								09/03/2017	1520

		131011/6	Joup				103 204		<i>)</i>	6 of 1	8
1. Incident Name:						3.					
HARVEY TEAM 3-JEFFE	RSON COU	INTY OPE	ERATIO	ONS		Bran	ch:		Division/Grou	p:	
2. Operational Period: 0700-2100									\/ED 05	0115	
Date/Time From: 09/04/2017 0700 MC	N N	Date/Time To: 09/04/2017 2100 MON							VFD GR	OUP	
4.			0	perations	Personn	el					
OPERATIONS CHIE	PETE STUC	CKEY (T)			DIVISION	ON/GRO	UP SUPER\	/ISOR	ERIC WEST (T) SHAWN FELDNE	R (T)	
5.			Resour	ces Assigr	ned this	Period			<u> </u>		
Strike Team / Task F Resource Designa		L	WD		Leader		Number Persons	Dr	op Off PT./Time	Pick Up PT./Tim	ne
BEVIL OAKS EOC / VFD COMMA	AND			CHRIS GO	NZALES	/ DAN	2	BEVI	L OAKS/	BEVIL OAKS/	
CHINA / NOME VFD COMMAND			١,	FLOWERS JODY HER SANDERS	REA / D	OUG	2	CHIN	A / NOME/	CHINA / NOME /	
LABELLE / FANNETT VFD COMI	MAND			JEREMY H	ANSEN		1	LABE	LLE / FANNETT/	LABELLE / FANNE	TT/
HAMSHIRE VFD COMMAND			<u> </u>	JUSTIN CH	IESSON		1	HAM	SHIRE/	HAMSHIRE/	
- Communicate commodity order 7. Special Instructions: * Communications = Cell Phone* • See Safety Message VFDs: - Bevil Oaks EOC/VFD Command 11550 River Oak, Beaumont, TX - China / Nome VFD Command 133 Texas Avenue, China, TX - Labelle / Fannett VFD Command 12880 FM 365, Beaumont, TX - Hamshire VFD Command (Jet) 12393 2nd Street, Hamshire, TX	nd (Jefferson (Jefferson Co and (Jefferson	County ED # County ES y ESD # 4) -	S #1) - C #3) - Jody SD #4) - J - Justin C	Chris Gonza. y Herre à PA Jeremy Han Chesson [40	les ******* 39 ***52** sen ***** 99-782-0	205] / Do	ug Sanders	-	-		_
8.		D	ivision/C	Group Com	munica	tion Sum	mary				
Function COMMAND	Channel	RX Free	quency N	1/W	RX Tone	e/NAC	TX Frequer	ncy N/	W TX Tone/NA	C Mode	
TACTICAL		+									
LOGISTICS											
AIR TO GROUND											
9. Prepared By (Resource Unit I	_eader)		Approve	ed By (Plar	nning Se	ction Ch	ief)		Date	Time	
DRAKE CARROLL SCOTT PHILLIPS					3				09/03/2017	1327	

SAFETY MESSAGE

Incident:

Harvey Team 3 – Jefferson County Operations

Date: 9/4/2017 Time: 0700-2100

Major Hazard and Risks:

- > Vehicle Traffic
- > Contamination(Flood Waters) and Personal Hygiene
- > Heat, Humidity, and Sun Related Risks
- > Public
- > Thunder Storms

Narrative:

- Take time and drive at a safe speed. Also, keep vehicles on paved surfaces. The ground is very soft and may not hold vehicle up. More and more traffic is on road. Take precautions when parking, turning around, and working on roads.
- Avoid direct skin contact with contaminated water to prevent possible illness or infections. Stay out of contaminated water if at all possible. If you must get in the water, wash as soon as possible after any contamination. If no water use Clorox wipes and antibacterial liquid. Avoid hand to mouth contact during field operations.
- Problems with heat and the sun can sneak up on you. Be sure to keep hydrated and use sunscreen and ware you cover (hat). Each of us is a field safety officer. Keep an eye on others and watch for signs of any heat /sun problems. Remember to drink three waters per one sports drink!
- > Do not take matter in your own hands, if you encounter disgruntled citizens notify Law Enforcement.
- > Thunderstorms can move quickly in affected area. Observe the 30 minute rule. If you hear thunder, lightning danger persist for 30 minutes after. Move to a designated area.
- Adhere to the 2 to 1 work/rest ratio
- ➤ Maintain Situation Awareness!

Kip W. Terry Michael Weeks Safety Officers

Medical Plan (ICS 206 WF)

1. Incident/Project Name:				2. Op	2. Operational Period: 0700-2100								
HARVEY TEAM 3-JEFFER OPERATIONS	SON	COUNTY		1		me From 017 0700					Time To: 2017 2100	MON	
	3. Ambulance Services												
Name	Complete			e Address				Phone & EMS Frequency		1	dvanced Lit Yes	fe Support (ALS)	
ACADIAN AMBULANCE		3720 CORLEY BEAUMONT, T					(409) 833-38	(409) 833-3800			Х		
				4. A	ir Amb	ulance \$	Services			•			
Name		Pr	none			Type of A	Aircraft			(Capability		
ACADIAN AIR		(281) 822-44	444					ALS					
AIR RESCUE		(866) 738-92	247					ALS					
					5. H	Hospitals	s						
Name	Co	S Datum - WG	dard					T				Level of Care	
Complete Address	l	ees Decimal M ° MM.MMM' N	-	Tra	avel Tir	ne	Phone	Helipad		Facility			
		MM.MMM' W -		Air	G	Ground			Yes	No			
ST. ELIZABETH	Lat:	:30° 5' 17.17"											
2830 CALDER ST BEAUMONT, TX	Long:	: -94° 7' 55.68"		17		45	(409) 892-7	171	Х		TF	RAMA LEVEL 3	
·	VHF:												
UTMB HOSPITAL	Lat:	:29° 18' 47.33"	'	40		125							
301 UNIVERSITY GALVESTON, TX	Long:	: -94° 46' 42.07	7"				(409) 722-10	011 X		TR	AUMA LEVEL1		
	VHF:	:											
THE MEDICAL CENTER OF SE	Lat:	29 56' 07.80"											
2555 JIMMY JOHNSON BLVD PORT ARTHUR, TX 77640	Long:	: -93 59' 21.46"	·	N/A		20	(409) 724-73	389	Х		TF	TRAMA LEVEL 4	
	VHF:	:			\perp								
				6. A	rea Loc	cation C	apability						
Branch Division/Group													
8. Prepared By (Medical Unit Le	ader)		9. Dat	e/Time		10. Re	viewed By (S	afety O	fficer)		1	1. Date/Time	
LLOYD MITCHELL 09/03/2			017 132	27	KIP TE	RRY				09	9/03/2017 2000		

Medical Plan (ICS 206 WF)

1. Incident/Project Name:		2. Operation	al Period: 0700-2100		
HARVEY TEAM 3-JEFFE OPERATIONS	RSON COUNTY	I	ne From: 017 0700 MON	Date/Time To 09/04/2017 21	
		6. Area Loc	ation Capability		
Branch Division/Group					
	EMS Responders & C	Capability:			
	Equipment Available	on Scene:			
	Medical Emergency C	Channel:			
	ETA for Ambulance to	Scene:			
	Air:				
	Ground:				
	Approved Helispot:				
	Lat:				
	Long:				
		7. Remote C	Camp Location(s)		
Name					
& Location					
	Point Of Contact:				
	EMS Responders & 0	Capability			
	Equipment Available	on Scene:			
	Medical Emergency	Channel:			
	ETA for Ambulance	Γο Scene:			
	Air:				
	Ground:				
	Approved Helispot:				
	Lat:				
	Long:				
8. Prepared By (Medical Unit L	_eader)	9. Date/Time	10. Reviewed By (Safety Office	er)	11. Date/Time
LLOYD MITCHELL		09/03/2017 1327	KIP TERRY		09/03/2017 2000

12. Medical Incident Procedures

FOR ALL MEDICAL EMERGENCIES: IDENTIFY ON SCENE INCIDENT COMMANDER BY NAME AND POSITION AND ANNOUNCE "MEDICAL EMERGENCY" TO INITIATE RESPONSE FROM IMT COMMUNICATIONS/DISPATCH.

Medical Incident Report

Use items one through nine to communicate situation to communications/dispatch.

1. CONTACT COMMUNICATIONS/DISPATCH

Ex: "Communications: Div. Alpha. Stand-by for Priority Medical Incident Report." (If life threatening, request designated frequency be cleared for emergency traffic.)

2. INCIDENT STATUS: Provide incident summary and command structure.

Nature of Injury/Illness	Describe the injury (Ex: Broken leg with bleeding)
Incident Name	Geographic Name + "Medical" (Ex: Trout Meadow Medical)
Incident Commander	Name of IC
Patient Care	Name of Care Provider (Ex: EMT Smith)

3. INITIAL PATIENT ASSESSMENT:

Complete this section for each patient. This is only a brief, initial assessment. Provide additional patient info after completing this 9 Line Report.

Number of Patients:	Male / Female	Age:	Weight:	
Conscious?	☐ YES	□ NO = MEDEVA	AC!	
Breathing?	☐ YES	□ NO = MEDEVA	AC!	
Mechanism of Injury: What caused the injury?				
Lat/Long (Datum WGS 84) Ex: N 40° 42.45' x W 123° 03.24'				

4. SEVERITY OF EMERGENCY, TRANSPORT PRIORITY

SEVERITY	TRANSPORT PRIORITY
☐ URGENT-RED Life threatening injury or illness. Ex: Unconscious, difficulty breathing, bleeding severely, 2 - 3 degree burns more than 4 palm sizes, heat stroke, disoriented.	Ambulance or MEDEVAC helicopter. Evacuation need is IMMEDIATE .
PRIORITY-YELLOW Serious Injury or illness. Ex: Significant trauma, not able to walk, 2 - 3 degree burns not more than 1-2 palm sizes.	Ambulance or consider air transport if at remote location. Evacuation may be DELAYED .
ROUTINE-GREEN Not a life threatening injury or illness. Ex: Sprains, strains, minor heat-related illness.	Non-Emergency. Evacuation considered Routine of Convenience.

5. TRANSPORT PLAN:

Air Transport: (Agency Aircraft Preferred)							
☐ Helispot ☐ Short-haul/Hoist ☐ Life Flight ☐ Other							
Ground Transport:							
☐ Self-Extract	☐ Carry-Out	☐ Ambulance	☐ Other				

6. ADDITIONAL RESOURCE/EQUIPMENT NEEDS:

☐ Paramedic/EMT(s)	☐ Crew(s)	☐ SKED/Backboard/C-Collar				
□ Burn Sheet(s) □ Oxygen □ Tra		☐ Trauma Bag				
☐ Medication(s) ☐ IV/Fluid(s) ☐ Cardiac Monitor/AED						
Other (i.e. splints, rope rescue, wheeled litter)						

7. COMMUNICATIONS:

Function	Channel Name/Number	Receive (Rx)	Tone/NAC *	Transmit (Tx)	Tone/NAC *
Ex: Command	Forest Rpt, Ch. 2	168.3250	110.9	171.4325	110.9
COMMAND					
AIR-TO-GRND					
TACTICAL					

^{*(}NAC for digital radio system)

8. EVACUATION LOCATION:

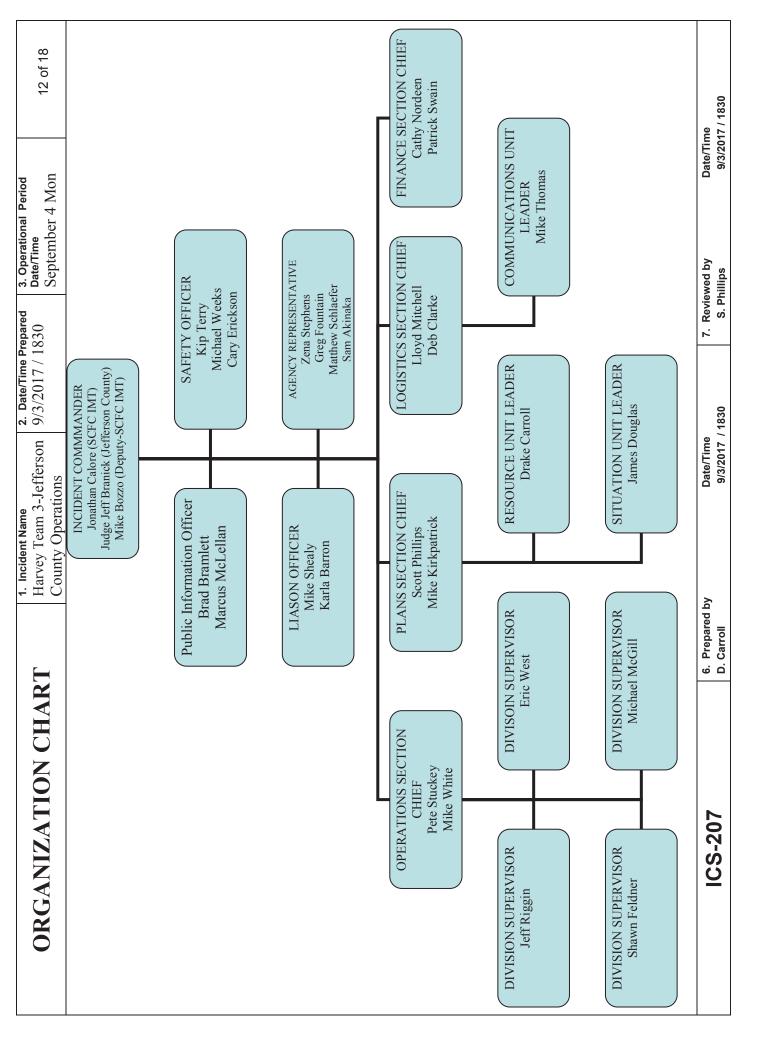
Lat/Long (Datum WGS 84) EX: N 40 42.45' x W 123 03.24'	
Patient's ETA to Evacuation Location:	
Helispot/Extraction Size and Hazards:	

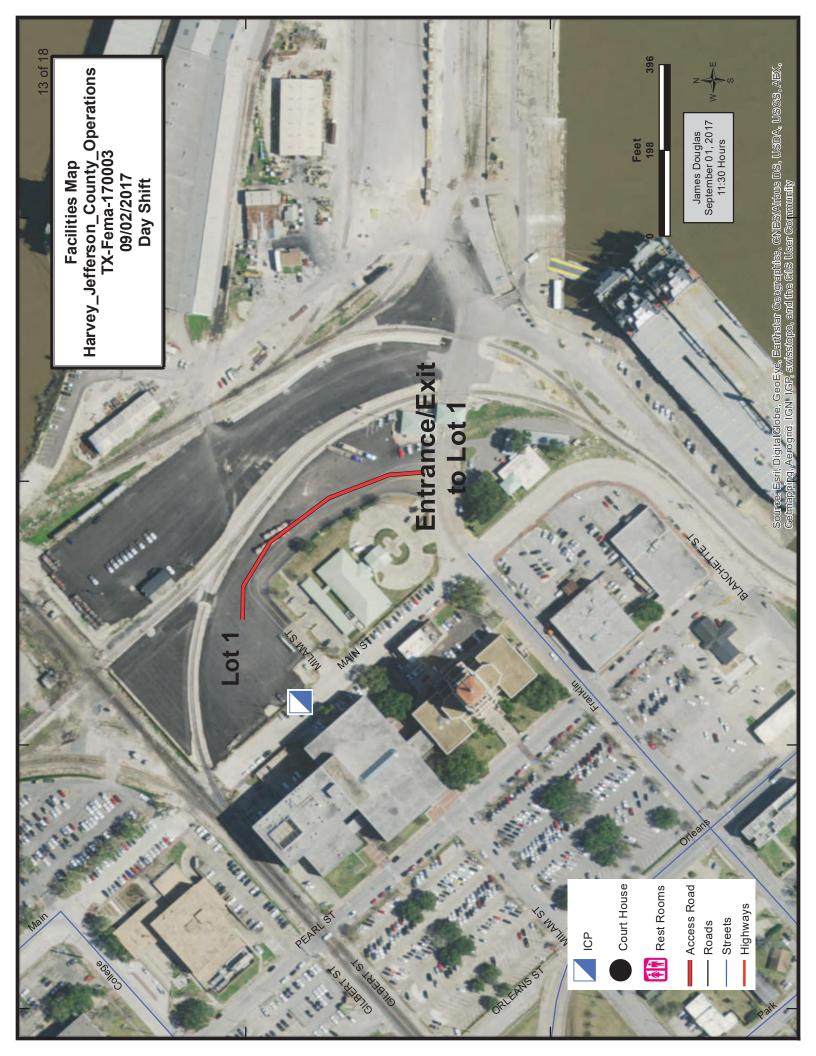
9. CONTINGENCY:

Considerations: If primary options fail, what actions can be implemented in conjunction with primary evacuation method? Be thinking ahead...

REMEMBER:

- Confirm ETA's of resources ordered
- Act according to your level of training
- Be Alert. Keep Calm. Think Clearly. Act Decisively.





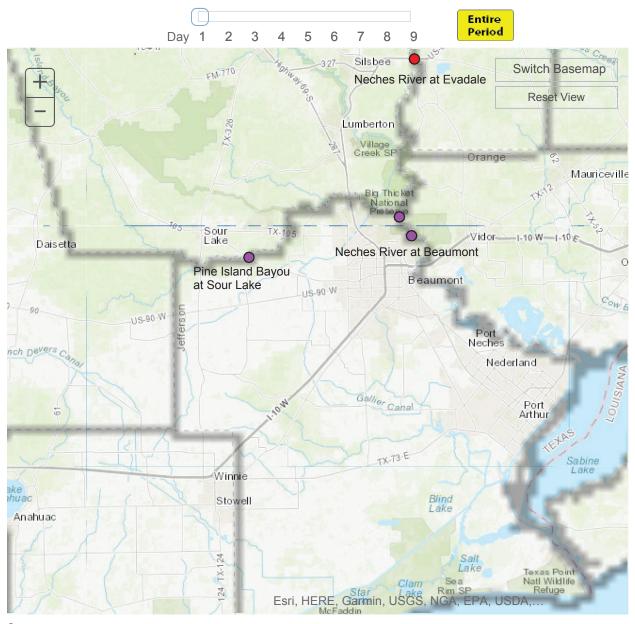
AHPS Forecast Gauge Map







Maximum Forecast Flood Category Through: 09/12/2017 23:07:46 UTC

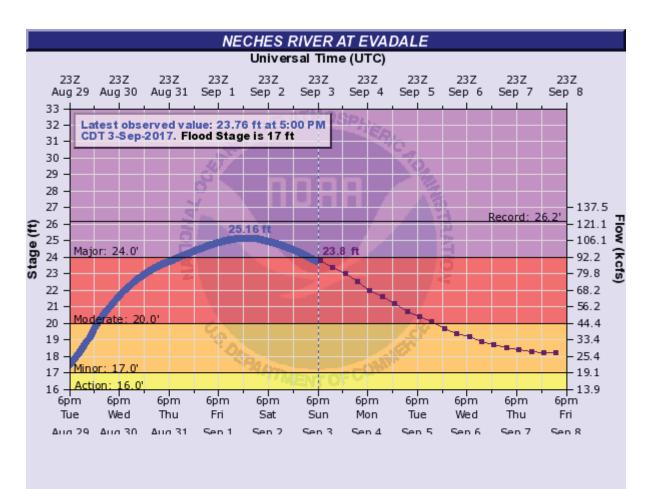


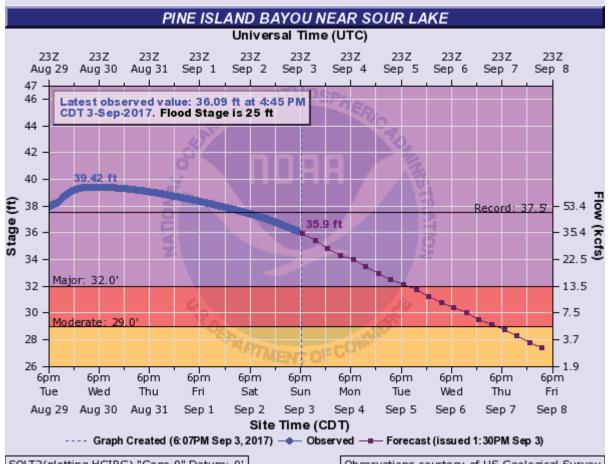
- O Probability and forecasts available
- ☐ Forecasts available

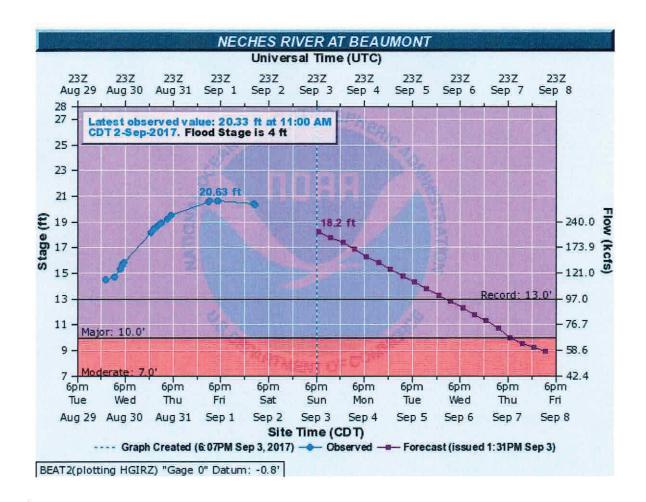
334 total gauges

Show all locations in flood (25)

13 Gauges: Major Flooding
5 Gauges: Moderate Flooding
7 Gauges: Minor Flooding
18 Gauges: Near Flood Stage
32 Gauges: No Flooding
3 Flood Category Not Defined
0 At or Below Low Water Threshold













Beaumont, TX 5 Day Weather

DAV		DESCRIPTION	HIGH / LOW	PRECIP	WIND	HUMIDITY
TONIGHT SEP 3	-	Mostly Clear	/71 [']	/10%	W 5 mph	86%
MON SEP 4	Mo	Partly Cloudy	89' 72'	/20%	ESE 6 mph	68%
TUE SEP 5	- 1/X	PM Thunderstorms	88 71	/ 40%	WNW 4 mph	71%
WED SEP 6	*	AM Thunderstorms	81 61	/ 40%	NNE 11 mph	67%
THU SEP 7	200	Partly Cloudy	82 60	10%	NNE 9 mph	50%
FRI SEP 8	謙	Sunny	81 61	10%	NNE 9 mph	53%







FACT SHEET

Jefferson County, Texas

September 2, 2017

Hurricane Harvey made landfall on Friday August 25th at 10 pm as a Category 4 hurricane. The South Carolina Forestry Commission's (SCFC) Type 3 Incident Management Team (IMT) was requested to provide support and assistance to Jefferson County for logistical needs of life sustainability (food, water, and facilities). The IMT is working under the jurisdiction of the Texas A&M Forest Service with Jefferson County officials.

FEMA Info:

https://www.fema.gov/hurricane-harvey

POD (Point of Distribution) Locations

Cheek-Pct 4 Service Center	Hamshire- Fire Station	China-First Baptist Church	Labelle Fannett Fire
7780 Boyt Road	12393 2nd Street	607 N Broadway	Station
Beaumont, Texas 77713	Hamshire, Texas 77622	China, Texas 777613	Wiggins Rd at FM 365

Shelter Locations

Grace Community Church	Hamshire First Baptist Church	Labelle Baptist Church	China City Hall	Elks Lodge
22044 Burrell-	25304 Hwy. 124	9400 FM 365	717 Broadway	11431 US-90
Wingate Road	Hamshire, TX 77622	Beaumont, TX 77705	China, TX 77613	Beaumont, TX 77713
Beaumont, TX 77705	Pastor Blaine McFarland 409-	Deann Swallow (409) 651-	Shirley or Renee, 409-	Teresa Belvins, 409-
Mike Parisi 409-550-	466-3237	0318	752-5403	540-2332
	Billy Kinsey, maintenance	Sony Hathaway 409-728-		Ella McGalshen 409-
5824	409-673-0707	2442		658-4280

Road Closures:

Hwy. 73east and west	Hwy. 365 east and west	Hwy. 69/287/96 north	
----------------------	------------------------	----------------------	--

More information on road closures can also be found at: https://drivetexas.org

Important information from Jefferson County officials:

When the water starts receding, and residents start to clean out homes and yards, county officials are asking to place all debris on the county road right of ways (shoulder) and not in the ditches. Anything placed in ditches will clog them up and make matters worse for any immediate rain events.

Contact Info:

Brad Bramlett-PIO

Email: <u>JeffersonCo.HarveyIMT@gmail.com</u>

Cell: (803) 940-2628

###

SCFC's Incident Management Team works regularly with various organizations on training events and real-world disasters helping them to apply the principles of the Incident Command System framework. ICS is now widely adopted as the most effective organizational structure for both emergency situations and planned events. The only Type 2 IMT in the state, the Forestry Commission's team is the most highly qualified in the state. The team is currently deployed as a Type3 IMT as an out of state deployment.

1. Incident Name	2. Operational Period (Date / Time) From: To:			UNIT LOG ICS 214-OS
3. Unit Name / Designators	FIOIII.	4. Unit Leader (Name and ICS Position)		100 214-00
5. Personnel Assigned NAME		ICS POSITION	HOME	DACE
IVAIVIL		ICS FOSITION	TIOWE	BAGE
6. Activity Log (Continue on Reverse)				
TIME	MAJOR EVENTS			
7. Prepared by:		Date / Time		