Harvey Team 3-Jefferson County Operations

1149 Pearl Street, Beaumont, TX 77701



Incident Action Plan

Wednesday September 5, 2017

Day Shift: 0700 - 2100

Night Shift: 1800 - 0800









INCI	DENI ODJEC	, IIVES (ICS 202)		2 of 24
1. Incident Name:	2. Operational Peri	od: 0700-2100		
HARVEY TEAM 3-JEFFERSON COUNTY	Date/Time Fro	m:	Date/Time To:	
OPERATIONS	09/06/2017 07	00 WED	09/06/2017 2100	WED
3. Objective(s):				
 Provide for safety of public, team and all responders while 	conducting Hurrican	e Harvey response efforts.		
Provide support and assistance to Jefferson County for lo Hurricane Harvey operational area.	gistical needs of life s	ustainability (food, water &	facilities) for the PODs and s	helters within the
3. Provide timely and accurate information / situation reports	to Texas A&M Fores	t Service on a daily basis.		
4. Operational Period Command Emphasis:				
Continue to assist Jefferson County with logistical needs and	d preliminary damage	assessments following Hu	ırricane Harvey.	
General Situational Awareness:				
Stay Clear of flood waters if possible.				
Maintain personal hygiene. Maintain situation awareness.				
Maintain Situation awareness.				
5. Site Safety Plan Required? Yes No 🗓				
5. Site Safety Plan Required? Yes No X Approved Site Safety Plan(s) Located at:				
6. Incident Action Plan (the items checked below are in				
X ICS 202 X ICS 207		ther Attachments:		
	_	_	TV FACT CHEFTS	
<u> </u>	<u>X</u>	_	IT FACT SHEETS	
▼ ICS 204 ☐ ICS 220	<u>X</u>] 103 2 14		
ICS 205 X Map/Chart	\ _			
	urrents	J		
X ICS 206				
7. Prepared by: DRAKE CARROLL Position	n/Title: RESL (T)		Signature:	
8. Approved by Incident Commander: Name:	JONATHAN CALO	RE	Signature:	
ICS 202 IAP P.			Date/Time: 09/05/2017 143	0

1. Incident Name:		2. Operationa	l Pariod: 0	700-2100	•	0 01 24
	4.0 IEEEEDOON	2. Operational Date/Tim		100-2100	Date/Time To:	
HARVEY TEAM	13-JEFFERSON	09/06/20		WED	09/06/2017 2100	WED
3 Incident Comma	ınder(s) and Command S		11 0700	WEB	00/00/2017 2100	WED
	C/UC JONATHAN CA					
	JUDGE JEFF B					
DEP	MIKE BOZZO					
	CER KIP TERRY					
0, 11 2 1 1 0 1 1 1	CARY ERICKS	ON				
INFORMAT	TION BRAD BRAMLE					
OFFI	CER MARCUS MCLI					
LIAISON OFFI	CER MIKE SHEALY	(T)				
	KARLA BARRO	N				
4. Agency/Organiza	ation Representative(s):					
Agency/Organizati	on Name					
JEFFERSON SHERIFF OFF		STEPHENS				
	EOC SILES I SSIVII	AIN				
TEXAS A&M FOR SER\		HLAEFER				
5. Planning Section						
CH	HIEF SCOTT PHILLII					
	MIKE KIRKPAT					
-	JNIT DRAKE CARRO	` '				
	JNIT JAMES DOUGL	_AS (T)				
6. Logistics Sectio						
Cł	HIEF LLOYD MITCHI DEB CLARKE	ΞLL				
COMMUNICATION		(T)				
	JNIT	` ,				
7. Operations Sect		\ <u>'</u>				
OPS SECTION C	HIEF PETE STUCKE MIKE WHITE	Y 				
DIVISION/GR	GROUP	MICHAEL MC	GILL (T)			
DIVISION/GR	GROUP (LOT 1)	DOUG MILLS				
DIVISION/GR		SHAWN FELD	`			
DIVISION/GR		ERIC WEST (Γ)			
DIVISION/GR	OUP DIVISION C	JEFF RIGGIN	(T)			
8. Finance/Adminis						
CI	HIEF CATHY NORDE					
	PATRICK SWA	IN				
9. Prepared By	lame: DRAKE CARROLI	_	Position/Title:	RESL (T)	Signature:	
. ,		-				
ICS 203	AP Page		Date/Time:	09/05/2017 1325		

		•			•			•	7 01 27
1. Incident Name:					3.				
HARVEY TEAM 3-JEFFE	RSON COUNTY	OPERAT	IONS		Branch	ո։		Division/Group	p:
2. Operational Period:	0700-2100							DISTRIE	RUTION
Date/Time From:	1	Date/Time To:	Fime To:					GROUP	3011011
09/06/2017 0700 WE	D 09	9/06/2017 210	00 WE	D				017001	
4.			Operations Pe	ersonn	el				
OPERATIONS CHIEF	PETE STUCKEY			DIVISIO	ON/GROUI	P SUPER\	/ISOR	MICHAEL MCGIL	L (T)
5.	·	Resou	ırces Assigne	d this	Period		·		
Strike Team / Task F Resource Designa		LWD		eader		Number Persons	Dro	p Off PT./Time	Pick Up PT./Time
COUNTY DISTRIBUTION POINT		LWB	SEE BELOW			2	EOC/	,p 011 1.7111110	EOC/
NIGHT SHIFT			MICHAEL WE			1	EOC/	1800	EOC/0800
6. Control Operations/Work Ass			IVIIOTIALE WI	LLNO		_ '	LOC		200/0000
- Coordinate STAR request with Coordinate Air OPS for "Operation In Night Shift - Support Jefferson Or "Operation In Night Shift - Support In Night Shift - Support In Night Shift Shift Shift In Night Shift Shift Shift In Night Shift Shift Shift Shift In Night Shift S	ion Hay Drop" County EOC by assignment, sidewalks, and covehicle/foot traffic was properly (ACTIVE) 77622 77622 7763 7 (ACTIVE) 7713 7 (ACTIVE)	sting with calls surbing will be present. Girectly throu (E: 0900 - 170 (ACTIVE: 08 E: 0800 - 1800 (C: 1000 - 2200)	s and additiona gh RSA* 00) 800 - 1800)	al needs	S.	unty (Tea-	illei Sa	uei).	
8.		Division	/Group Comm	nunicat	ion Summ	nary			
Function	Channel F	RX Frequency	ī	X Tone	Т	X Frequer	ncy N/V	V TX Tone/NA	C Mode
COMMAND		,					-		
TACTICAL									
LOGISTICS									
AIR TO GROUND									
9. Prepared By (Resource Unit I	_eader)	Appro	ved By (Plann	ing Se	ction Chie	ef)		Date	Time
DRAKE CARROLL		scc	TT PHILLIPS					09/05/2017	1325

			<u> </u>		- '				5 01 24
1. Incident Name:					3. Brancl				
HARVEY TEAM 3-JEFFE	ARVEY TEAM 3-JEFFERSON COUNTY OPERATIONS							Division/Group):
2. Operational Period:	0700-2100							STACIN	G AREA
Date/Time From:	Т	Date/Time To	<u>. </u>						
09/06/2017 0700 WE	I	9/06/2017 21		WED				GROUP	(LOT 1)
4.			Operations	Personn	el				
OPERATIONS CHIE	F PETE STUCKEY	<u> </u>	- ,			P SUPERV	ISOR	DOUG MILLS	
5.		_							
		Resc	ources Assig	ned this	Period	I Ni i	ı		
Strike Team / Task F Resource Designa		LWD		Leader		Number Persons	Dro	p Off PT./Time	Pick Up PT./Time
RECEIVING TEAM			SGT ALBE	RT PERE	Z	7	LOT 1	/	LOT 1/
DISTRIBUTION TEAM			TBD			7	LOT 1	/	LOT 1/
6. Control Operations/Work Ass	ianments:								
- Track & Report inventory and b - Coordinate pick-up of commodi - Coordinate the loading / unload - Control access to Lot 1. 7. Special Instructions: *Communications = Cell Phone* • Trip Hazards – Uneven paveme • Court House Staff – Court hous • Lifting – Use your legs not your • See Safety Message	ties for use at VFDs ing of supplies in sta ent, sidewalks, and e will be open, more	s / shelters / a aging area. curbing e vehicle/foot	traffic will be	present.					
8.		Divisio	n/Group Con	nmunicat	ion Sumn	nary			
Function	Channel	RX Frequenc	1	RX Tone		ΓX Frequer	ncy N/W	/ TX Tone/NA	C Mode
COMMAND		1	-			1. **			
TACTICAL								1	
LOGISTICS			- 					1	
AIR TO GROUND					$\overline{}$			1	
9. Prepared By (Resource Unit I		Appr	oved By (Pla	nning Se	ction Chie	ef)	Tr	l Date	Time
DRAKE CARROLL	<u> </u>		OTT PHILLIP	_				09/05/2017	1325

		'			•			•	0 01 24
1. Incident Name:					3.				
HARVEY TEAM 3-JEFFE	ERSON COU	NTY OPERAT	IONS		Branch	n:		Division/Group	o:
2. Operational Period:	0700-2100								
Date/Time From: 09/06/2017 0700 W								DIVISIO	N A
4.			Operations F	Personn	el				
OPERATIONS CHIE	F PETE STUC	KEY				P SUPER\	/ISOR	SHAWN FELDNE	R (T)
5.	l	Reso	urces Assign	ed this l	Period				
Strike Team / Task	Force /					Number	l		Ι
Resource Design	nator	LWD		Leader		Persons	Dro	op Off PT./Time	Pick Up PT./Time
PRECINCT 1 REPRESENTATIV	Έ		JODY JANIS	SE		1	T .	ERSON COUNTY	JEFFERSON COUNTY
BEVIL OAKS EOC / VFD COMM	IAND		CHRIS GON	NZALES	/ DAN	2		RTHOUSE/1000 - OAKS /	COURTHOUSE/ BEVIL OAKS/
			FLOWERS	/-					0.00.40.00.57
CHINA / NOME VFD COMMAND)		JODY HERF	REA / D	OUG	2	CHINA	A / NOME/	CHINA / NOME/
6. Control Operations/Work As	signments:								
- Conduct preliminary damage a									
 Act as primary point of contact Build relations with community 		S.							
- Communicate commodity orde		Commodity Orde	ring Group (DI	VS McG	ill).				
7. Special Instructions:									
* Communications = Cell Phone	*								
Many roads were flooded, be s Watch out for contaminated wa See Safety Message						s. Wear PF	E whe	n out of the vehicle	
VFDs: - Bevil Oaks EOC/VFD Comma	and (Jefferson (County EDS #1) -	· Chris Gonzal	es		/ Dan Flov	vers	7	
11550 River Oak, Beaumont, TX	(
- China / Nome VFD Command 133 Texas Avenue, China, TX	a (Jefferson Col	Inty ESD #3) - JO	ody Herrea] / Doug	g Sanders			
8.		Division	n/Group Com	municat	ion Summ	nary			
Function	Channel	RX Frequency	/ N/W F	RX Tone	/NAC T	X Frequer	ncy N/V	V TX Tone/NA	C Mode
COMMAND									
TACTICAL									
LOGISTICS									
AIR TO GROUND									
9. Prepared By (Resource Unit	Leader)	Appro	ved By (Plan	ning Se	ction Chie	ef)		Date	Time
DRAKE CARROLL		sco	OTT PHILLIPS	3				09/05/2017	1500
		1							1

			1 - 5		(7 01 24
1. Incident Name:					3.				
HARVEY TEAM 3-JEFF	ERSON COU	NTY OPERAT	ΓIONS		Branc	h:		Division/Grou	p:
2. Operational Period:	0700-2100								
Date/Time From:	T	Date/Time To	 D:					DIVISIO	NB
09/06/2017 0700 V	VED	09/06/2017 21	00 W	ED					
4.			Operations P	Personn	el				
OPERATIONS CHI	EF PETE STUC	KEY		DIVISION	ON/GROU	P SUPERV	ISOR E	ERIC WEST (T)	
							\rightarrow		
5.		Reso	ources Assign	ed this	Period				
Strike Team / Task Resource Desig		LWD		Leader		Number Persons	Dror	Off PT./Time	Pick Up PT./Time
PRECINCT 2 REPRESENTATI		LVVD	MIKE TRAH			1		RSON COUNTY	JEFFERSON COUNTY
							COURT	THOUSE/1000	COURTHOUSE/
PRECINCT 4 REPRESENTATI	VE		KENNETH N	MINKINS	8	1		RSON COUNTY THOUSE/1000	JEFFERSON COUNTY COURTHOUSE/
LABELLE / FANNETT			JEREMY HA	ANSEN		1		LE / FANNETT/	LABELLE / FANNETT/
6. Control Operations/Work A	ssignments:					1	<u>I</u>		
- Act as primary point of contact - Build relations with communit - Communicate commodity ord 7. Special Instructions: * Communications = Cell Phon • Many roads were flooded, be • Watch out for contaminated w • See Safety Message VFDs:	y. ers from VFDs to e* sure to look out f	Commodity Orde	e doing the dan	nage as	sessment	s. Wear PP	E when	out of the vehicle	e.
- LaBelle / Fannett VFD Com. 12880 FM 365, Beaumont, TX	•	County ESD #4) - Jeremy Hans	sen [
8.		Divisio	n/Group Com	munica	tion Sumn	nary			
Function	Channel	RX Frequenc	y N/W F	RX Tone	NAC	ΓX Frequer	ncy N/W	TX Tone/NA	C Mode
COMMAND									
TACTICAL									
LOGISTICS									
AIR TO GROUND									
9. Prepared By (Resource Uni	t Leader)	Appr	oved By (Plan	ning Se	ction Chie	ef)	D	ate	Time
DRAKE CARROLL		SC	OTT PHILLIPS	i			0	9/05/2017	1530

			<u> </u>		- ' '				0 01 24
1. Incident Name:				:	3.				
HARVEY TEAM 3-JEFFI	ERSON COUN	TY OPERAT	TIONS		Branch	1:		Division/Group	o :
2. Operational Period:	0700-2100								
Date/Time From:		Date/Time To):					DIVISIO	N C
	/ED	09/06/2017 210		ED					
4.			Operations P	Personne	I				
OPERATIONS CHI	EF PETE STUCKE	ΞΥ		DIVISIO	N/GROUE	SUPERV	/ISOR	JEFF RIGGIN (T)	
5.	<u> </u>	Reso	urces Assigne	ed this Po	eriod		ı		
Strike Team / Task	Force /					Number	Π		Ι
Resource Design	nator	LWD	L	Leader		Persons	Dro	p Off PT./Time	Pick Up PT./Time
PRECINCT 3 REPRESENTATIV	/E		JASON CAS	STILLE		1	1	RSON COUNTY	JEFFERSON COUNTY
HAMSHIRE VFD COMMAND			JUSTIN CHE	ESSON		1	HAMS	THOUSE/1000 HIRE/	COURTHOUSE/ HAMSHIRE/
6. Control Operations/Work As	esianments:								
- Conduct preliminary damage a - Act as primary point of contact - Build relations with community - Communicate commodity orde 7. Special Instructions: * Communications = Cell Phone	t for VFD requests. ers from VFDs to Co		ring Group (DI\	VS McGill	l).				
Many roads were flooded, be a Watch out for contaminated wear See Safety Message VFDs: Hamshire VFD Command (J. 12393 2nd Street, Hamshire, T.)	ater and debris in n	eighborhoods v	while doing dan			s. Wear PP	E wher	n out of the vehicle	
8.		Divisio	n/Group Comr	municatio	on Summ	nary			
Function	Channel	RX Frequency	y N/W	RX Tone/N	NAC T	X Frequer	ncy N/W	/ TX Tone/NA	C Mode
COMMAND									
TACTICAL									
LOGISTICS									
AIR TO GROUND									
9. Prepared By (Resource Unit	: Leader)	Appro	oved By (Planr	ning Sect	tion Chie	ef)	[Date	Time
DRAKE CARROLL		sco	OTT PHILLIPS	i			c	09/05/2017	1530

SAFETY MESSAGE

Incident:

Harvey Team 3 – Jefferson County Operations

Date:9/5/2017 Time: 0700-2100

Major Hazard and Risks:

- > Vehicle Traffic/Roads
- > Contamination(Flood Waters) and Personal Hygiene
- ➤ Heat, Humidity, and Sun Related Risks
- > Public
- > Thunder Storms

Narrative:

- Take time and drive at a safe speed. Also, keep vehicles on paved surfaces. The ground is very soft and may not hold vehicle up. More and more traffic is on the road. Take precautions when parking, turning around, and working on roads and in parking lots. Also many roads have been flooded, watch out for roads that may be washed out or undercut that are not safe for travel.
- ➤ Problems with heat and the sun can sneak up on you. Be sure to keep hydrated and use sunscreen and ware you cover (hat). Each of us is a field safety officer. Keep an eye on others and watch for signs of any heat /sun problems. **Remember to drink three waters per one sports drink!**
- > Do not take matter in your own hands, if you encounter disgruntled citizens notify Law Enforcement.
- Thunderstorms can move quickly in affected area. Observe the 30 minute rule. If you hear thunder, lightning danger persist for 30 minutes after. Move to a designated area.
- Adhere to the 2 to 1 work/rest ratio
- ➤ Maintain Situation Awareness!

Kip W. Terry Michael Weeks Safety Officers

Medical Plan (ICS 206 WF)

1. Incident/Project Name:	Name:					2. Operational Period: 0700-2100							
HARVEY TEAM 3-JEFFER OPERATIONS	SON	COUNTY		1		me From 017 0700					Time To: 2017 2100	WED	
				3.	3. Ambulance Services								
Name	T	C	omplete	Addres	ss			Phone & EMS Frequency			dvanced Lif Yes	re Support (ALS)	
ACADIAN AMBULANCE		3720 CORLEY STREE BEAUMONT, TX 7770						(409) 833-3800			Х		
				4. A	4. Air Ambulance Services								
Name		Pł	none			Type of	Aircraft				Capability		
ACADIAN AIR		(281) 822-44	144					ALS					
AIR RESCUE		(866) 738-92	247					ALS					
					5. I	Hospital	S						
Name	l	S Datum - WG						Т				Lavel of Care	
Complete Address	· -	ees Decimal M		Tra	avel Tir	me	Phone	 -	Helipad		Level of Care Facility		
	l	° MM.MMM' N MM.MMM' W -		Air	0	Ground			Yes	No			
ST. ELIZABETH	Lat:	:30° 5' 17.17"											
2830 CALDER ST BEAUMONT, TX	Long: VHF:	-94° 7' 55.68"		17	17 45		(409) 892-7171		Х		TR	RAMA LEVEL 3	
UTMB HOSPITAL	Lat:	29° 18' 47.33"						\dashv					
301 UNIVERSITY GALVESTON, TX	Long:	-94° 46' 42.07		40		125	(409) 722-1	011	х		TR	AUMA LEVEL1	
OALVEOTON, TA	VHF:						` ,						
THE MEDICAL CENTER OF SE	Lat:	29 56' 07.80"											
2555 JIMMY JOHNSON BLVD PORT ARTHUR, TX 77640	Long:	-93 59' 21.46"		N/A		20	(409) 724-73	389	Х		TR	RAMA LEVEL 4	
	VHF:	:			\perp								
				6. Aı	rea Lo	cation C	apability						
Branch Division/Group													
8. Prepared By (Medical Unit Le	ader)		9. Date	e/Time		10. Re	viewed By (S	afety O	fficer)		11	1. Date/Time	
LLOYD MITCHELL			09/05/2	017 132	25	KIP TE	RRY				09	0/05/2017 1900	

Medical Plan (ICS 206 WF)

			•	-		
1. Incident/Project Name:		2. Operation	al Period:	0700-2100		
HARVEY TEAM 3-JEFFE OPERATIONS	RSON COUNTY	Date/Tin 09/06/20		D	Date/Time To 09/06/2017 210	
		6. Area Loc	ation Capability			
Branch Division/Group						
	EMS Responders & Ca	apability:				
	Equipment Available or	n Scene:				
	Medical Emergency Ch	nannel:				
	ETA for Ambulance to	Scene:				
	Air:					
	Ground:					
	Approved Helispot:					
	Lat:					
	Long:					
		7. Remote C	amp Location(s)			
Name						
& Location						
	Point Of Contact:					
	EMS Responders & Ca	apability				
	Equipment Available o	n Scene:				
	Medical Emergency C	hannel:				
	ETA for Ambulance To	Scene:				
	Air:					
	Ground:					
	Approved Helispot:					
	Lat:					
	Long:					
8. Prepared By (Medical Unit L	Leader)	9. Date/Time	10. Reviewed By	(Safety Office	r)	11. Date/Time
LLOYD MITCHELL		09/05/2017 1325	KIP TERRY	•		09/05/2017 1900

12. Medical Incident Procedures

FOR ALL MEDICAL EMERGENCIES: IDENTIFY ON SCENE INCIDENT COMMANDER BY NAME AND POSITION AND ANNOUNCE "MEDICAL EMERGENCY" TO INITIATE RESPONSE FROM IMT COMMUNICATIONS/DISPATCH.

Medical Incident Report

Use items one through nine to communicate situation to communications/dispatch.

1. CONTACT COMMUNICATIONS/DISPATCH

Ex: "Communications: Div. Alpha. Stand-by for Priority Medical Incident Report." (If life threatening, request designated frequency be cleared for emergency traffic.)

2. INCIDENT STATUS: Provide incident summary and command structure.

Nature of Injury/Illness	Describe the injury (Ex: Broken leg with bleeding)
Incident Name	Geographic Name + "Medical" (Ex: Trout Meadow Medical)
Incident Commander	Name of IC
Patient Care	Name of Care Provider (Ex: EMT Smith)

3. INITIAL PATIENT ASSESSMENT:

Complete this section for each patient. This is only a brief, initial assessment. Provide additional patient info after completing this 9 Line Report.

Number of Patients:	Male / Female	Age:	Weight:	
Conscious?	☐ YES	□ NO = MEDE	VAC!	
Breathing?	☐ YES	□ NO = MEDE	VAC!	
Mechanism of Injury: What caused the injury?				
Lat/Long (Datum WGS 84) Ex: N 40° 42.45' x W 123° 03.24'				

4. SEVERITY OF EMERGENCY, TRANSPORT PRIORITY

SEVERITY	TRANSPORT PRIORITY
☐ URGENT-RED Life threatening injury or illness. Ex: Unconscious, difficulty breathing, bleeding severely, 2 - 3 degree burns more than 4 palm sizes, heat stroke, disoriented.	Ambulance or MEDEVAC helicopter. Evacuation need is IMMEDIATE .
PRIORITY-YELLOW Serious Injury or illness. Ex: Significant trauma, not able to walk, 2 - 3 degree burns not more than 1-2 palm sizes.	Ambulance or consider air transport if at remote location. Evacuation may be DELAYED .
■ ROUTINE-GREEN Not a life threatening injury or illness. Ex: Sprains, strains, minor heat-related illness.	Non-Emergency. Evacuation considered Routine of Convenience.

5. TRANSPORT PLAN:

Air Transport: (Agency Aircraft Preferred)					
☐ Helispot ☐ Short-haul/Hoist ☐ Life Flight ☐ Other					
Ground Transport:					
☐ Self-Extract ☐ Carry-Out ☐ Ambulance ☐ Other					

6. ADDITIONAL RESOURCE/EQUIPMENT NEEDS:

☐ Paramedic/EMT(s)	☐ Crew(s)	☐ SKED/Backboard/C-Collar		
☐ Burn Sheet(s)	☐ Oxygen	☐ Trauma Bag		
☐ Medication(s)	☐ IV/Fluid(s)	☐ Cardiac Monitor/AED		
☐ Other (i.e. splints, rope rescue, wheeled litter)				

7. COMMUNICATIONS:

Function	Channel Name/Number	Receive (Rx)	Tone/NAC *	Transmit (Tx)	Tone/NAC *
Ex: Command	Forest Rpt, Ch. 2	168.3250	110.9	171.4325	110.9
COMMAND					
AIR-TO-GRND					
TACTICAL					

^{*(}NAC for digital radio system)

8. EVACUATION LOCATION:

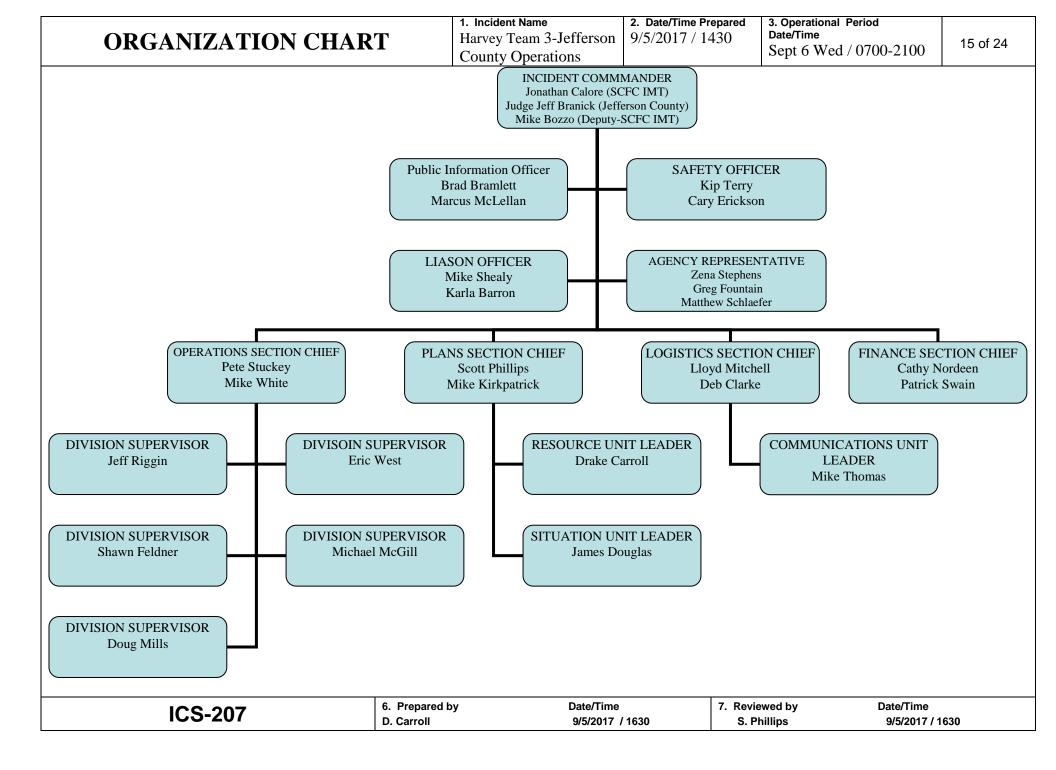
Lat/Long (Datum WGS 84) EX: N 40 42.45' x W 123 03.24'	
Patient's ETA to Evacuation Location:	
Helispot/Extraction Size and Hazards:	

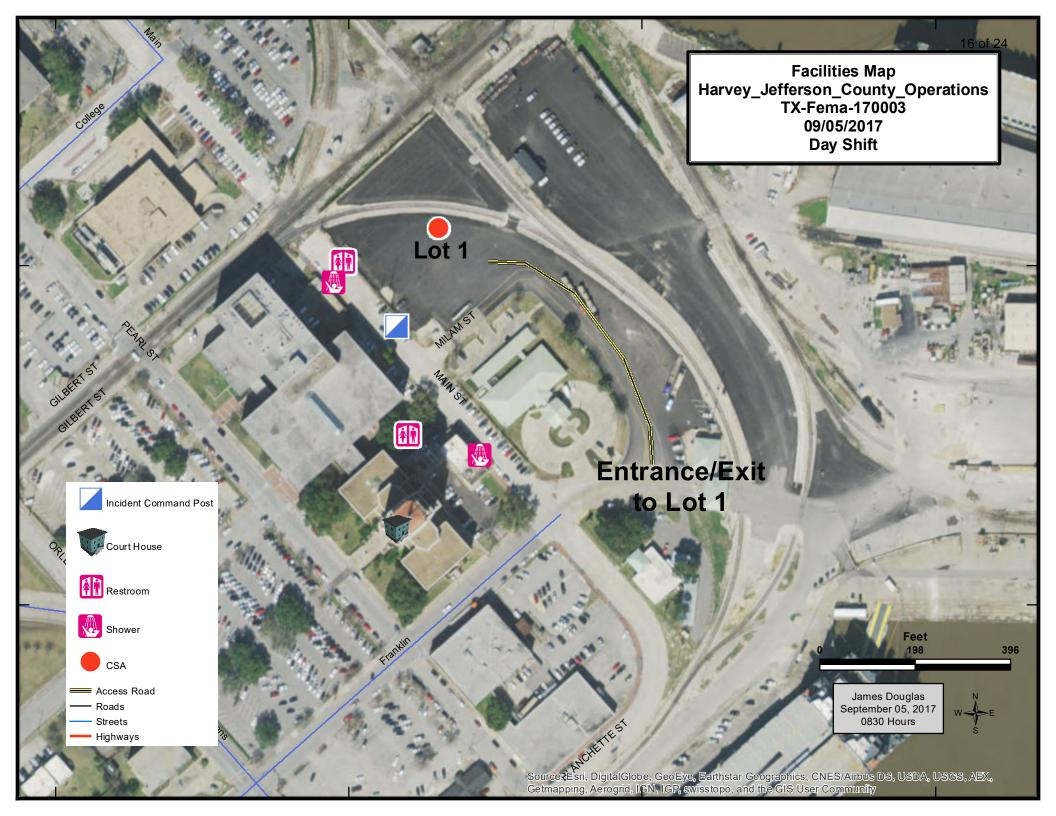
9. CONTINGENCY:

Considerations: If primary options fail, what actions can be implemented in conjunction with primary evacuation method? Be thinking ahead...

REMEMBER:

- Confirm ETA's of resources ordered
- Act according to your level of training
- Be Alert. Keep Calm. Think Clearly. Act Decisively.





The Weather Channel



Scan for updated forecast

Beaumont, TX 10 Day Weather

4:16 pm CDT

DAY		DESCRIPTION	HIGH / LOW	PRECIP	WIND	HUMIDITY
TONIGHT SEP 5	6	Mostly Cloudy	/71°	/ 20%	W 6 mph	89%
WED SEP 6	*	AM Clouds/PM Sun	84°/60°	/ 20%	NNE 12 mph	61%
THU SEP 7	***	Sunny	82°/59°	/ 0%	NE 10 mph	51%
FRI SEP 8		Sunny	84°/61°	/ 0%	NE 8 mph	54%
SAT SEP 9		Sunny	85°/63°	/ 10%	NNE 8 mph	56%
SUN SEP 10		Mostly Sunny	87°/63°	/ 10%	NNE 10 mph	56%
MON SEP 11	***	Sunny	85°/63°	/ 0%	N 10 mph	56%
TUE SEP 12		Sunny	85°/64°	/ 0%	N 9 mph	55%
WED SEP 13	*	Partly Cloudy	85°/65°	/ 0%	N 5 mph	60%
THU SEP 14	***	Sunny	86°/66°	/ 0%	SW 6 mph	64%
FRI SEP 15		Sunny	87°/68°	/ 0%	WSW 7 mph	67%
SAT SEP 16		Sunny	87°/69°	/ 0%	NNE 6 mph	68%
SUN SEP 17		Sunny	86°/69°	/ 0%	NNE 8 mph	70%
MON SEP 18		Sunny	87°/69°	/ 20%	NE 9 mph	71%
TUE SEP 19	**	Mostly Sunny	86°/68°	/ 20%	NE 7 mph	68%

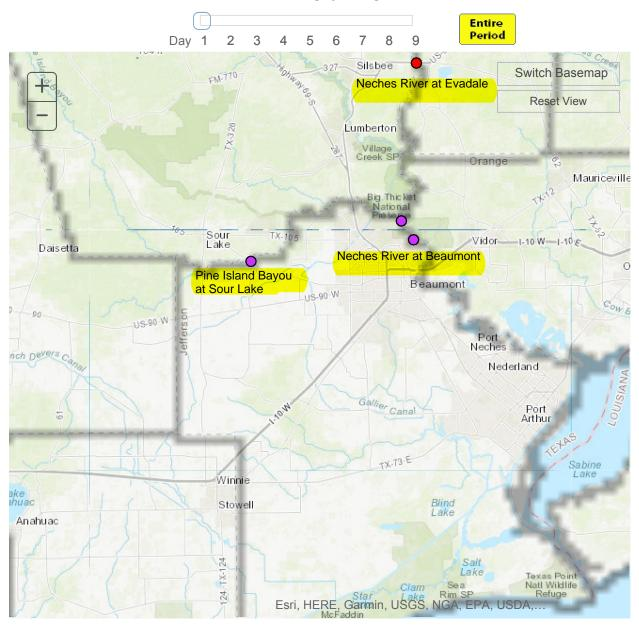
AHPS Forecast Gauge Map







Maximum Forecast Flood Category Through: 09/12/2017 23:07:46 UTC

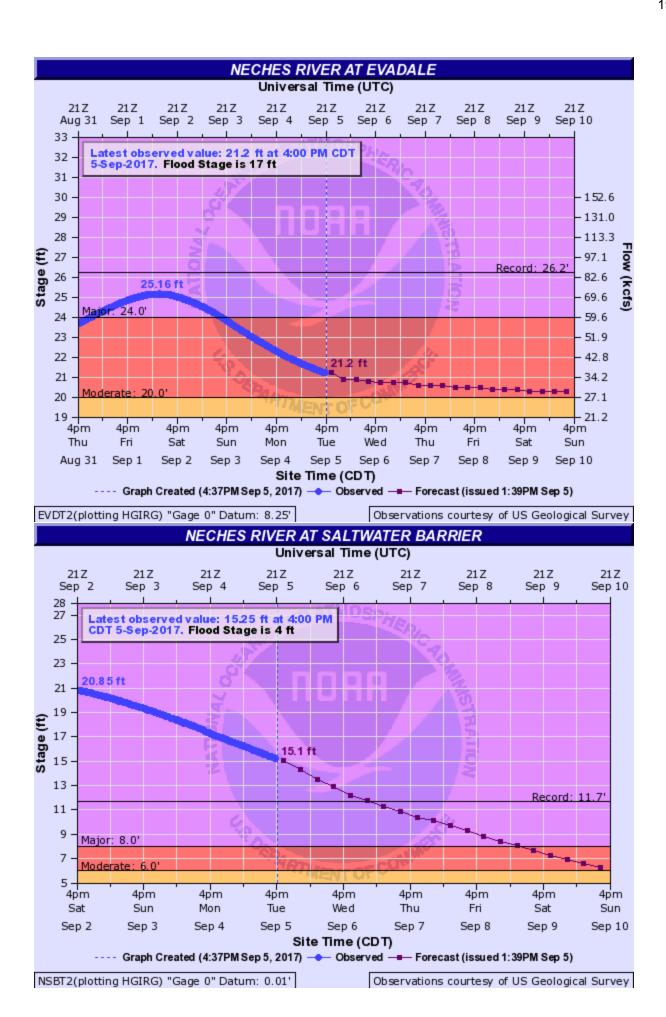


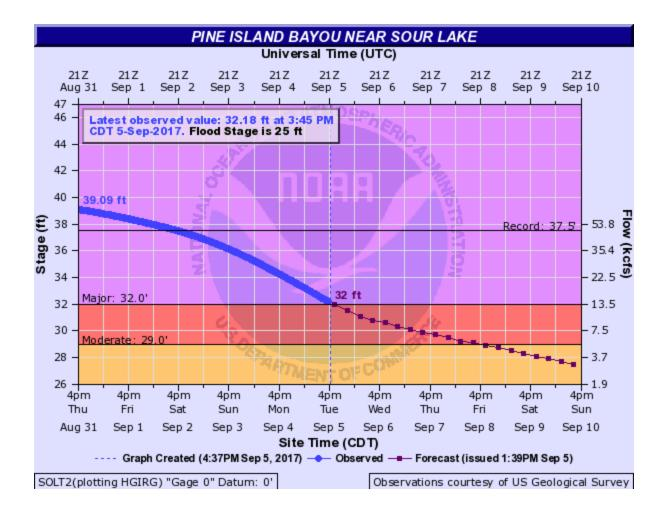
- O Probability and forecasts available
- ☐ Forecasts available

334 total gauges

Show all locations in flood (25)

13 Gauges: Major Flooding
5 Gauges: Moderate Flooding
7 Gauges: Minor Flooding
18 Gauges: Near Flood Stage
32 Gauges: No Flooding
3 Flood Category Not Defined
0 At or Below Low Water Threshold











Hurricane Harvey Response INFORMATION

Jefferson County, Texas September 5, 2017

FEMA Info:

https://www.fema.gov/hurricane-harvey

Individuals:

All individuals in need should contact their nearest shelter, or POD

POD (Point of Distribution) Locations

Cheek-Pct 4 Service	Hamshire- Fire Station	China-First Baptist	Labelle Fannett Fire
Center	12393 2nd Street	Church	Station
7780 Boyt Road	Hamshire, Texas 77622	607 N Broadway	Wiggins Rd at FM 365
Beaumont, Texas 77713		China, Texas 777613	

Jefferson County Supported Shelters & Distribution Sites

Grace Community	Hamshire First Baptist	Labelle Baptist Church	China City Hall	Elks Lodge
Church	Church	9400 FM 365	717 Broadway	11431 US-90
22044 Burrell-	25304 Hwy. 124	Beaumont, TX 77705	China, TX 77613	Beaumont, TX 77713
Wingate Road	Hamshire, TX 77622	Deann Swallow (409)	Shirley or Renee, 409-	Teresa Belvins, 409-
Beaumont, TX 77705	Pastor Blaine	651-0318	752-5403	540-2332
Mike Parisi 409-550-	McFarland 409-466-	Sony Hathaway 409-		Ella McGalshen 409-
5824	3237	728-2442		658-4280
	Billy Kinsey,			
	maintenance 409-673-			
	0707			

Jefferson County Shelter Managers should contact the Jefferson County Emergency Management ordering manager Michael McGill at 409-835-8757.

Jefferson County Supported Shelters & Distribution Sites Support Information: Current support available:

- Water
- *Ice*
- MRE (Meals Ready to Eat)

Hurricane Harvey made landfall on Friday August 25th at 10 pm as a Category 4 hurricane. The South Carolina Forestry Commission's (SCFC) Type 3 Incident Management Team (IMT) was requested to provide support and assistance to Jefferson County for logistical needs of life sustainability (food, water, and facilities). The IMT is working under the jurisdiction of the Texas A&M Forest Service with Jefferson County officials.

SCFC's Incident Management Team works regularly with various organizations on training events and real-world disasters helping them to apply the principles of the Incident Command System framework. ICS is now widely adopted as the most effective organizational structure for both emergency situations and planned events. The only Type 2 IMT in the state, the Forestry Commission's team is the most highly qualified in the state. The team is currently deployed as a Type3 IMT as an out of state deployment.







Hurricane Harvey Information #2

Jefferson County Texas

September 5, 2017

All individuals in need should contact their nearest shelter, or POD

FEMA Info:

https://www.fema.gov/hurricane-harvey

Jefferson County Supported Shelters & Distribution Sites Support Information:

Jefferson County Shelter Managers should contact the Jefferson County Emergency Management ordering manager Michael McGill at 409-835-8757.

Current support available:

- Water
- Ice
- MRE (Meals Ready to Eat)

Safety

- Floodwaters often become contaminated with sewage or chemicals.
- Gas leaks and live power lines can be deadly, but are not obvious at first glance.
- Perform an inspection by walking carefully around the outside of your home and checking for loose power lines, gas leaks, and structural damage.
- Avoid drinking or preparing food with tap water until you are sure it is not contaminated.
- Wear protective clothing and be cautious when cleaning up to avoid injury.
- Watch out for wild animals, especially poisonous snakes. Use a stick to poke through debris.

What's next

- If you evacuated, return home only when officials say it is safe. If you cannot return home and have immediate housing needs, text SHELTER+ your ZIP code to 43362 (4FEMA) to find the nearest shelter in your area.
- For those who have longer-term housing needs, FEMA offers several types of assistance, including services and grants to help people repair their homes and find replacement housing. Visit the FEMA site: https://www.fema.gov/ to apply for assistance or search for information about housing rental resources.

Hurricane Harvey made landfall on Friday August 25th at 10 pm as a Category 4 hurricane. The South Carolina Forestry Commission's (SCFC) Type 3 Incident Management Team (IMT) was requested to provide support and assistance to Jefferson County for logistical needs of life sustainability (food, water, and facilities). The IMT is working under the jurisdiction of the Texas A&M Forest Service with Jefferson County officials.

SCFC's Incident Management Team works regularly with various organizations on training events and real-world disasters belying them to apply the principles of the Incident Command System framework. ICS is now widely adopted as the most effective organizational structure for both emergency situations and planned events. The only Type 2 IMT in the state, the Forestry Commission's team is the most highly qualified in the state. The team is currently deployed as a Type3 IMT as an out of state deployment.







Hurricane Harvey Information #3

Jefferson County Texas

September 5, 2017

All individuals in need should contact their nearest shelter, or POD

FEMA Info:

https://www.fema.gov/hurricane-harvey

Jefferson County Supported Shelters & Distribution Sites Support Information:

Jefferson County Shelter Managers should contact the Jefferson County Emergency Management ordering manager Michael McGill at 409-835-8757.

Current support available:

- Water
- Ice
- MRE (Meals Ready to Eat)

Property Damage

- Take reasonable steps to protect your property from further damage. This could mean boarding up
 windows and salvaging undamaged items. Your insurance company can tell you what they will pay
 for regarding protection.
- Report the loss as soon as possible. Contact your insurance agent or insurer as soon as you can. Provide a general description of the damage and have your policy number handy if possible. Write down the adjuster's name, phone number and work schedule as soon as you have them.
- Prepare a list. Keep damaged items or portions of them until the claim adjuster has visited, and consider photographing or videotaping the damage to document your claim. Prepare a list of damaged or lost items for your adjuster.
- Keep receipts. If you need to relocate, keep records and receipts for all additional expenses. Most
 insurance policies cover emergency living arrangements.
- Return claim forms. After your insurance company has been notified of your claim, they must send
 you the necessary claim forms within a certain number of days (time period varies by state). Fill out
 and return the forms as soon as possible. If you do not understand the process, be sure to ask
 questions and write down the explanation.

Hurricane Harvey made landfall on Friday August 25th at 10 pm as a Category 4 hurricane. The South Carolina Forestry Commission's (SCFC) Type 3 Incident Management Team (IMT) was requested to provide support and assistance to Jefferson County for logistical needs of life sustainability (food, water, and facilities). The IMT is working under the jurisdiction of the Texas A&M Forest Service with Jefferson County officials.

SCFC's Incident Management Team works regularly with various organizations on training events and real-world disasters belying them to apply the principles of the Incident Command System framework. ICS is now widely adopted as the most effective organizational structure for both emergency situations and planned events. The only Type 2 IMT in the state, the Forestry Commission's team is the most highly qualified in the state. The team is currently deployed as a Type3 IMT as an out of state deployment.

1. Incident Name 2. Operational Period (Date / Time) From: To:			UNIT LOG ICS 214-OS			
3. Unit Name / Designators			4. Unit Leader (Name and	d ICS Position)		
5. Personnel Assigned						
NAMI	E	10	CS POSITION	HOME	HOME BASE	
		_				
		+				
		_				
		+				
		+				
6. Activity Log (Continue on	Reverse)					
TIME			MAJOR EVENTS			
7. Prepared by:			Date / Time			
UNIT LOG		June	2 2000		ICS 214-OS	

